COLLIN COUNTY AREA TRANSIT STUDY

Partner Meeting

May 31, 2019

Michael Morris, P.E.

North Central Texas Council of Governments

Topics

Welcome and Introductions

Project Purpose/Overview

Work Plan

Demographic Forecast – Impacts

Other Studies

Funding

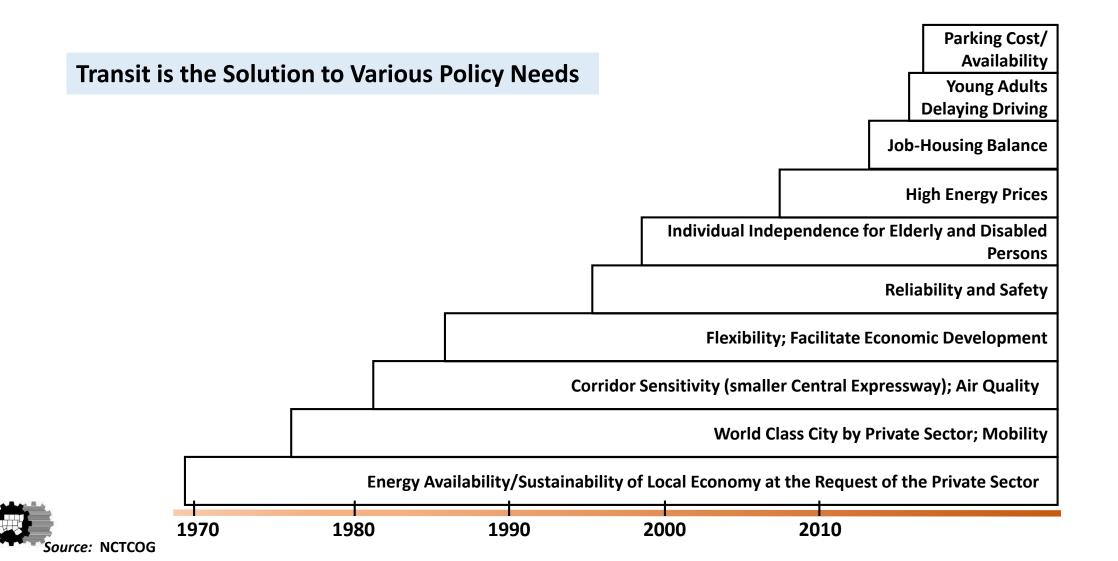
Partner Input

Additional Considerations

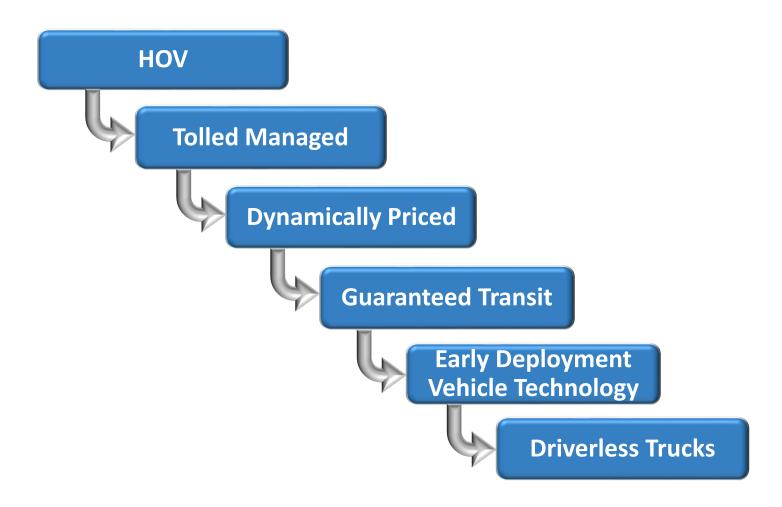
Next Steps



Passenger Rail: 50-Year Policy Development Within the Dallas-Fort Worth Region

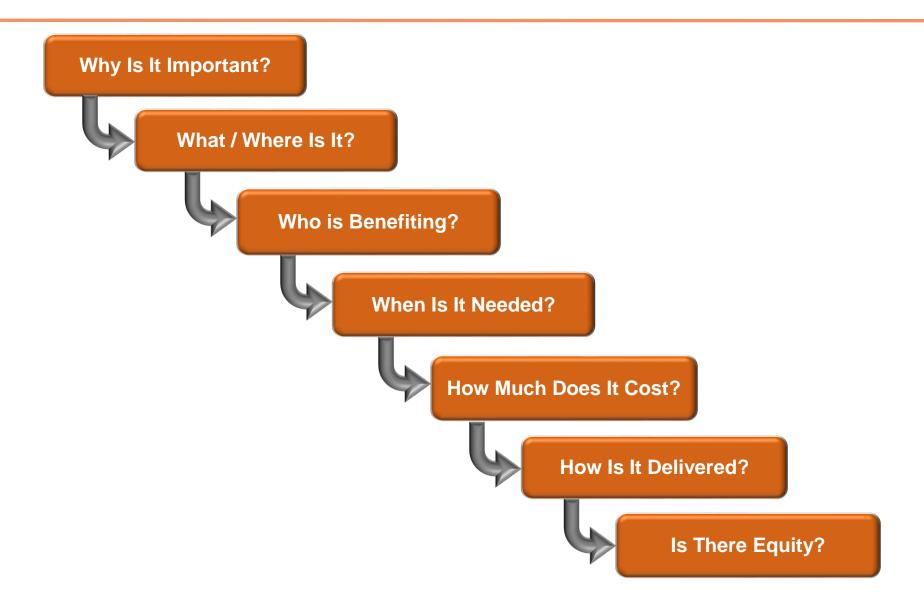


Managed Lanes Evolution





Transit Work Plan





Transit Study Elements





Population by County

County	2018	2045	Percent Change
Rockwall	100,000	182,000	82.00%
Kaufman	124,000	224,000	80.65%
Ellis	176,000	301,000	71.02%
Collin	991,000	1,689,000	70.43%
Wise	66,000	106,000	60.61%
Denton	848,000	1,346,000	58.73%
Tarrant	2,066,000	3,264,000	57.99%
Johnson	167,000	263,000	57.49%
Parker	134,000	207,000	54.48%
Hood	59,000	86,000	45.76%
Hunt	93,000	134,000	44.09%
Dallas	2,608,000	3,445,000	32.09%
Region	7,432,000	11,247,000	51.33%

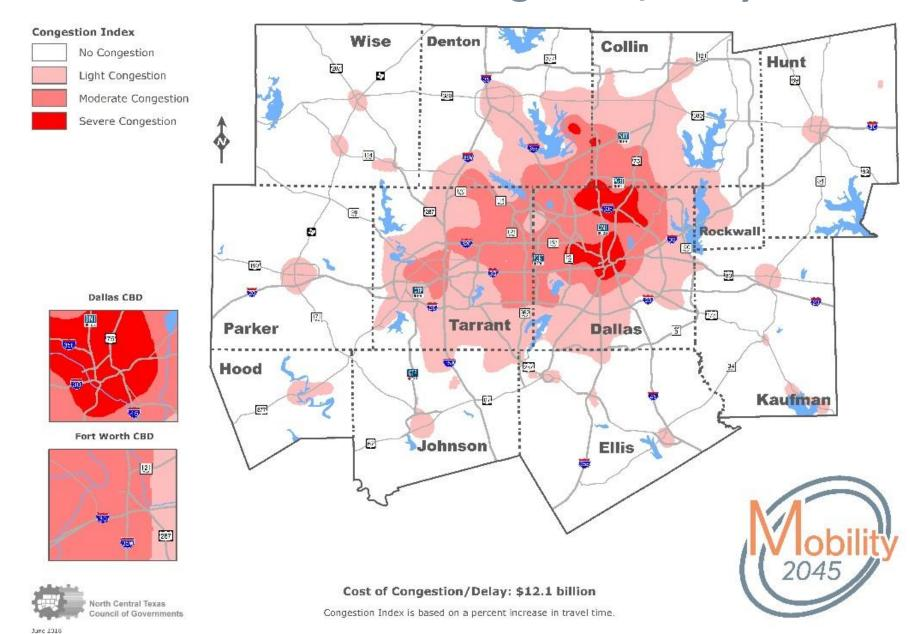


Employment by County

County	2018	2045	Percent Change
Hunt	48,000	73,000	52.08%
Denton	317,000	480,000	51.42%
Tarrant	1,237,000	1,827,000	47.70%
Dallas	2,241,000	3,298,000	47.17%
Collin	576,000	835,000	44.97%
Ellis	72,000	103,000	43.06%
Johnson	79,000	111,000	40.51%
Rockwall	42,000	59,000	40.48%
Kaufman	49,000	68,000	38.78%
Wise	39,000	52,000	33.33%
Hood	25,000	32,000	28.00%
Parker	68,000	87,000	27.94%
Region	4,793,000	7,025,000	46.57%

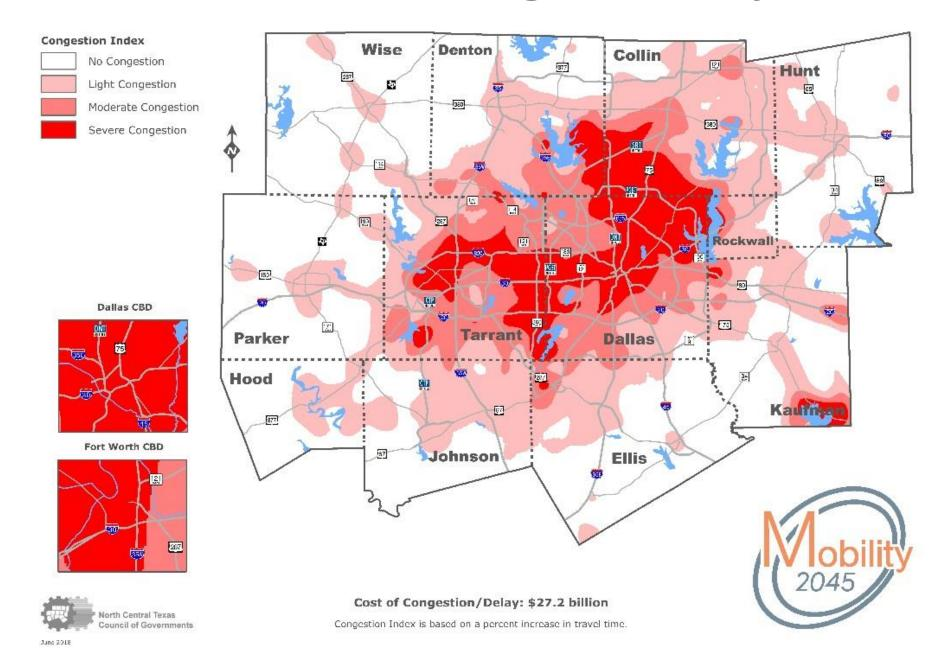


2018 Levels of Congestion/Delay

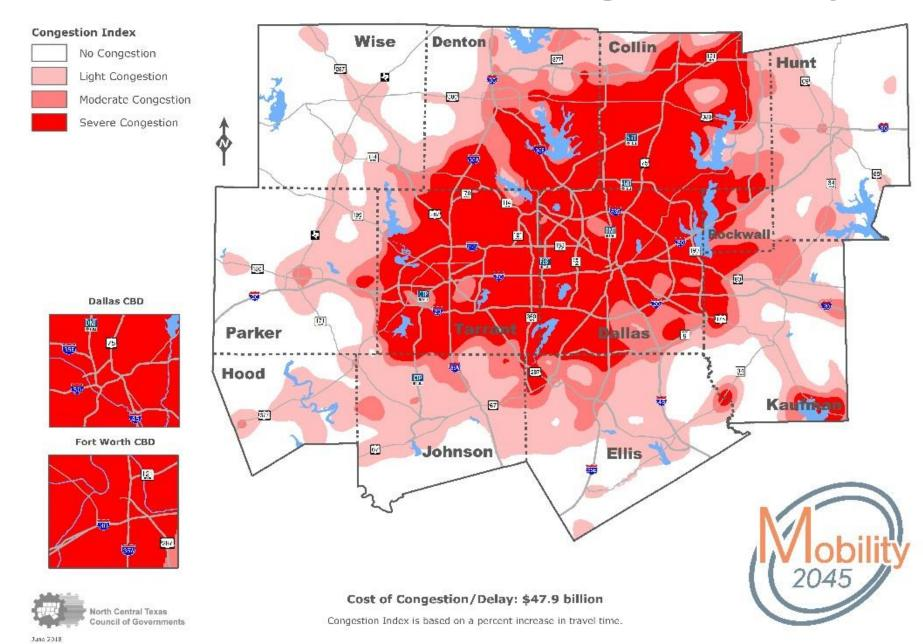


9

2045 Levels of Congestion/Delay



2045 No-Build Levels of Congestion/Delay



Other Collin County Efforts

Mobility Plan

Cotton Belt Rail

TxDOT / RTC Roadway

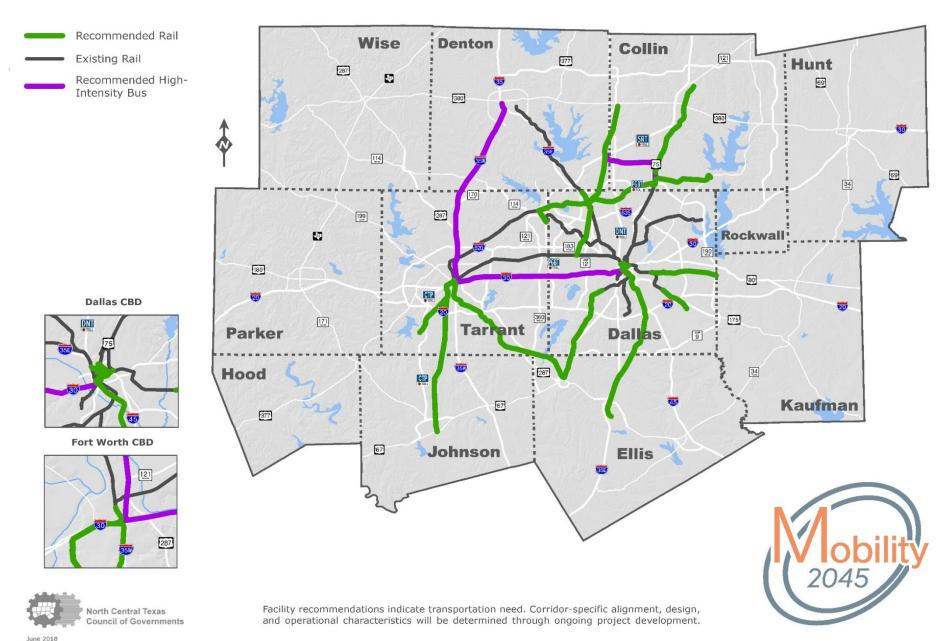
Collin County Bond Program

New Transit Element - \$0.7M

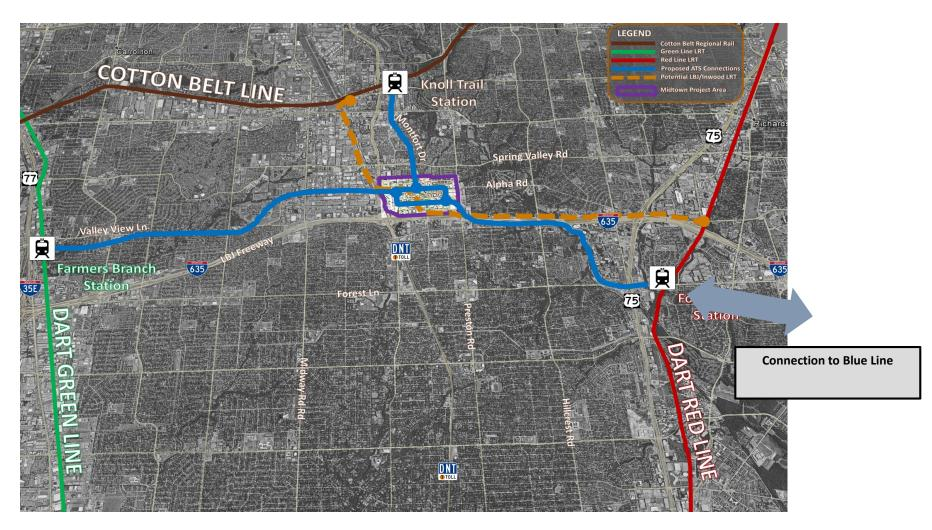
New Trinity Rail Express to Frisco - \$1.0M



Major Transit Corridor Recommendations



Regional Connections





Collin County Roadway Action Plan



Corridor 1 (Near Term): US 75

- Widening in Allen
- PGBT Interchange Ramp Improvement
- Widen Plano Parkway and DART rail bridges
- Technology Lane

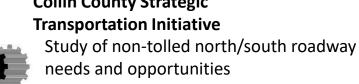
Corridor 2 (Near Term): Collin County Outer Loop

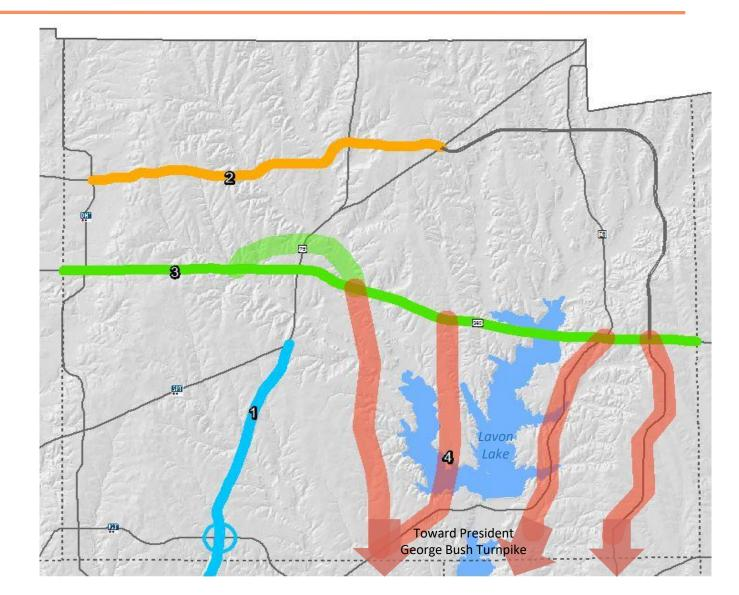
Staged construction of frontage roads

Corridor 3 (Near Term): US 380

- Countywide Study
- McKinney Bypass

Corridor 4 (Longer Term): Collin County Strategic Transportation Initiative





Capital Improvements

Cotton Belt

Cotton Belt Connections

Cotton Belt to Rail Storage Yard

Plano to McKinney

Trinity Railway Express to Frisco

Autonomous People Mover – West Plano

Autonomous People Mover – Frisco

US 75 Technology Lane

Class I Rail Improvements



Innovative Funding Initiative (iFi) Purpose

Enhance Mobility With a More Sustainable Economic Development Pattern

Expedite Implementation Through Innovative Funding Methods

Increase Communication and Create Opportunities for "Silo Busting"





What is Value Capture?

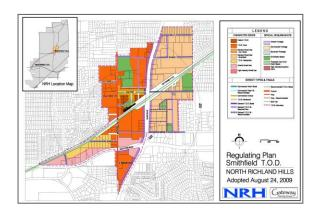
Two Categories

Incremental Land Value Increase Incremental Tax-base Growth

May Expand To Include Other Elements

Development Rights Share of Development Profits

Land Use Planning CRUCIAL To Maximize Value





Sustainable Development

Transitions Instead of Buffers

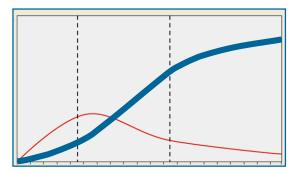
A Transportation Network Encouraging Choice

Broad Market (age, socio-economic, race, marital status)

Designed to Endure

When Original Use is no Longer Viable, Value Holds







TRAVEL DEMAND FORECASTS AND VISUAL REPRESENTATION



