The Collin County Transit Study Project Advisory Committee meeting will begin shortly.

Please mute your microphones and enter your name and organization in the chat box.











COLLIN COUNTY TRANSIT PLANNING STUDY

Project Advisory Committee 3rd Meeting

August 6, 2020

Agenda


- Welcome/Meeting Protocols
- Previous PAC Meeting Follow-Up
- Public Engagement
- Existing Conditions Report Preview
- Transit Propensity Map of Collin County (Initial Draft)
- Use of Location-Based Services
 Data
- People Mover Locations

- Funding Options for Potential Legislative Request
- Irving to Frisco Rail Corridor Update
- Questions & Open Discussion
- Next Steps

August 6, 2020

Welcome/Meeting Protocols

- Welcome
- Meeting Protocols
 - Please keep your microphone muted unless speaking
 - Please enter your name and organization into the Chat Box
 - Please utilize the Raise your hand feature to ask a question or make a comment; you may also use the Chat Box for questions and comments



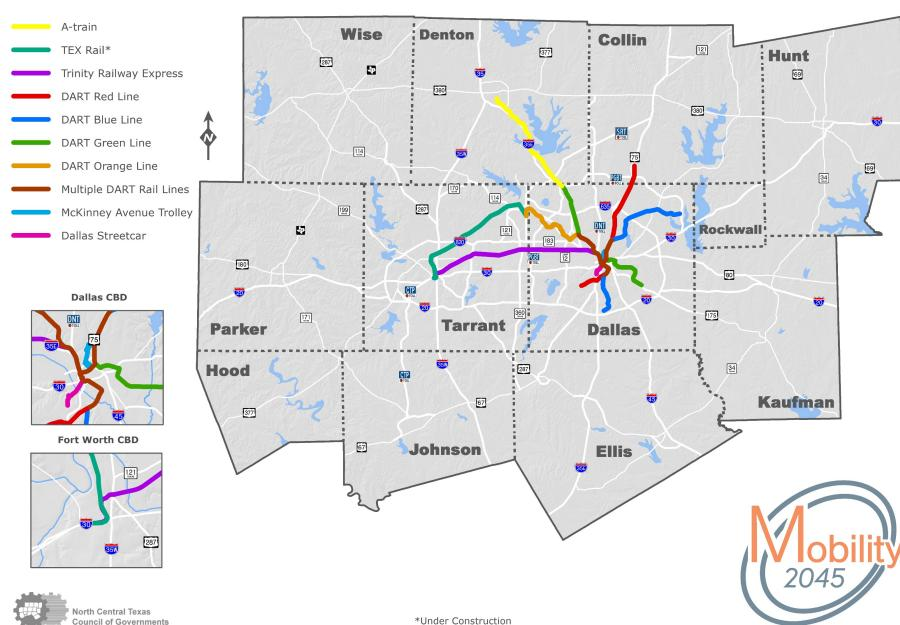
 If joining by phone, please hold your questions and comments until specified times during presentation

Previous PAC Meeting Follow-up

- Commissioner Webb
 - High-Speed Rail Connections to Collin County?
 - Light Rail Connection to McKinney Airport?
- Committee Structure

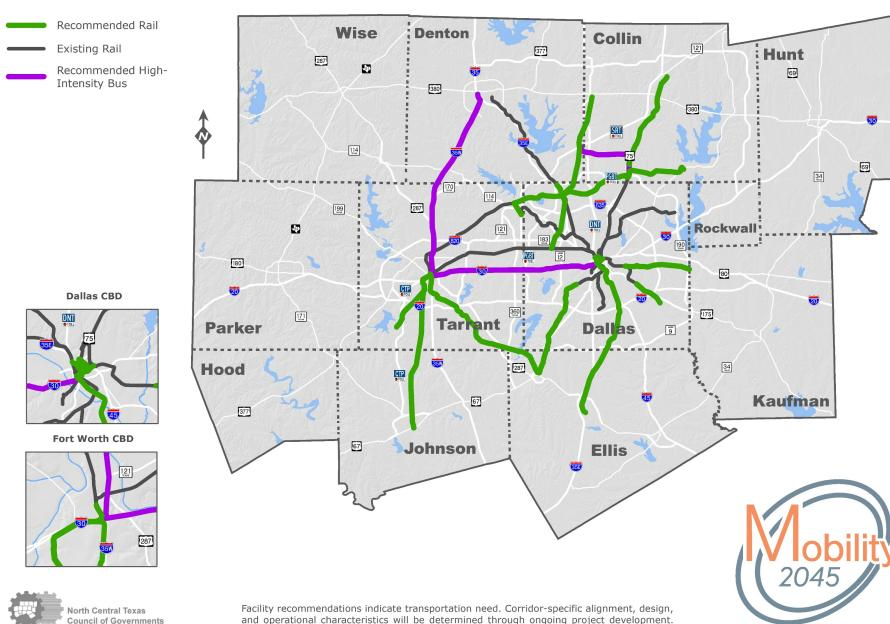
Discussed in Survey Results

Existing Rail Services

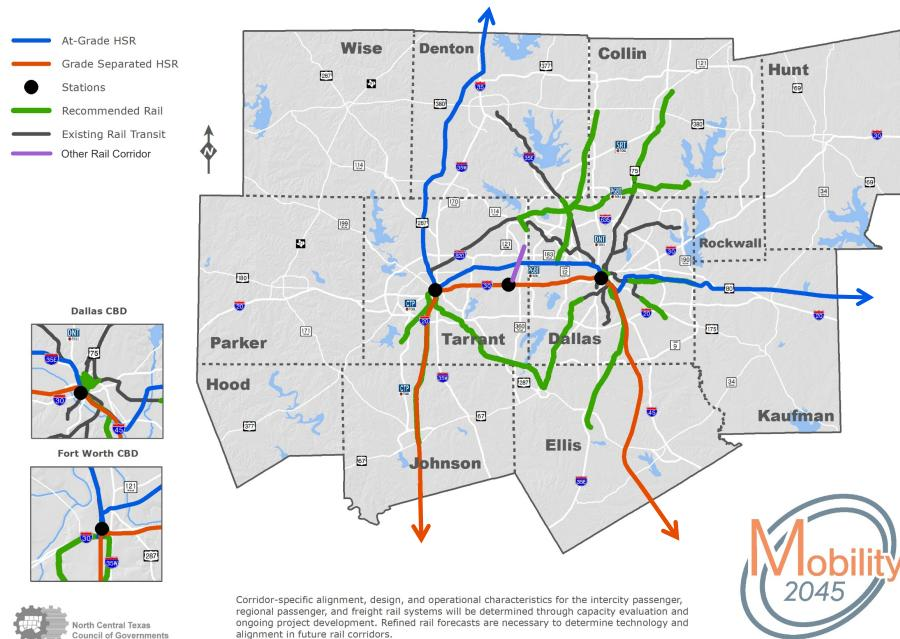


June 2018

Major Transit Corridor Recommendations



Mobility 2045 HSR and Rail Transit Recommendations





Public Engagement

- Survey Results
 - Continue to hold two separate committee meetings
- Public Engagement Tools
 - Online Toolkit:
 - One-page overview
 - Talking points and messaging
 - Study information
 - Materials for public meetings
 - Digital survey
 - Milestone email announcement

August 6, 2020

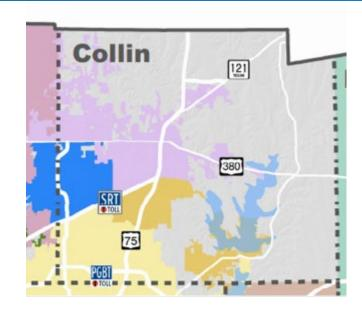
Collin County Transit Plan

Existing Conditions Preview



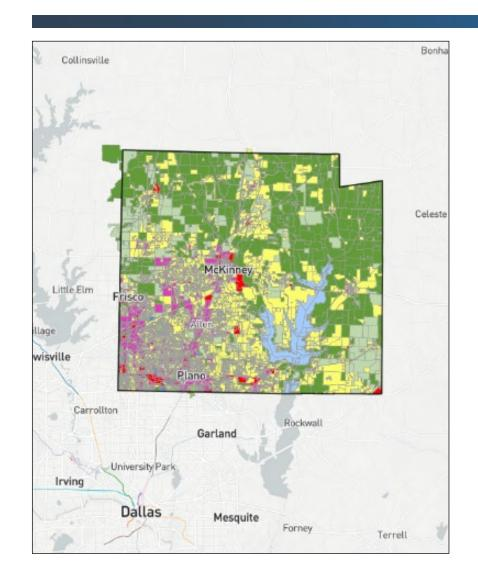
Collin County Transit Planning Study Existing Conditions Preview

- Existing Transit Services
 - DART
 - DART Collin County Rides
 - Frisco Demand Response Service
 - Collin County Transit (MUTD)
 - Other transportation services
- Future Transit Plans and Programs
- Summary of Related Studies and Plans





Collin County Transit Propensity Mapping



- Purpose: To visualize where transit makes the most sense in Collin County
- Based on:
 - Who has the highest <u>need</u>
 - Where is the highest <u>demand</u>
 - Where and why people want to use transit
 - Which services match best with which transit markets

Collin County Transit Propensity Factors - Transit Modes

Traditional Fixed Route Transit

- "Bread and butter of public transportation"
- Cost-effective when offered in transitsupportive areas
- Frequency is key



Collin County Transit Propensity Factors - Transit Modes





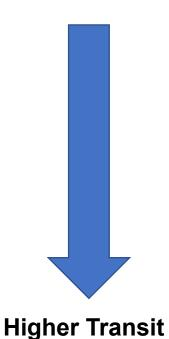




And more...

Transit and Development Types

Lower Transit Propensity



Propensity

Suburban Neighborhood – Low density single family subdivision



Compact Neighborhood 1 – Houses on smaller lots and town homes



Compact Neighborhood 2 – 2-3 floors typical, Surface parking, garden apartments, stacked flats



Urban Neighborhood 1 − 3-4 floors typical, surface and garage parking




Urban Neighborhood 2 – Greater than 4 floors, high density, high rise, urban places, garage parking

16

August 6, 2020

Lower Transit Propensity





Low Intensity Suburban – Strip commercial retail, low rise office, surface parking



Mid Intensity Commercial – 1-3 stories, surface and garage parking



Higher Intensity Commercial – 4 stories or greater, mid-rise, garage parking



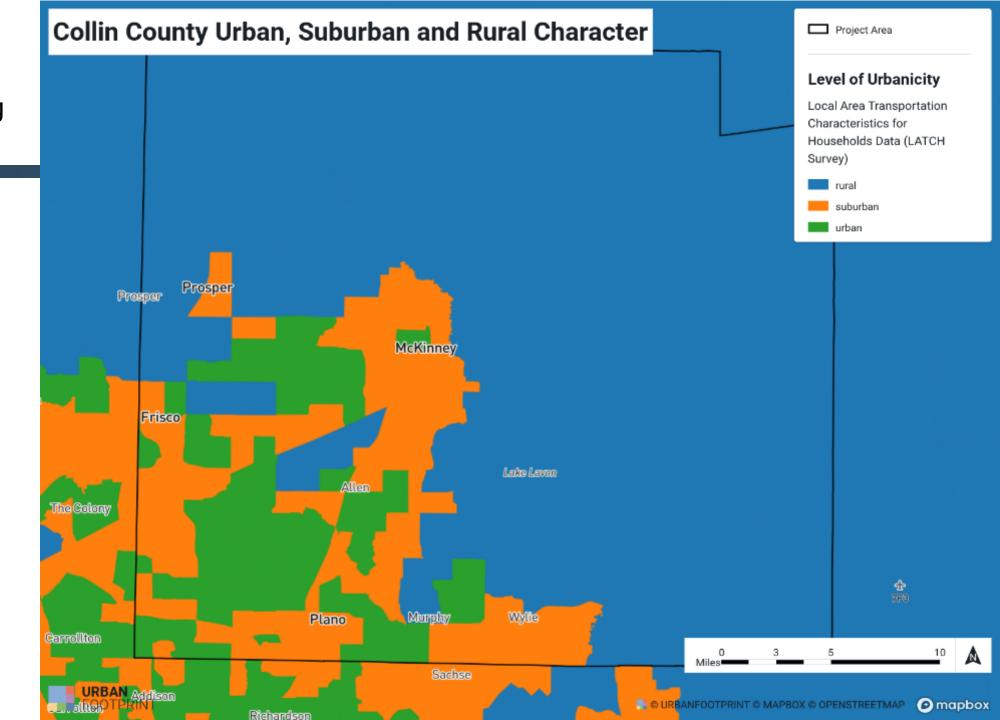


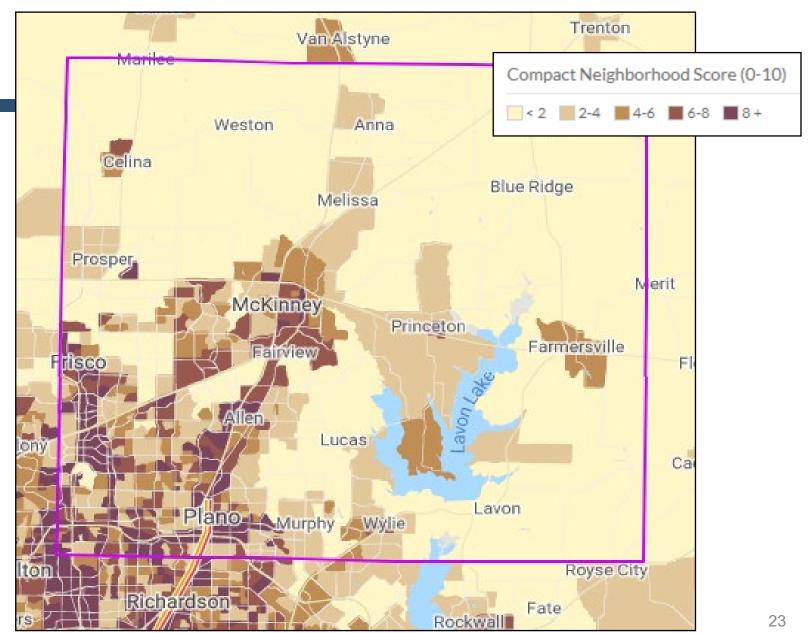
August 6, 2020

19



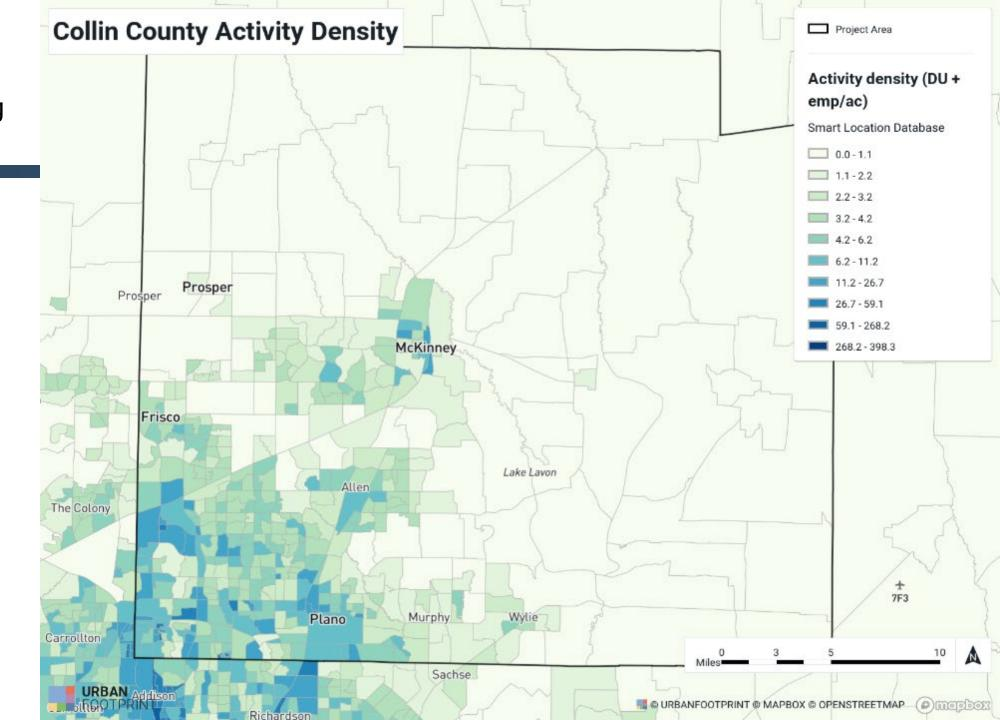
Transit Propensity Factors Physical Characteristics

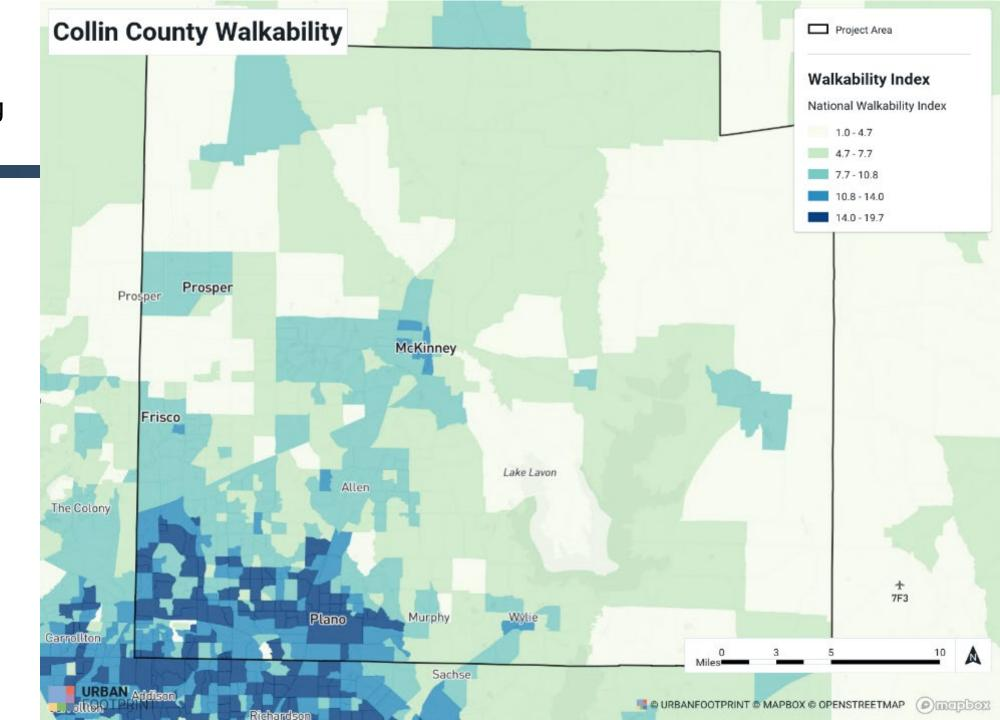


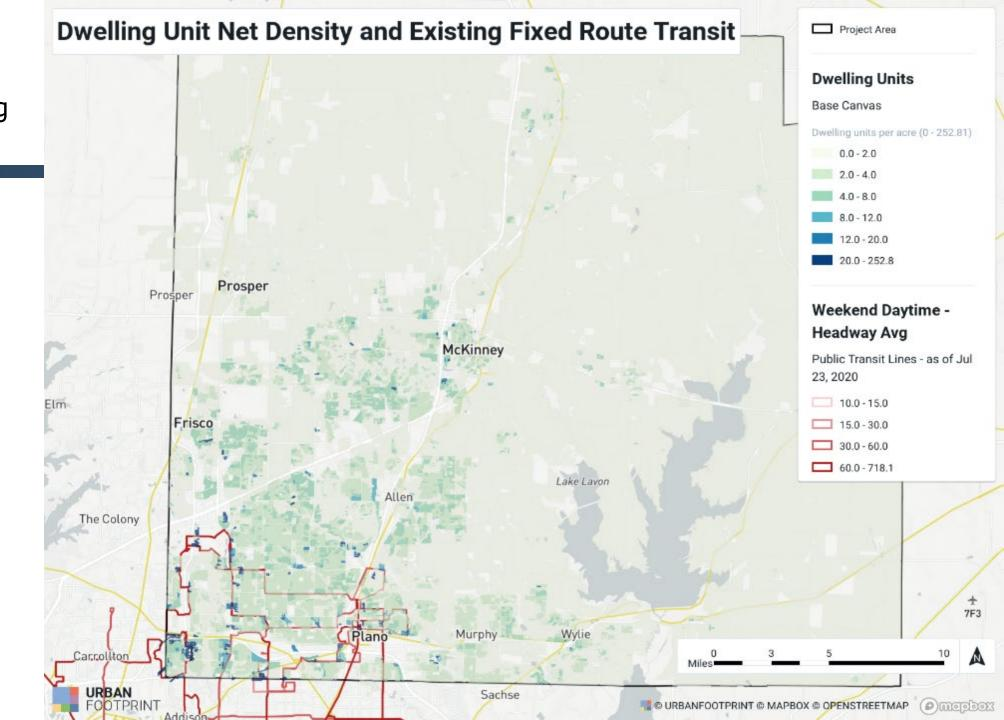


Source: https://htaindex.cnt.org/map/

August 6, 2020

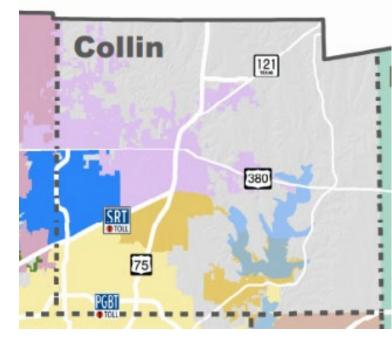






Collin County Transit Propensity - Initial Findings

- 'Traditional' Fixed Route Transit has Limited Role in Collin County
 - Near-Term (1-5 years)
 Within existing DART service area
 - Mid-Term Potential (5-10 years)
 In growing urban centers and on major developing corridors
 - Long-Term Potential (10+ years)
 Additional urban center and corridor service to create 'transit backbone' for the county
- Next Steps:
 - Continue to study transit markets
 - Assess near, mid-, and long-term potential for emerging transit modes and provide draft map for review





August 6, 2020

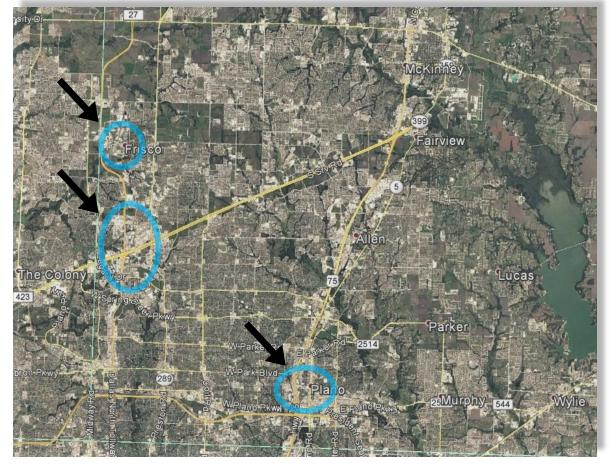
Use of Location-Based Services Data

- What is LBS Data?
- Entire Dallas-Fort Worth Region Economy of Scale
- Supplement NCTCOG's Travel Model
 - Analyze internal and external trips for Collin County
 - Fast-developing rural areas of county/evolving travel patterns
- Data Specifics
 - Provided by Cambridge Systematics
 - Data from first half of 2019
- Addressing COVID Effects

People Mover Locations

Initial Locations for Further Analysis

- Legacy East/Legacy West/ Stonebriar Center/The Star
- Downtown Frisco
- Collin Creek Mall/Downtown
 Plano
- Others?



Source: Google earth, imagery date c. 2016

People Mover Locations


- Methodology
 - Feasibility Analysis
 - Ridership Modeling
 - Template Study: Dallas Midtown
- Next Steps

Updated Demographics

Future Simulations

Funding Options

- Initial Assessment
 - Federal
 - State
 - Local
 - Other
- Schedule of Funding Options Request for Legislature



5307 Urbanized Area Funds	Formula funding for urban areas with populations over 50K.
5309 Capital Investment Grants	Discretionary competitive funding for major capital investments, including expanded rail, bus rapid transit, streetcar.
5310 Seniors and Individuals with Disabilities	Formula funding to states and large urban areas for needs of seniors and people with disabilities.
5311 Rural Area	Formula funding for areas with populations less than 50K.
5339 Buses and Bus Facilities	Formula and competitive based funding related to bus related projects. This can be used to rehabilitate and purchase buses and related equipment, as well as to construct bus-related facilities.
Better Utilizing Investments to Leverage Development (BUILD)	Competitive grant opportunity to invest planning and capital projects that will have a significant impact either regionally or locally.
CARES Act	Formula funding for COVID-19 response.
Accelerating Innovative Mobility	Supports projects to advance innovation in transit.
Access and Mobility Partnership Grant	Improve access to transit with health, transportation, and other providers to support innovative projects for transportation disadvantaged.
Congestion Mitigation and Air Quality Program (CMAQ)	Flexible funding for projects and programs to meet requirements of the Clean Air Act.
Integrated Mobility Innovation (IMI) Grant	Funding for projects that demonstrate innovative and effective practices, partnerships, and technologies to enhance public transit.

Federal Funding

State Infrastructure Bank Loans	Revolving loan fund that allows borrowers to access capital funds.
Transportation Reinvestment Zone	Captured ad valorem tax increments are set aside to finance transportation projects.
Regional Mobility Authority	Political subdivision formed by one or more counties to finance, acquire, design, construct, operate, maintain, expand, or extend transportation projects.
Transportation Development Credits	Federal funding tool that states can use to meet federal funding match requirements.

Local	Funding

Transit Fare Revenue	Revenue earned from carrying passengers.
Sales Tax	Legal authority of local governments to impose a dedicated tax.
Local Contribution	Funds allocated to transit out of general revenue rather than a dedicated transit fund.
In-Kind Contribution	Non-cash assets or services that have value that benefits those outside the contributor's organization.
Non-Transit Related Revenue	Earnings received from investments, rental of buildings or property, parking fees, development fees.
Local Motor Vehicle Registration Fees	Flat rate fee or fee based on the vehicle value.

Other	Funding
-------	---------

Auxiliary Transit Revenues	Advertisements on vehicles, fines for fare evasion.
Air Quality Surcharge	One-time charge of new vehicle based on the vehicles estimated lifespan.
Luxury Transportation Tax	Tax on yachts, private jets, and luxury vehicles that would help fund transportation.
Transit for Livable Communities	Funding for local areas to create station plans.
Value Capture	Capture future real estate values based on the enhancements from the project the fund construction.
Special Fuel Tax	Tax per volume of fuel sold rather than the cost of fuel.
Public Private Partnership	Collaboration between government and private sector that can be used to finance, build, and operate projects.
Tax Rate Election	Taxes that increase property tax to fund other projects.
University/Colleges	Partner with local university or college to fund transit.

Schedule for Legislature Request

- Request Advisory Committee Member Feedback
- Original deadline of October 1 for Funding Options

Irving to Frisco Rail Corridor Update

- Rail Coordination Efforts with BNSF
- Study Limits Northern Extension
- Station Screening Process
- Alternative Demographics at Station Locations
- Interlining Opportunities
- Similar Efforts
 - Public Engagement Tools
 - LBS Data
 - People Mover Locations
 - Funding Options

Questions & Open Discussion

- Public Engagement Tools
- Existing Conditions Report
- Transit Propensity Map
 - Criteria used
 - Mapping process
- LBS Data Services

- Additional People Mover Locations
- Funding Options
 - Additional options
 - Maintain or adjust schedule
- Other

Next Steps

- Finalize transit needs and market assessment
- Begin scenario development
- Prepare funding & implementation options for October 1 deadline

Next scheduled meeting is **September 3**

NCTCOG Team Contacts

Stakeholder Engagement

Rebekah Hernandez

Communications
Supervisor
(682) 433-0477
rhernandez@nctcog.org

Project Management

Michael Morris

Transportation Director (817) 695-9241 mmorris@nctcog.org

Kevin Feldt

Program Manager (817) 704-2529 kfeldt@nctcog.org

Brendon Wheeler

Senior Transportation Planner (682) 433-0478 bwheeler@nctcog.org

Travel Demand

Ying Cheng

Principal Transportation
Planner
(817) 608-2359
ycheng@nctcog.org