
SH 199 Corridor Master Plan <u>Volume III – Public and Stakeholder Involvement</u>



North Central Texas
Council of Governments

September 2017

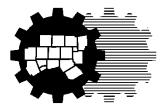
This Page Intentionally Left Blank.

What is NCTCOG?

The North Central Texas Council of Governments is a voluntary association of cities, counties, school districts, and special districts which was established in January 1966 to assist local governments in **planning** for common needs, **cooperating** for mutual benefit, and **coordinating** for sound regional development.

It serves a 16-county metropolitan region centered around the two urban centers of Dallas and Fort Worth. Currently the Council has **236 members**, including 16 counties, 168 cities, 24 independent school districts, and 28 special districts. The area of the region is approximately **12,800 square miles**, which is larger than nine states, and the population of the region is over **6.5 million**, which is larger than 38 states.

NCTCOG's structure is relatively simple; each member government appoints a voting representative from the governing body. These voting representatives make up the **General Assembly** which annually elects a 15-member Executive Board. The **Executive Board** is supported by policy development, technical advisory, and study committees, as well as a professional staff of 362.



NCTCOG's offices are located in Arlington in the Centerpoint Two Building at 616 Six Flags Drive (approximately one-half mile south of the main entrance to Six Flags Over Texas).

North Central Texas Council of Governments P. O. Box 5888 Arlington, Texas 76005-5888 (817) 640-3300

NCTCOG's Department of Transportation

Since 1974 NCTCOG has served as the Metropolitan Planning Organization (MPO) for transportation for the Dallas-Fort Worth area. NCTCOG's Department of Transportation is responsible for the regional planning process for all modes of transportation. The department provides technical support and staff assistance to the Regional Transportation Council and its technical committees, which compose the MPO policy-making structure. In addition, the department provides technical assistance to the local governments of North Central Texas in planning, coordinating, and implementing transportation decisions.

Prepared in cooperation with the Texas Department of Transportation and the US Department of Transportation, Federal Highway Administration, and Federal Transit Administration.

"The contents of this report reflect the views of the authors who are responsible for the opinions, findings, and conclusions presented herein. The contents do not necessarily reflect the views or policies of the Federal Highway Administration, the Federal Transit Administration, or the Texas Department of Transportation."

NCTCOG Executive Board 2017-2018

President Tom Lombard Councilmember

City of North Richland Hills

Vice-President **Kevin Strength**

Mayor

City of Waxahachie

Secretary-Treasurer J.D. Clark

County Judge Wise County

Past President Lissa Smith

Previous Mayor Pro-Tem

City of Plano

Kelly Allen Gray Councilmember City of Fort Worth

Douglas Athas

Mayor

City of Garland

Clay Jenkins County Judge Dallas County

Lee M. Kleinman Councilmember City of Dallas

Curtistene McCowan

Mayor

City of DeSoto

Bobbie Mitchel Commissioner **Denton County**

Nick Sanders

Mayor

Town of Trophy Club

Keith Self County Judge Collin County

Ray Smith

Mayor Town of Prosper

Paul Voelker

Mayor City of Richardson

B. Glen Whitley County Judge **Tarrant County**

Kathrvn Wilemon Councilmember City of Arlington

Bruce Wood County Judge Kaufman County

Ex Officio, Nonvoting Member Representative Ron Simmons

Member of the Texas

Legislature

Regional Transportation Council 2017-2018

Rob Franke, P.E., Chair

Mayor, City of Cedar Hill

Gary Fickes, Vice Chair

Commissioner, Tarrant County

Andy Eads, Secretary

Commissioner, Denton County

Douglas Athas

Mayor, City of Garland

Sara Bagheri

Mayor Pro Tem, City of Denton

Carol Bush

County Judge, Ellis County

Loyl C. Bussell, P.E.

Acting District Engineer, Texas
Department of Transportation, Fort Worth

District

Mike Cantrell

Commissioner, Dallas County

Jeff Cheney

Mayor, City of Frisco

David L. Cook

Mayor, City of Mansfield

Rudy Durham

Mayor, City of Lewisville

Charles Emery

Chairman, Denton County Transportation

Authority

Kevin Falconer

Mayor, City of Carrollton

George Fuller

Mayor, City of McKinney

Sandy Greyson

Councilmember, City of Dallas

Mojy Haddad

Board Member, North Texas Tollway

Authority

Roger Harmon

County Judge, Johnson County

Clay Lewis Jenkins

County Judge, Dallas County

Rob Jensen

Mayor, City of Grand Prairie

Jungus Jordan

Councilmember, City of Fort Worth

Lee M. Kleinman

Councilmember, City of Dallas

Harry LaRosiliere

Mayor, City of Plano

David Magness

Commissioner, Rockwall County

Scott Mahaffey

Chairman, Fort Worth Transportation

Authority

B. Adam McGough

Councilmember, City of Dallas

William Meadows

Board Vice Chair, Dallas Fort Worth International Airport

Steve Mitchell Councilmember, City of Richardson

Cary Moon

Councilmember, City of Fort Worth

Stan Pickett

Mayor, City of Mesquite

Mark Riley

County Judge, Parker County

Kelly Selman, P.E.

District Engineer, Texas Department of Transportation, Dallas District

Gary Slagel

Board Secretary, Dallas Area Rapid

Transit

Mike Taylor

Councilmember, City of Colleyville

Stephen Terrell

Mayor, City of Allen

T. Oscar Trevino Jr., P.E.

Mayor, City of North Richland Hills

William Tsao, P.E.

Citizen Representative, City of Dallas

Oscar Ward

Councilmember, City of Irving

Duncan Webb

County Commissioner, Collin County

B. Glen Whitley

County Judge, Tarrant County

Kathryn Wilemon

Councilmember, City of Arlington

W. Jeff Williams

Mayor, City of Arlington

Ann Zadeh

Councilmember, City of Fort Worth

Surface Transportation Technical Committee

Todd Plesko, Chair Vice President of Planning and Development Dallas Area Rapid Transit

FOREWORD

This report for the SH 199 Corridor Master Plan has been prepared in accordance with current regulations and best planning practices. The structure of this document includes four volumes.

- Volume I Final Report includes an executive summary and seven sections documenting the study analyses and technical memorandums.
- Volume II includes the mapping of the social, economic, natural environment, and other physical conditions within the study area.
- Volume III documents the meetings and coordination efforts associated with the study, along with comments received from the public and stakeholders.
- Volume IV is compilation of the 18 technical memorandums developed during the SH 199 Corridor Master Plan.

This Page Intentionally Left Blank.

TABLE OF CONTENTS

1.0	Introducti	on	III-1					
2.0	Overview	of Public and Stakeholder Involvement	III-1					
3.0	3.1 Sta 3.2 Sta 3.3 Sta 3.4 Sta 3.5 Sta 3.6 Sta	der Steering Committee	III-2 III-3 III-4 III-4 III-4					
4.0	4.1 Up 4.2 Txl 4.3 Cit; 4.4 Lak 4.5 Riv 4.6 Cit; 4.7 FW 4.8 Tai 4.9 Cit; 4.10 Cit; 4.11 Cit; 4.12 Txl 4.13 For 4.14 For Ma	date Meetings. DOT Fort Worth, March 23, 2016	III-5 III-5 III-6 III-7 III-8 III-9 III-10 III-11 III-11					
5.0	5.1 Co	ity Meetingsmmunity Meeting No. 1, October 24, 2016mmunity Meeting No. 2, May 31, 2017	III-13					
6.0	0 Briefings and Presentations							
7.0	Documen	tation of Comments	III-14					
		APPENDICES						
Appe Appe Appe	endix III-A endix III-B endix III-C endix III-D endix III-E	Stakeholder Steering Committee Summaries Coordination Meeting Summaries Community Meeting Summaries Presentations and Briefings Comments						

LIST OF TABLES

Table III-1.	SH 199 Meetings and Presentations	III-1
Table III-2.	Summary of Comments by Topic	III-15

1.0 INTRODUCTION

State Highway 199 (SH 199) has been identified as a vital regional transportation facility in northwest Tarrant County. Through previous studies, visionary concepts to balance mobility and accessibility improvements with economic development were developed. To help make these visions a reality, this study (SH 199 Corridor Master Plan) was initiated to produce a corridor master plan that would provide a basis for future design and construction.

Early agency coordination and public involvement are vital elements to any transportation planning study. Even though the efforts conducted for the SH 199 Corridor Master Plan were not part of a formal National Environmental Policy Act (NEPA) process, it was anticipated that the study could be used as a basis for future NEPA documents and engineering under the Planning and Environmental Linkages (PEL) approach. PEL represents a collaborative and integrated approach to transportation decision making that 1) considers environmental, community, and economic goals early in the transportation planning process and 2) uses the information, analysis, and products developed during planning to inform the environmental review process. To achieve this, a multi-disciplined team of planners, engineers, landscape architects, and economic specialists was assembled to work on the SH 199 Master Corridor Plan Study. The team evaluated the existing physical, traffic, and economic market conditions to develop a corridor design to address drainage, urban design/streetscape, and multimodal safety.

This volume provides a record of the meetings and comments received during the SH 199 Corridor Master Plan. The objective is to use this information, along with the technical analysis conducted, to lay the groundwork for future SH 199 engineering and environmental studies.

2.0 OVERVIEW OF PUBLIC AND STAKEHOLDER INVOLVEMENT

The SH 199 Corridor Master Plan process included soliciting input and ideas from project stakeholders and the community. Stakeholders included the cities of Lake Worth, Sansom Park, River Oaks, and Fort Worth; Tarrant County; Fort Worth Transportation Authority (FWTA); Naval Air Station Fort Worth Joint Reserve Base (NAS Fort Worth JRB); Texas Department of Transportation (TxDOT); Tarrant Regional Water District (TRWD); and the US Army Corps of Engineers (USACE).

Almost 30 meetings, briefings, and presentations were held to gain knowledge and input from local governments and the public throughout the study (see Table III-1). Meetings were held at key points in the study process to engage stakeholders and the public in the discussion of community ideas for the SH 199 corridor. The subsequent sections document the local government and stakeholder coordination, public meetings, briefings, and presentations conducted as part of the SH 199 study.

Table III-1. SH 199 Meetings and Presentations

Date	Meeting or Presentation	Section of this Document				
June 4, 2015	Stakeholder Update Meeting	Section 4.1				
March 23, 2016	TxDOT Coordination Meeting	Section 4.2				
July 28, 2016	Stakeholder Steering Committee No. 1	Section 3.1				
August 15, 2016	City of Sansom Park	Section 4.3				
August 18, 2016	City of Lake Worth	Section 4.4				
August 22, 2016	City of River Oaks	Section 4.5				
September 1, 2016	Stakeholder Steering Committee No. 2	Section 3.2				
September 29, 2016	Stakeholder Steering Committee No. 3	Section 3.3				

Table III-1. SH 199 Meetings and Presentations (cont.)

	Ĭ I	Section of this				
Date	Meeting or Presentation	Document				
October 24, 2016	Community Meeting No. 1	Section 5.1				
October 25, 2016	City of Sansom Park	Section 4.6				
October 25, 2016	FWTA	Section 4.7				
October 25, 2016	Tarrant County	Section 4.8				
October 26, 2016	City of Fort Worth	Section 4.9				
October 26, 2016	City of Lake Worth	Section 4.10				
October 26, 2016	City of River Oaks	Section 4.11				
October 27, 2016	Stakeholder Steering Committee No. 4	Section 3.4				
January 23, 2017	NAS Fort Worth JRB Regional Coordination Meeting	Section 6.0				
January 24, 2017	TxDOT Coordination Meeting	Section 4.12				
January 26, 2017	Stakeholder Steering Committee No. 5	Section 3.5				
February 23, 2017	Coffee and Conversation with Mayor Jim Barnett	Section 6.0				
February 23, 2017	Fort Worth Pedestrian and Bicycle Advisory Commission	Section 4.13				
March 29, 2017	Fort Worth Pedestrian and Bicycle Advisory Commission	Section 4.14				
April 20, 2017	Stakeholder Steering Committee No. 6	Section 3.6				
April 27, 2017	Sansom Park Business Appreciation Luncheon	Section 6.0				
May 9, 2017	Fort Worth City Council	Section 6.0				
May 23, 2017	Tarrant County Commissioners Court	Section 6.0				
May 31, 2017	Community Meeting No. 2	Section 5.2				
June 29, 2017	TRWD and USACE Coordination Meeting	Section 4.14				
August 24, 2017	Stakeholder Steering Committee No. 7	Section 3.7				

3.0 STAKEHOLDER STEERING COMMITTEE

To help guide the development of the corridor master plan, a Stakeholder Steering Committee was established. The committee included representatives from TxDOT; Tarrant County; cities of Lake Worth, Sansom Park, River Oaks, and Fort Worth; NAS Fort Worth JRB; FWTA; Castleberry Independent School District; and North Central Texas Council of Governments (NCTCOG). This committee was created to provide input during the decision-making process. Seven meetings were held over the course of the study. The following sections briefly summarize these meeting. Supporting information from these meetings (meeting minutes, signin sheets, meeting agendas, presentation, etc.) are included in Appendix III-A.

3.1 STAKEHOLDER STEERING COMMITTEE MEETING NO. 1, JULY 28, 2016

The agenda items included discussions on the scope and purpose of the SH 199 Corridor Master Plan, the recommendations of the recently published River Oaks Boulevard Corridor Master Plan, and a review of data collected (existing conditions, projected traffic volumes, accident data, and drainage assessment). To gather stakeholder input, the consultant team asked the attendees the following three questions regarding the condition of the SH 199 corridor. The following summarizes the responses received.

What is great?

- Adjacent neighborhood
- Redevelopment opportunities
- Vistas and views

- Efficiency and presence of mass transit
- Trinity River Vision/Panther Island development
- Walmart investment

What are challenges?

- Number of driveways
- Drainage infrastructure
- Pedestrian accessibility
- Number of auto-related developments
- Development on natural edge
- Vehicular speed

What are opportunities?

- Existing right-of-way width
- Linear form based code
- Pedestrian and bicycle accommodations with park connectivity
- FWTA Park and Ride at IH 820 and SH 199
- Anchor sites for development that bring customers to corridor
- Better defined site access

In addition to answering the questions, FWTA staff mentioned the importance of making access to bus transit safer. City of Fort Worth staff expressed interest in preserving existing topography and utilizing the current retaining walls near the University Drive intersection as a public art opportunity.

Three stakeholders (city of Samson Park, city of Lake Worth, and city of River Oaks) were unable to attend the meeting and NCTCOG held follow-up meetings to brief these cities on the first stakeholder steering committee meeting and to solicit their input on the existing conditions and future of the SH 199 corridor (see Sections 4.3 through 4.6).

3.2 STAKEHOLDER STEERING COMMITTEE MEETING NO. 2, SEPTEMBER 1, 2016

The meeting included a review of input from the first stakeholder steering committee meeting, traffic assessment of future volumes and levels-of-service, and drainage improvement opportunities. The primary topic discussed was the findings and the opportunities of the economic assessment.

During the presentation, the group discussions revolved around both the traffic assessment and the economic assessment. During the open discussion about the traffic assessment, the city of Fort Worth suggested that the improvements to SH 199 include linkages from schools, trails, and community centers to proposed development nodes. In addition, NCTCOG recommended that the parkway and alignment vary throughout the corridor to add character and to complement the local context. During the open discussion about the economic assessment, the design team suggested that public policy help change the market and redevelop the corridor. In addition, the city of Fort Worth identified the need for a strong private partner to assist in the redevelopment process. The city of Fort Worth also expressed the importance of prioritizing development to obtain the highest and best use of property.

3.3 STAKEHOLDER STEERING COMMITTEE MEETING NO. 3, SEPTEMBER 29, 2016
The agenda items included reviewing the previous stakeholder steering committee meeting comments and traffic assessment task. Based on 2040 projected traffic volumes, the consultant team recommended a six-lane roadway section from IH 820 to University Drive and a four-lane section from University Drive to Belknap Street. In addition to SH 199 improvements, the team described recommendations for improvements at Roberts Cut Off Road and Long Avenue to improve intersection level-of-service.

NCTCOG reinforced the importance of providing multimodal transportation options to both existing and proposed facilities. The city of Fort Worth and TxDOT discussed the use of dynamic lane assignments that could vary during morning peak, evening peak, and unique traffic situations.

- 3.4 STAKEHOLDER STEERING COMMITTEE MEETING NO. 4, OCTOBER 27, 2016
 The meeting topics included a review of community and stakeholder feedback received at meetings held earlier in the week; recommendations for the roadway cross section (including vehicular travel lanes, a separated bike lane, and pedestrian accommodations); possible linkages to improve the regional multimodal transportation network; and conceptual design at key intersections. A NAS Fort Worth JRB representative recommended the installation of a FWTA transit stop and a bike share station near the base entrance. It was proposed that these improvements would help reduce the number of local vehicle miles traveled and encourage multimodal transportation. The city of Fort Worth and Tarrant County representatives recommended that the consultant team investigate the possibility of a pedestrian and bicycle connection from SH 199 to the Trinity Trails through Rockwood Golf Course.
- 3.5 STAKEHOLDER STEERING COMMITTEE MEETING NO. 5, JANUARY 26, 2017
 The meeting agenda covered regional updates, intersection alternatives at Roberts Cut Off
 Road, potential corridor cross sections at different locations within the project limits, and urban
 design and streetscape preference survey. Attendees showed preference toward durable
 materials, branding with site elements, pedestrian spaces, public art, light-emitting diode
 lighting, and maintaining the historic Northside theme in the SH 199 streetscape.

The city of Fort Worth mentioned that if the retaining wall between the SH 199 roadway and the Grand Avenue Historic District needed to be removed that it should be replaced with a decorative retaining wall that would include a mural, public art, or a color and pattern theme similar to themes in the area. In addition, TxDOT recommended that the consultant team review the option to reduce the median width within the 120-foot right-of-way section of SH 199. By reducing the median, there would potentially be less impacts to the Grand Avenue Historic District and the Rockwood Golf Course.

3.6 STAKEHOLDER STEERING COMMITTEE MEETING NO. 6, APRIL 20, 2017

The agenda items included updates on recent project coordination meetings, regional updates, economic assessment recommendations, and urban design concepts. The attendees showed support for the locations and approaches to the potential development nodes. The attendees noted the challenge of the three city limit lines at SH 199 and Roberts Cut Off Road. The city of Fort Worth requested that the development node at SH 199 and SH 183 be updated so that it does not show large retail to the east of the existing Walmart building. Instead, the city of Fort Worth preferred a depiction of a mixed-use development in its place. The attendees showed support for the urban design concepts outlined in the presentation. The city of Fort Worth also requested that the outside lane widths be reduced from 15 feet to 12 feet because the proposed project consists of a 10-foot sidewalk that would serve as a facility for cyclists and pedestrians.

The design team clarified that the corridor master plan document would include potential low impact development types and opportunities.

3.7 STAKEHOLDER STEERING COMMITTEE MEETING NO. 7, AUGUST 24, 2017

The meeting topics involved a review of recent project meetings and presentations, including a meeting with the USACE and TRWD, technical memorandums completed and under development, and status and schedule of the final report. TxDOT staff and project team members also provided an overview of the schematic design and environmental documentation (NEPA) efforts for SH 199 from IH 820 to White Settlement Road and the SH 199 and IH 820 interchange.

During the committee meeting, the attendees showed support for the progress of the SH 199 Corridor Master Plan and TxDOT work to date. The city of Fort Worth requested that the urban design and economic development opportunities be considered when evaluating alternatives for the TxDOT design projects. As the meeting concluded, NCTCOG and the consultant team requested that the meeting attendees continue to be engaged during the planning, design, and construction phases of both the SH 199 and SH 183 projects.

4.0 COORDINATION MEETINGS

As needed, additional coordination meetings were held with local governments and agencies to understand the challenges and the opportunities in the SH 199 corridor.

4.1 STAKEHOLDER UPDATE MEETING, JUNE 4, 2015

Shortly after issuing the Request for Proposals to hire a consultant to conduct the SH 199 Corridor Master Plan, NCTCOG held a kick-off meeting with the cities along the corridor, Tarrant County, and TxDOT. The purpose of the meeting was to discuss the proposed scope of work and study schedule. Additionally, NCTCOG staff reviewed the steps and schedule for the selection of the consultant. Potential locations and notifications for public meetings, future briefings to city councils and commissioner's courts were discussed along with community involvement. The cities expressed excitement for the opportunity for redevelopment but were concerned about the loss of revenue during construction. There was a request for TxDOT to begin the schematic and environmental process as soon as possible. The meeting agenda and sign-in sheet are included in Appendix III-B.

4.2 TxDOT COORDINATION MEETING, MARCH 23, 2016

NCTCOG staff met with the staff from the TxDOT North Area Office to discuss the scope and design considerations for the SH 199 study. TxDOT mentioned they have had inquiries about driveway access and know there are issues in the corridor related to drainage, parking in the state right-of-way, and the poor condition of the pavement. TxDOT would like to see a six-lane section built to current standards. Access management will be a challenge. Inlets should meet 10-year design criteria and cross drainage should meet 25-year. On the concept of low-impact drainage design, this seems to be better suited for a more urban/downtown area; the life-cycle and maintenance costs need to be addressed.

4.3 CITY OF SAMSON PARK MEETING, AUGUST 15, 2016

Representatives from Sansom Park were not in attendance at the first Stakeholder Steering Committee meeting held on July 28, 2017. NCTCOG held a follow-up meeting with the city (Greg Huston, City Manager, and Ron Douglas, Director of Community Development) to brief staff on the project and solicit input. The presentation from the Stakeholder Steering Committee was shown and the same questions were asked. What is great?

 The roadway itself and its historical background. It would be good to retain the road's heritage through Samson Park as "Thunder Road", a historical name for this section of SH 199.

What are the challenges?

- The absence of a raised median and curbs to direct traffic flow may contribute to accidents.
 Crossover issues at the non-signalized intersections of Norfleet Street and Cheyenne
 Street. The turn lanes seem to be too short.
- The biggest challenge is creating a thoroughfare to move traffic but that allows people to still easily exit the roadway and shop.
- Some businesses are not meeting the parking criteria because of parcel size.
- Drainage and flooding is a significant problem.

What are the opportunities?

Opportunities for mixed-use development. Would like to highlight "mom and pop" stores
versus large "box-style" commercial development. The mayor would like to create an urban
village feel with businesses sited closer to the roadway with parking in back. The area
surrounding the roadway is primed for redevelopment. Focus on a retail-friendly corridor.

What does success look like?

• A vibrant mixed-use retail corridor with pedestrians and cyclists.

This meeting has been documented as part of the Stakeholder Steering Committee Meeting No.1 Technical Memorandum included in Appendix III-A.

4.4 LAKE WORTH – AUGUST 18, 2016

Representatives from Lake Worth were not in attendance at the first Stakeholder Steering Committee meeting held on July 28, 2017. NCTCOG held a follow-up meeting with the city (Brett McGuire, City Manager, and Debbie Whitley, Assistant City Manager/Director of Finance) to brief staff on the project and solicit input. The presentation from the Stakeholder Steering Committee was shown and the same questions were asked.

What is great?

- The current roadway through Lake Worth is great!
- No major drainage or traffic issues in Lake Worth.

What are the challenges?

The increased traffic volumes and future volumes. High peak hour traffic volumes.
 Drainage, property access, and lot size in the southern portion of the corridor.

What are the opportunities?

 To create a new roadway done correctly: slow down traffic, fix drainage in other parts of the corridor, and improve access.

What does success look like?

A commercial corridor that people utilize and provides good access to businesses.

This meeting has been documented as part of the Stakeholder Steering Committee Meeting No.1 Technical Memorandum included in Appendix III-A.

4.5 RIVER OAKS - AUGUST 22, 2016

Representatives from River Oaks were not in attendance at the first Stakeholder Steering Committee meeting held on July 28, 2017. NCTCOG held a follow-up meeting with the city (Marvin Gregory, City Administrator) to brief staff on the project and solicit input. The presentation from the Stakeholder Steering Committee was shown and the same questions were asked.

What is great?

• The plethora of areas for redevelopment. The traffic flow is good.

What are the challenges?

- Traffic flow through intersections needs improvement; Roberts Cut Off Road and SH 199 is particularly bad.
- Some drainage easements and channels around SH 199 are of unknown ownership; improvements to these systems in the past have been difficult because of the unknown ownership. Most of the drainage areas in River Oaks are privately owned.
- Economic development is a challenge. Most of the infrastructure for the corridor still needs improvements to make it attractive to businesses; it is currently not attractive.

What are the opportunities?

• Economic development when the infrastructure is improved, as well as improved transportation to downtown Fort Worth.

What does success look like?

• A corridor that supports both economic development and creates a modern infrastructure.

This meeting has been documented as part of the Stakeholder Steering Committee Meeting No.1 Technical Memorandum included in Appendix III-A.

4.6 CITY OF SANSOM PARK, OCTOBER 25, 2016

The city was asked for information and insight on existing plans, known projects, and existing conditions that could influence the recommendations of the SH 199 Corridor Master Plan. In addition, the city was asked to describe ideas that they may not embrace or support and how the proposed improvements can be recommended to assist the organization with their vision of the corridor. During the project meeting, the city of Sansom Park provided the following input:

- Parking in rear of development should be relocated with minimal parking along SH 199 with a preference of store fronts along right-of-way and sidewalks.
- Separated bike lane, shared-use path, or enhanced sidewalk is preferred within the SH 199 right-of-way.
- A walkable corridor to attract businesses and customers is preferred.
- The development of multi-family, urban dwelling opportunities is a priority.
- The consolidation of driveways for property access and corridor safety is favored.
- A raised median with appropriately sized turn lanes to assist with access management and safety should be considered. Limit the number of cross overs.
- Because of maintenance cost, prefer drought tolerant plants in the median.
- Roadway and pedestrian lighting should be implemented to encourage safety for all users.
- The SH 199 development should be considered the "downtown" or city center for the city of Sansom Park. Biway Street is the city's center and needs to be a focus point for the city.

- The city has established a tax increment financing district and is working on an overlay district.
- The city wants to attract "mom and pop" types of businesses.
- Vehicular speeds are a challenge to making this an attractive corridor for all users.
- Roberts Cut Off Road, Biway Street, and Skyline Drive are the major north and south corridors for the city of Sansom Park along SH 199.
- There is a lot of history with the SH 199 corridor (Thunder Road) and the city has tried a rebranding effort with breweries and restaurants.

This meeting has been documented as part of the October 2016 Stakeholder Coordination Meeting's Technical Memorandum included in Appendix III-B.

4.7 FWTA, OCTOBER 25, 2016

FWTA staff was asked for information and insight on existing plans, known projects, and existing conditions that could influence the recommendations of the SH 199 Corridor Master Plan. In addition, FWTA staff was asked to describe ideas that they may not embrace or support and how the proposed improvements can be recommended to assist the organization with their vision of the corridor. During the project meeting, FWTA provided the following input:

- SH 199 is planned as an express bus corridor, a premium type service with real time arrival kiosks and enhanced bus stops. Premium service would have a higher level-of-service (15minute headways or better) and may have limited stops.
- An opportunity for a park-and-ride at the IH 820 and SH 199 intersection has been identified.
- SH 199 corridor is Route 46 within the FWTA system.
- Service changes to bus routes are planned to be implemented in March/April 2017.
- No bus pullouts are expected along SH 199, except at the transfer stations at the intersection of SH 183 and at commercial developments (e.g., Walmart) where transit riders may need to load larger quantities of goods.
- FWTA has received complaints regarding the lack of pedestrian accommodations along SH 199. There needs to be a focus on pedestrian elements in the corridor.
- The SH 199 improvements could be planned to have TxDOT build the concrete bus shelter pad and FWTA could provide the shelter infrastructure.
- Far-side bus stop locations are preferred, but the context of the bus stop should be considered.
- Currently, bikes can be mounted on the front of the buses, but no bike parking is available at the bus stops.
- FWTA will work with the project team during the schematic phase to finalize the locations of the bus stops.

This meeting has been documented as part of the October 2016 Stakeholder Coordination Meeting's Technical Memorandum included in Appendix III-B.

4.8 TARRANT COUNTY, OCTOBER 25, 2016

The county was asked for information and insight on existing plans, known projects, and existing conditions that could influence the recommendations of the SH 199 Corridor Master Plan. In addition, the county was asked to describe ideas that they may not embrace or support and how the proposed improvements can be recommended to assist the organization with their vision of the corridor. During the project meeting, Tarrant County provided the following input:

- Six vehicular travel lanes from University Drive to Belknap Street should be considered in the plan.
- Off-street bicycle accommodations are preferred due to the speed and volume of the motor vehicles traveling this corridor.
- The number and width of driveways within the corridor is a concern.
- Tarrant County is working with multiple cities to update the low density, multi-family housing in the area.
- Reduction of the driveways and the inclusion of bike lanes may impact businesses along the corridor.
- Project team should explore the layout of Rockwood Golf Course because it is understood
 that a tee box and green may have been aligned such that players would be hitting toward
 the SH 199 roadway.
- Multiple businesses currently encroach on the SH 199 right-of-way.
- The development of Panther Island and the associated increased traffic along SH 199 because of the development is a concern.
- Roundabouts are not preferred along SH 199.
- The project team should not lose focus on the need to move people towards northwest Tarrant County.

This meeting has been documented as part of the October 2016 Stakeholder Coordination Meetings Technical Memorandum included in Appendix III-B.

4.9 CITY OF FORT WORTH, OCTOBER 26, 2016

The city was asked for information and insight on existing plans, known projects, and existing conditions that could influence the recommendations of the SH 199 Corridor Master Plan. In addition, the city was asked to describe ideas that they may not embrace or support and how the proposed improvements can be recommended to assist the organization with their vision of the corridor. During the project meeting, the city of Fort Worth provided the following input:

- The city is trying to move away from on-street bicycle facilities.
- Bicycle and pedestrian connections to the Trinity Trails were requested.
- The Fort Worth Pedestrian and Bicycle Advisory Commission should be briefed.
- Grade-separated intersection at SH 183 and SH 199 is not preferred.
- Project team should explore traffic signal synchronization, especially during peak hour periods.
- Drainage issues exist in Sansom Park, River Oaks, and Fort Worth where multiple cross culverts are only sized to convey two-year to five-year storm events.
- Xeriscape for the median landscaping is recommended.
- A historical survey is recommended to avoid conflicts and to assist in the conceptual design.
- There is an interest in weaving the local history into urban design elements.
- Need to coordinate with the Tarrant Regional Water District and US Army Corps of Engineers on bridge over the West Fork of the Trinity River.
- Low impact development drainage alternatives should be explored.

This meeting has been documented as part of the October 2016 Stakeholder Coordination Meetings Technical Memorandum included in Appendix III-B.

4.10 CITY OF LAKE WORTH, OCTOBER 26, 2016

The city was asked for information and insight on existing plans, known projects, and existing conditions that could influence the recommendations of the SH 199 Corridor Master Plan. In addition, the city was asked to describe ideas that they may not embrace or support and how the proposed improvements can be recommended to assist the organization with their vision of the corridor. During the project meeting, the city of Lake Worth provided the following input:

- Roberts Cut Off Road sees a high volume of eastbound to southbound vehicular movements during the morning peak hour.
- Roberts Cut Off Road sees a high volume of northbound to westbound vehicular movements during the evening peak hour.
- Pedestrian and bicycle accommodations outside of the six vehicular travel lanes are recommended and a connection to Marion Sansom Park would be beneficial to users.
- The lack of pedestrian and bicycle accommodations at the IH 820 intersection of SH 199 is a concern. Not supportive of bike lanes or on-street bicycle accommodations.
- Intersection of SH 199 and Roberts Cut Off Road has many crashes (pedestrian, bicycle, and motor vehicles) with multiple fatalities.
- Low maintenance landscape improvements should be made.
- Sight distance should be considered by the project team when preparing landscape plans.
- Adjacent businesses have not shown an interest in redevelopment of sites. A large existing building at Roberts Cut Off Road is being redeveloped.
- No known flooding issues have been reported.

This meeting has been documented as part of the October 2016 Stakeholder Coordination Meetings Technical Memorandum included in Appendix III-B.

4.11 CITY OF RIVER OAKS, OCTOBER 26, 2016

The city was asked for information and insight on existing plans, known projects, and existing conditions that could influence the recommendations of the SH 199 Corridor Master Plan. In addition, the city was asked to describe ideas that they may not embrace or support and how the proposed improvements can be recommended to assist the organization with their vision of the corridor. During the project meeting, the city of River Oaks provided the following input:

- There is concern with queuing of motor vehicles on side streets that intersect SH 199.
- Roadway users travel along Long Avenue to bypass the SH 183 and SH 199 intersection.
- Roadway light fixtures for safety should be installed.
- Overhead utilities should be placed underground.
- Low maintenance median treatments, including concrete/brick pavers, are favored.
- Drainage is a problem in the vicinity of the SH 183 and SH 199 intersection and the city of River Oaks is downstream.
- City of River Oaks has installed branding at the SH 183 and SH 199 intersection to denote the entrance into the city.
- Crashes occur along SH 199 adjacent to the city of River Oaks and many are fatal.
- Turn bays in the median need to be added for safety.
- City of River Oaks is interested in transit and has talked to FWTA about extending service into their city.
- Current development trends are dense house and multi-family housing. The city is built out and focused on redevelopment.

- Due to development interest, traffic is expected to increase. The two main SH 199 intersections in River Oaks are Long Avenue and SH 183.
- If the drainage along SH 199 is improved, that may make land more developable for the city of River Oaks.
- Requested that Castleberry Independent School District be included in future project meetings as a stakeholder.

This meeting has been documented as part of the October 2016 Stakeholder Coordination Meetings Technical Memorandum included in Appendix III-B.

4.12 TxDOT COORDINATION MEETING, JANUARY 24, 2017

A coordination meeting with TxDOT was held to present conceptual typical sections, intersection configurations, drainage, need for retaining walls, bicycle/pedestrian accommodations, streetscape improvements, and property access. Revisions to the cross section were discussed, along with the need to coordinate the design with the other TxDOT efforts (e.g., IH 820/SH 199 study that was about to start). Many of the issues (driveway modification, access management, intersection design, drainage, etc.) would need to be determined during the development of the schematic and/or construction plans. Appendix III-B includes a meeting summary.

4.13 FORT WORTH PEDESTRIAN AND BICYCLE ADVISORY COMMISSION, FEBRUARY 23, 2017

NCTCOG representatives presented an introduction to the SH 199 Corridor Master Plan, an assessment of the existing conditions, preliminary roadway recommendations, options for pedestrian and bicycle accommodations, and solicited input. NCTCOG staff specifically asked the Fort Worth Pedestrian and Bicycle Advisory Commission for input regarding preferred bicycle and pedestrian facility type, connectivity opportunities, and status of improvements within or near the study area.

The commission emphasized the need to protect vulnerable users within the right-of-way. Commission members requested that FWTA bus stops be emphasized and available to the traveling public, traffic signal technologies be implemented for pedestrians and cyclists, and access management strategies be considered to better define the space between the edge of the road and the right-of-way. Due to a high level of interest from the commission and an agenda of other topics that needed to be addressed, the Fort Worth Pedestrian and Bicycle Advisory Commission requested a separate SH 199 workshop at a future time. NCTCOG and the consultant team agreed that this would be the best approach and that a future meeting would be set up. A summary of this meeting is included in Appendix III-B.

4.14 FORT WORTH PEDESTRIAN AND BICYCLE ADVISORY COMMISSION WORKSHOP, MARCH 29, 2017

A workshop regarding the pedestrian and bicycle improvements within the SH 199 corridor was conducted. To begin the workshop, NCTCOG and the consultant team presented an overview of the project scope, existing conditions, planned improvements within the Panther Island area, available pedestrian and bicycle user data, and existing driveway widths. Access management opportunities, preliminary cross sections, and recommendations within the corridor were also presented.

The Fort Worth Pedestrian and Bicycle Advisory Commission was asked to provide feedback regarding connectivity and linkage opportunities. A summary of the received feedback is as follows:

- Review opportunity to connect SH 199 pedestrian and bicycle improvements to the Trinity River Trail along Ohio Garden Road to the Isbell Road intersection and the bridge across the West Fork of the Trinity River.
- Preference for pedestrian and bicycle accommodations to be attractive for all user types.
- Include a center yellow stripe on the 10-foot enhanced sidewalk.
- Include signage and/or enhanced pavements at driveway or street crossings.
- Provide 10-foot enhanced sidewalks on both sides of the roadway, reduce the outside lane width from 15 feet to 12 feet, and introduce speed reduction measures.
- For safety and comfort purposes, provide lighting for both the roadway and the sidewalk.
- Where appropriate, provide trees on both sides of the roadway.

On March 31, 2017, the Fort Worth Pedestrian and Bicycle Advisory Commission provided a letter of support and recommendations for the SH 199 Corridor Master Plan. A summary of this meeting is included in Appendix III-B.

4.15 TRWD AND USACE COORDINATION MEETING, JUNE 29, 2017

The project team met with TRWD and USACE to review the SH 199 crossing of the West Fork of the Trinity River and the eastern flood-control levee. The project team presented two bridge alternatives at the West Fork of the Trinity River and asked for stakeholder input on these alternatives. The presented bridge alternatives included an at-grade crossing and a 15-foot grade separated crossing of the eastern levee of the Trinity River. The eastern construction limits of the SH 199 project are considered to be approximately 500 feet east of the eastern levee of the Trinity River. During the project meeting, TRWD and USACE provided the following input:

- A third bridge alternative should be considered and should include a clearance of seven and a half feet above the top of the flood-control levee.
- A flood wall will be required with the construction of a bridge at-grade with the top of the levee on the east side of the West Fork of the Trinity River.
- Cable matting and articulated concrete should be planned within the banks of the Trinity River.
- Demolition of existing bridge should be planned to occur in pieces to allow as much continued vehicular traffic across the bridge as possible.
- Water quality in vicinity to the Trinity River is important to TRWD and USACE. The design and construction of the SH 199 project will need to follow the regional water quality criteria.
- Closure of the Trinity Trails, which are along the southern levee of the West Fork of the Trinity River, will not be allowed between 5:00 a.m. and 10:00 p.m.
- The existing Trinity Trail below the West Fork of the Trinity River bridge is 11 feet wide.
- Environmental and hydraulic coordination will be required with the design and the construction of the bridge at the West Fork of the Trinity River.
- Meeting attendees requested that future design project coordination meetings occur as the project progresses.

A summary of this meeting is included in Appendix III-B.

5.0 COMMUNITY MEETINGS

During the course of the study, two community meetings were held. Both were held at the River Oaks Community Center located at 5300 Blackstone Drive, River Oaks, Texas 76114. Based on Tarrant County Appraisal ownership information, a mailing list of property owners within 500 feet of SH 199 was developed and used. Elected officials, city and county staff, neighborhood

associations, known community groups, libraries, and interested persons were also included. A postcard notice was sent to over 800 persons and an electronic notice was sent to over 200 people. The meeting was also posted on NCTCOG social media sites (Facebook and Twitter).

5.1 COMMUNITY MEETING NO. 1, OCTOBER 24, 2016

A community meeting was held Monday, October 24, 2016. The community meeting began at 6:15 p.m. and included a welcome and introduction. The presentation included an overview of the study, assessment of existing conditions, preliminary roadway recommendations, and next steps. After the brief presentation, the attendees were encouraged to review the project-related maps that were displayed within the meeting room and provide feedback to the consultant team. A summary of the received feedback is as follows:

- Public transportation, pedestrian, and bicycle improvements are recommended
- Include landscaping, shade trees, and well-lit roadway
- Prefer family-friendly and local shops
- Provide crosswalks for north and south access
- Include public art
- Connect bike paths on SH 199 to the Trinity River Trails
- Provide curb, sidewalk, and access management
- Noise with future improvements and construction impacts are a concern
- Do not prefer pawn shops and car lots, and prefer locally-owned business
- SH 199 is a great transportation linkage
- Regional developments will help support economic improvements along SH 199
- While driving along SH 199, view of city skyline is great
- Improvements should embrace historic character of the area
- Signal timing at peak hours and intersection safety needs to be improved

The community meeting included approximately 120 attendees and concluded at 8:00 p.m. During the meeting, attendees showed favor toward the purpose and progress of the SH 199 Corridor Master Plan. Appendix III-C includes a technical memorandum that includes the meeting announcements, sign-in sheets, presentation, community comments, and displayed maps.

5.2 COMMUNITY MEETING NO. 2, MAY 31, 2017

A community meeting was held Wednesday, May 31, 2017. The community meeting began at 6:15 p.m. and included a welcome and introduction. The presentation included an overview of the study, assessment of existing conditions, preliminary roadway recommendations, and next steps. After the brief presentation, the attendees were encouraged to review the project-related maps that were displayed within the meeting room and provide feedback to the consultant team. After the presentation, the attendees provided NCTCOG and the consultant team with verbal and written feedback. A summary of the received feedback is as follows:

- Prefer to maintain residential and commercial driveway access to SH 199
- Improvements should be made to pedestrian accommodations along SH 199
- Improvements to median and parkway, as shown in urban design concepts, are preferred to the existing conditions of SH 199
- Prefer local restaurants and public meeting spaces
- Concerned about residential and commercial foundation integrity during construction phase
- Concerned about noise abatement and vehicular speeds during and after the construction phase

 Concerned about the impacts that the reconstruction of the right-of-way may have due to the proximity of some of the existing buildings and development to the right-of-way

The community meeting included approximately 55 total attendees, of which 41 signed in. The meeting concluded at 8:00 p.m. During the meeting, attendees continued to show favor toward the purpose and progress of the SH 199 Corridor Master Plan. Appendix III-C includes a technical memorandum that includes the meeting announcements, sign-in sheets, presentation, community comments, and displayed maps.

6.0 BRIEFINGS AND PRESENTATIONS

As part of the study effort, briefings and presentations were made to interested committees, groups, and organizations. The following is a list of presentations specifically highlighting SH 199. Appendix III-D includes the presentations, meeting notices, meeting agendas, and other supporting information.

- January 23, 2017 NAS Fort Worth JRB Regional Coordination Meeting
- February 23, 2017 Coffee and Conversation with Mayor Jim Barnett
- April 27, 2017 Sansom Park Business Appreciation Luncheon
- May 9, 2017 Fort Worth City Council
- May 23, 2017 Tarrant County Commissioners Court

Additionally, information on the SH 199 study was included during briefings to the following:

- March 14, 2016 Countywide Watershed Management Roundtable
- April 26, 2016 Sansom Park Economic Development Corporation Annual Business Appreciation Luncheon
- May 17, 2016 Tri-City Area Chamber of Commerce Transportation Briefing
- June 9, 2016 Lake Worth Regional Coordination Committee
- June 13, 2017 River Oaks City Council Transportation Update
- August 3, 2017 West Tarrant Alliance
- August 17, 2017 Briefing to Congresswoman Kay Granger

7.0 DOCUMENTATION OF COMMENTS

Almost 200 comments were recorded from the meetings held over the course of the study. The comments received guided the development of the recommendations. In general, there was strong support for improvements to SH 199. Table III-2 summarizes the number of comments received by category or topic (e.g., design, traffic, drainage, safety, access). The majority of the comments were received during meetings with stakeholders. Appendix III-E lists all comments, as well the commenter's affiliation, type of meeting, and topic. In Table III-3, the comments are sorted by date and in Table III-4, the comments are sorted by topic.

 Table III-2.
 Summary of Comments by Topic

Торіс	Percentage of Comments
Design/Traffic	21.4%
Economic/Development	18.2%
Bicycle/Pedestrian	15.1%
Urban Design	10.9%
Access	7.3%
Drainage	6.8%
Transit	6.8%
General	3.6%
Safety	2.6%
Coordination	2.1%
Construction	2.1%
Lighting	1.6%
Noise	1.6%

This Page Intentionally Left Blank.

Appendix III-A Stakeholder Steering Committee Summaries

This Page Intentionally Left Blank.

State Highway 199 Corridor Master Plan

From IH 820 to Belknap Street

Stakeholder Steering Committee Meeting No. 1 July 28, 2016 Technical Memorandum

Submittal Date:

May 5, 2017

Prepared For:

North Central Texas Council of Governments

Prepared By:

Freese and Nichols, Inc. 4055 International Plaza, Suite 200 Fort Worth, Texas 76109 817-735-7300 Texas Registered Engineering Firm F-2144



1.0 STAKEHOLDER STEERING COMMITTEE MEETING, JULY 28, 2016

The first of eight stakeholder steering committee meeting was held on July 28, 2016 at Fort Worth City Hall Development Conference Room. Personnel attending this meeting ranged from Texas Department of Transportation (TxDOT) staff, North Central Texas Council of Governments (NCTCOG) staff, City of Fort Worth staff, Tarrant County staff, Fort Worth Transportation Authority (FWTA) staff, and consultant team members. In total, 19 individuals attended the committee meeting.

NCTCOG and the consultant team began the meeting by explaining the scope and purpose of the State Highway (SH) 199 Corridor Master Plan. In addition, NCTCOG described the recently drafted and soon to be published, River Oaks Boulevard Corridor Master Plan. After the scope of the project was communicated, the consultant team described the existing conditions within the study area including its history, roadway and intersection configurations, adjacent developments, access and parking, natural topography, and pedestrian/bicycle accommodations. The consultant team displayed site photography to aid in the portrayal of the existing conditions to the attendees. Next, the corridor functions, existing (year 2016) and projected (years 2027 and 2040) traffic volumes, existing speed data, and 2010 to 2014 historical vehicular/pedestrian/bicycle accident data were presented to the committee by the consultant team. It was noted by the consultant team that the origin of the accidents along SH 199 could be due to insufficient sight lines, vehicles traveling above the posted speed limit, and the lack of a defined pedestrian and bicycle environment. Finally, the consultant team presented the existing data that had been collected regarding the existing drainage infrastructure within the study area.

To gather stakeholder input, the consultant team asked the following three questions regarding the condition of the SH 199 corridor - what is great, what are challenges, and What are opportunities. The stakeholder steering committee provided the following feedback to these questions:

What is great?

- Adjacent neighborhood
- Redevelopment opportunities
- Vistas and views
- Efficiency and presence of mass transit
- Trinity River Vision/Panther Island development
- Walmart investment

What are challenges?

- Number of driveways
- Drainage infrastructure
- Pedestrian accessibility
- Number of auto-related developments
- Development on natural edge
- Vehicular speed

What are opportunities?

- Existing right-of-way width
- Linear form based code
- Pedestrian and bicycle accommodations with park connectivity
- FWTA Park and Ride at Interstate Highway (IH) 820 and SH 199

- Anchor sites for development that bring customers to corridor
- Better defined site access

In addition to answering the three questions posed by the consultant team, NCTCOG mentioned that the intent of the project is to expedite the environmental study through understanding the constraints of existing right-of-way, natural environment along the corridor, and the community involvement. FWTA staff mentioned the importance of making access to bus transit safer. The City of Fort Worth staff expressed interest in preserving existing topography and utilizing the current retaining walls near the University Drive intersection as a public art opportunity.

Three stakeholders (City of Samson Park, City of Lake Worth, and City of River Oaks) were unable to attend the meeting held on July 28, 2016, and NCTCOG held follow-up meetings with the three cities to brief them on the first stakeholder steering committee meeting and to receive their inputs.

2.0 CITY OF SAMSON PARK MEETING, AUGUST 15, 2016

What is great?

- The roadway alignment and the areas of Tarrant County that it connects
- Historical background and context of corridor
- Retain corridor heritage through Samson Park as "Thunder Road," a historical name for this section of SH 199

What are the challenges?

- The absence of a raised median and curbs to direct traffic flow may contribute to crashes
- Crossover issues at the non-signalized intersections of Norfleet Street and Cheyenne Street
- Intersection turn lanes seem to be too short
- Creating a thoroughfare to move traffic but that people can still easily exit the roadway and shop
- Some businesses are not meeting the parking criteria because of parcel size
- Drainage and flooding is a significant problem

What are the opportunities?

- Opportunities exist for mixed-use development
- Growth of small businesses versus large "box-style" commercial development
- Creation of an urban village feel with businesses sited closer to the roadway with parking in back
- The area surrounding the roadway is primed for redevelopment
- Focus on a retail-friendly corridor

What does success look like?

• A vibrant mixed-use retail corridor with pedestrians and cyclists

3.0 CITY OF LAKE WORTH MEETING, AUGUST 18, 2016

What is great?

 The current roadway through Lake Worth is great with no major drainage or traffic issues

What are the challenges?

- The increased traffic volumes and future volumes
- High peak hour traffic volumes
- Drainage, property access, and lot size in the southern portion of the corridor

What are the opportunities?

- Slow down traffic
- Fix drainage in other parts of the corridor
- Improve access.

What does success look like?

A commercial corridor that people utilize and provides good access to businesses

4.0 CITY OF RIVER OAKS MEETING, AUGUST 22, 2016

What is great?

- The plethora of areas for redevelopment
- The traffic flow is good

What are the challenges?

- Traffic flow through intersections needs improvement; Roberts Cut Off and SH 199 is particularly bad
- Some drainage easements and channels around SH 199 are of unknown ownership; improvements to these systems in the past have been difficult because of the unknown ownership. Most of the drainage areas in River Oaks are privately owned.
- Economic development is a challenge. Most of the infrastructure for the corridor still needs improvements to make it attractive to businesses; it is currently not attractive.

What are the opportunities?

 Economic development when the infrastructure is improved and connectivity to downtown Fort Worth is maintained

What does success look like?

A corridor that supports both economic development and creates a modern infrastructure corridor

5.0 ATTACHMENTS

- A. Sign-In Sheet
- B. PowerPoint Presentation
- C. Input Posters
- D. Project Input Cards

Attachment A

Sign-In Sheet

Stakeholder Steering Committee Meeting #1 Sign-In Sheet

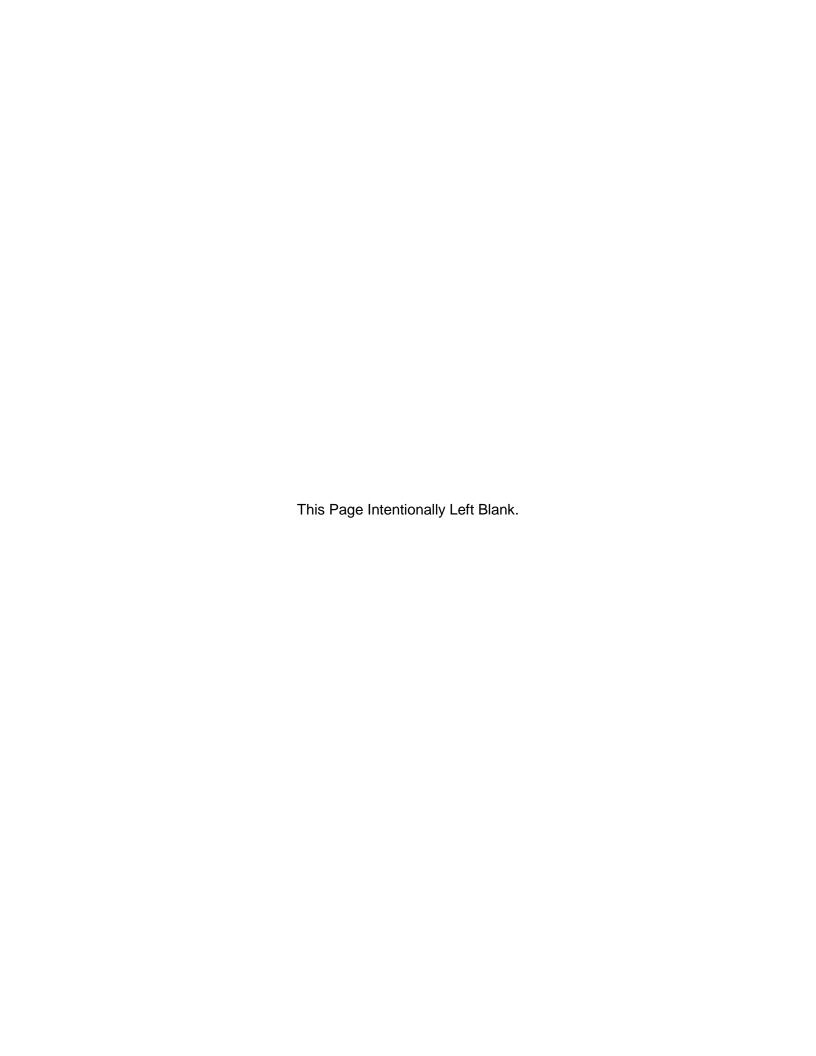
Date: 7/28/2016

Room	
nference	
ment Co	
Develop	
nt Worth).	
Fort	
Street	
ockmorton	
II (1000 Throckmor	
y Hall (
orth Cit	
Fort W	
Location:	

						1000000		
	Name	Job Title	Affiliation		City	Zip	e-mail	Office Phone
Nanc	Nancy Amos	Senior Vice President	FWTA	801 Cherry Street, Suite 850	Fort Worth	76102	76102 nancy.amos@fwta.org	
Brya	Bryan Beck	Project Manager	City of Fort Worth	1000 Throckmorton Street	Fort Worth	76102	76102 Bryan.Beck@fortworthtexas.gov	817-871-7909
Todo	Todd Blomstrom	Assistant Director, Transportation and Public Works Worth	City of Fort Worth	1000 Throckmorton Street	Fort Worth	76102	76102 Todd. Blomstrom@fortworthtexas.gov 817-392-2252	817-392-2252
Chris	Chris Bosco	Principal	1	& Nichols 4055 International Plaza, Suite 200	Fort Worth	76109	76109 CB@freese.com	817-735-7517
Mike	Mike Branum	Community Planning Liaison Officer	NAS Fort Worth, JRB				Michael.branum@navy.mil	817-782-7609
Tode	Todd Buckingham	Transportation/Infrastructure	Freese & Nichols	& Nichols 4055 International Plaza, Suite 200	Fort Worth	76109	76109 tcb@freese.com	817-735-7517
Loy	Loyl Bussell	Deputy District Engineer	TxDOT	2501 S W Loop 820	Fort Worth	76133	76133 Loyl.Bussell@txdot.gov	817-370-6514
S S	John Cordary	Director of Transportation Planning and Development	TxDOT	2501 S W Loop 820	Fort Worth	76133	76133 John.Cordary@txdot.gov	
Nat	Nathan Drozd	Senior Transportation Planner	NCTCOG	616 Six Flags Drive, Centerpoint Two	Arlington	76011	76011 ndrozd@nctcog.org	817-704-5635
Sal	Sal Espino	Councilman, District 2	City of Fort Worth	ton Street	Fort Worth	76102	76102 Salvador Espino@fortworthtexas.gov	817-392-8802
TY.	Eric Fladager	Planning Manager	City of Fort Worth	1000 Throckmorton Street	Fort Worth	76102	76102 eric.fladager@fortworthtexas.gov	817-392-8011
Mar	Marvin Gregory	City Administrator	City of River Oaks	4900 River Oaks Boulevard	River Oaks	76114	76114 mgregory@riveroakstx.com	817-626-5421
Ran	Randle Harwood	Director, Planning and Development Department	City of Fort Worth	1000 Throckmorton Street	_	76102	76102 Randle. Harwood@fortworthtexas.gov	
S	Curvie Hawkins	Assistant Vice President, Planning	FWTA	801 Cherry Street, Suite 850	Fort Worth	76102	76102 curvie.hawkins@fwta.org	8632
Greç	Greg Hutson	City Administrator	City of Sansom Park	5705 Azle Avenue	Sansom Park	76114	76114 ghutson@sansompark.org	817-626-3791 Ext. 103
Trey	Trey Ingram	Transportation Planner	500	616 Six Flags Drive, Centerpoint Two	Arlington	76011	76011 Tingram@nctcog.org	817-704-2505
Dan	Dan Kessier	Assistant Director of Transportation	NCTCOG	616 Six Flags Drive, Centerpoint Two	Arlington	76011	76011 dkessler@nctcog.org	817-695-9248
Dan	Dan Lamers	ım Manager	90	616 Six Flags Drive, Centerpoint Two	Arlington	76011	Arlington 76011 dlamers@nctcog.org	817-695-9263
Bret	Brett McGuire	City Manager	City of Lake Worth	3805 Adam Grubb	Lake Worth	76135	76135 bmcguire@lakeworthtx.org	817-237-1211

SH 199 Corridor Master Plan Stakeholder Steering Committee Meeting #1 Sign-In Sheet

	Office Phone		817-392-8807	817-392-8807	817-884-1653		817-782-7600	817.238.4400	817-399-4300	817-608-2376	817-704-2544	817-704-5632					
20	6-mail	76109 csr@freese.com	76102 sami.roop@fortworthtexas.gov	76102 Dennis.Shingleton@fortworthtexas.go 817-392-8807 v	76196 rvskinner@tarrantcounty.com	trstallings@TarrantCounty.com	Michael.steffen@navy.mil	76135 SBTownsend@TarrantCounty.com	76040 Minh. Tran@txdot.gov	76011 kweaver@nctcog.org	76011 kwendling@nctcog.org	76011 swesch@nctcog.org	jtde hase on				
	diZ	76109	76102	76102	76196			76135	76040	76011	76011						
	City	Fort Worth	Fort Worth	Fort Worth	Fort Worth			Fort Worth	Euless	Arlington	Arlington	Arlington					
Jaalle III-III	Address	& Nichols 4055 International Plaza, Suite 200	1000 Throckmorton Street	1000 Throckmorton Street	100 E. Weatherford, Suite 401			6713 Telephone Road, Suite 301	2501 W Euless Boulevard	616 Six Flags Drive, Centerpoint Two	616 Six Flags Drive, Centerpoint Two	616 Six Flags Drive, Centerpoint Two					
	Affiliation	Freese & Nichols	City of Fort Worth	City of Fort Worth	Tarrant County	Tarrant County	NAS Fort Worth, JRB	County	TxDOT	NCTCOG		NCTCOG	Ful				
	Job Title		District Director for Councilman Shingleton	1 7	Planning Manager, Transportation Services	Chief of Staff			nty Area	Manager	ation Planner	Project Engineer					
	Name	Cody Richardson	Sami Roop	Dennis Shingleton	Randy Skinner	Tom Stallings	Mike Steffen	Steven Townsend	Minh Tran	Karla Weaver	Kendall Wendling	Sandy Wesch	John Derge				
	Initial	2		2	3				M	(3)	R	3					




Attachment B

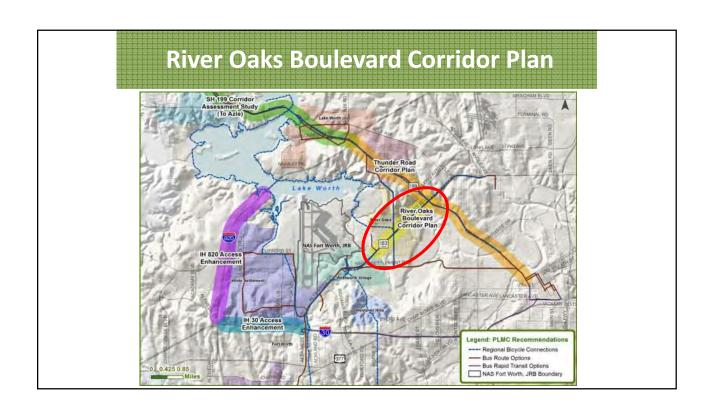
PowerPoint Presentation

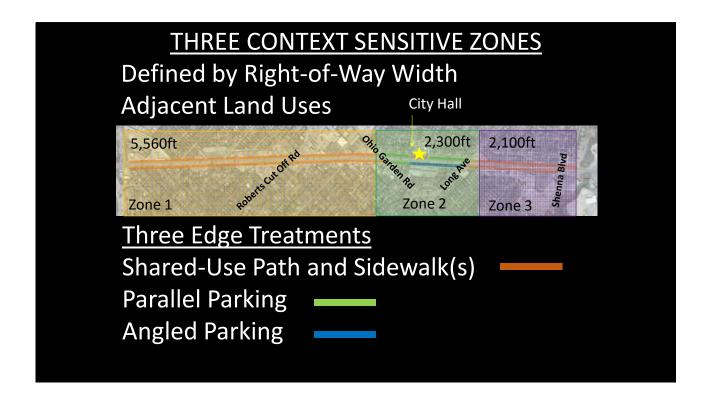
Meeting Date: July 28, 2017

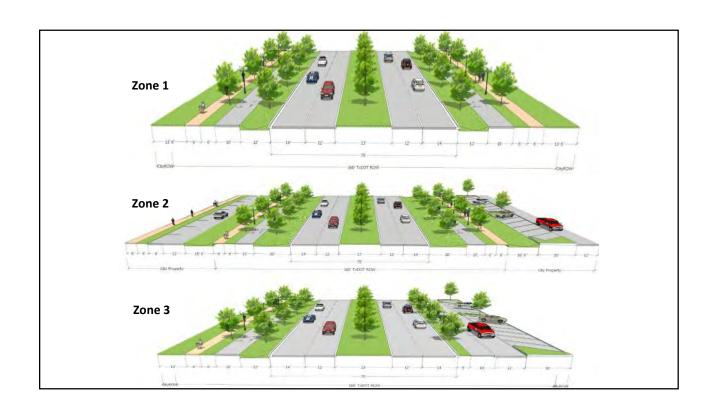












REINVESTMENT NODES



Node 1: Mixed-use village center

Civic and restaurant uses

Meeting Date: July 28, 2017

Blend of residential uses (attached and detached) including seniors, townhomes, lofts, and small lot single family

Central green amenity

Emphasis on placemaking

Node 2: Commercial/retail reinvestment zone

Restaurants, neighborhood shopping, and small service office

Anchored by the new Walmart on the other side of River Oaks Blvd

RECOMMENDATIONS

- Continuation of Near-Term Efforts
 - Develop a River Oaks Blvd Coalition
 - Development of Form-Based Code Overlay
 - Low cost Infrastructure Improvements (stormwater, signals, signage, etc)
- Agency Coordination
 - Coordinate with Tarrant County and TxDOT on the need for infrastructure improvements
- Reconstruction of River Oaks Boulevard with the recommendations for improvements to each Context Zone
 - Large-Scale Stormwater, Roadway, and Pedestrian/Bicycle Improvements

LONG-TERM COST ESTIMATE

Meeting Date: July 28, 2017

Context Zone One: \$ 11,750,000

Context Zone Two: \$5,504,000

Context Zone Three: \$ 7,158,000

Total Corridor: \$ 24.4 Million



Next Steps

- Adoption of the River Oaks Boulevard Corridor Master Plan by City Council 7/26
- 2. Commitment of TxDOT to move forward with the next phases of environmental assessment, design, and engineering


Project Scope

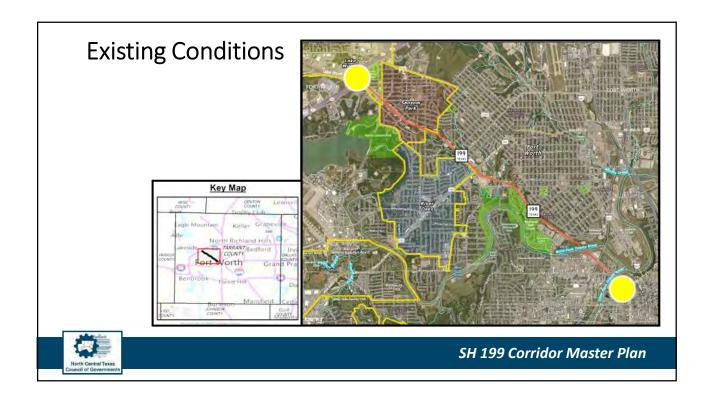


- B. Economic Market Analysis
- C. Stakeholder and Public Involvement
- D. Corridor Design and Operation
 - i. Traffic Assessment Lane Configuration and Intersection Improvements
 - ii. Drainage Assessment
 - iii. Urban Design / Streetscape Alternatives
 - iv. Multi-modal Safety
- E. Corridor Master Plan Report (Technical Report with Exhibits)






















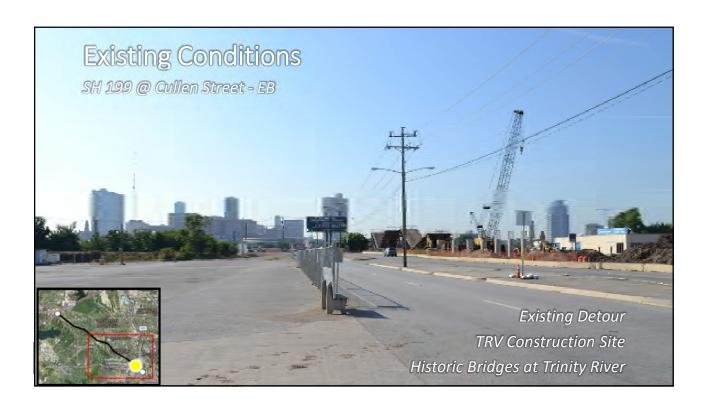



















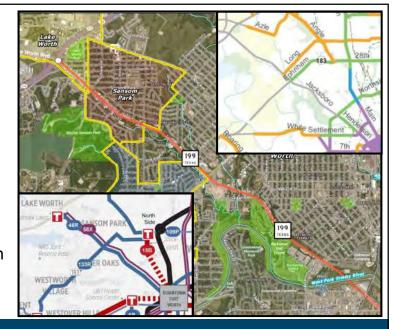






Functions

- Connection to NW Tarrant County
- TxDOT Classification Principal Arterial
- Posted Speed Limit 35
 MPH to 45 MPH
- FWTA Rapid Bus and Express Route
- Not Included on Bike Plan
- Included on Walk Plan

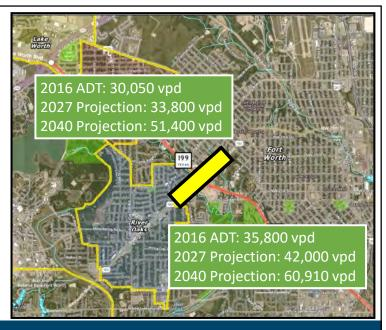




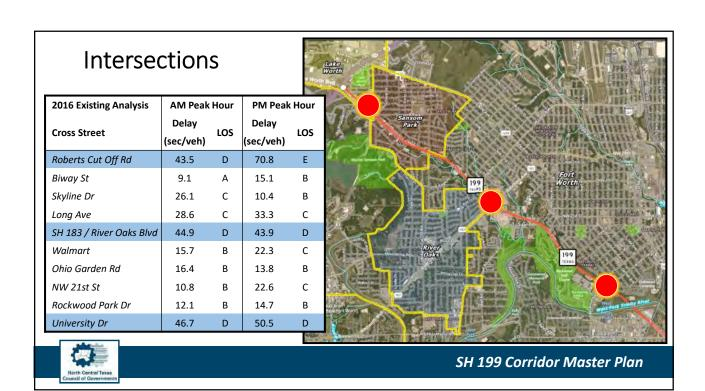


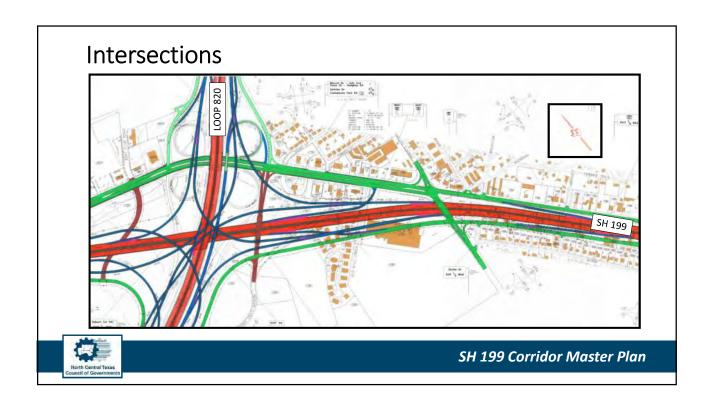
Corridor Volumes

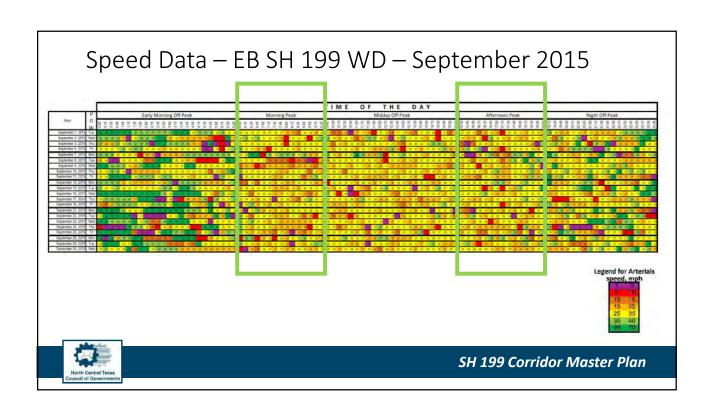
- 2016 ADT on 4/19/2016
- Projections from NCTCOG Forecast 2040
 - 2016 2027 = 1.5% Growth
 - 2027 2040 = 3.0% Growth

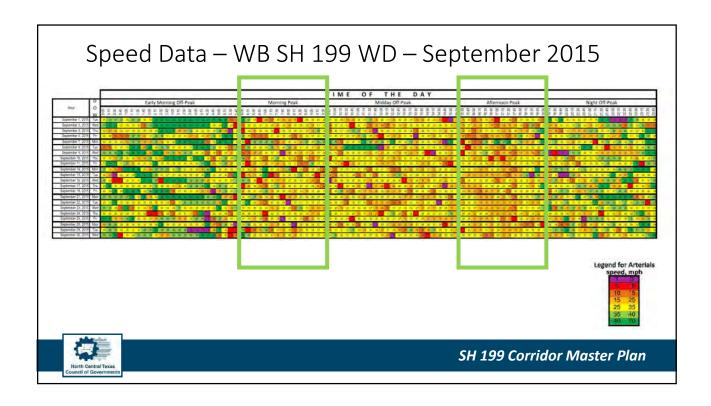












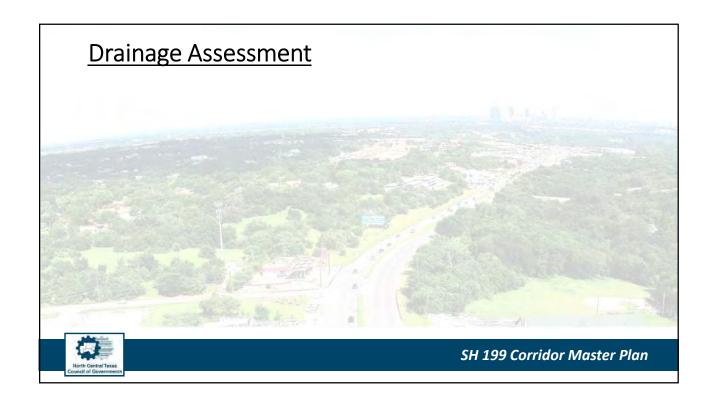
<u>Year</u>	2010	2011	2012	2013	2014
Vehicular Crashes	196	188	229	291	287
Fatal Crashes	2	2	1	0	4
Non Injury Crashes	100	99	121	165	159
Pedestrian Crashes	5	4	6	3	5
Fatal Crashes	0	1	1	0	1
Non Injury Crashes	0	0	0	0	0
Bicycle Crashes	1	0	0	1	2
Fatal Crashes	0	0	0	0	0
Non Injury Crashes	0	0	0	0	0

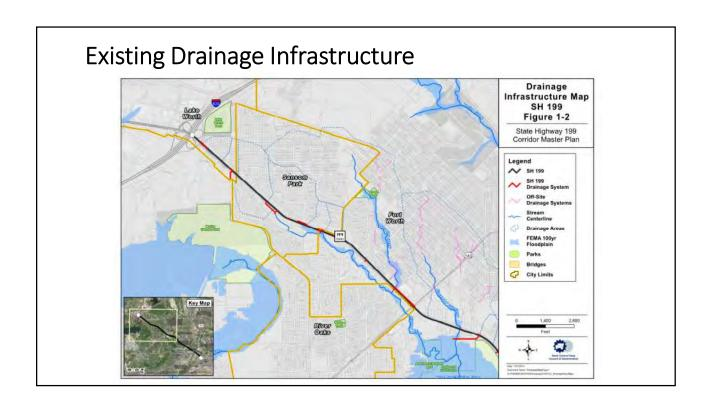
Accident Data

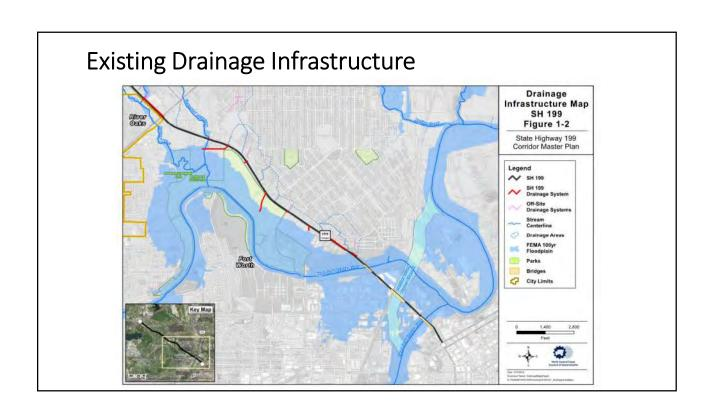
- Sight Line Issues
- Speed
- Lack of Defined Pedestrian Space











Surface Drainage

- Poorly defined and inadequate drainage collection
- Minimal storm drain or inlets
- Insufficient upstream and on-system capture may flood the road









SH 199 Corridor Master Plan

Pipe Outfall

- Several outfalls were observed to contain silt
- FNI evaluated 14 outfalls based on available records
- Many of these pipes may have adequate capacity



Storm Event	Subbasins with Capacity
< 2-yr	1
2-yr	0
5-yr	2
10-yr	1
25-yr	1
50-yr	1
100-yr	6
Unknown	2

	Frequency Ca of Pipe Outfall	
Area (ac)	Pipe Size	Capacity
35.8	Unknown	Unknown
18.6	24"	5-yr
9.5	36"	100-yr
23.4	3'x3'	100-yr
42.9	4'x3'	100-yr
19.6	3'x2'	25-yr
25.3	6'x6'	100-yr
22.4	3'x2'	5-yr
122.1	8'x7'	100-yr
77.1	6'x6'	100-yr
19.3	18"	< 2-yr
26.0	Unknown	Unknown
46.8	6'x6'	50-yr
15.0	3'x2'	10-yr

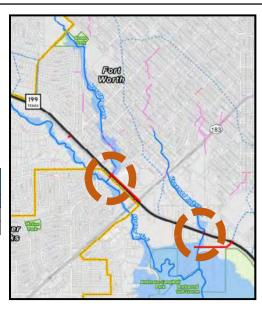


Creeks

- Two SH 199 Crossings
 - Menefee Creek (647 acres) 5-Yr Capacity
 - WF-5 Tributary (473 acres) 2-Yr Capacity
- These crossings may see significant flooding in large event



Storm	Frequency Ca	apacity		
of Creek Crossings				
Area (ac)	Culvert Size	Capacity		
646.6	10'x8'	5-yr		
472.6	10'x10'	2-yr		

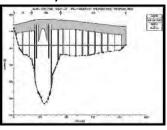




SH 199 Corridor Master Plan

Bridges

- Three SH 199 Crossings
 - West Fork Trinity River
 - Panther Island Bypass Channel
 - Clear Fork Trinity River
- All have conveyance for the 100-year flood events











What Is Great?

- What are the strengths and assets?
- What are your favorite places?
- What areas would you preserve?
- What are the historic and cultural resources?
- What key elements should be preserved?



What Are Challenges?

- What threatens the corridor's future?
- What would you fix?
- What should be redeveloped/adaptive reuse/repurposed?



SH 199 Corridor Master Plan

What Are Opportunities?

- What features/element/transportation?
- What specific business or land use?
- What is the number one thing you would add?



Next Steps

- Evaluate and Recommend Drainage Improvements
- Intersection and Roadway Recommendations for Future Traffic
- Identify Economic Opportunities and Constraints
- Stakeholder Meeting
- Public Meeting





Attachment C

Input Posters

What Is Great?

- GREEN PARK FILLED CORPIDOR (ACCESS TO 15 NEEDED)
- NEIGHBORHOOD ADJACENT

WEARNESS: PS


- WALMART AS INVESTMENT (NON-CAR RELATED)
- REDEVELOPMENT OP.
- -TRY DEVELOPMENT OPP.
- VISTA AND VIEWS
- EFFICIENCY OF MASS TRANSIT/FWTA

CHARLENSE:
- RETAIN
ECONOMIC AND
SOCIAL



What Are Challenges?

- # OF DRIVEWAYS
- DRAINAGE INFRASTRUCTURE
- PED W/ TOPOGRAPHY ON METH
- DATED BULDINGS
- DEVELOPMENT WITHW NATURAL EDGE
- EX. TREES AND DEV. CHAMBAGES
- ACCESS BUILDING ON STREET AND ACCESS @ BACK
- SPEED -> LOOK TO ALLGA ROAD DEPENDED ON EDGE







Where Are Opportunities?

- ROW
- LINEAR FORM BASED CODE
- ANCHORS FOR DEVELOPMENT
- DOG PARK/ATT. GREEN SPACE/PARK
- TRINITY THAT CONNECTION Cy QUALITY OF LIFE
- CONNECT BASE TO SH 199
- ACCESS.
- -PARK AND RIDE FOR FWHA
- -WAYFINDING
- -PUBLIC ART (RETAINING WALLS?)

- -BIKE/PED. /TRANSIT
 (ACTIVE TRANSPORTATION)
- BIKING CHALLENGES W/ NEWS
- MOVE TRAFFIC TO 1-35, 820, AND OF R.C.O.
- -ENCOUPAGE TRANSIT
- BRINGING CUSTOMERS







ofthess mannicement of


- Access to thousand - Access to the second of the second

- COMMUNITY SUPPLT
- DRAINGGE - "MENEFER" CAEDA

-SAFETY

- MEDIAN SHETY

- MORE THAN JUST ANOTHER PROJECT -APPROVAL FROM CITTES -SENSE OF PLACE -PEACH COMMUNITY



Attachment D

Project Input Cards



Council of Governments

and Comments

Visions,

Project Ideas,

Develop Great accessibility to transit bus Stop especially to Near FW Northside Community From Loop 820 to Belknap Street **Project Input** State Highway 199

MRNIP HAWKINS

Name:

State Highway 199 Corridor Master Plan

From IH 820 to Belknap Street

Stakeholder Steering Committee Meeting No. 2 September 1, 2016 Technical Memorandum

Submittal Date:

May 5, 2017

Prepared For:

North Central Texas Council of Governments

Prepared By:

Freese and Nichols, Inc. 4055 International Plaza, Suite 200 Fort Worth, Texas 76109 817-735-7300 Texas Registered Engineering Firm F-2144



1.0 STAKEHOLDER STEERING COMMITTEE MEETING, SEPTEMBER 1, 2016

The second stakeholder steering committee meeting was held on September 1, 2016, at Fort Worth City Hall Development Conference Room. Personnel attending this meeting ranged from Texas Department of Transportation (TxDOT) staff, North Central Texas Council of Governments (NCTCOG) staff, City of Fort Worth staff, Tarrant County staff, Fort Worth Transportation Authority (FWTA) staff, and consultant team members. In total, 12 individuals attended the committee meeting.

The consultant team began the meeting by summarizing the first stakeholder steering committee meeting and the input that was provided by the attendees. Next, the consultant team presented an update regarding the traffic assessment task. The team provided intersection levels-of-service under four roadway and traffic conditions:

- Four-lane roadway with 2016 traffic volumes
- Four-lane roadway with 2027 traffic volumes
- Four-lane roadway with 2040 traffic volumes
- Six-lane roadway with 2040 traffic volumes

After the traffic assessment update was provided, a series of site-specific, context sensitive, and low impact development (LID) drainage opportunities were presented to the attendees. Finally, the consultant team presented the findings and the opportunities of the economic assessment. The team reviewed the corridor trade area boundary, growth potential, population age and income of the trade area, and the potential for office, housing, and retail developments.

During the presentation, the group discussions revolved around both the traffic assessment and the economic assessment. During the open discussion about the traffic assessment, the City of Fort Worth suggested that the improvements to State Highway (SH) 199 include linkages from schools, trails, and community centers to proposed development nodes. In addition, NCTCOG recommended that the parkway and alignment vary throughout the corridor to add character and to complement the local context.

During the open discussion about the economic assessment, the design team suggested that public policy help change the market and redevelop the corridor. In addition, the City of Fort Worth identified the need for a strong private partner to assist in the redevelopment process. The City of Fort Worth also expressed the importance of prioritizing development to obtain the highest and best use of property.

2.0 ATTACHMENTS

- A. Sign-In Sheet
- B. PowerPoint Presentation

Attachment A

Sign-In Sheet


Stakeholder Steering Committee Meeting #1 Sign-In Sheet SH 199 Corridor Master Plan

Date: 8/1/2016 Location: Fort Worth City Hall (1000 Throckmorton Street, Fort Worth), Development Conference Room

Initial	Name	Job Title	Affiliation	Address	City	Zip	e-mail	Office Phone
	Nancy	Senior Vice President	FWTA	801 Cherry Street, Suite 850		76102	nancy.amos@fwta.org	
	Bryan Beck	Project Manager	City of Fort Worth	1000 Throckmorton Street	Fort Worth	76102	76102 Bryan.Beck@fortworthtexas.gov	817-871-7909
	Todd Blomstrom	Assistant Director, City of Transportation and Public Works Worth	City of Fort Worth	1000 Throckmorton Street	Fort Worth	6102	76102 Todd.Blomstrom@fortworthtexas.gov	817-392-2252
	Chris Bosco	Principal	& Nichols	4055 International Plaza, Suite 200	Fort Worth	6019	76109 CB@freese.com	817-735-7517
	Mike Branum	Community Planning Liaison Officer	NAS Fort Worth, JRB				Michael.branum@navy.mil	817-782-7609
4	Todd Buckingham	Transportation/Infrastructure	Freese & Nichols	& Nichols 4055 International Plaza, Suite 200	Fort Worth	76109	76109 tcb@freese.com	817-735-7517
	Loyi Bussell	Deputy District Engineer	TxDOT	2501 S W Loop 820	Fort Worth	76133	76133 Loyl.Bussell@txdot.gov	817-370-6514
	John Cordary	Director of Transportation Planning and Development	TxDOT	2501 S W Loop 820	Fort Worth	76133	76133 John.Cordary@txdot.gov	
2	Nathan Drozd	Senior Transportation Planner	NCTCOG	616 Six Flags Drive, Centerpoint Two	Arlington	76011	Arlington 76011 Indrozd@nctcog.org	817-704-5635
K	Sal Espino	Councilman, District 2	City of Fort Worth	1000 Throckmorton Street	Fort Worth	76102	76102 Salvador.Espino@fortworthtexas.gov	817-392-8802
B	Eric Fladager	Planning Manager	City of Fort Worth	1000 Throckmorton Street	Fort Worth	76102	76102 eric.fladager@fortworthtexas.gov	817-392-8011
	Marvin Gregory	City Administrator	City of River Oaks	4900 River Oaks Boulevard	River Oaks	76114	76114 mgregory@riveroakstx.com	817-626-5421
	Randle Harwood	ı	City of Fort Worth	1000 Throckmorton Street	Fort Worth	76102	Randle.Harwood@fortworthtexas.gov	
4	Curvie Hawkins	Assistant Vice President, Planning	FWTA	801 Cherry Street, Suite 850	Fort Worth	76102	76102 curvie.hawkins@fwta.org	817-215-8632
	Greg Hutson	City Administrator	City of Sansom Park	5705 Azle Avenue	Sansom Park	76114	76114 ghutson@sansompark.org	817-626-3791 Ext. 103
	Trey Ingram	Transportation Planner	NCTCOG	616 Six Flags Drive, Centerpoint Two	Arlington	76011	76011 Tingram@nctcog.org	817-704-2505
	Dan Kessler	Assistant Director of Transportation	NCTCOG	616 Six Flags Drive, Centerpoint Two	Arlington	76011	76011 dkessler@nctcog.org	817-695-9248
	Dan Lamers	Senior Program Manager	NCTCOG	616 Six Flags Drive, Centerpoint Two	Arlington	76011		817-695-9263
	Brett McGuire	City Manager	City of Lake Worth	3805 Adam Grubb	Lake Worth	76135	76135 bmcguire@lakeworthtx.org	817-237-1211

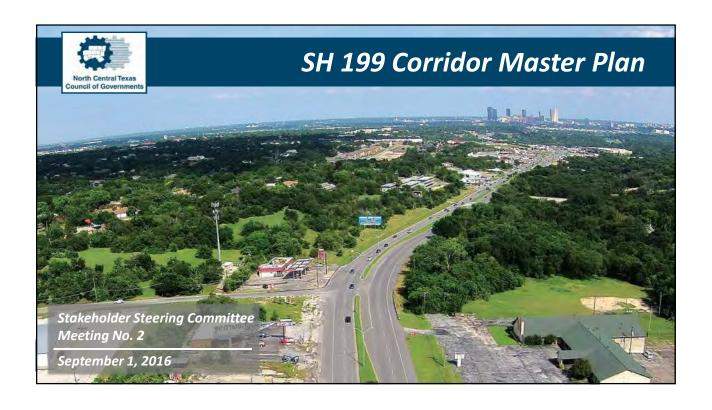
SH 199 Corridor Master Plan Stakeholder Steering Committee Meeting #1 Sign-In Sheet

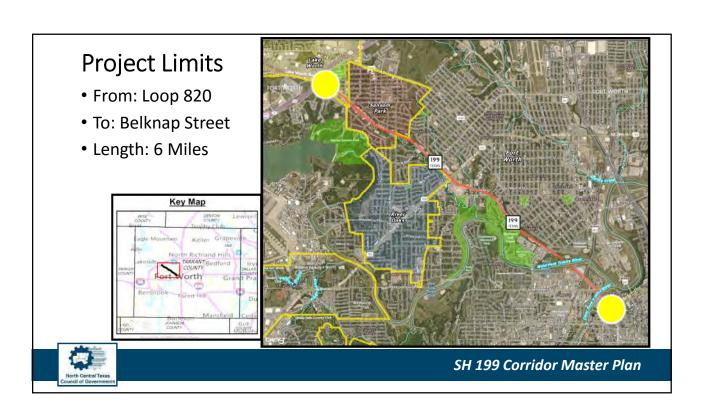
The same of the sa	Office Phone		817-392-8807	817-392-8807	817-884-1653		817-782-7600	817.238.4400	817-399-4300	817-608-2376	817-704-2544	817-704-5632	gn-581-118	817-599-	Im The	817-35	2,466063			
	-mail	76109 csr@freese.com	sami.roop@fortworthtexas.gov	76102 Dennis Shingleton@fortworthtexas.go 817-392-8807 v	76196 Ivskinner@tarrantcounty.com	trstallings@TarrantCounty.com	Michael.steffen@navy.mil	76135 SBTownsend@TarrantCounty.com	76040 Minh. Tran@txdot.gov	76011 kweaver@nctcog.org	76011 kwendling@nctcog.org	Arlington 76011 swesch@nctcog.org	jtde freeze.con	760to Aure Gamo Plones & factory	DEALIERTA & CAPAINS	Was & freese, com	PRRISECATAL PSTURBAU, com			
	Zip	76109	76102	76102	76196			76135	76040			76011		760to	٩		150			
-	City	Fort Worth	Fort Worth	Fort Worth	Fort Worth			Fort Worth	Euless	Arlington	Arlington	Arlington		Enless	Dalla		Day 350			
	Address	& Nichols 4055 International Plaza, Suite 200	1000 Throckmorton Street	1000 Throckmorton Street	100 E. Weatherford, Suite 401			<u>e</u>	2501 W Euless Boulevard	616 Six Flags Drive, Centerpoint Two	616 Six Flags Drive, Centerpoint Two	616 Six Flags Drive, Centerpoint Two	40% INT PUTS	2501 Eders Blud.	nool prestan ad.	4095 International	7009 Pheaton			
	Affiliation	Freese & Nichols	City of Fort Worth	City of Fort Worth	Tarrant County	Tarrant County	NAS Fort Worth, JRB		TxDOT	NCTCOG	NCTCOG	NCTCOG	FNI	TXDOT	catalyst	N	1			
	Job Title		District Director for Councilman Shingleton	n, District 7	Planning Manager, Transportation Services	Chief of Staff	Commanding Officer	Office of Commissioner JD Johnson	rrant County Area	Program Manager	Senior Transportation Planner	Project Engineer	- pic	TXDOT - A.A.E.	INFIN	Planner	CATALYST Etal			
The state of the s	Name	Cody Richardson	Sami Roop	Dennis Shingleton	Randy Skinner	Tom Stallings	Mike Steffen	Steven Townsend	Minh Tran	Karla Weaver	Kendall Wendling	Sandy Wesch	JOHN DEWAL	Awaliano	DINATURA	TASKET OF	PARIS PUTHERFOR		2	
The state of the s	Imitial				1113							3								



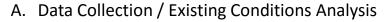
Attachment B

PowerPoint Presentation





Project Scope



- B. Traffic Assessment
- C. Economic Market Analysis
- D. Stakeholder and Public Involvement
- E. Corridor Design and Operation
 - i. Drainage Assessment
 - ii. Urban Design / Streetscape Alternatives
 - iii. Multi-modal Safety
- F. Corridor Master Plan Report (Technical Report with Exhibits)



SH 199 Corridor Master Plan

Review Steering Committee Meeting No. 1

- A. What is Great?
 - Green/Park-Filled Corridor
 - Adjacent Neighborhood
 - Redevelopment Opportunities
 - Vistas and Views
 - Efficiency and Presence of Mass Transit
 - TRV/Panther Island Development
 - Walmart Investment



Review Steering Committee Meeting No. 1

- B. What are Challenges?
 - Number of Driveways
 - Drainage Infrastructure
 - Pedestrian Accessibility
 - Number of Auto-Related Development
 - Development on Natural Edge
 - Vehicular Speed



SH 199 Corridor Master Plan

Review Steering Committee Meeting No. 1

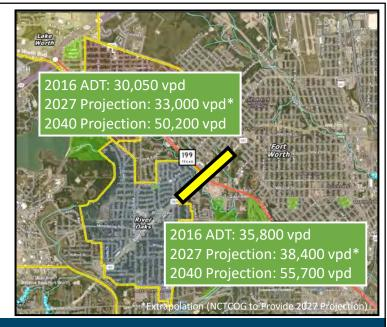
- C. Where are Opportunities?
 - ROW Width
 - Linear Form Based Code
 - Pedestrian and Bike with Park Connectivity
 - Public Art Retaining Walls
 - FWTA Park and Ride
 - Anchor Sites for Development
 - Bring Customers to Corridor
 - Better Define Site Access



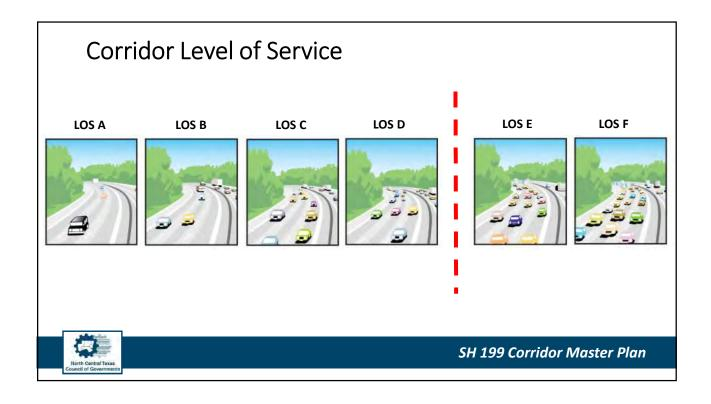


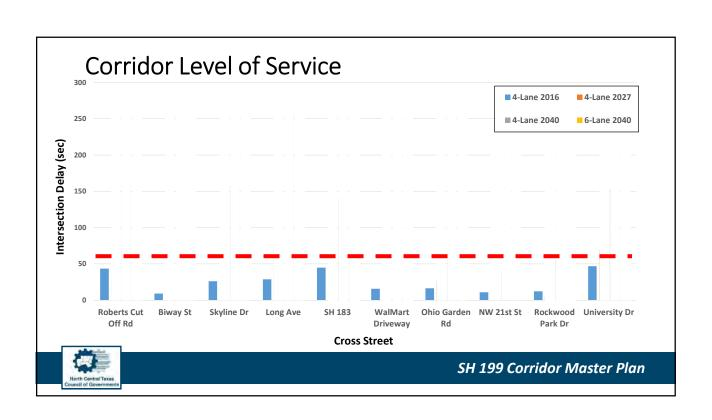
Corridor Volumes


- 2016 ADT on 4/19/2016
- Projections from NCTCOG Forecast 2040
 - 2016 2027 = 1.5% Growth
 - 2027 2040 = 3.0% Growth











Drainage Improvement Opportunities

- Dependent on Location and Roadway Configuration
- A. Curb Inlet
- **B.** Cross Culverts
- C. Pervious Pavement
- D. Planter Box
- E. Onsite Retention
 - Bioswale/Filter Strip














Economic Assessment

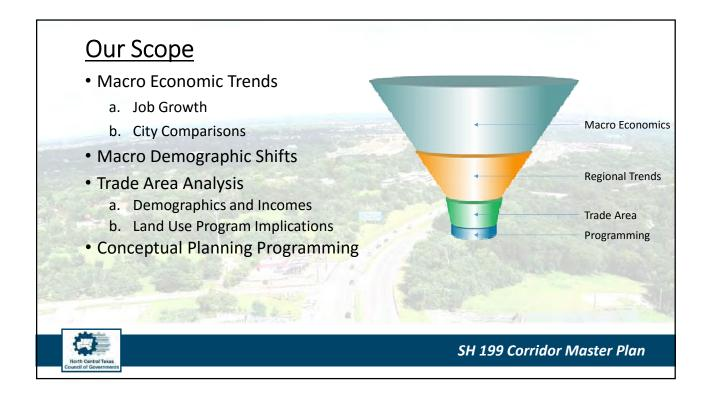
- Being prepared through a market-based lens
- Rooted in our experience with real estate investment
- Goal is to create a planning program to inform redevelopment strategies along the SH 199 corridor

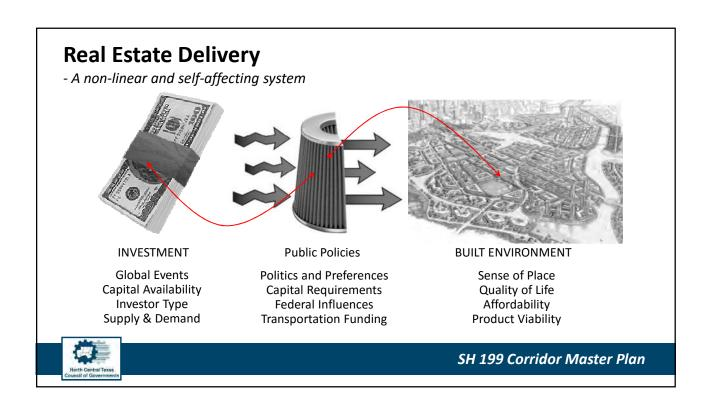
Up front statement:

A traditional market evaluation of the corridor shows a larger amount of younger residents than anticipated, a larger amount of lower incomes than anticipated, and a smaller amount of land use opportunity than anticipated.

As such, a more pronounced strategy should be utilized to induce and cannibalize new demand than what the corridor trade area generates.

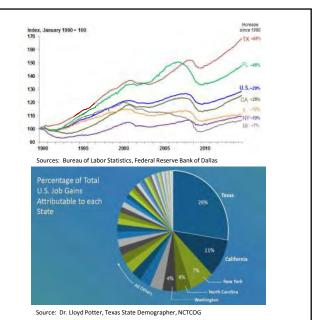






National Comparisons

- Texas has had more than twice the job growth rate of the rest of the US combined over the past 25 years
- Without Texas jobs, the US would have been nearly stagnant during this period
- Over the past decade(+), this leading position in job growth has only increased, with only CA and NY gaining ground



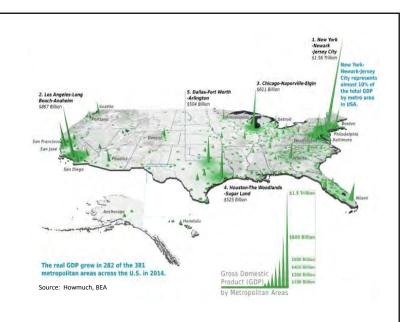
North Central Texas Council of Governments

Macro Trends

SH 199 Corridor Master Plan

Capital Centers

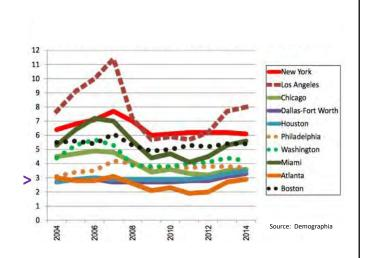
- DFW one of the major metro areas attracting investment capital
- DFW had the 5th largest total investment in 2015
- As 4th largest MSA, DFW had 5th largest GDP in 2015





Housing Affordability

- Graph shows comparison of housing pricing in the ten largest markets from 2004-2014
- DFW continues to be affordable when viewed nationally





SH 199 Corridor Master Plan

Growth Results DFW's 196,000 jobs in 2015 is 3x **United States:** the amount required to reach Total non-farm: +2,650,000 (+1.9%) NCTCOG's 2035 projections Dallas / Fort Worth Total non-farm: +101,200 (+3.0%) This growth is far above the other MSA's in the state, Houston Total non-farm: +23,700 (+0.8%) including the much talked about Austin marketplace Fort Worth is roughly 16% of the Total non-farm: +36,100 (+3.9%) DFW non-farm job population San Antonio Total non-farm: +35,300 (+3.7%) Source: Bureau of Labor Statistics, JLL Figures refer to year-on-year growth, 4Q 2015 SH 199 Corridor Master Plan

Growth and Livability

Fastest Growing Big Cities (US '15, of 10)

- 1. Houston /Sugarland/Baytown Growth: Job 4.5% / Pop 1.74%
- 2. Austin /Round Rock/San Marcos Growth: Job 3.14% / Pop 2.51%
- 3. Dallas /Plano/Irving Growth: Job 4.1% / Pop 2.04%
- 8. Fort Worth /Arlington Growth: Job 2.64% / Pop 2.1%
- 10. San Antonio /New Braunfels Growth: Job 3.06% / Pop 1.93% Forbes

Best Large Cities to Live (US '16, of 62)

- 7. Austin, TX (down from 1)
- 33. Arlington, TX (same as last year)
- 39. Fort Worth, TX (up from 47)
- 48. Dallas, TX (up from 50)
- 49. San Antonio, TX (up from 53)
- -- Wallet Hub

DFW Growth Projections to 2040

- DFW forecasted to have 10.68M people in 2040
 - > 3,434,661 people added to our population

Note: This is equivalent to the City of Chicago moving to North Texas

- 143,000 people/yr through 2040
 - > Have been close to that pace since 2000
- 90,000 jobs/yr through 2040
 - > 117k avg. last 3 years
- 34,000 SF homes/yr through 2040
 - > 28k homes completed in 2015
- 21,000 apartments/yr through 2040
 - > 34k units completed in 2014 (After negligible completions from 2009-2012)

-- NCTCOG, Catalyst, MPF, Wynne-Jackson

Measuring Ft. Worth and related cities



SH 199 Corridor Master Plan

Trade Area Boundary

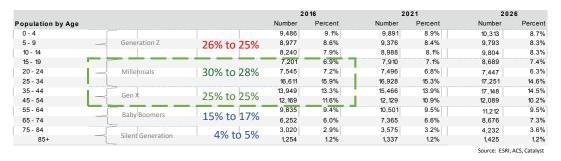
- 10-minute drive to corridor
- Does not pass 7th Street or Downtown
- Defined by natural and transportation boundaries such as Lake Worth, Meacham Airport, NASJRB, railroad, and highways
- Results show a stronger draw from northern communities





Market Analysis

Population Age Analysis – measuring trade area age trends over 10 years



Population Age Observations:

- 1. Millennials and Gen X are the largest population segments.
- 2. In general, the trade area 85% younger than 54, with 35% in their 20's and 30's.
- 3. This younger population provides a supportive climate for urban redevelopment



SH 199 Corridor Master Plan

Market Driver: Creative Class

- 30%-40% of the US workforce
- Knowledge-based and creative workers
- "Key driving force for economic development of post-industrial cities in the US
- Attracted to urban areas by leisure life and community rather than actual work
- They look for cultural, social, and technological climates in which they feel they can best "be themselves"



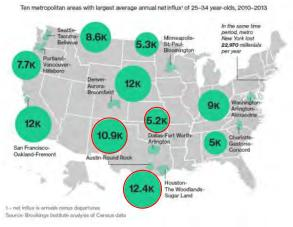


Demographic Shifts

Market Driver: Millennials

- The three main MSA's in Texas combine to be 28.5k/year. This is the largest regional gain rate in the US.
- With DFW gaining the most jobs in the state annually, the trend for Millennial growth in DFW will continue and likely increase.
- "Millennials aged between 17 and 34 are expected to spend more than \$200bn annually from 2017 and \$10trn in their lifetimes – the largest consumer generation in history."

-- Advertising Age, The New Economy



SH 199 Corridor Master Plan




Income Analysis – measuring trade area household trends over 10 years

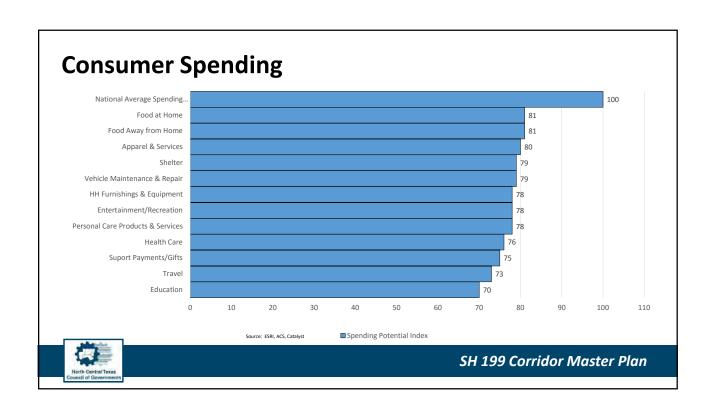
				2016	2	2021	2026		
useholds by Income			Numb	er Percent	Number	Percent	Number	Percer	
\$15,000			5,16	15.3%	5,677	15.9%	5,900	16.29	
15,000 - \$24,999	Low income and	39% to 43	2% 4,03	11.9%	4,287	12.0%	4,299	11.89	
25,000 - \$34,999	subsidized housing		4,12	12.2%	4,795	13.4%	5,266	14.4	
35,000 - \$49,999	Market rate		5,40	16.0%	4,273	11.9%	3,191	8.89	
50,000 - \$74,999	apartment dwellers	55% to 50	6,92	20.5%	6,965	19.5%	6,616	18.29	
75,000 - \$99,999	First time owners, move	55% (0.5)	U% 3,52	10.4%	4,307	12.0%	4,971	13.69	
100,000 - \$149,999	up and renter by choice		2,74	5 8.1%	3,134	8.8%	3,379	9.39	
150,000 - \$199,999	Luxury custom	C0/ t- /	99	0 2.9%	1,304	3.6%	1,622	4.49	
200,000+	housing	6% to 8	8% 89	9 2.7%	1,057	3.0%	1,174	3.29	
Median Household Income			\$43,7	31	\$45,120		\$46,500		
verage Household Income			\$59,28	16	\$63,286		\$67,556		
er Capita Income			\$19,76	5	\$20,981		\$22,272		

Household Income Observations:

- 1. Lower income segment growing; requires subsidized programs for housing and lacks retail potential
- 2. Market rate households declining; strategies should be prepared to stem this decline
- 3. Upper market increasing despite lower income trends, but not large enough to alter market

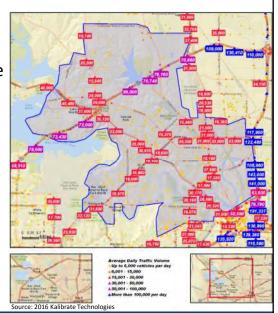






Traffic Count Observations

- 2016 traffic counts are equivalent to those experienced in other urban mixed-use areas such as West 7th Street (Fort Worth), Knox/Henderson (Dallas)
- 2. Primary intersections have counts that justify more traditional retail stores and neighborhood shopping centers
- 3. All current traffic counts are not higher than mixed-use residential areas can tolerate for livability purposes, so long as the street design is carefully planned

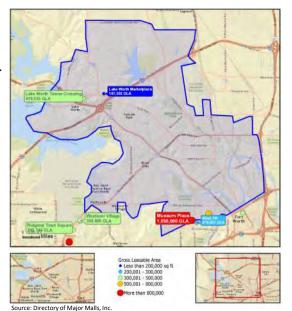




SH 199 Corridor Master Plan

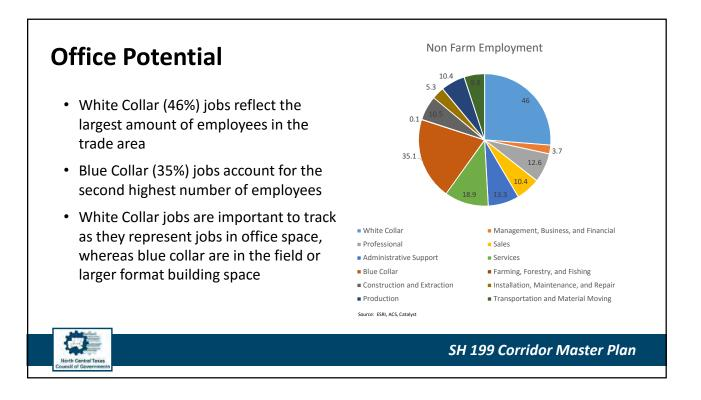
Existing Major Retail Nodes

- Competing centers exist along and near Loop 820 that are more traditional /suburban in format and rely on larger store formats
- 2. Competing urban environment exists along West 7th / Museum Place that provide a "eatertainment" and streetscape mixed-use experience
- 3. Both of these competitive node offerings should be considered during merchandizing of SH 199 potential





Retail Group	2016 Demand (Retail Potential)	Demand PerCapita	2026 Demand (Retail Potential)	2016 Supply	2016	2026 orecasted Leakage	Avg	2016 sf Area	2026 sf Area	2016 Capture	2026 Capture	Average Store Size	2016			
				(Retail Sales)			Sales/st	st Area	st Area	Capture	Сартиге	Store Size	Stores	Store		
Notor Vehicle & Parts Dealers	\$213,713,101	\$2,044.32	\$241,391,135.00	\$515,850,548	(\$302,137,447)	(\$274,459,413)										
urniture & Home Furnishings Stores	\$25,848,629	\$247.26	\$29,196,291.02	\$31,331,940	(\$5,483,311)	(\$2,135,649)										
ldg Materials, Garden Equip. & Supp	\$41,587,521	\$397.81	\$46,973,530.63	\$60,337,580	(\$18,750,059)	(\$13,364,049)										
ood & Beverage Stores	\$170,373,541	\$1,629.74	\$192,438,658.39	\$175,524,522	(\$5,150,981)	\$16,914,136	£202	40.000	120.024 1	14241	40.722 1	00.000				
Grocery Stores	\$151,719,708	\$1,451.31 \$468.77	\$171,368,963.09 \$55.352.339.21	\$143,521,739 \$64,047,918	\$8,197,969 (\$15,042,307)	\$27,847,224 (\$8.695.579)	\$200	40,990	139,236 sf	14,346	48,733 sf	80,000 s	f 0			
lealth & Personal Care Stores Gasoline Stations	\$49,005,611 \$65.716.297	\$468.77	\$55,352,339.21	\$70,173,441	(\$15,042,307)	\$4,053,789										
Gasoline Stations	\$65,716,297	\$628.62	\$74,227,230.09	\$70,173,441	(\$4,457,144)	\$4,053,789	\$1.896	(2.351)	\$2,138 sf	(823)	748 sf	1.000 s	f (1)			
	\$40,324,647	\$385.73	\$45.547.101.52	\$39.752.200	\$572.447	\$4,053,789	\$1,890	(2,351)	\$2,136 ST	(823)	/46 ST	1,000 s	(1)			
Clothing & Clothing Accessories Stores	\$40,324,647	\$385./3	\$45,547,101.52	\$39,752,200		\$5,794,902	\$383	9,313	10.440 -6	3,260	6,454 sf	2,000 s	f 2			
Clothing Stores Jewelry, Luggage & Leather Goods	\$8,486,954	\$238.19	\$9,586,101.41	\$3,533,125	\$3,566,970 \$4,953,829	\$6,052,976	\$372	13,317	18,440 sf 16,271 sf	4,661	5,695 sf	1,500 s	т 2 f 3			
7. 00 0	\$26,644,580	\$254.87	\$30,095,325.83	\$35,627,045	(\$8,982,465)	(\$5,531,719)	\$3/2	13,317	10,2/1 ST	4,001	3,093 ST	1,500 s	3			
porting Goods, Hobby, Book & Music Book, Periodical & Music Stores	\$5,698,624	\$54.51	\$6,436,654.14	\$2,800,103	\$2,898,521	\$3,636,551	\$200	14,493	18,183 sf	5,072	6,364 sf	8,000 s	1			
General Merchandise Stores	\$182,320,144		\$205,932,468.75	\$361,417,571	(\$179.097.427)	(\$155,485,102)	\$200	14,473	10,103 31	3,07 2	0,304 SI	8,000 \$				
Aiscellaneous Store Retailers	\$40,433,756	\$386.78	\$45.670.341.25	\$68,978,659	(\$28.544.903)	(\$23,308,318)										
Used Merchandise Stores	\$7,668,382	\$73.35	\$8,661,515.96	\$8,451,092	(\$782,710)	\$210,424	\$118	(6,633)	1.783 sf	(2.322)	624 sf	9,000 s	f (0)			
Vonstore Retailers	\$18.671.345	\$178.60	\$21.089.475.28	\$14,177,160	\$4,494,185	\$6.912.315	J110	(0,033)	1,700 31	(2,522)	024 31	7,000 3	(0)			
Electronic Shopping & Mail-Order	\$12,563,379	\$120.18	\$14,190,465.17	\$6,305,291	\$6,258,088	\$7,885,174										
Direct Selling Establishments	\$4,733,975	\$45.28	\$5,347,073.22	\$3,443,205	\$1,290,770	\$1,903,868										
ood Services & Drinking Places	\$99,556,735	\$952.33	\$112,450,351.18	\$200,898,456	(\$101,341,721)	(\$88,448,105)										
Programming Potential			372.33 3114,400,331.10 32U0,070,430 (31U,321) (300,440,1U3)													
2016 Retail Potential (Full D			2016 Potential Store (Count		2026 Retail Potentia 196,052		and)			2026Potential 26 st					
76,112	51		10	siores		170,032	51				20 51	ores	_	_		
2016 Retail Potential (Discounte 27,339			2016 Potential Store (2026 Pro	ogram Area Potentic		2026Potential Store Count 9 stores									



Office Potential

Measuring forecasted trade area employment growth in White Collar industries, the potential 10-year building program equates to 23,274 sf after applied capture rate

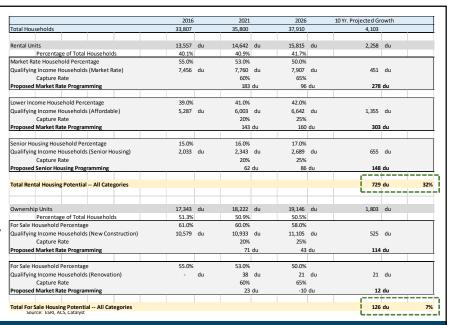
Trade Area Population Forecast (1)	2016 Total Population	2020 Total Population	2026 Total Population	Employee/Population
	104,540	110,964	118,079	0.6:
Trade Area Employment Category (SIC Codes)	2016 Trade Area Jobs	Percentage of Jobs	Forecasted 2020 Jobs (2)	orecasted 2026 Jobs (
Agriculture, forestry, fishing & hunting	37	0.1%	50	53
Mining	123	0.2%	166	176
Utilities	71	0.1%	96	102
Construction	1,838	3.7%	2,475	2,634
Manufacturing	2,690	5.4%	3,623	3,855
Wholesale trade	1,591	3.2%	2,143	2,280
Transportation and warehousing	685	1.4%	923	982
Retail trade	8,231	16.6%	11,085	11,796
Nonstore retailers	190	0.4%	256	272
Information	295	0.6%	397	423
Finance and Insurance "White C	ollar" 1,518	3.1%	2,044	2,175
Real estate, rental and leasing	1,091	2.2%	1,469	1,564
Professional, scientific and tech services	10,644	21.5%	14,335	15,254
Management	37	0.1%	50	53
Administrative, support, waste management & remediation	976	2.0%	1,314	1,399
Educational services	3,251	6.6%	4,378	4,659
Health care & social assistance	4,084	8.3%	5,500	5,853
Arts, entertainment and recreation	458	0.9%	617	656
Accommodation and food services	5,177	10.5%	6,972	7,419
Automotive repair and maintenance	757	1.5%	1,019	1,085
Other services	3,030	6.1%	4,081	4,342
Public administration	2,336	4.7%	3,146	3,348
Unclassified establishments	326	0.7%	439	467
	49,436	100.0%	66,578	70,847
Office-Oriented Jobs	2016 Trade Area Jobs	Forecasted 2020 Jobs		Building SF/Employe
White Collar Jobs	13,775	18,552	19,741	330
Office Space Programming		Forecasted 10 Year Net Add		D Year Programming (4
White Collar Office Space	4,545,750	1,968,825.79	17.6%	23,274



SH 199 Corridor Master Plan

Housing Potential

Measuring forecasted population growth in the trade area, the potential 10-year building program equates to **855 units** after applied capture rate in market, senior, affordable, and for sale categories combined.





10-Year Demand

Retail/Restaurant: 68,618 sf

• Office: 23,274 sf

Residential: (Market Rate) 278 du

(Lower Income) 303 du

(Senior Housing) 148 du

(New Construction) 114 du

(Renovated Construction) $\underline{12 \ du}$

855 du





SH 199 Corridor Master Plan

Conclusion Summary









Attached Townhomes

Senior and Independent Living

Mixed-Use Residential/Office Retail

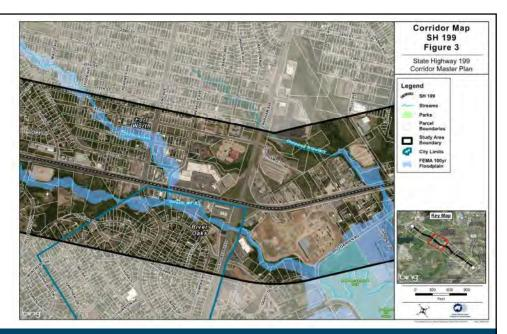
Streetscape-Node Development

- Despite regional strength, the Corridor is challenged by its brand identity, rather meek 10year program potential, and real estate conditions including higher land values and complexity of assembly.
- As such, the involved Cities will need to take a proactive approach to guide new interest and investment to the corridor
- This strategy should be targeted around strong placemaking concepts to attract a younger demographic to development "nodes" in key locations



Real Estate Analysis

- The corridor has been broken down into 6 subareas
- In each area, we studied physical, regulatory, assessed value, and ownership complexity

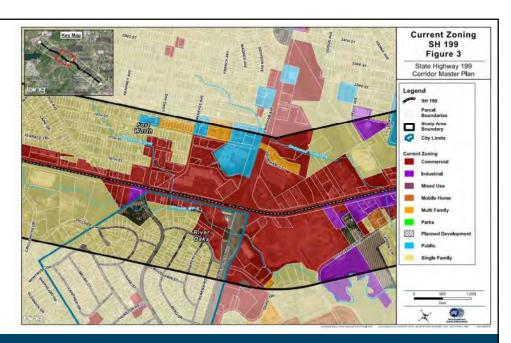




SH 199 Corridor Master Plan

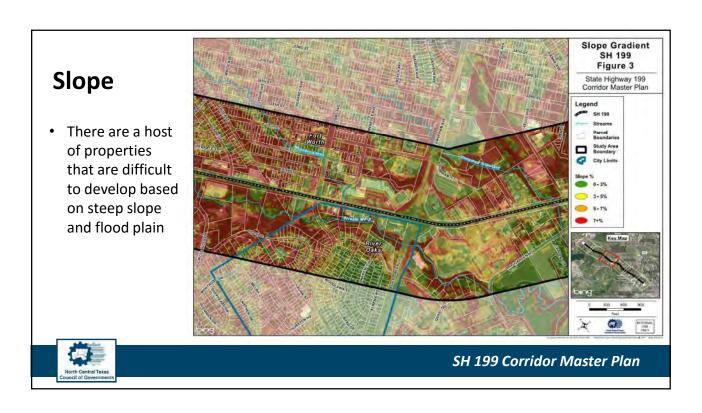
Zoning

 Current zoning may not allow the types of use having potential in the corridor over time



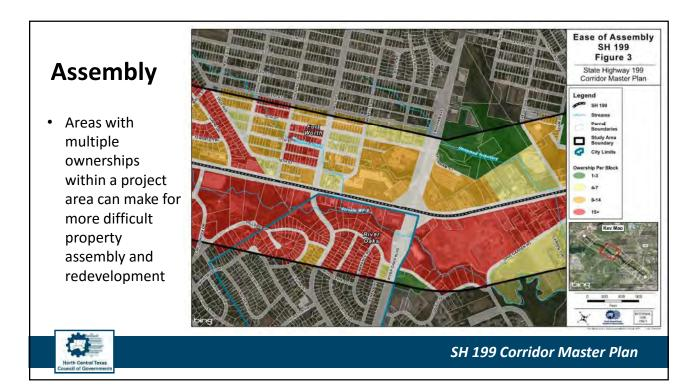


Land Use • There are areas where the land use may be altered through zoning to accommodate new development patterns Existing Land Use SH 199 Figure 3 Sute Highway 199 Corridor Master Plan Land Use Substitute Use Substitute Use Substitute Substitute



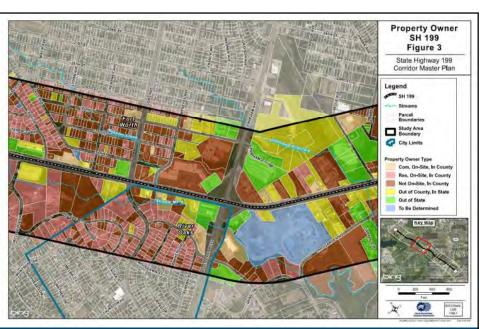
SH 199 Corridor Master Plan

Parcel Values SH 199 Figure 3 **Values** State Highway 199 Corridor Master Plan Assessed Study Area Boundary property values are a tool to measure areas \$5.00 - \$10.00 that are more \$15,00 plus likely to be purchased for redevelopment



Ownership

 The type of ownership can also directly impact the degree of difficulty a developer would face in property assembly for new construction

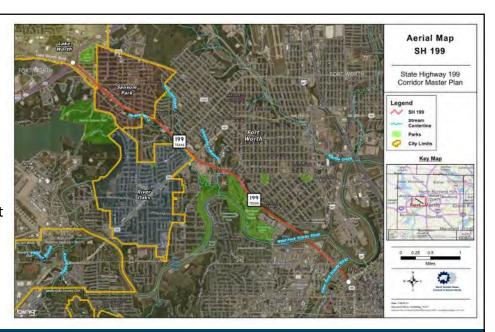




SH 199 Corridor Master Plan

Composite

 These factors will be combined to show properties that are more likely positioned for redevelopment or reinvestment





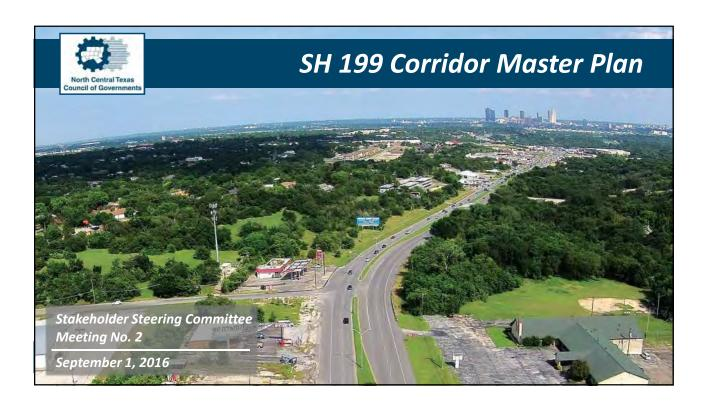
Next Steps

- Intersection and Roadway Recommendations for Future Traffic
- Evaluate and Recommend Drainage Improvements
- Finalize Economic Assessment

Schedule:

- Stakeholder Steering Committee Meeting No. 3
- Public Meeting No. 1
- Stakeholder Meeting No. 1





State Highway 199 Corridor Master Plan

From IH 820 to Belknap Street

Stakeholder Steering Committee Meeting No. 3 September 29, 2016 Technical Memorandum

Submittal Date:

May 5, 2017

Prepared For:

North Central Texas Council of Governments

Prepared By:

Freese and Nichols, Inc. 4055 International Plaza, Suite 200 Fort Worth, Texas 76109 817-735-7300 Texas Registered Engineering Firm F-2144



1.0 STAKEHOLDER STEERING COMMITTEE MEETING, SEPTEMBER 29, 2016

The third stakeholder steering committee meeting was held on September 29, 2016 at Fort Worth City Hall Development Conference Room. Personnel attending this meeting ranged from Texas Department of Transportation (TxDOT) staff, North Central Texas Council of Governments (NCTCOG) staff, City of Fort Worth staff, Tarrant County staff, Fort Worth Transportation Authority (FWTA) staff, and consultant team members. In total, 16 individuals attended the committee meeting.

The consultant team began the meeting by summarizing the second stakeholder steering committee meeting and the input that was provided by the attendees. Next, the consultant team presented an update regarding the traffic assessment task. The team updated attendees with the intersection levels-of-service under the 2016, 2027, and 2040 projected volume scenarios. Under the projected 2040, the consultant team showed the need for a six-lane roadway section from Interstate Highway (IH) 820 to University Drive and a four-lane section from University Drive to Belknap Street. In addition to State Highway (SH) 199 improvements, the team described recommendations for side street improvements at Roberts Cut Off Road and Long Avenue to improve intersection level-of-service. With the recommendations of lane configurations, the team also described parkway improvement opportunities and the need for improvements to be context sensitive.

During the meeting, NCTCOG reinforced the importance of providing multimodal transportation options to both existing and proposed facilities. The City of Fort Worth and TxDOT discussed the use of dynamic lane assignments that could vary during AM peak, PM peak, and unique traffic situations.

2.0 ATTACHMENTS

- A. Sign-In Sheet
- B. PowerPoint Presentation

Attachment A

Sign-In Sheet


SH 199 Corridor Master Plan Stakeholder Steering Committee Meeting #1 2 3 Sign-In Sheet

Date: 8/29/2016

	Office Phone		817-871-7909	817-392-2252	817-735-7517	817-782-7609	817-735-7517	817-370-6514		817-704-5635	817-392-8802	817-392-8011	817-399-4300	817-626-5421	817-392-6101	817-215-8632	817-626-3791 Ext. 103	817-704-2505	817-695-9248	817-695-9263	817-237-1211		817-392-8807	817-392-8807
	e-mail	76102 nancy.amos@fwta.org	Bryan.Beck@fortworthtexas.gov	76102 Todd.Blomstrom@fortworthtexas.gov	76109 CB@freese.com	Michael.branum@navy.mil	76109 tcb@freese.com	76133 Loyl.Bussell@txdot.gov	76133 John.Cordary@txdot.gov	76011 ndrozd@nctcog.org	76102 Salvador.Espino@fortworthtexas.gov	76102 eric.fladager@fortworthtexas.gov	76040 aureliano.flores@txdot.gov	76114 mgregory@riveroakstx.com	76102 Randle. Harwood@fortworthtexas.gov	76102 curvie.hawkins@fwta.org	76114 ghutson@sansompark.org	Tingram@nctcog.org	76011 dkessler@nctcog.org	76011 dlamers@nctcog.org	76135 bmcguire@lakeworthtx.org	76109 csr@freese.com	sami.roop@fortworthtexas.gov	76102 Dennis.Shingleton@fortworthtexas.go
n	Zip	76102	76102	76102	76109		76109	76133	76133	76011	76102	76102	76040	76114	76102	76102	76114	76011			76135	76109	76102	76102
ence Roor	City	Fort Worth	Fort Worth	Fort Worth	Fort Worth		Fort Worth	Fort Worth	Fort Worth	Arlington	Fort Worth	Fort Worth	Euless	River Oaks	Fort Worth	Fort Worth	Sansom Park	Arlington	Arlington	Arlington	Lake Worth	Fort Worth	Fort Worth	Fort Worth
t Worth), Development Confer	Address	801 Cherry Street, Suite 850	1000 Throckmorton Street	1000 Throckmorton Street	Freese & Nichols 4055 International Plaza, Suite 200		Freese & Nichols 4055 International Plaza, Suite 200	2501 S W Loop 820	2501 S W Loop 820	616 Six Flags Drive, Centerpoint Two	1000 Throckmorton Street	1000 Throckmorton Street	2501 W Euless Boulevard	4900 River Oaks Boulevard	1000 Throckmorton Street	801 Cherry Street, Suite 850	5705 Azle Avenue	616 Six Flags Drive, Centerpoint Two	616 Six Flags Drive, Centerpoint Two	616 Six Flags Drive, Centerpoint Two	3805 Adam Grubb	Freese & Nichols 4055 International Plaza, Suite 200	1000 Throckmorton Street	1000 Throckmorton Street
morton Street, For	Affiliation	FWTA	City of Fort Worth	City of Fort Worth	Freese & Nichols	NAS Fort Worth, JRB	Freese & Nichols	TxDOT	TxDOT	NCTCOG	City of Fort Worth	City of Fort Worth	TxDOT	City of River Oaks	City of Fort Worth	FWTA	City of Sansom Park	NCTCOG	NCTCOG	NCTCOG	City of Lake Worth	Freese & Nichols	City of Fort Worth	City of Fort Worth
Location: Fort Worth City Hall (1000 Throckmorton Street, Fort Worth), Development Conference Room	Job Title	Senior Vice President	Project Manager	Assistant Director, Transportation and Public Works Worth	Principal	Community Planning Liaison Officer	Transportation/Infrastructure	Deputy District Engineer	Director of Transportation Planning and Development	Senior Transportation Planner	Councilman, District 2	Planning Manager	Assistant Area Engineer	City Administrator	Director, Planning and Development Department	Assistant Vice President, Planning	City Administrator	Transportation Planner	Assistant Director of Transportation	Senior Program Manager	City Manager		District Director for Councilman Shingleton	Councilman, District 7
Location:	Name	Nancy Amos	Bryan Beck	Blomstrom Todd Blomstrom	Chris Bosco	Mike Branum	Buckinghan Todd Buckingham	Loyl Bussell	John Cordary	Nathan Drozd	Sal Espino	Eric Fladager	Aureliano Flores	Marvin Gregory	Randle Harwood	Curvie Hawkins	Greg Hutson	Trey Ingram	Dan Kessler	Dan Lamers	Brett McGuire	Richardson Cody Richardson	Sami Roop	Shingleton Dennis Shingleton
	Last Name		Beck	Blomstrom	Bosco	Branum	Buckinghan	Bussell	Cordary	Drozd	Espino	Fladager	Flores	Gregory	Harwood	Hawkins	Hutson	Ingram	Kessler	Lamers	McGuire	Richardson (Roop	Shingleton
	First Name Last Name	Nancy	Bryan	Todd	Chris	Mike	Todd	Loyi	John	Nathan		Eric	Aureliano	Marvin	Randle	Curvie	Greg		Dan	Dan		Cody	Sami	
	Title	_	Mr.	Mr.	Mr.	Mr.	Mr.	Mr.	Mr.	Mr.	Councilmar Sal	Mr.	Mr.	Mr.	Mr.	Mr.	Mr.		Mr.	Mr.	Mr.	Mr.		Councilmar Dennis
	Initial				3	fo	1	(8	2	3	B							7					7

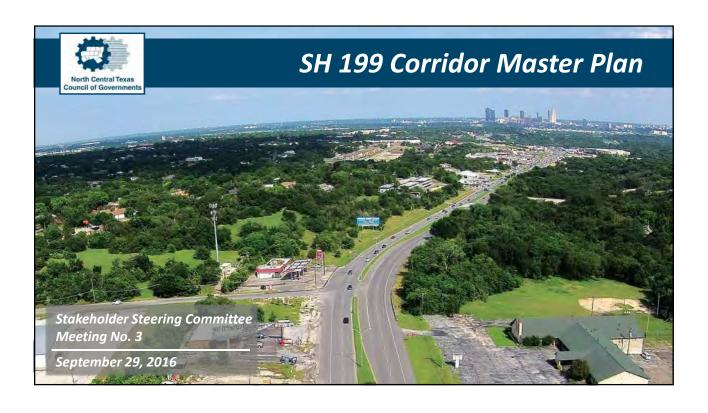
SH 199 Corridor Master Plan Stakeholder Steering Committee Meeting #1/3 Sign-In Sheet

		and the second second						- ACS	m m		 	 		
Office Phone	817-884-1653	X	817-782-7600	817-238-4400	817-399-4300	817-608-2376	817-704-5632	31-18	とい		ng an pilimende la kedikedende di k	na de la competica de la compe	and the second second	
Office	817-88		817-78	817-23	817-39	817-6	817-7(80	00		-			
e-mail	76196 rvskinner@tarrantcounty.com	trstallings@TarrantCounty.com	Michael.steffen@navy.mil	76135 SBTownsend@TarrantCounty.com	76040 Minh. Tran@txdot.gov	Arlington 76011 kweaver@nctcog.org	Arlington 76011 swesch@nctcog.org	76196 runner 2 Talona wi county con 817-804-113	jtde freese an 8-735-748,		основного при			
Zlp	76196	٤,		76135	76040	76011	76011	76196	FJ 76.9					
City	Fort Worth	S. 12		Fort Worth	Euless	Arlington	Arlington	FL	R					
Address	Suite	100 E. WERTHETKING SUTE 501 FW		6713 Telephone Road, Suite	evard	616 Six Flags Drive, Centerpoint Two	616 Six Flags Drive, Centerpoint Two	100 E. Wessmoorons	Thurstone ST MY	Polar				
Affiletion		Tarrant County	NAS Fort Worth, JRB	Tarrant County	TxDOT	NCTCOG	NCTCOG	LAREBART CA.	HZ					
Inb Title	Planning Manager, Transportation Services	Chief of Staff	Commanding Officer	Office of Commissioner JD Johnson	North Tarrant County Area Engineer	Program Manager	Project Engineer	TRALIS NOTATION	7					
Neme	Randy	Tom Stallings	Mike Steffen	Townsend Steven Townsend	Minh Tran	Karla Weaver	Sandy Wesch	Day Nat						
Section 1		Stallings	Steffen	Townsend	Tran	Weaver	Wesch	192	Damp					
	Randy	Tom	Mike	Steven	Minh	Karla	Sandy	1 1 A	3.9					
	Mr.	Mr.	Captain	Mir.	Mr. I	Ms.	Ms.		8					



Attachment B

PowerPoint Presentation





Project Scope

- A. Data Collection / Existing Conditions Analysis
- B. Traffic Assessment
- C. Economic Market Analysis
- D. Stakeholder and Public Involvement
- E. Corridor Design and Operation
 - i. Drainage Assessment
 - ii. Urban Design / Streetscape Alternatives
 - iii. Multi-modal Safety
- F. Corridor Master Plan Report (Technical Report with Exhibits)




SH 199 Corridor Master Plan

Review Steering Committee Meeting No. 2

- A. Traffic Assessment
 - Link Schools, Trails, Community Center to Nodes
 - Variety in Parkway and Alignment
- **B.** Economic Assessment
 - Change Market Through Public Policy
 - Mixed Use Land Use
 - Need for Strong Private Partner
 - Find Highest and Best Use for Property





Trade Area Boundary

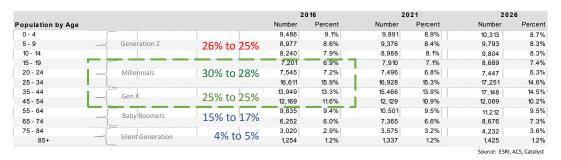
- 10-minute drive to corridor
- Does not pass 7th Street or Downtown
- Defined by natural and transportation boundaries such as Lake Worth, Meacham Airport, NASJRB, railroad, and highways
- Results show a stronger draw from northern communities





Market Analysis

Population Age Analysis – measuring trade area age trends over 10 years



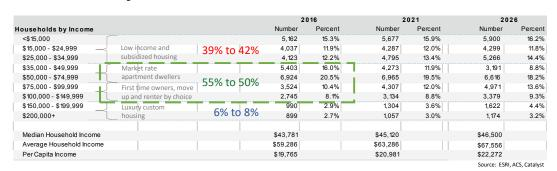
Population Age Observations:

- 1. Millennials and Gen X are the largest population segments.
- 2. In general, the trade area 85% younger than 54, with 35% in their 20's and 30's.
- 3. This younger population provides a supportive climate for urban redevelopment



SH 199 Corridor Master Plan

Income Analysis – measuring trade area household trends over 10 years



Household Income Observations:

- $1. \ Lower income segment growing; requires subsidized programs for housing and lacks retail potential\\$
- 2. Market rate households declining; strategies should be prepared to stem this decline
- 3. Upper market increasing despite lower income trends, but not large enough to alter market



Market "Tapestry" Segments

ESRI Psychographic Reports

1. Ethnic Enclaves

2. Ethnic Enclaves

LifeMode: Up and Coming Families (7A) 11.9% Young ethnically diverse families, hard working, educated, shoppers

Hometown

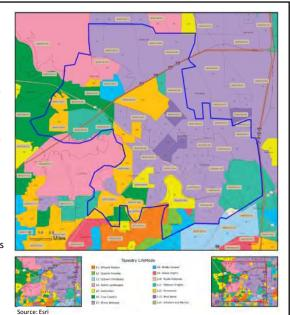
LifeMode: Traditional Living (12B) 8.4% Younger families, childless couples, educated, community-loyalty

4. Hometown

LifeMode: Small Town Simplicity (12C) 5.4% Young families and single older person households, community focus

5. Cozy Country Living

LifeMode: Heartland Communities (6F) 4.7% Older singles & childless couples, retirees, community-loyalty



SH 199 Corridor Master Plan

North Central Texas Council of Governments

Conclusion Summary







Senior and Independent Living



Mixed-Use Residential/Office Retail



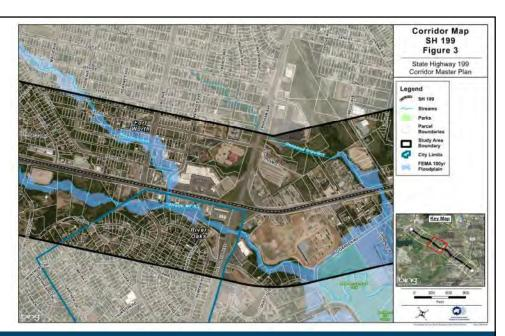
Streetscape-Node Development

- Despite regional strength, the Corridor is challenged by its brand identity, rather meek 10year program potential, and real estate conditions including <u>higher land values and</u> <u>complexity of assembly</u>.
- As such, the <u>involved Cities will need to take a proactive approach</u> to guide new interest and investment to the corridor
- This strategy should be targeted around strong placemaking concepts to attract a younger demographic to development "nodes" in key locations



Real Estate Analysis

- The corridor has been broken down into 6 subareas
- In each area, we studied physical, regulatory, assessed value, and ownership complexity

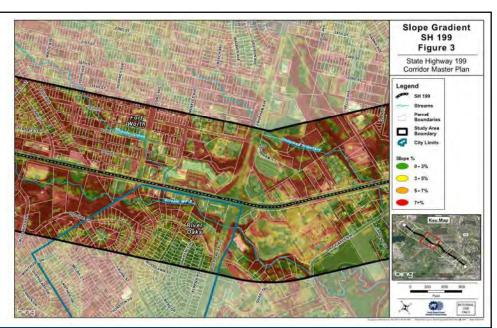




SH 199 Corridor Master Plan

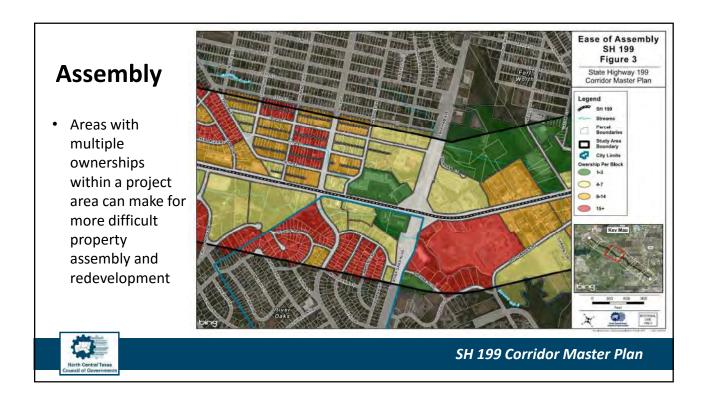
Slope

 There are a host of properties that are difficult to develop based on steep slope and flood plain



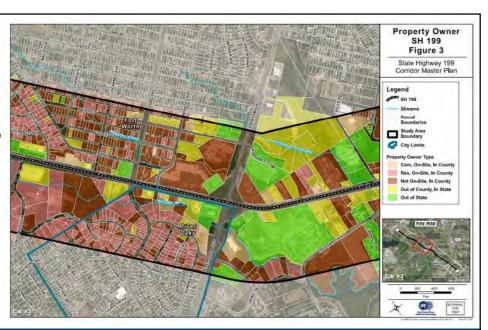


Parcel Values SH 199 Figure 3 **Values** State Highway 199 Corridor Master Plan Assessed Study Area Boundary property values are a tool to measure areas \$5.00 - \$10.00 that are more \$15,00 plus likely to be purchased for redevelopment SH 199 Corridor Master Plan



Ownership

 The type of ownership can also directly impact the degree of difficulty a developer would face in property assembly for new construction

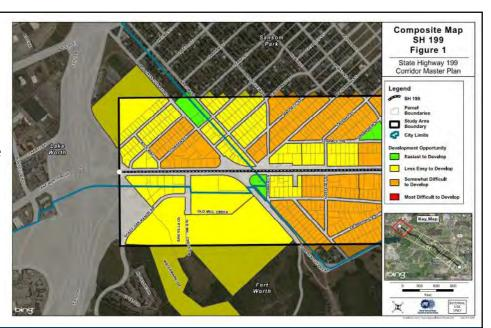




SH 199 Corridor Master Plan

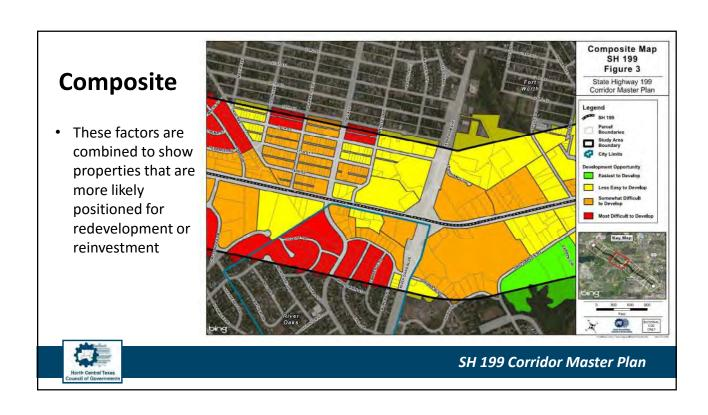
Composite

 These factors are combined to show properties that are more likely positioned for redevelopment or reinvestment

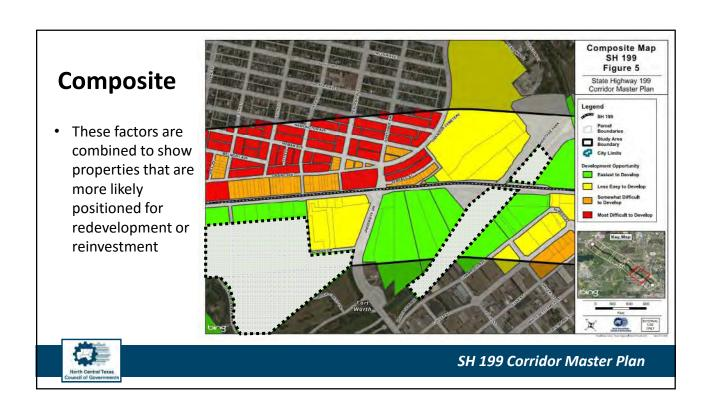




Composite These factors are combined to show properties that are more likely positioned for redevelopment or reinvestment Composite State Highway 199 Figure 2 State Highway 199 Figure 199 Figure 2 State Highway 199 Figure 199 Fi



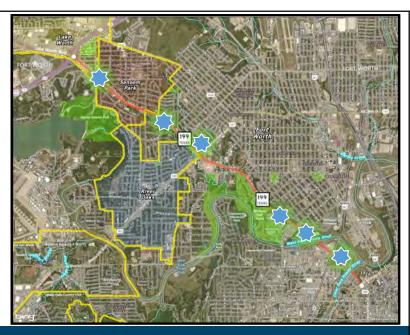
Composite These factors are combined to show properties that are more likely positioned for redevelopment or reinvestment Composite Composite State Highway 199 Condrive Master Plan Legend Partial Plantage Bendary Positioned Good For redevelopment or reinvestment State Figure 4 State Highway 199 Condrive Master Plan State Highway 199 Condrive Master Plan



Composite These factors are combined to show properties that are more likely positioned for redevelopment or reinvestment Composite State Highway 199 Figure 6 State Highway 199 Corridor Master Plan Legend Percel Boundaries Boundaries Corridor Master Plan Legend Corridor Master Plan Legend Percel Boundaries Boundaries Boundaries Corridor Master Plan Legend Legend Percel Boundaries Boundaries

Overall Composite

 These factors are combined to show properties that are more likely positioned for redevelopment or reinvestment





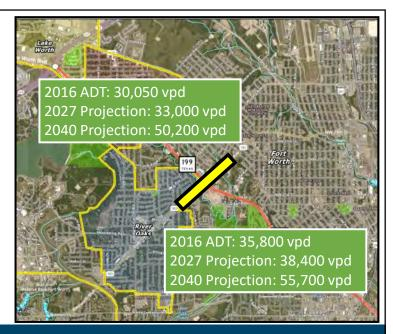
SH 199 Corridor Master Plan



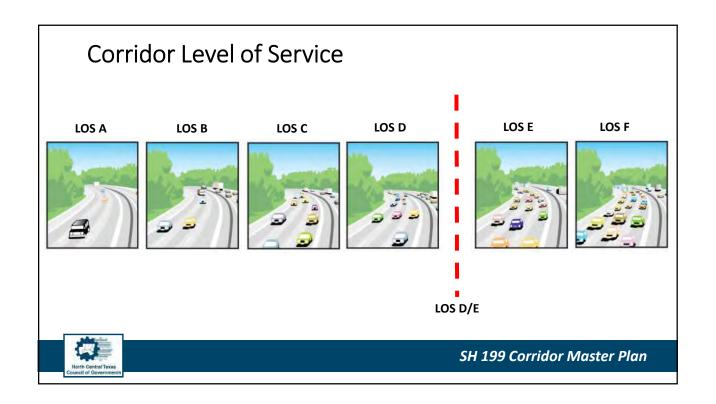


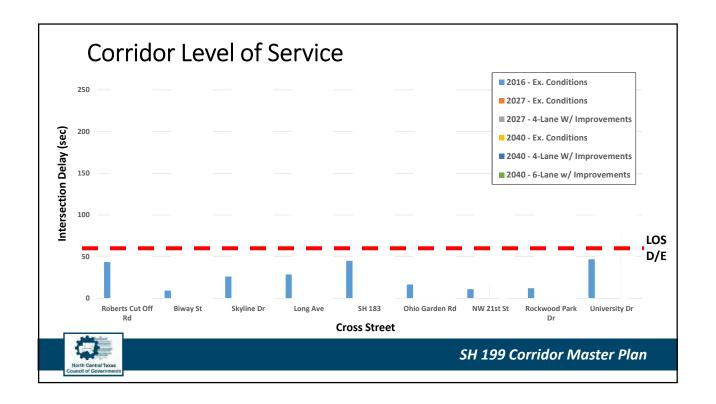
Corridor Volumes

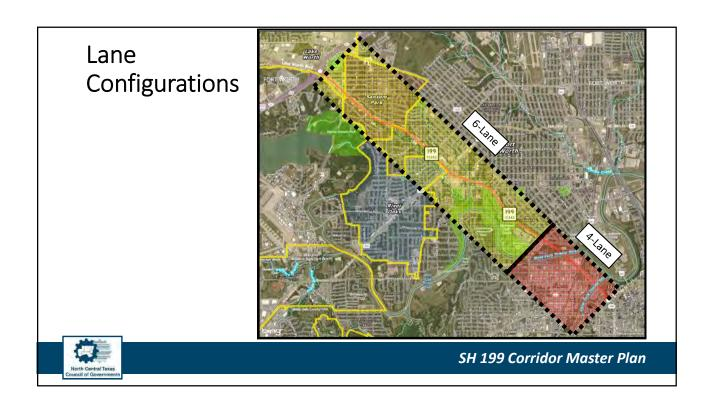
- 2016 ADT on 4/19/2016
- Projections from NCTCOG Forecast 2040
 - 2016 2027 = 1.5% Growth
 - 2027 2040 = 3.0% Growth
- 6-Lanes Necessary Between 2030 and 2035

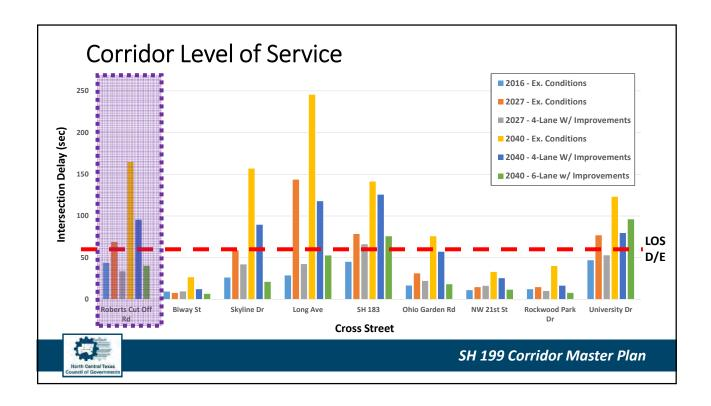


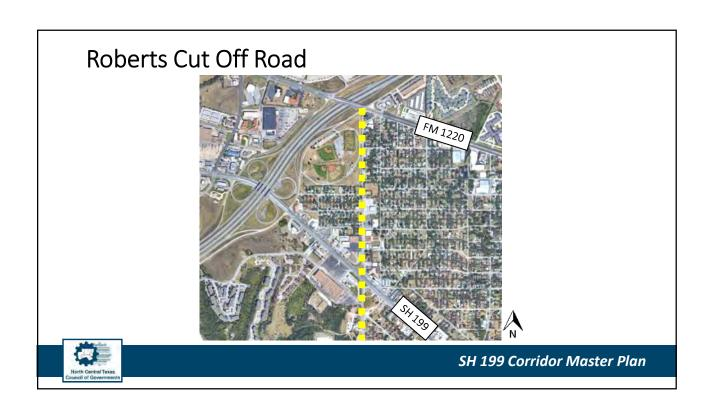


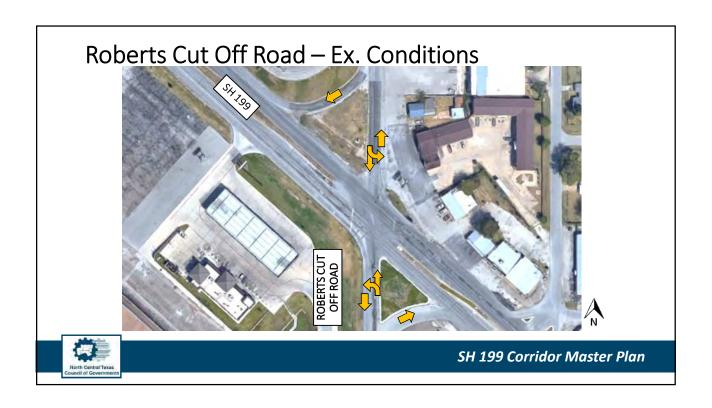









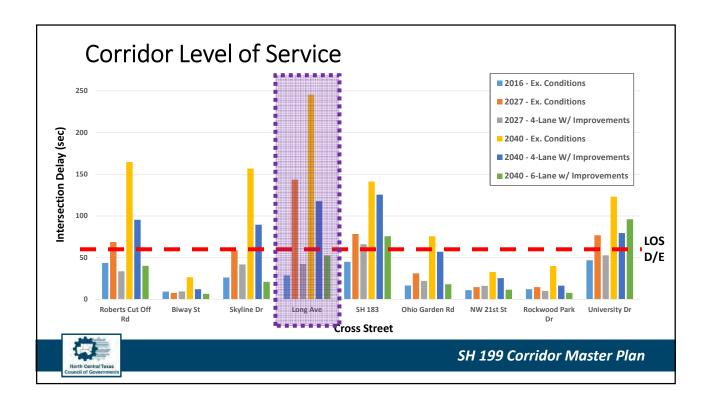


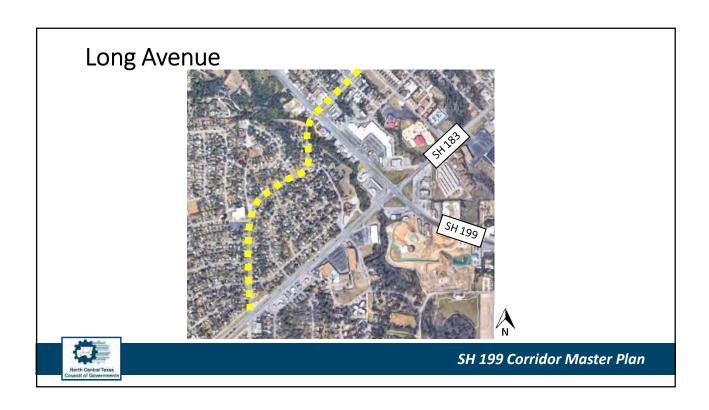


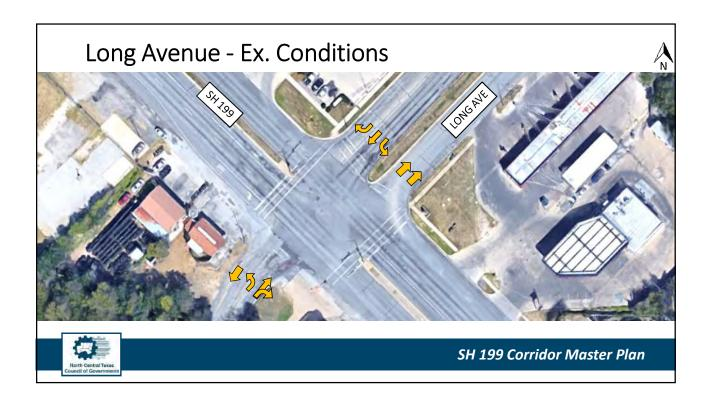















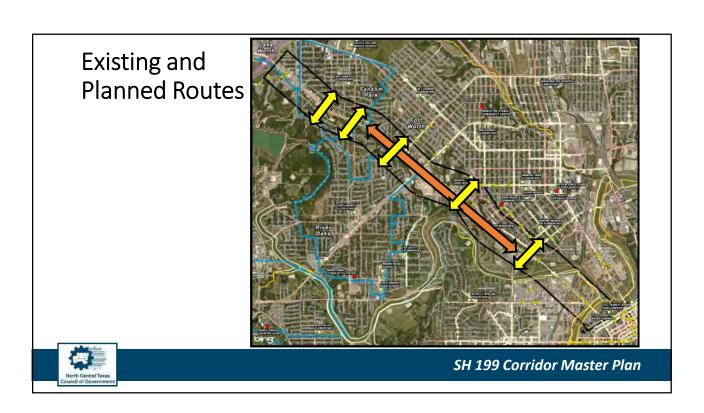


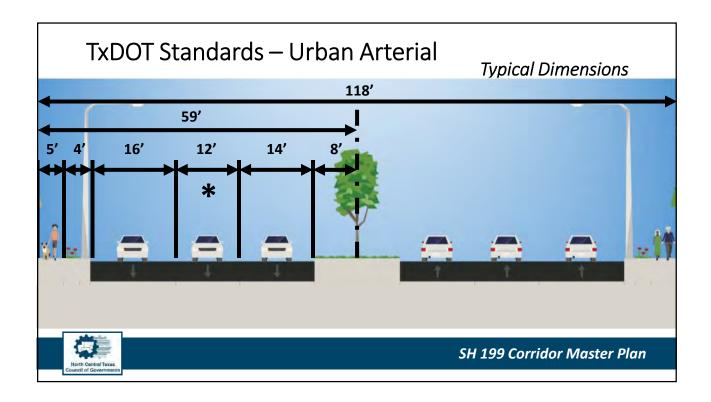


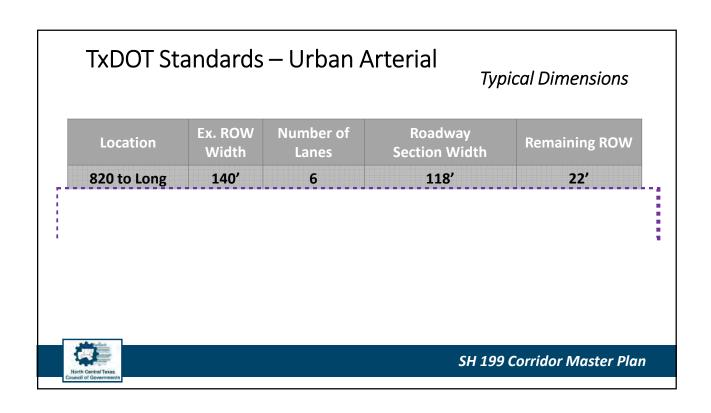




Existing ROW SH 199 Corridor Master Plan







TxDOT Standards – Urban Arterial

Remaining ROW Options



Buffered Bike Lane and Enhanced Landscaping



Sidepath and Transit
Stop



Site Furnishings

SH 199 Corridor Master Plan

TxDOT Standards – Urban Arterial

Remaining ROW Options

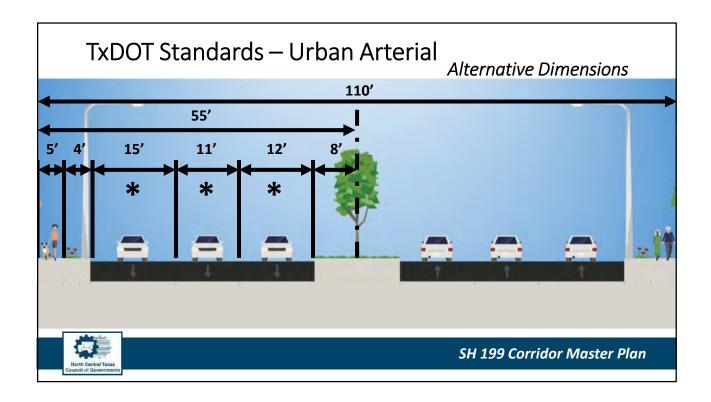


Wayfinding and Public Art



Separated Bike Lane



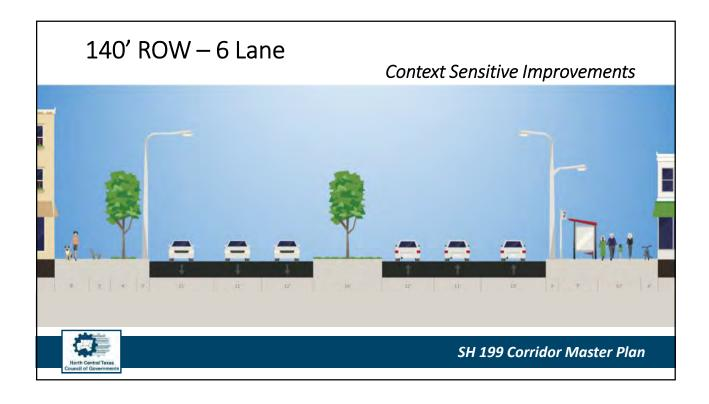


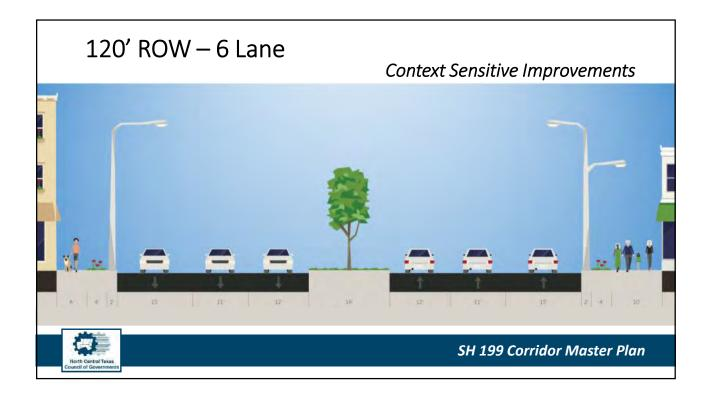
TxDOT Standards – Urban Arterial Alternative Dimensions

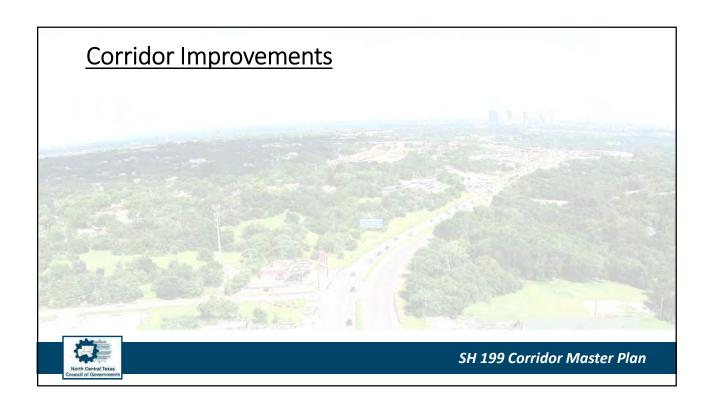
Location	Ex. ROW Width	Number of Lanes	Roadway Section Width	Remaining ROW		
820 to Long	140'	6	110' (from 118')	30' (from 22')		
Long to University	120′	6	110' (from 118')	10' (from 2')		
University to West Fork Trinity River	120'	4	88' (from 94')	32' (from 26')		











Summary













SH 199 Corridor Master Plan

Next Steps

Schedule:

- Public Meeting No. 1
 - Monday, October 24 at 6 pm at the River Oaks Community Center
- Stakeholder Meeting No. 1
 - Week of October 24th
- Stakeholder Steering Committee Meeting No. 4
 - Thursday, October 27th, 2:30 pm to 4 pm





State Highway 199 Corridor Master Plan

From IH 820 to Belknap Street

Stakeholder Steering Committee Meeting No. 4 October 27, 2016 Technical Memorandum

Submittal Date:

May 5, 2017

Prepared For:

North Central Texas Council of Governments

Prepared By:

Freese and Nichols, Inc. 4055 International Plaza, Suite 200 Fort Worth, Texas 76109 817-735-7300 Texas Registered Engineering Firm F-2144



1.0 STAKEHOLDER STEERING COMMITTEE MEETING, OCTOBER 27, 2016

The fourth stakeholder steering committee meeting was held on October 27, 2016, at Fort Worth City Hall Development Conference Room. Personnel attending this meeting included staff from Texas Department of Transportation (TxDOT), North Central Texas Council of Governments (NCTCOG), City of Fort Worth, City of River Oaks, Tarrant County, Fort Worth Transportation Authority (FWTA), Naval Air Station Fort Worth (NAS Fort Worth JRB) and consultant team members. In total, 19 individuals attended the committee meeting.

The consultant team began the meeting by summarizing the community and stakeholder feedback that was received between October 24, 2016, and October 26, 2016. The team explained that the project goals, originally shared by the stakeholder steering committee, were similar to those heard at the first community meeting during the evening of October 24, 2016. Next, the consultant team presented the recommendations for the roadway cross section, including vehicular travel lanes, a separated bike lane, and pedestrian accommodations. The team noted the possible linkages on and off State Highway (SH) 199 that would improve the regional multimodal transportation network. These linkages include connections to the Trinity Trails and the Lake Worth Regional Trail. With these holistic improvements in mind, the team provided alternative cross sections, depending on the right-of-way width and the roadway design criteria. In addition to the cross sections, the consultant team presented plan view intersection sketches of the Roberts Cut Off, SH 183, and University Drive intersections with SH 199.

During the meeting, a NAS Fort Worth JRB representative recommended the installation of a FWTA transit stop and a bike share station near the base entrance. It was proposed that these improvements would help reduce the number of local vehicle miles traveled and encourage multimodal transportation. The City of Fort Worth and Tarrant County representatives recommended that the consultant team investigate the possibility of a pedestrian and bicycle connection from SH 199 to the Trinity Trails through Rockwood Golf Course.

2.0 ATTACHMENTS

- A. Sign-In Sheet
- B. PowerPoint Presentation

Attachment A

Sign-In Sheet


SH 199 Corridor Master Plan Stakeholder Steering Committee Meeting #4 Sign-In Sheet

Date: 8/29/2016 Location: Fort Worth City Hall (1000 Throckmorton Street, Fort Worth), Development Conference Room

SCHOOL STATE OF THE PERSON NAMED IN	Office Phone		817-871-7909	817-735-7517	817-782-7609	817-735-7517	817-370-6514		817-626- 3791, x104	817-704-5635	817-392-8802	817-392-8011	817-399-4300	817-626-5421	817-392-6101	817-215-8632	817-704-2505	817-695-9248	817-695-9263	817-237-1211		817-884-1173	817-392-8807	817-392-8807
	e-mail		76102 Bryan.Beck@fortworthtexas.gov	76109 CB@freese.com	Michael.branum@navy.mil	76109 tcb@freese.com	76133 Loyl.Bussell@txdot.gov	76133 John.Cordary@txdot.gov	76114 rdouglas@sansompark.org	ndrozd@nctcog.org	Salvador. Espino@fortworthtexas.gov	76102 eric.fladager@fortworthtexas.gov	76040 aureliano.flores@txdot.gov	76114 mgregory@riveroakstx.com	76102 Randle. Harwood@fortworthtexas.gov 817-392-6101	76102 curvie.hawkins@fwta.org	Arlington 76011 Tingram@nctcog.org	Arlington 76011 dkessler@nctcog.org	Arlington 76011 dlamers@nctcog.org	76135 bmcguire@lakeworthtx.org	76109 csr@freese.com	76196 wcriley@tarrantcounty.com	76102 sami.roop@fortworthtexas.gov	76102 Dennis.Shingleton@fortworthtexas.go 817-392-8807
	Zip		76102	76109		76109	76133	76133	76114	76011	76102	76102	76040	76114	76102	76102	76011	76011	76011	76135	76109	76196	76102	76102
IIION BOUL	City		Fort Worth	Fort Worth		Fort Worth	Fort Worth	Fort Worth	Sansom Park	Arlington	Fort Worth	Fort Worth	Euless	River Oaks	Fort Worth	Fort Worth	Arlington	Arlington	Arlington	Lake Worth	Fort Worth	Fort Worth	Fort Worth	Fort
(1000 1 mockmonon sueer, Fort Worth), Development Comerence Room	Address	5705 Azle Avenue	1000 Throckmorton Street	Freese & Nichols 4055 International Plaza, Suite 200		Freese & Nichols 4055 International Plaza, Suite 200	2501 S W Loop 820	2501 S W Loop 820	5705 Azle Avenue	616 Six Flags Drive, Centerpoint Two	1000 Throckmorton Street	1000 Throckmorton Street	2501 W Euless Boulevard	4900 River Oaks Boulevard	1000 Throckmorton Street	801 Cherry Street, Suite 850	616 Six Flags Drive, Centerpoint Two	616 Six Flags Drive, Centerpoint Two	616 Six Flags Drive, Centerpoint Two	3805 Adam Grubb	Freese & Nichols 4055 International Plaza, Suite 200	100 E. Weatherford, Suite 401	1000 Throckmorton Street	1000 Throckmorton Street
morton Street, For	Affiliation	Sansom Park	City of Fort Worth	Freese & Nichols	NAS Fort Worth, JRB	Freese & Nichols	TxDOT	TxDOT	Sansom Park	NCTCOG	City of Fort Worth	City of Fort Worth	TxDOT	City of River Oaks	City of Fort Worth	FWTA	NCTCOG	NCTCOG	NCTCOG	City of Lake Worth	Freese & Nichols	Tarrant County	City of Fort Worth	City of Fort Worth
Location: Fort Worth City Hall (1900 1 prock	Job Title	Mayor	Project Manager	Principal	Community Planning Liaison Officer	Transportation/Infrastructure	Deputy District Engineer	Director of Transportation Planning and Development	Director of Community Development	Senior Transportation Planner	Councilman, District 2	Planning Manager	Assistant Area Engineer	City Administrator	Director, Planning and Development Department	Assistant Vice President, Planning	Transportation Planner	Assistant Director of Transportation	Senior Program Manager	City Manager		Transportation Services Director	District Director for Councilman Shingleton	Councilman, District 7
Location: r	Name	Jim Barnett	Bryan Beck	Chris Bosco	Mike Branum	Buckinghan Todd Buckingham	Loyi Bussell	John Cordary	Ron Douglas	Nathan Drozd	Sal Espino	Eric Fladager	Aureliano Flores	Marvin Gregory	Randle Harwood	Curvie Hawkins	Trey Ingram	Dan Kessler	Dan Lamers	Brett McGuire	Richardson Cody Richardson	Bill Riley	Sami Roop	Shingleton Dennis Shingleton
	ast Name		Beck	Bosco	Branum	Buckinghan	Bussell		Douglas	Drozd	Espino	Fladager	Flores	Gregory	Harwood	Hawkins	Ingram	Kessler	Lamers	McGuire	Richardson	Riley	Roop	Shingleton
	First Name Last Name	mil	Bryan	Chris	Mike	Todd	Loyl	John	Ron	Nathan		Eric	Aureliano	Marvin	Randle	Curvie	Trey	Dan	Dan	Brett	Cody	18	Sami	Dennis
	Title	Mayor	Mr.	Mr.	Mr.	Mr.	Mr.	Mr.	Mr.	Mr.	Councilman Sal	Mr.	Mr.	Mr.	Mr.	Mr.	Mr.	Mr.	-tvir.	Mr.	Mr.	Mr.		Councilmar Dennis
	Initial		98	3		3		8	>	2	35	B							4			ide		

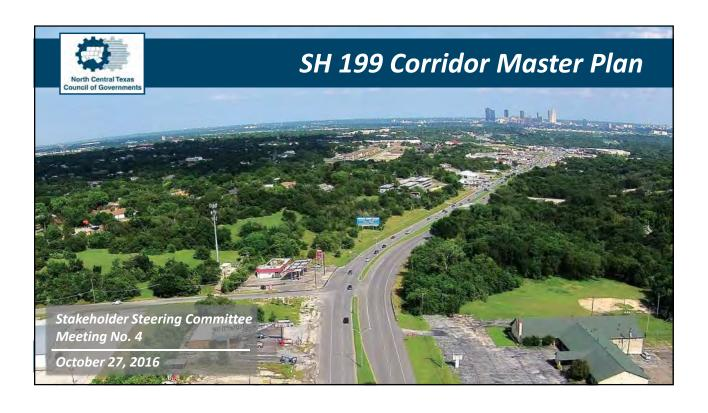
SH 199 Corridor Master Plan Stakeholder Steering Committee Meeting #4 Sign-In Sheet

														- 25:		
Office Phone	817-884-1653	817-626-5421 ext 322		817-782-7600	817-238-4400	817-399-4300	817-608-2376	817-704-5632	817-626-3791 Ext. 103		817215			201-496	7431	
e-mail	76196 rvskinner@tarrantcounty.com	76114 gsmith@riveroakstx.com	trstallings@TarrantCounty.com	Michael.steffen@navy.mil	76135 SBTownsend@TarrantCounty.com	76040 Minh.Tran@txdot.gov	Arlington 76011 kweaver@nctcog.org	Arlington 76011 swesch@nctcog.org	76114 awinkle@sansompark.org	ramosjohn@castleberryisd.net	Sandis. Sono Juta. Ou	Kray & toole designable	Denver Bozog ahaire@tooledesign.com	ilockwood @ tooledesign ton- 496-25:	jfdofnese.an	
Zip	76196	76114			76135	76040	76011	76011			75/02		8620			
City	Fort Worth	River Oaks			Fort Worth	Euless	Arlingtor	Arlingtor	Sansom Park		FW		Denver			
	100 E. Weatherford, Suite 401	4900 River Oaks Boulevard			6713 Telephone Road, Suite 301	2501 W Euless Boulevard	616 Six Flags Drive, Centerpoint Two	616 Six Flags Drive, Centerpoint Two	5705 Azle Avenue		801 Cherry St.	>				
Affiliation	Tarrant County	City of River Oaks	Tarrant County	NAS Fort Worth, JRB	Tarrant County	TxDOT	NCTCOG	NCTCOG	City of Sansom Park	Castleberry ISD	FWTA	TDG	404	9D1 -	FNI	
Job Title	Planning Manager, Transportation Services	Public Works Director	Chief of Staff	Commanding Officer	Office of Commissioner JD Johnson	North Tarrant County Area Engineer	Program Manager	Project Engineer	City Administrator		Transit Planon		Engineer	Transportation Engineer		
Name	Randy Skinner	Gordon Smith	Tom Stallings	Mike Steffen	Townsend Steven Townsend	Minh Tran	Karla Weaver	Sandy Wesch	Angie Winkle	John Ramos		Ken Ray	Ashley Haire Ashley Haire	Lockwood be		
ast Name	Skinner	Smith	Stallings	Steffen	ownsend	Tran	Weaver	Wesch	Winkle	Ramos	Sen	Ray	Haire	Lockwood	DENNE	
First Name Last Name	Randy	Gordon	Tom	Mike	Steven	Minh	Karla	Sandy V	Angie	John	Sandip	Ken	Ashley	Tan 1		
Title Fi	Mr.	Mr.	Mr.	Captain	Mr.	Mr.	Ms.	Ms.	Ms.	Mr.	Mr. 6	Mc.	Ms .	7	MK.	
Initial	15 N	\chi_S	2	0	A	1/2	2	3	-	2	B	77	¥	N	8	



Attachment B

PowerPoint Presentation





Project Scope



- B. Traffic Assessment
- C. Economic Market Analysis
- D. Stakeholder and Public Involvement
- E. Corridor Design and Operation
 - i. Drainage Assessment
 - ii. Urban Design / Streetscape Alternatives
 - iii. Multi-modal Safety
- F. Corridor Master Plan Report (Technical Report with Exhibits)



SH 199 Corridor Master Plan

Community and Stakeholder Feedback





What is Great?

- Alignment
- Corridor Connectivity
- Regional Development
- Views and Vistas
- History and Resources







SH 199 Corridor Master Plan

What Needs Improvement?

- Signal Timing
- Large Intersection Queues
- Sit-Down Restaurants
- On-Site Drainage



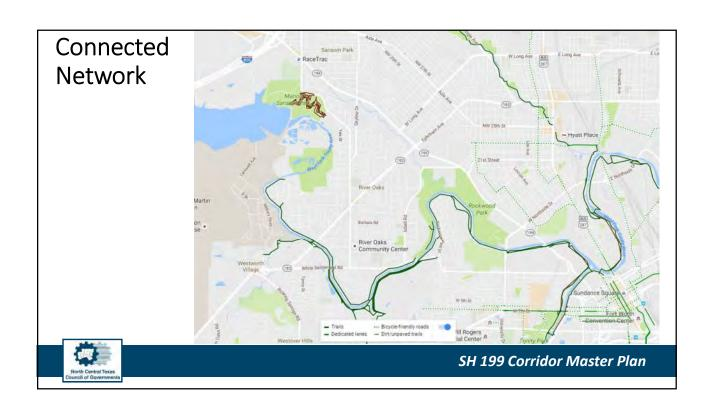


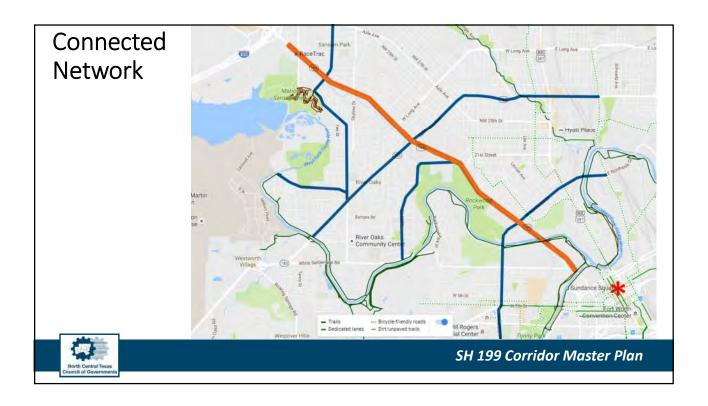
What Would You Like to See?

- Landscaping
- Lighting
- Multi-modal Accommodations
- Local, Family-Friendly Retail
- Turn Lanes at Median Openings
- Remove Pawn Shops
- Remove Used Car Lots





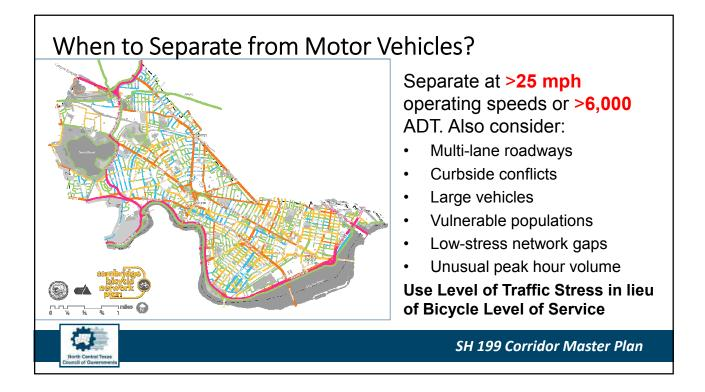






SH 199 Corridor Master Plan

Network List Worth Regrond Feel - Prelimenty Field Algebrase List Worth Regrond Feel - Prelimenty Fe



SEPARATED BICYCLE LANE // PRINCIPLES

Safety:

- Minimize conflicts
- Encourage yielding
- Delineate space
- Provide consistency



SH 199 Corridor Master Plan

SEPARATED BICYCLE LANE // PRINCIPLES

Safety:

- Minimize conflicts
- Encourage yielding
- Delineate space
- Provide consistency

Comfort:

- Separate modes
- Balance delay
- Accommodate passing bicyclists



SEPARATED BICYCLE LANE // PRINCIPLES

Safety:

- Minimize conflicts
- Encourage yielding
- Delineate space
- Provide consistency

Comfort:

- Separate modes
- Balance delay
- Accommodate passing bicyclists

Connectivity:

- Provide direct, seamless transitions
- Integrate into multimodal network

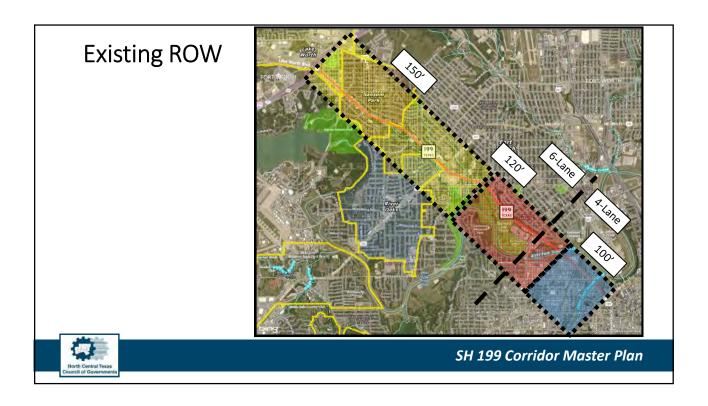


Walkable Environment

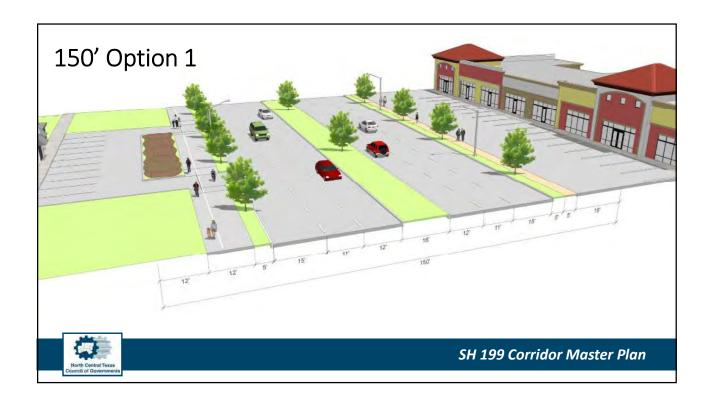
- 1) Comfortable
- 2) Engaging
- 3) Accessible
- 4) Convenient
- 5) Connected
- 6) Vibrant
- 7) Safe
- 8) Legible

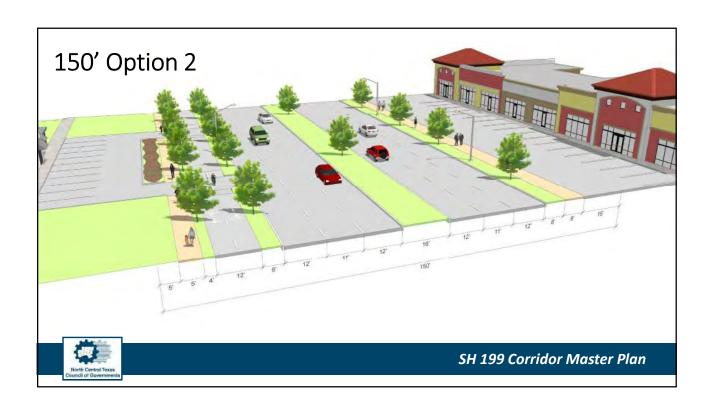


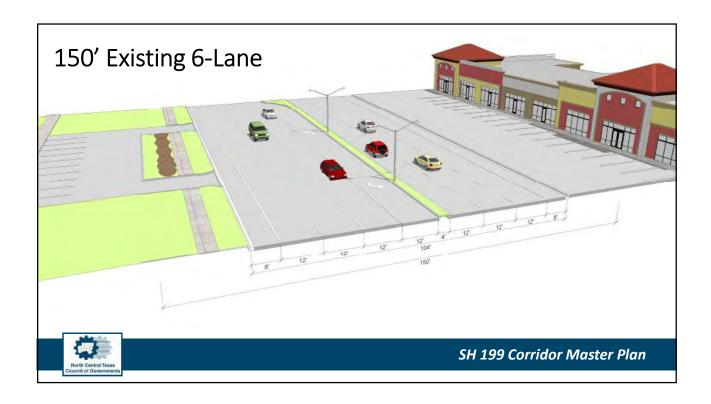






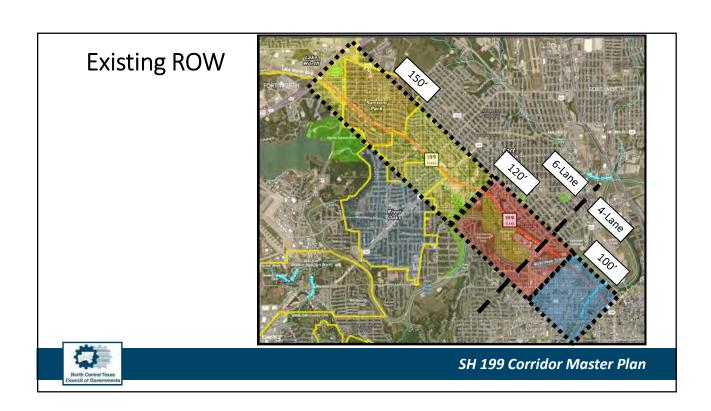


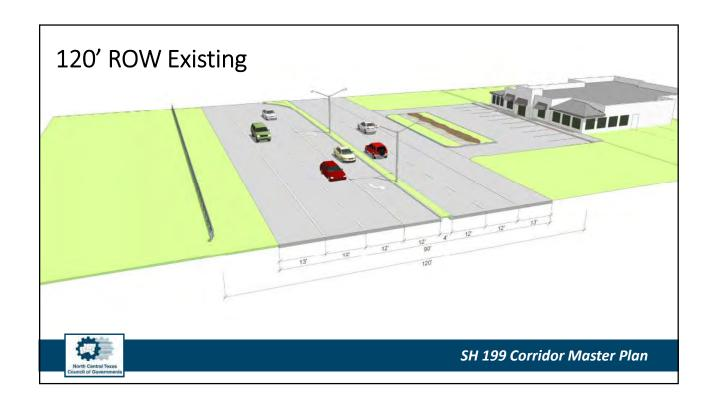


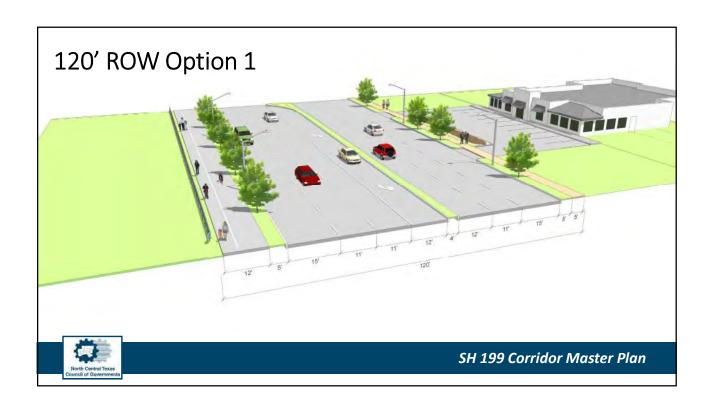


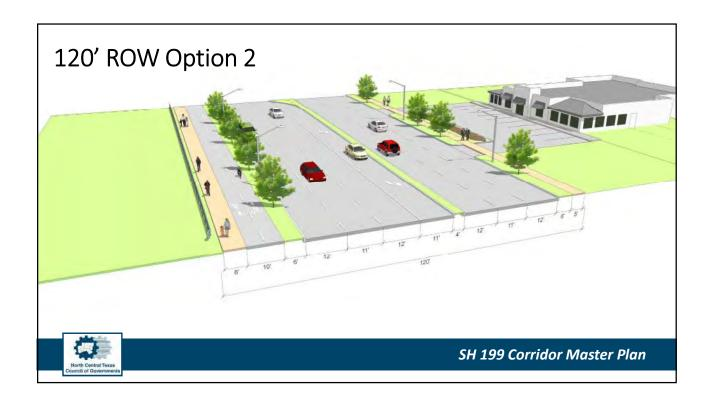














Intersection at Roberts Cut Off Rd





SH 199 Corridor Master Plan

Intersection at SH 183





SH 199 Corridor Master Plan

Intersection at SH 183





SH 199 Corridor Master Plan

Intersection at University





SH 199 Corridor Master Plan

Intersection at University





Meeting Date: October 27, 2016

SH 199 Corridor Master Plan

Next Steps

Schedule:

- Stakeholder Steering Committee Meeting No. 5
- Refine Intersection and Typical Section Alternatives
- Develop Streetscape Alternatives





State Highway 199 Corridor Master Plan

From IH 820 to Belknap Street

Stakeholder Steering Committee Meeting No. 5 January 26, 2017 Technical Memorandum

Submittal Date:

May 5, 2017

Prepared For:

North Central Texas Council of Governments

Prepared By:

Freese and Nichols, Inc. 4055 International Plaza, Suite 200 Fort Worth, Texas 76109 817-735-7300 Texas Registered Engineering Firm F-2144



1.0 STAKEHOLDER STEERING COMMITTEE MEETING, JANUARY 26, 2017

The fifth stakeholder steering committee meeting was held on January 26, 2017, at Fort Worth City Hall Development Conference Room. Personnel attending this meeting ranged from Texas Department of Transportation (TxDOT) staff, North Central Texas Council of Governments (NCTCOG) staff, City of Fort Worth staff, City of Sansom Park staff, Tarrant County staff, Fort Worth Transportation Authority (FWTA) staff, and consultant team members. In total, 16 individuals attended the committee meeting.

The consultant team began the meeting by summarizing regional development news with the announcement of the Northside Community Health Center at 4900 Jacksboro Highway in Fort Worth. The team then presented the intersection alternative concept at Roberts Cut Off Road. The team explained that this alternative intersection would expand developable land, control access, provide more defined turning movements, and would provide shorter, defined crossing for cyclists and pedestrians. After reviewing the intersection alternative, the consultant presented five potential cross sections at different locations within the project limits, including the 120-foot and the 150-foot right-of-way zones. These cross sections were presented to show the attendees the existing topography and the method which the proposed roadway would interact with the local context. The cross sections showed potential locations for travel lanes, medians, sidewalks, and retaining walls. Finally, the consultant team presented a series of preference survey questions to the committee regrading urban design and streetscape alternatives. The attendees were given electronic response devices to give input to ten questions. These questions were provided to facilitate a discussion regarding the areas for streetscape focus and preferred styles of the corridor.

During the committee meeting, attendees showed preference toward durable materials, branding with site elements, pedestrian spaces, public art, light emitting diode (LED) lighting, and maintaining the historic Northside theme in the State Highway (SH) 199 streetscape. The City of Fort Worth mentioned that if the retaining wall between the SH 199 roadway and the Grand Avenue Historic District needed to be removed that it should be replaced with a decorative retaining wall that would include a mural, public art, or a color and pattern theme similar to themes in the area. In addition, TxDOT recommended that the consultant team review the option to reduce the median width within the 120-foot right-of-way section of SH 199. By reducing the median, there would potentially be less impacts to the Grand Avenue Historic District and the Rockwood Golf Course.

2.0 ATTACHMENTS

- A. Sign-In Sheet
- B. PowerPoint Presentation
- C. Preference Survey Results

Attachment A

Sign-In Sheet

Stakeholder Steering Committee Meeting #5 Sign-In Sheet SH 199 Corridor Master Plan

Date: 1/26/2017 Location: Fort Worth City Hall (1000 Throckmorton Street, Fort Worth), Development Conference Room

Office Phone		gov 817-871-7909	817-735-7517	817-782-7609	817-735-7517	817-370-6514		817-626- 3791, x104	817-704-5635	exas.gov 817-392-8802	3.gov 817-392-8011	817-399-4300	817-626-5421	exas.gov 817-392-6101	817-215-8632	817-704-2505	817-695-9248		817-695-9263
e-mail		76102 Bryan. Beck@fortworthtexas.gov	76109 CB@freese.com	Michael.branum@navy.mil	76109 tcb@freese.com	76133 Loyl.Bussell@txdot.gov	76133 John.Cordary@txdot.gov	76114 rdouglas@sansompark.org	Arlington 76011 ndrozd@nctcog.org	76102 Salvador.Espino@fortworthtexas.gov	76102 eric.fladager@fortworthtexas.gov	76040 aureliano.flores@txdot.gov	76114 mgregory@riveroakstx.com	76102 Randle. Harwood@fortworthtexas.gov	76102 curvie.hawkins@fwta.org	76011 Tingram@nctcog.org	76011 dkessler@nctcog.org		76011 dlamers@nctcog.org
Zip		76102	76109		76109	76133	76133	76114	76011	76102	76102	76040	76114	76102	76102		76011		
City		Fort Worth	Fort Worth		Fort Worth	Fort Worth	Fort Worth	Sansom Park	Arlington	Fort Worth	Fort Worth	Euless	River Oaks	Fort Worth	Fort Worth	Arlington	Arlington		Arlington
Address	5705 Azle Avenue	1000 Throckmorton Street	& Nichols 4055 International Plaza, Suite 200		4055 International Plaza, Suite 200	2501 S W Loop 820	2501 S W Loop 820	5705 Azle Avenue	616 Six Flags Drive, Centerpoint Two	1000 Throckmorton Street	1000 Throckmorton Street	2501 W Euless Boulevard	4900 River Oaks Boulevard	1000 Throckmorton Street	801 Cherry Street, Suite 850	616 Six Flags Drive, Centerpoint Two	616 Six Flags Drive,	Centerpoint I wo	616 Six Flags Drive,
Affiliation	Sansom Park	City of Fort Worth	Freese & Nichols	NAS Fort Worth, JRB	Freese & Nichols	TxDOT	TxDOT	Sansom Park	NCTCOG	City of Fort Worth	City of Fort Worth	TxDOT	City of River Oaks	City of Fort Worth	FWTA	NCTCOG	NCTCOG		NCTCOG
Job Title	Mayor	Project Manager	Principal	Community Planning Liaison Officer	Transportation/Infrastructure	Deputy District Engineer	Director of Transportation Planning and Development	Director of Community Development	Senior Transportation Planner	Councilman, District 2	Planning Manager	Assistant Area Engineer	City Administrator	Director, Planning and Development Department	Assistant Vice President, Planning	Transportation Planner	Assistant Director of	- I allopoltation	Senior Program Manager
Name	Jim Barnett	Bryan Beck	Chris Bosco	Mike Branum	Todd Buckingham	Loyl Bussell	John Cordary	Ron Douglas	Nathan Drozd	Sal Espino	Eric Fladager	Aureliano Flores	Marvin Gregory	Randle Harwood	Curvie Hawkins	Trey Ingram	Dan Kessler		Dan Lamers

Stakeholder Steering Committee Meeting #5 Sign-In Sheet

Office Phone		817-884-1173	817-392-8807	817-392-8807	817-884-1653	817-626-5421 ext 322		817-782-7600	817-238-4400	817-399-4300	817-608-2376	817-704-5632	817-237-1211	817-626-3791 Ext. 103	817-735-			
e-mail	76109 csr@freese.com	76196 wcriley@tarrantcounty.com	sami.roop@fortworthtexas.gov	76102 Dennis.Shingleton@fortworthtexas.go 817-392-8807 v	76196 rvskinner@tarrantcounty.com	gsmith@riveroakstx.com	trstallings@TarrantCounty.com	Michael.steffen@navy.mil	76135 SBTownsend@TarrantCounty.com	76040 Minh. Tran@txdot.gov	Arlington 76011 kweaver@nctcog.org	Arlington 76011 swesch@nctcog.org	76135 dwhitley@lakeworthtx.org	awinkle@sansompark.org	tel e treese.com			
Zip	76109	76196	76102	76102	76196	76114			76135	76040	76011	76011	76135	76114				
City	Fort Worth	Fort Worth	Fort Worth	Fort Worth	Fort Worth	River Oaks			Fort Worth	Enless	Arlington	Arlington	Lake Worth	Sansom Park	FW			
Address	& Nichols 4055 International Plaza, Suite 200	100 E. Weatherford, Suite 401	1000 Throckmorton Street	1000 Throckmorton Street	100 E. Weatherford, Suite 401	4900 River Oaks Boulevard			6713 Telephone Road, Suite 301	2501 W Euless Boulevard	616 Six Flags Drive, Centerpoint Two	616 Six Flags Drive, Centerpoint Two	3805 Adam Grubb	5705 Azle Avenue				
Affiliation	Freese & Nichols	Tarran	City of Fort Worth	City of Fort Worth	Tarrant County	City of River Oaks	Tarrant County	NAS Fort Worth, JRB	Tarrant County	TxDOT	NCTCOG	NCTCOG	City of Lake Worth	City of Sansom Park	FOUT			
Job Title		-	District Director for Councilman Shingleton	Councilman, District 7	Planning Manager, Transportation Services		Chief of Staff	Commanding Officer	Office of Commissioner JD Johnson	North Tarrant County Area Engineer	Program Manager	Project Engineer		City Administrator	VICE PESSIDENT			
Name	Cody Richardson	Bill Riley	Sami Roop	Dennis Shingleton	Randy Skinner	Gordon Smith	Tom Stallings	Mike Steffen	Steven Townsend	Minh Tran	Karla Weaver	Sandy Wesch	Debbie Whitley	Angie Winkle	JOHN DEMAK			
Initial	9	inch	•	M	\$				×		(SE			9			

Attachment B

PowerPoint Presentation





Project Scope

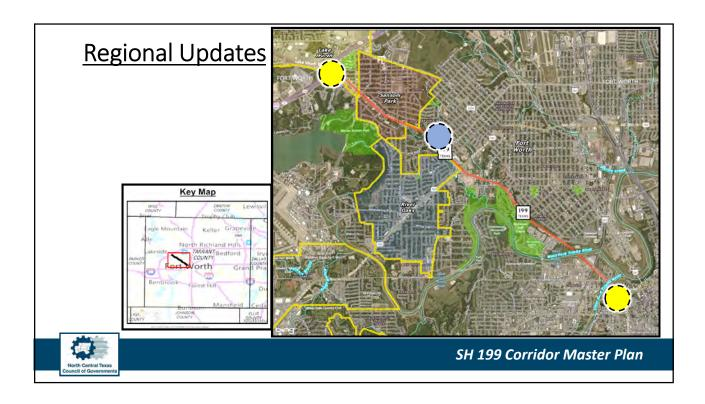


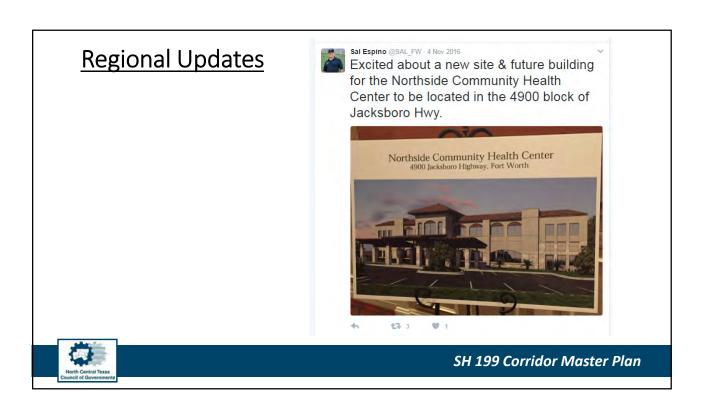
- B. Traffic Assessment
- C. Economic Market Analysis
- D. Stakeholder and Public Involvement
- E. Corridor Design and Operation
 - i. Drainage Assessment
 - ii. Urban Design / Streetscape Alternatives
 - iii. Multi-modal Safety
- F. Corridor Master Plan Report (Technical Report with Exhibits)

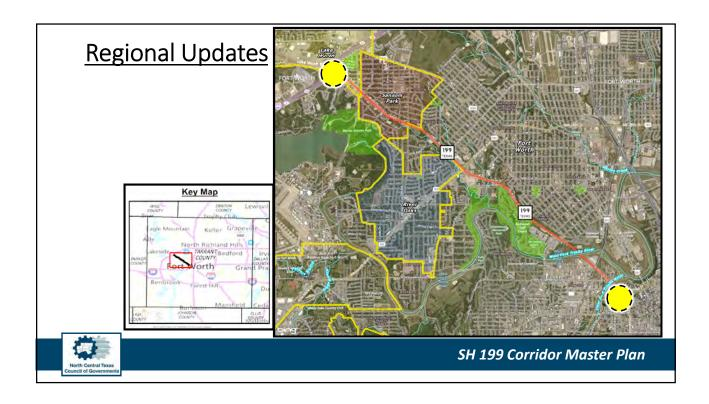


SH 199 Corridor Master Plan


Regional Updates SH 199 Corridor Master Plan





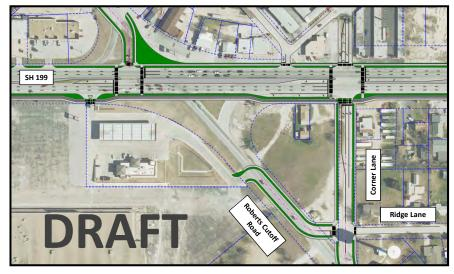







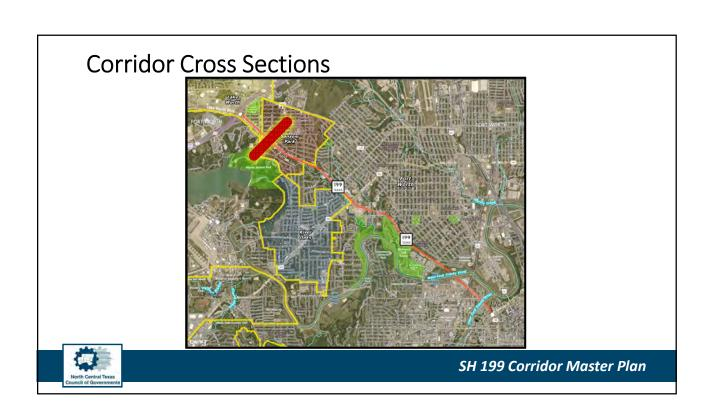
Intersection Alternative - Roberts Cut Off Road

- Developable Land
- Controlled Access
- Defined Turning Movements
- Ideal Pedestrian and Cyclist Space











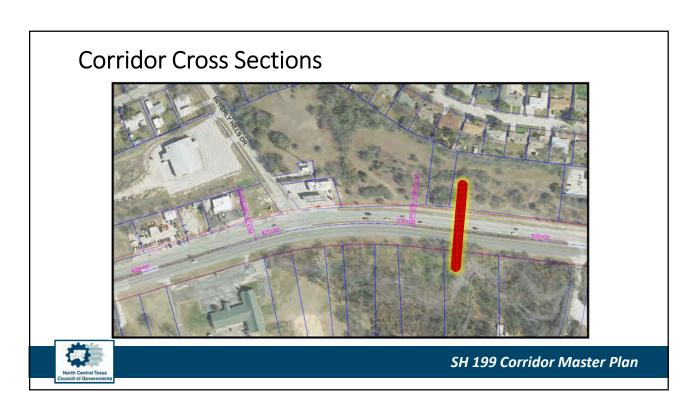


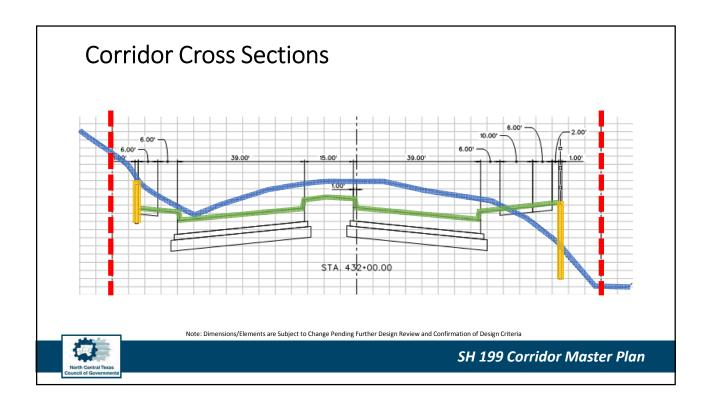
SH 199 Corridor Master Plan

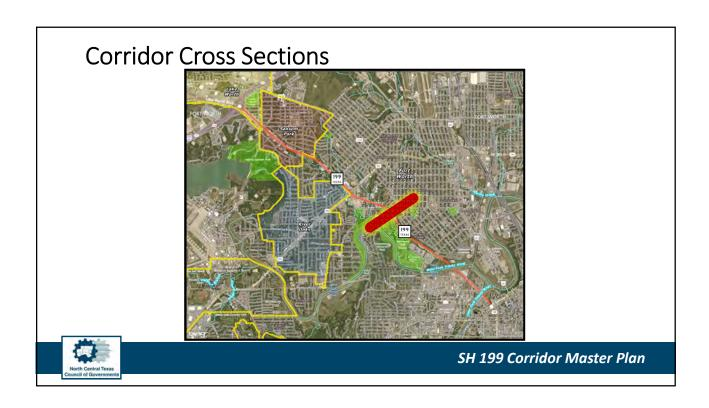
Corridor Cross Sections Note: Dimensions/Elements are Subject to Change Pending Further Design Review and Confirmation of Design Criteria SH 199 Corridor Master Plan

SH 199 Corridor Master Plan

Corridor Cross Sections

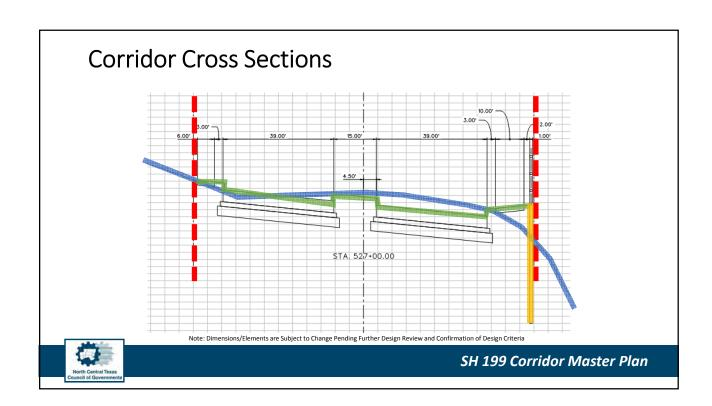














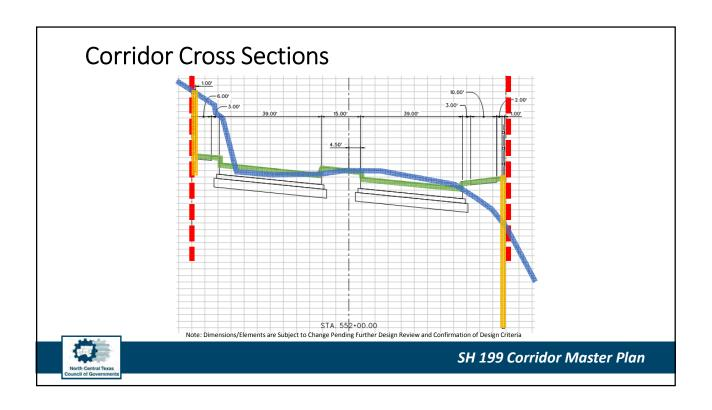


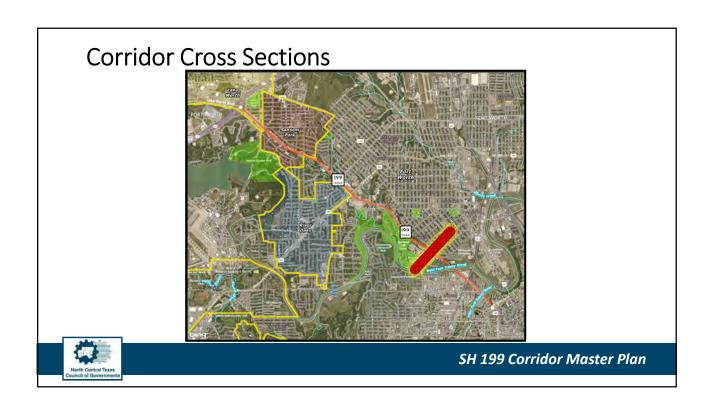
SH 199 Corridor Master Plan

Corridor Cross Sections



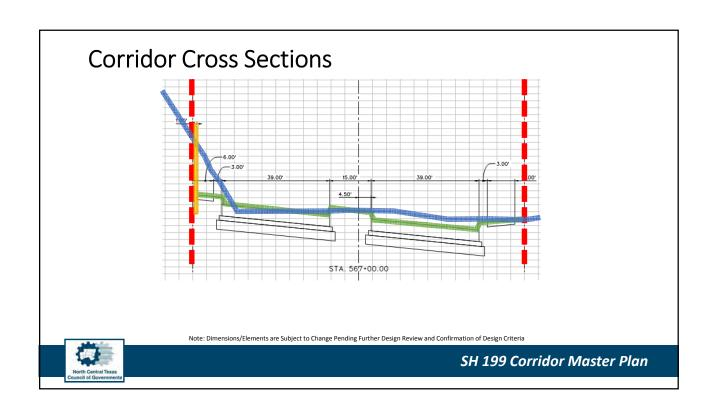












Preference Survey

- Help the design team identity preferences
- There will be design elements and images to rate
- Responses will be recorded live
- What is your first impression?
- Non-binding
- You can change answer, will record your last input

Any questions before beginning the Survey?

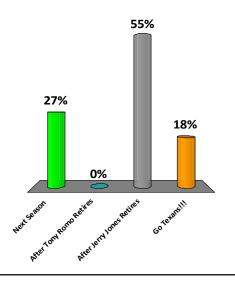


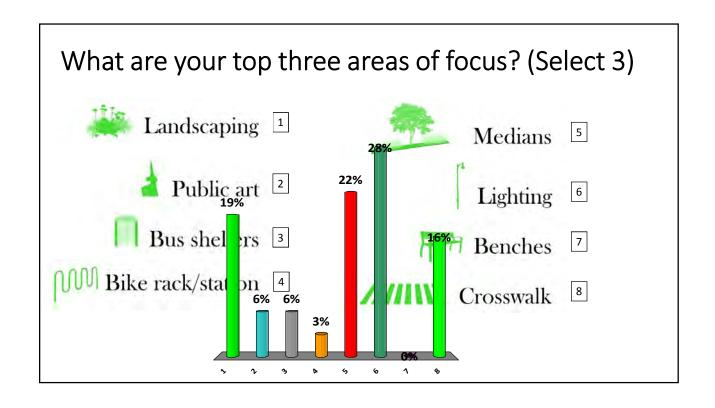


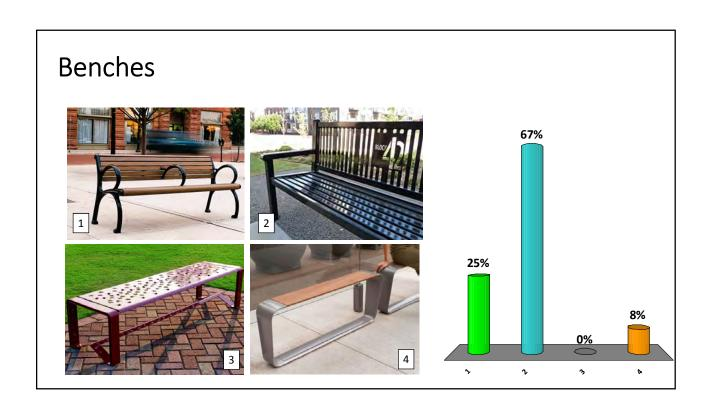
SH 199 Corridor Master Plan

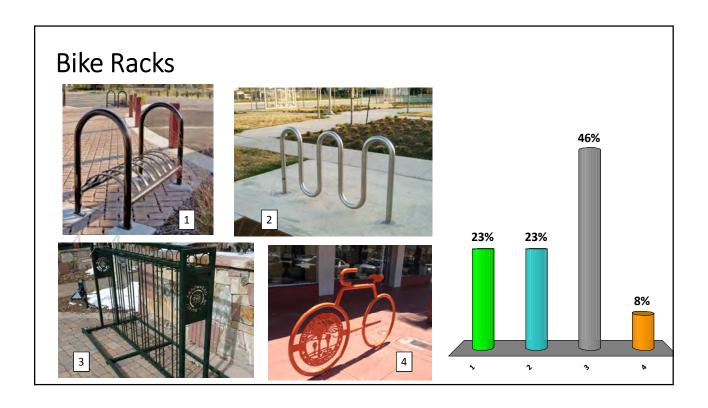
When Will the Dallas Cowboys Win Another Super Bowl?


- 1. Next Season
- 2. After Tony Romo Retires
- 3. After Jerry Jones Retires
- 4. Go Texans!!!



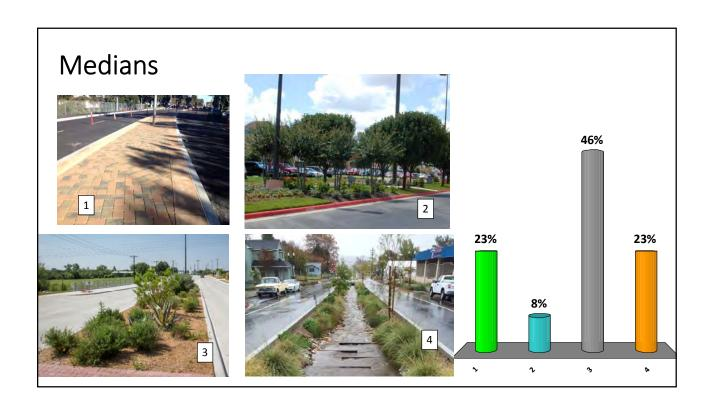


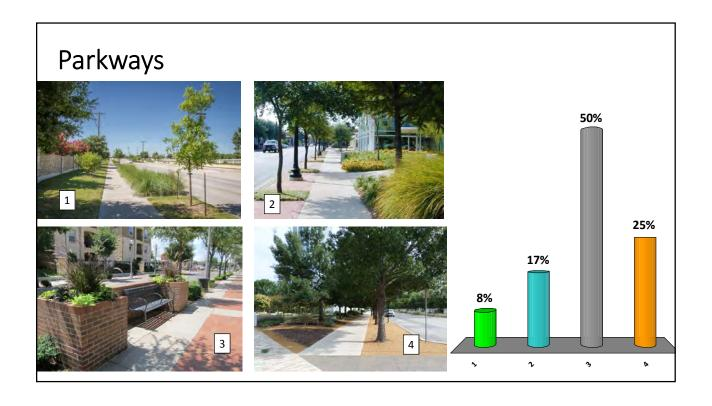


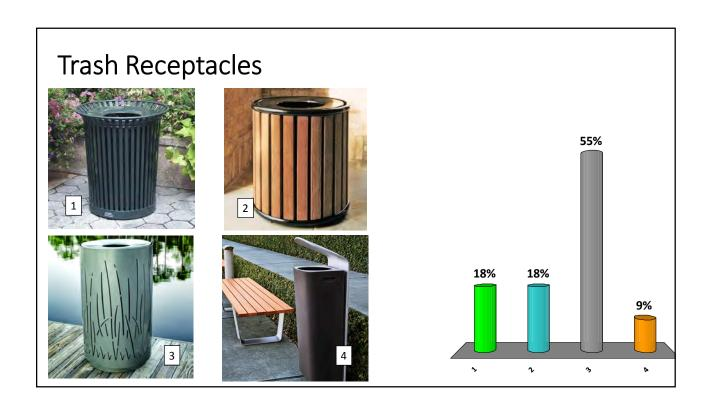















Next Steps

- Develop:
 - Concepts for Catalyst Sites
 - Intersection, Typical Section, and Streetscape Alternatives
 - Future Drainage Improvements
 - Access Management Themes
- Stakeholder Steering Committee Meeting No. 6





Attachment C

Preference Survey Results

Session Name: New Session 1-26-2017 3-56 PM (3)

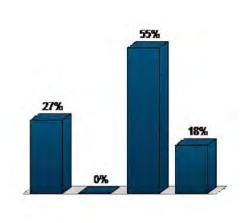
Date Created: 1/26/2017 2:13:25 PM **Active Participants:** 13 of 13

Average Score: 0.00% **Questions:** 10

Results by Question

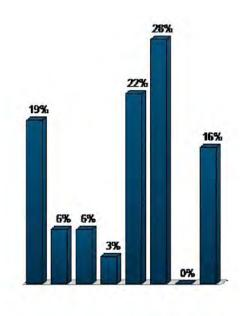
1. When Will the Dallas Cowboys Win Another Super Bowl? (Multiple Choice)

	Resp	onses
	Percent	Count
Next Season	27.27%	3
After Tony Romo Retires	0 %	0
After Jerry Jones Retires	54.55%	6
Go Texans!!!	18.18%	2
Totals	100%	11



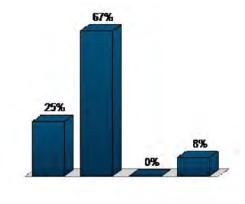
2. What are your top three areas of focus? (Select 3) (Multiple Choice - Multiple Response)

	Resp	onses
	Percent	Count
1	18.75%	6
2	6.25%	2
3	6.25%	2
4	3.12%	1
5	21.88%	7
6	28.12%	9
7	0 %	0
8	15.62%	5
Totals	100%	32



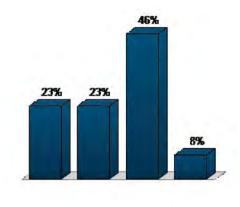
3. Benches (Multiple Choice)

	Resp	onses
	Percent	Count
1	25%	3
2	66.67%	8
3	0 %	0
4	8.33%	1
Totals	100%	12



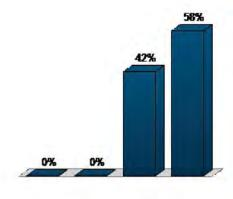
4. Bike Racks (Multiple Choice)

	Resp	onses
	Percent	Count
1	23.08%	3
2	23.08%	3
3	46.15%	6
4	7.69%	1
Totals	100%	13



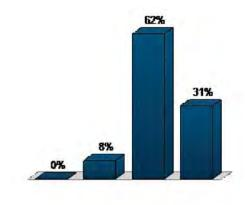
5. Crosswalks (Multiple Choice)

	Resp	onses
	Percent	Count
1	0 %	0
2	0 %	0
3	41.67%	5
4	58.33%	7
Totals	100%	12



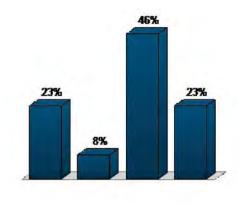
6. Lighting (Multiple Choice)

	Resp	onses
	Percent	Count
1	0 %	0
2	7.69%	1
3	61.54%	8
4	30.77%	4
Totals	100%	13



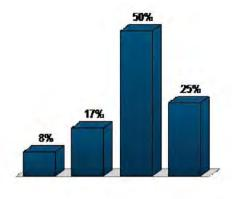
7. Medians (Multiple Choice)

	Resp	onses
	Percent	Count
1	23.08%	3
2	7.69%	1
3	46.15%	6
4	23.08%	3
Totals	100%	13



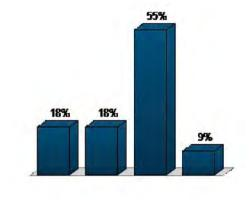
8. Parkways (Multiple Choice)

Resp	onses
Percent	Count
8.33%	1
16.67%	2
50%	6
25%	3
100%	12
	Percent 8.33% 16.67% 50% 25%



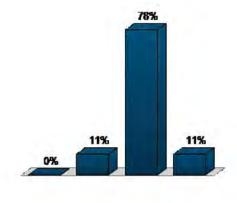
9. Trash Receptacles (Multiple Choice)

	Resp	onses
	Percent	Count
1	18.18%	2
2	18.18%	2
3	54.55%	6
4	9.09%	1
Totals	100%	11



10. Tree Grates (Multiple Choice)

	Resp	onses
	Percent	Count
1	0 %	0
2	11.11%	1
3	77.78%	7
4	11.11%	1
Totals	100%	9



State Highway 199 Corridor Master Plan

From IH 820 to Belknap Street

Stakeholder Steering Committee Meeting No. 6 April 20, 2017 Technical Memorandum

Submittal Date:

May 5, 2017

Prepared For:

North Central Texas Council of Governments

Prepared By:

Freese and Nichols, Inc. 4055 International Plaza, Suite 200 Fort Worth, Texas 76109 817-735-7300 Texas Registered Engineering Firm F-2144



1.0 STAKEHOLDER STEERING COMMITTEE MEETING, APRIL 20, 2017

The sixth stakeholder steering committee meeting was held on April 20, 2017, at Fort Worth City Hall Development Conference Room. Personnel attending this meeting include staff from Texas Department of Transportation (TxDOT), North Central Texas Council of Governments (NCTCOG), City of Fort Worth, City of Sansom Park, City of River Oaks, Tarrant County, Fort Worth Transportation Authority (FWTA), Naval Air Station Fort Worth (NAS Fort Worth JRB), and consultant team members. In total, 14 individuals attended the committee meeting.

The consultant team began the meeting by summarizing project updates on project meetings that were conducted by TxDOT, Mayor Jim Barnett and the Sansom Park business partners, and the Fort Worth Pedestrian and Bicycle Advisory Commission. In addition, NCTCOG and the consultant team discussed funded projects within proximity to the State Highway (SH) 199 project and northwest Tarrant County, the grand opening of Atwoods Ranch and Home near the SH 199 and Roberts Cut Off Road intersection, a pedestrian fatality on February 15, 2017, near the University Drive and SH 199 intersection, and the improvements to FWTA Route 46 along SH 199. The consultant team then presented the results of the economic assessment and the four potential development nodes: SH 199 and Roberts Cut Off Road, SH 199 and Skyline Drive, SH 199 and SH 183, and SH 199 and the future Panther Island development. After describing development opportunities within the project limits, the team summarized the parkway and boulevard urban design concepts that would react appropriately to the development nodes. The team explained that the flexibility and variation in the roadway urban design would allow it to be adaptable to local conditions and contexts.

During the committee meeting, the attendees showed support for the locations and approaches to the potential development nodes. The attendees noted the challenge of the three city limit lines at the SH 199 and Roberts Cut Off Road. The City of Fort Worth requested that the development node at SH 199 and SH 183 be updated so that it does not show large retail to the east of the existing Walmart building. Instead, the City of Fort Worth preferred a depiction of a mixed-use development in its place. The attendees showed support for the urban design concepts outlined in the presentation. The City of Fort Worth also requested that the outside lane widths be reduced from 15 feet to 12 feet since the proposed project consists of a 10-foot sidewalk that would serve as a facility for cyclists and pedestrians. The design team clarified that the corridor master plan document would include potential low impact development (LID) types and opportunities.

2.0 ATTACHMENTS

- A. Sign-In Sheet
- B. PowerPoint Presentation

Attachment A

Sign-In Sheet

Stakeholder Steering Committee Meeting #6 Sign-In Sheet SH 199 Corridor Master Plan

Date: 4/20/2017 Location: Fort Worth City Hall (1000 Throckmorton Street, Fort Worth), Development Conference Room

	Location	Location: Fort Worth City Hall (1000 Throckmorton		Street, Fort Worth), Development Conference Room	ence Roon	_		
Initial	l Name	Job Title	Affiliation	Address	City	Zip	e-mail	Office Phone
	Jim Barnett	Mayor	Sansom Park	5705 Azle Avenue	Sansom Park	76114 j	76114 jbarnettjr@sansompark.org	817-626-3791
	Bryan Beck	Project Manager	City of Fort Worth	1000 Throckmorton Street	Fort Worth	76102	Bryan.Beck@fortworthtexas.gov	817-871-7909
B	Chris Bosco	Principal	Freese & Nichols	4055 International Plaza, Suite 200	Fort Worth	76109 (CB@freese.com	817-735-7517
K	Mike Branum	Community Planning Liaison Officer	NAS Fort Worth, JRB				Michael.branum@navy.mil	817-782-7609
B	Todd Buckingham	Transportation/Infrastructure	Freese & Nichols	& Nichols 4055 International Plaza, Suite 200	Fort Worth	76109	76109 tcb@freese.com	817-735-7517
	Loyl Bussell	Deputy District Engineer	Тхрот	2501 S W Loop 820	Fort Worth	76133	76133 Loyl.Bussell@txdot.gov	817-370-6514
,	John Cordary	Director of Transportation Planning and Development	Тхрот	2501 S W Loop 820	Fort Worth	76133	John.Cordary@txdot.gov	
3	Ron Douglas	Director of Community Development	Sansom Park	5705 Azle Avenue	Sansom Park	76114	rdouglas@sansompark.org	817-626- 3791, x104
9	Nathan Drozd	Senior Transportation Planner	NCTCOG	616 Six Flags Drive, Centerpoint Two	Arlington	76011	ndrozd@nctcog.org	817-704-5635
7	Sal Espino	Councilman, District 2	City of Fort Worth	1000 Throckmorton Street	Fort Worth	76102	Salvador.Espino@fortworthtexas.gov	817-392-8802
A The	Erie Fladager	Planning Manager	City of Fort Worth	1000 Throckmorton Street	Fort Worth	76102	76102 eric.fladager@fortworthtexas.gov	817-392-8011
	Aureliano Flores	Assistant Area Engineer	TxDOT	2501 W Euless Boulevard	Euless	76040	76040 aureliano.flores@txdot.gov	817-399-4300
	Marvin Gregory	City Administrator	City of River Oaks	4900 River Oaks Boulevard	River Oaks	76114	76114 mgregory@riveroakstx.com	817-626-5421
	Randle Harwood	Director, Planning and Development Department	Fort	1000 Throckmorton Street	Fort Worth	76102	Randle. Harwood@fortworthtexas.gov	817-392-6101
	Curvie Hawkins	Assistant Vice President, Planning	FWTA	801 Cherry Street, Suite 850	Fort Worth	76102	.org	817-215-8632
	Trey Ingram	Transportation Planner		616 Six Flags Drive, Centerpoint Two	Arlington	76011	76011 Tingram@nctcog.org	817-704-2505
P	Dan Kessler	Assistant Director of Transportation	9	616 Six Flags Drive, Centerpoint Two	Arlington	76011 c	76011 dkessler@nctcog.org	817-695-9248
*	Dan Lamers	Senior Program Manager	NCTCOG	616 Six Flags Drive, Centerpoint Two	Arlington	76011	dlamers@nctcog.org	817-695-9263
	John Ramos	Superindendent	Castleberry ISD	5228 Ohio Garden	Fort Worth	76114	76114 ramosjohn@castleberryisd.net	817-252-2011

Stakeholder Steering Committee Meeting #6 Sign-In Sheet

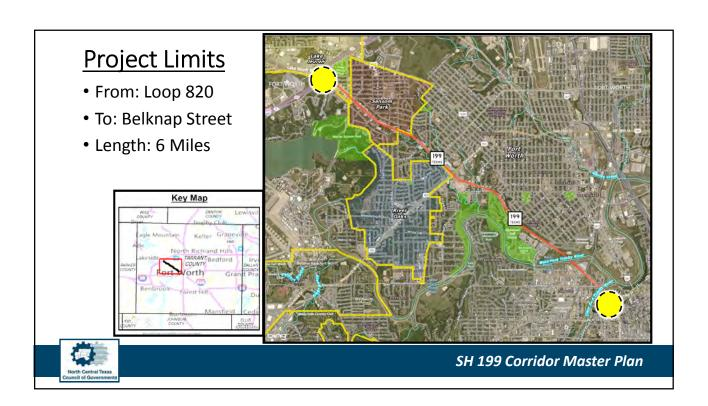
Cody Richardson Freese & Nichola 44056 infeminational Plaza, Fort 17610 cargiteese.com Stresse & Nichola 44056 infeminational Plaza, Fort 17610 cargiteese.com Stresse & Nichola 44056 infeminational Plaza, Fort 17610 cargiteese.com Straspectation Services Director Tarrant County 100 E. Westherford, Sulle Fort 17610 Strain Loop@cinvortheese.go Straspect Morth Transportation Services Director Transportation Services Director Transportation Services Director Transportation Services Director Transportation Services Transportati						-			
Transportation Services Director Tarrant County 100 E. Weatherford, Suite Fort 76196 sweriey@larrantcounty.com 817-382-88	Initial	Name	Job Title	Affiliation	Address	City	Zip	e-mail	Office Phone
Transportation Services Director Tarrant County 401 E. Weatherford, Suite Fort Services Director Tarrant County 401 E. Weatherford, Suite Fort Total District Director for Councilman Octy of Fort 1000 Throckmorton Street Fort Total Services Total Councilman Octy of Fort 1000 Throckmorton Street Fort Total Services Transportation Services Transportation Services Total Services Total County 100 E. Weatherford, Suite Fort Total Services Transportation Services Transportation Services Total County 100 E. Weatherford, Suite Fort Total Services Transportation Services Se	ŭ	ody Richardson		Freese & Nichols	4055 International Plaza, Suite 200	Fort Worth	76109	csr@freese.com	
District for Councilman City of Fort 1000 Throckmorton Street Fort 1610 sami roop@cotworthlexes gov 817-382-88 Morth 1000 Chrockmorton Street Fort 76102 Dennis Shingleton@cotworthlexes go 817-382-89 Morth 1610 Chrockmorton Street Fort 76102 Dennis Shingleton@cotworthlexes go 817-382-89 Morth 1610 Chrockmorton Street Fort 76102 Dennis Shingleton@cotworthlexes go 817-382-89 Morth 1610 Chrockmorton Street Fort 76102 Dennis Shingleton@cotworthlexes go 817-382-89 Morth 1610 Chrockmorton Street 76114 gamith@rivercalstx.com 817-826-84 Johnson Chrockmorton Street 76040 Minh. Trangludge Grand County Street 76114 gamith@rivercalstx.com 817-826-84 Johnson Chrockmorton Street 76114 gamith@rivercalstx.com 817-826-84 Johnson Chrockmorton Street 76040 Minh. Trangludge Grand Street 816 Str. Flags Drive, Addington 76011 kweever@ncticog.org 817-238-44 Johnson Chrockmorton Street 8365 Adam Grubb Worth 16114 awinkle@sensonpark.org 817-237-12 Chrockmorton Street 861 Str. Str. Str. Str. Str. Str. Str. Str.	В	iii Riley	Transportation Services Director		100 E. Weatherford, Suite 401	Fort Worth	76196	wcriley@tarrantcounty.com	817-884-1173
reno Councilman, District 7 Only of Fort 1000 Throckmonton Street Fort 1000 Throckmonton Street Fort 1000 Throckmonton Street Fort 1000 Throckmonton Street Fort 1000 Throckmonton Services 100 E. Weatherford Sulfe Fort 100 Vorth 100 E. Weatherford Sulfe Fort 100 Vorth 100 E. Weatherford Sulfe Fort 100 E. Service E. S	S	ami Roop	District Director for Councilman Shingleton	City of Fort Worth	1000 Throckmorton Street	Fort Worth	76102	sami.roop@fortworthtexas.gov	817-392-8807
Transportation Services Chip of River Public Works Director Oaks Chief of Staff Office of Commissioner JD Tarrant County Tarrant County Transportation Services Chief of Staff Office of Commissioner JD Tarrant County Transportation Services Chief of Staff Office of Commissioner JD Tarrant County Transportation Services Transportation Services Chief of Staff Office of Commissioner JD Tarrant County Transportation Services Transportation Services Transportation Services Chief of Staff Office of Commissioner JD Tarrant County Transportation Services Transp		ennis Shingleton	Councilman, District 7	City of Fort Worth		Fort Worth	76102	Dennis.Shingleton@fortworthtexas.go	817-392-8807
Public Works Director City of River Gaks Boulevard River 76114 gsmith@rivercakstx.com 6x1322 Chief of Staff Tarrant County and Office of Commissioner JD Tarrant County and Office of Commissioner JD Tarrant County Txx Dot Tarrant County Area Txx Dot Txx Dot Tarrant County Area Txx Dot Txx Dot Tarrant County Area Txx Dot Txx Dot Tarrant Txx Dot Tarrant County County Txx Dot	MS R	andy Skinner	Planning Manager, Transportation Services	Tarrant County	E. Weatherford, Suite	Fort Worth	76196	vskinner@tarrantcounty.com	817-884-1653
1	Θ,	ordon Smith		City of River Oaks	4900 River Oaks Boulevard	River Oaks			817-626-5421 ext 322
t County 6713 Telephone Road, Suite Fort North 76135 SBTownsend@TarrantCounty.com 817-238-44 301 Worth Worth Month 17-399-43 817-399-43 OG 616 Six Flags Drive, Centerpoint Two Arlington 76011 kweaver@nctcog.org 817-608-23 OG 616 Six Flags Drive, Centerpoint Two Arlington 76011 kweaver@nctcog.org 817-608-23 Centerpoint Two Lake 76135 dwhittley@lakeworthtx.org 817-704-56 Centerpoint Two Lake 76135 dwhittley@lakeworthtx.org 817-237-12 Sansom 5705 Azle Avenue Sansom 76114 awinkle@sansompark.org B17-626-37 ATA \$01 CLvvy \$1 \$1 As viol. refs.Metres.com \$1/7215 ATA \$1 \$2 \$2 \$2 \$2 ATA \$2 \$2 \$2 \$2 ATA \$4 \$4 \$4 \$4 ATA \$4 \$4 \$4 \$4 \$4	<u> </u>	om Stallings	Chief of Staff	Tarrant County					
2501 W Euless Boulevard Euless 76040 Minh. Tran@txdot.gov 817-399-43	တ	teven Townsend	Office of Commissioner JD Johnson	Tarrant County	6713 Telephone Road, Suite 301	Fort Worth	76135	SBTownsend@TarrantCounty.com	817-238-4400
OG 616 Six Flags Drive, Centerpoint Two Arlington Arlington 76011 kweaver@nctcog.org R17-508-23 OG 616 Six Flags Drive, Centerpoint Two Arlington 76011 swesch@nctcog.org 817-704-56 Centerpoint Two Lake 76135 dwhittey@lakeworthtx.org 817-237-12 Sansom 5705 Azle Avenue Sansom 76114 awinkle@sansompark.org 817-626-37 Sansom 774 \$01 CLovy \$1 78 lbx SandtheStr \$103 ATA \$01 CLovy \$1 78 lbx SandtheStr \$103 \$17-626-37 ATWA \$100 CLovy \$1 \$200 CLovy \$100 CLovy \$100 CLovy \$100 CLovy \$100 CLovy ATWA \$100 CLovy \$1 \$100 CLovy \$100 CLovy <th>2</th> <td></td> <td>North Tarrant County Area Engineer</td> <td>TxDOT</td> <td>2501 W Euless Boulevard</td> <td>Euless</td> <td>76040</td> <td>Minh.Tran@txdot.gov</td> <td>817-399-4300</td>	2		North Tarrant County Area Engineer	TxDOT	2501 W Euless Boulevard	Euless	76040	Minh.Tran@txdot.gov	817-399-4300
616 Six Flags Drive, Arlington 76011 swesch@nctcog.org 817-704-56 Centerpoint Two Lake 3805 Adam Grubb Lake 76135 dwhittley@lakeworthtx.org 817-237-12 Worth Sansom 5705 Azle Avenue Sansom 76114 awinkle@sansompark.org 817-626-37 Park 3474 \$01 CLovy St. FW 7610x Sandch St. 103 3774 \$01 CLovy St. FW 7610x Sandch St. 103 3774 \$01 CLovy St. FW 7610x Sandch St. 103 3774 \$01 CLovy St. FW 7610x Sandch St. 103 3774 \$01 CLovy St. FW 7610x Sandch St. 103 3774 \$01 CLovy St. FW 7610x Sandch St. 103 3774 \$01 CLovy St. FW 7610x Sandch St. 103 3776 \$01 Clovy St. FW 7610x Sandch St. 103 3776 \$01 Clovy St. FW 7610x Sandch St. 103 3776 \$01 Clovy St. FW 7610x Sandch St. 103 3776 \$01 Clovy St. FW 7610x Sandch St. 103 3776 \$01 Clovy St. FW 7610x Sandch St. 103 3776 \$01 Clovy St. FW 7610x Sandch St. 103 3776 \$01 Clovy St. FW 7610x Sandch St. 103 3776 \$01 Clovy St. FW 7610x Sandch St. 103 3777 \$01 Clovy St. FW 7610x Sandch St. 103 3777 \$01 Clovy St. FW 7610x Sandch St. 103 3777 \$01 Clovy St. FW 7610x Sandch St. 103 3777 \$01 Clovy St. FW 7610x Sandch St. 103 3777 \$01 Clovy St. FW 7610x Sandch St. 103 3777 \$01 Clovy St. FW 7610x Sandch St. 103 3777 \$01 Clovy St. FW 7610x Sandch St. 103 3777 \$01 Clovy St. FW 7610x Sandch St. 103 3777 \$01 Clovy St. FW 7610x Sandch St. 103 3777 \$01 Clovy St. FW 7610x Sandch St. 103 3777 \$01 Clovy S	Υ		Program Manager	NCTCOG	616 Six Flags Drive, Centerpoint Two	Arlington	76011	kweaver@nctcog.org	817-608-2376
Sansom 5705 Azle Avenue Sansom 76114 awinkle@sansompark.org 817-237-12 Sansom 5705 Azle Avenue Sansom 76114 awinkle@sansompark.org 817-626-37 Park Sol Curry St. Fw Hox Sandry, Sen & July 103 ATA Sol Curry St. Fw Hox Sandry, Sen & July 21/21/5 ATM St. 100/1068/2014 ASM Asmol. 101/2068/2014 ARMSACATRLYSTURGAU. 17/21/6	ဟ	andy Wesch	Project Engineer	NCTCOG	616 Six Flags Drive, Centerpoint Two	Arlington	76011	swesch@nctcog.org	817-704-5632
Sansom 5705 Azle Avenue Sansom 76114 awinkle@sansompark.org 817-626-37 JAN 801 Chury St. Fw 76104 Sandip. Send furta. 817245 MAN Advid. 19724 Suid.		ebbie Whitley	Assistant City Manager/Director of Finance	City of Lake Worth	3805 Adam Grubb	Lake Worth	76135	dwhitley@lakeworthtx.org	817-237-1211
NTA SOI Chong St. FW 78102 Sandip. Sen & Jula. 819245 MAN doind. 10 February 24. MAN SOCKTALY STURGED LANGE 18 18 18 18 18 18 18 18 18 18 18 18 18	⋖	ngie Winkle		City of Sansom Park	5705 Azle Avenue	Sansom Park	76114	awinkle@sansompark.org	817-626-3791 Ext. 103
MINUST TOURSEDULE DAW david retachetrace. Com 24/217	03	and p Son		FWTA	. 15 horas 108		拓欧		817215
CATRUST TOUR PARESCRIPTURES STURES ST	10	Fund Refself	Urban De Figuer	FNI		DFW		dovid. 10 tac Motocos. com	24/217-
	4	MUSKUTHERARG	WARRETANAUST HEADON	ER CATRUS	+ 100 Mesto Just			PARISACATALYSTURBA	5628
)	,

Attachment B

PowerPoint Presentation

Meeting Date: April 20, 2017





Project Scope



- A. Data Collection / Existing Conditions Analysis
- B. Traffic Assessment
- C. Economic Market Analysis
- D. Stakeholder and Public Involvement
- E. Corridor Design and Operation
 - i. Drainage Assessment
 - ii. Urban Design / Streetscape Alternatives
 - iii. Multi-modal Safety
- F. Corridor Master Plan Report (Technical Report with Exhibits)



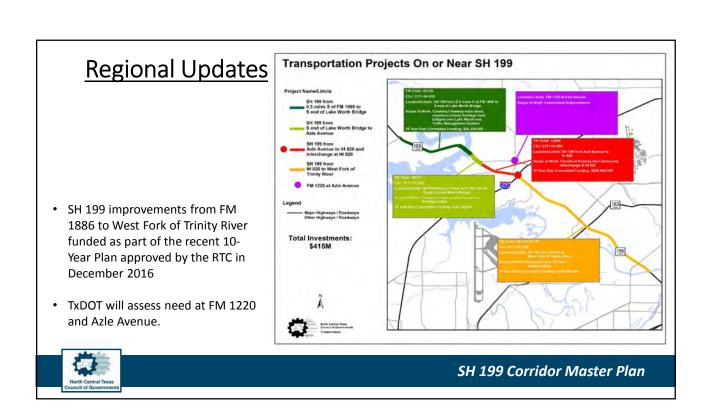
SH 199 Corridor Master Plan

Project Updates

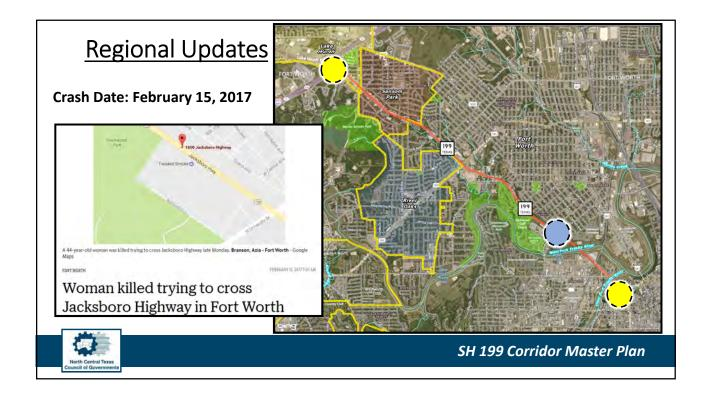
- 1/24/2017
 - Meeting with TxDOT
- 2/23/2017
 - Coffee and Conversation with Mayor Jim Barnett
- 2/23/2017
 - Presentation to Fort Worth Pedestrian and Bicycle Advisory Commission
- 3/29/2017
 - Workshop with Fort Worth Pedestrian and Bicycle Advisory Commission







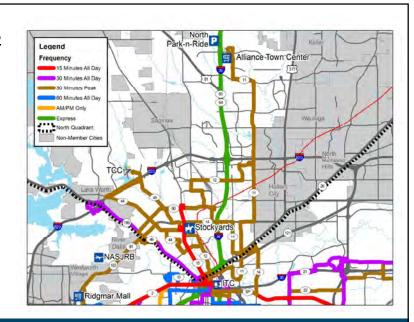




Regional Updates

North Quadrant FWTA Service Route 46 – Jacksboro Highway

Improvements on April 9, 2017





SH 199 Corridor Master Plan

Regional Updates

Route 46 – Jacksboro Highway


- Stays on Jacksboro Highway
- Turnaround at Lak Worth

Serving:

- Intermodal Transportation Center
- Town and Country Shopping Center
- Landmark Lakes Shopping Center
- Two Walmart Stores







10-Year Demand

Composite Program for Full Corridor

• Retail/Restaurant: 68,618 sf

• Office: 23,274 sf

Residential:

(Market Rate – 2 projects) 278 units (Affordable – 2 projects) 303 units (Senior Housing – 2 projects) 148 units (Townhomes – 3 projects) 114 units

(Renovated SF – 12 projects) 12 units 855 units

Source: ESRI, NCTCOG, Catalyst; Image: Apple Computers



Summary of Forecasted Market Programming









Attached Townhomes

Senior and Independent Living

Mixed-Use Residential/Office Retail

Streetscape-Node Developmen

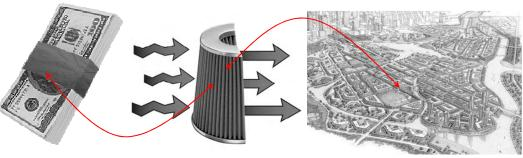
- Despite regional strength, the Corridor is challenged by its brand identity, rather meek 10-year program potential, and real estate conditions including higher land values and complexity of assembly.
- As such, the involved Cities will need to take a proactive approach to guide new interest and investment to the corridor through a placemaking strategy targeted on "nodes"
- This strategy should be targeted around concepts that attract a younger demographic while better positioning the adjacent single family neighborhoods.
- The concepts shown in the development potential slides go beyond the identified market demand, but provide a target for economic development effort



SH 199 Corridor Master Plan

Real Estate Delivery

- A non-linear and self-affecting system



INVESTMENT

Global Events Capital Availability Investor Type Supply & Demand

Public Policies

Politics and Preferences Capital Requirements Federal Influences Transportation Funding

BUILT ENVIRONMENT

Sense of Place Quality of Life Affordability Product Viability





This area is marked by a combination of both newer pad site commercial development and older dilapidated retail development. The study area focuses on the 199 corridor from the 820 intersection to Roberts Cut Off Road as an opportunity to better define this gateway. There are geometric challenges with the Roberts Cut Off intersection, and surplus rights of way along 199.



SH 199 Corridor Master Plan

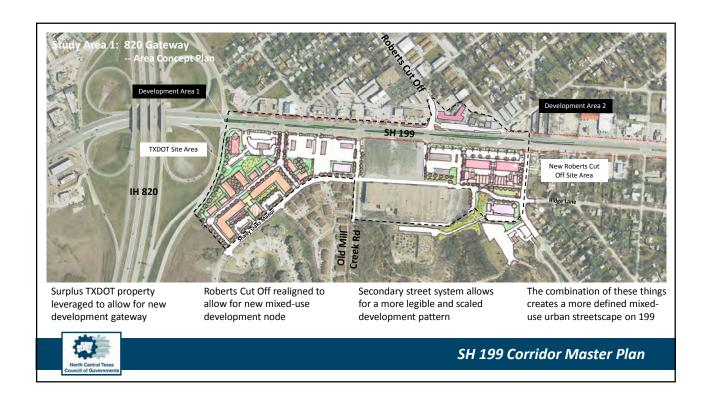


The 820/199 cloverleaf interchange occupies a large land footprint that may be converted into an urban diamond interchange in order to provide for a new development gateway to the 199 corridor.

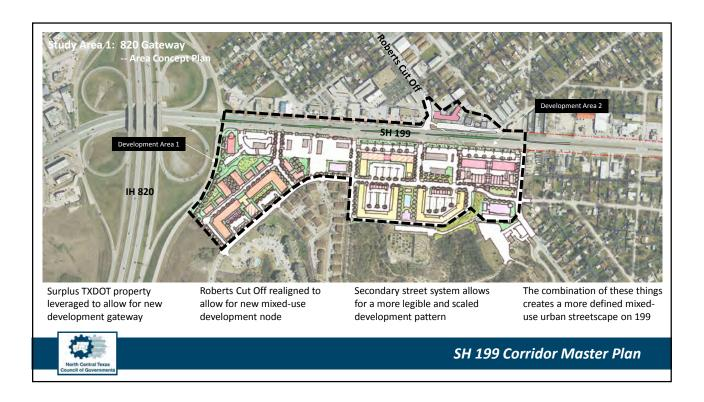
Similarly, the geometry of access around the Roberts Cut Off / 199 intersection may also be simplified to be a safer intersection while creating new development opportunities.

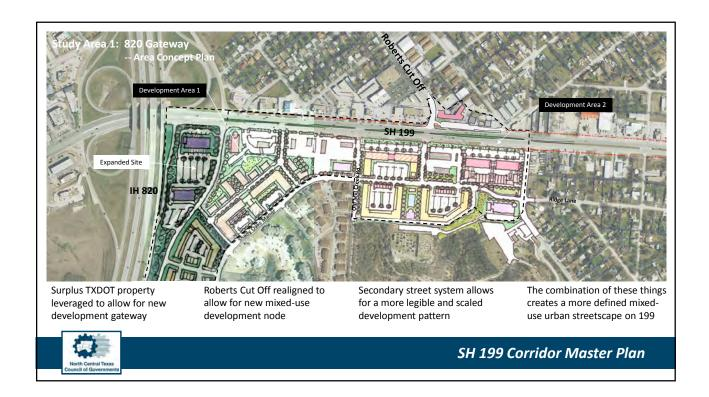






Meeting Date: April 20, 2017





Study Area 1: Concepts

Development Area 1:

TXDOT surplus ROW allows for a new Hotel along SH 199 and Senior Living on Shady Oaks Manor to form a development gateway at the 820 / 199 intersection as a "front door" for the 199 corridor towards Fort Worth.

I. Core Property (no interchange retrofit)

Project Private Investment 200 units senior housing +/-\$29,000,000 120 key limited service hotel +/- \$ 7,600,000

II. Expanded Property (with interchange retrofit*)

Project Private Investment 60,000 sf garden office +/-\$22.000.000 250 units apartments +/-\$37,400,000

*only southeast intersection quadrant quantified

Total Potential Private Investment +/-\$96,000,000



Senior and Assisted Living



Limited Service Hotel



Apartment Residences



Multi-Tenant Office



SH 199 Corridor Master Plan

Study Area 1: Concepts

Development Area 2:

The realignment of Roberts Cut Off allows former right of way to be leveraged for private mixed-use and multifamily infill development along a new grid of streets in order to form a neighborhood center for the surrounding area.

I. Core Property (no retail redevelopment)

Project Private Investment 25,000 sf retail/restaurant +/- \$ 4,000,000 12 townhome units +/- \$ 3,600,000

II. Expanded Property (with retail redevelopment)

Project Private Investment Mixed-use development +/- \$52,000,000

350 units

19,000 sf retail, restaurant, office

Total Potential Private Investment +/-\$59,600,000



Mixed-Use Residential/Retail



Streetscape-Based Development



Mixed-Use Office/Retail



Residential Townhomes





This area is marked by a combination of natural features / mature tree stands and older dilapidated commercial development.

The study area centers on the land from Biway to just east of Skyline (NW Bible Church) in which the existing creek is a central connector.

There are larger tracts of undeveloped land that can be leveraged to form a new identity within Sansom Park.



SH 199 Corridor Master Plan



The real estate composite land analysis shows the core properties to have primarily medium probability of successful assemblage (yellow). This is based on a composite of 6 analyses of existing zoning, land use, slope, assessed value, complexity of land assembly and type of ownership.

This does not imply any of these properties are for sale; it is simply an analysis of theoretical potential.





New single family lots can be subdivided along the headlands of the existing creek corridor.

A new street entry at Cheyenne allows for a new community gateway experience south of 199.

+/-\$34,000,000

The existing homestead can eventually be repurposed as a central community center.

The peninsula of land around NW Bible can evolve to become a residential / senior living facility.



SH 199 Corridor Master Plan

Study Area 2: Concepts

Total Potential Private Investment

Development Area 1:

Larger undeveloped tracts are leveraged to form a new community center defined by renovated retail / restaurant frontage between 199 and the creek, and townhome and single family infill within new grid of streets.

I. Core Property

 Project
 Private Investment

 9 single family residences
 +/- \$ 3,000,000

 25,000 sf retail/restaurant
 +/- \$ 4,000,000

 99 townhome units
 +/- \$25,000,000

 7,500 sf private club / school
 +/- \$ 2,000,000



New Retail and Restaurants







Townhome Residential



Street-focused Development



Study Area 2: Concepts

Development Area 2:

The vacant land around the existing NW Bible Church can be positioned to strengthen the church while allowing for infill of senior and other residential facilities to form a creek fronting new community experience.

I. Core Property

Private Investment <u>Project</u> 9 single family residences +/- \$11,000,000

+/-\$11,000,000 **Total Potential Private Investment**







Creek / Development Interface



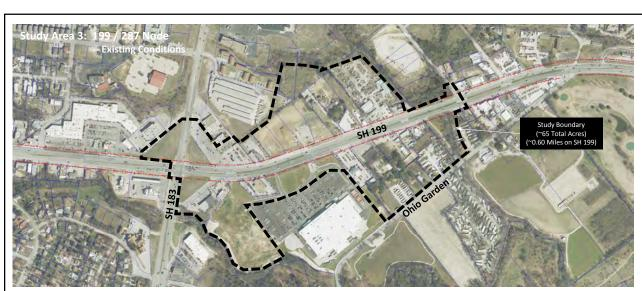
Senior and Residential Infill



Creek / Development Interface



SH 199 Corridor Master Plan



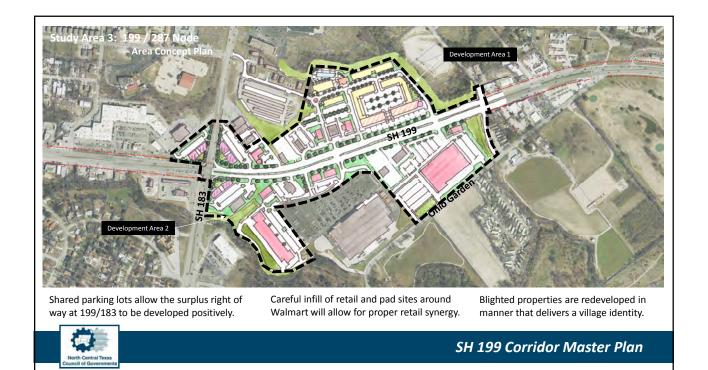
old retail development and natural features.

This area is marked by a combination of new and $\;\;$ The study area centers on the land the 199/183 intersection to Belle Avenue.

There are underutilized natural features and land parcels in the area.







Study Area 3: Concepts

Development Area 1:

Blighted area redeveloped to allow mixed-use apartment community on walkable street grid, and the 199/287 intersection is defined by sculptural small office / retail buildings and landscaping with shared parking lots.

Project Private Investment Mixed-use development +/- \$25,000,000 175 units

10,000 sf retail, restaurant, office

+/- \$ 1,800,000 8,000 sf small retail / pad +/- \$ 2,700,000 12,000 sf small office / pad

Total Potential Private Investment +/-\$29,500,000







Mixed-Use Apartments



New Small Office

Outdoor Dining



SH 199 Corridor Master Plan

Study Area 3: Concepts

Development Area 2:

The Walmart store is positioned as a retail anchor around which new infill retail pad and in-line shop space is developed. Entrances to this area off 199 are more carefully defined to create a gridded street circulation pattern.

I. Core Property

Private Investment 72,000 sf large format retail +/- \$ 9,000,000 29,000 sf small format retail +/- \$ 6,700,000

Total Potential Private Investment +/-\$15,700,000



Medium Format Retail Shops



New Pad Site Development

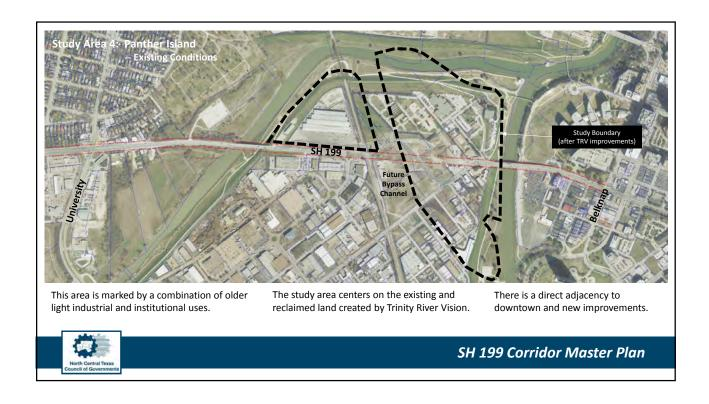


Large Format Retail

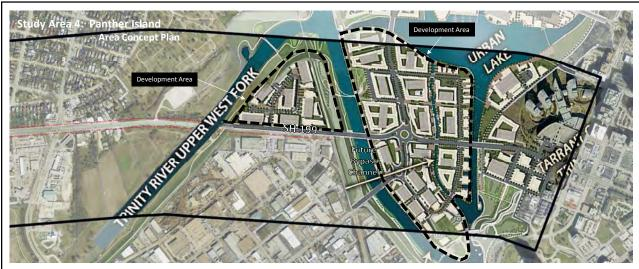


New Pad Site Development









This area has been full planned as part of the Trinity River Vision process and master plan.

The plan calls for a mix of uses including dense urban housing, ground level retail, and office. New waterfront development sites are urban housing, ground level retail, and office.



SH 199 Corridor Master Plan

Study Area 4: Concepts



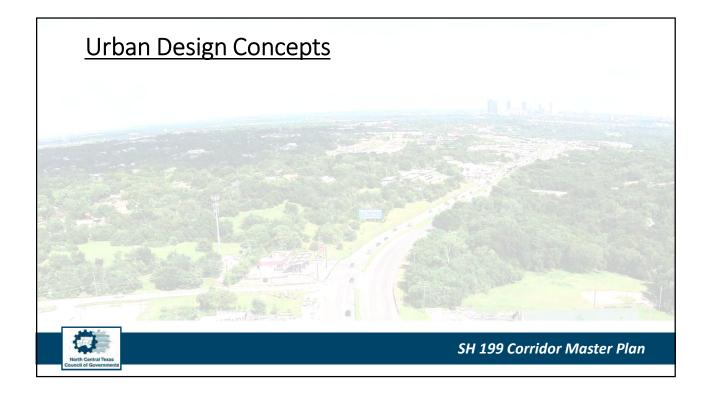




Development Area:

The Trinity River Vision calls for a new series of urban mixed-use neighborhoods comprised of urban housing, retail, office, hotel and institutional uses within a gridded street framework and urban canal system. As this area has been thoroughly planned, we are simply adopting this vision and supporting its concepts.





Urban Design

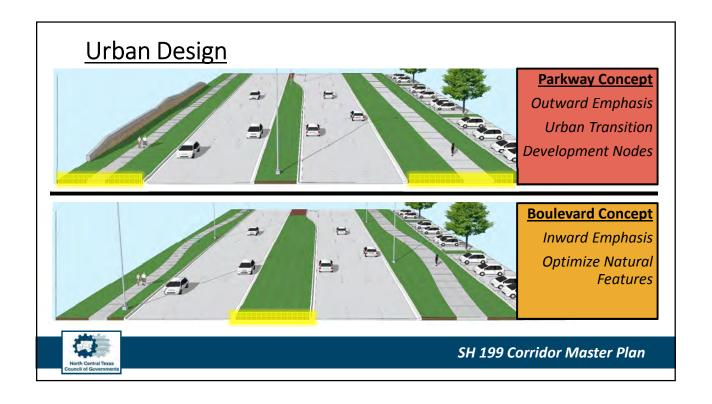
- Scale Length and ROW Width
- Emerging Growth
- Variation
- Durability
- Nodes
- Transitional Style
- Feasibility and Applicability

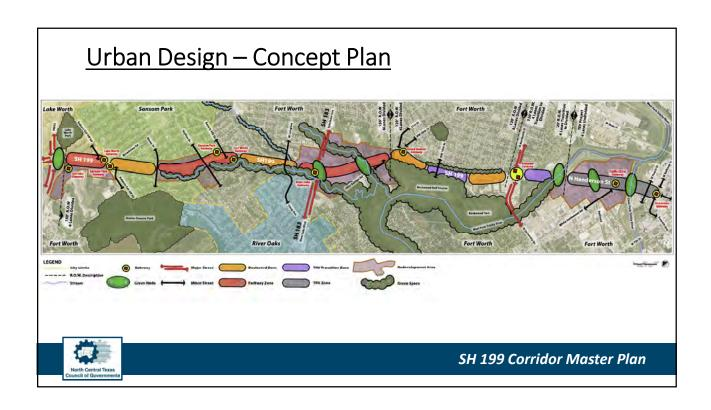


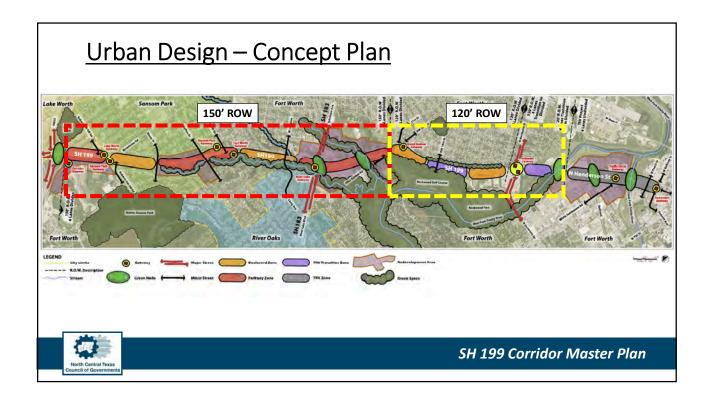
Meeting Date: April 20, 2017

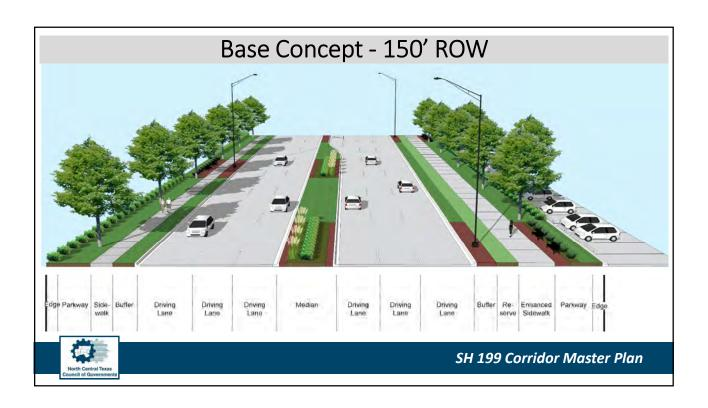
Urban Design Base Concept Parkway Concept Boulevard Concept SH 199 Corridor Master Plan

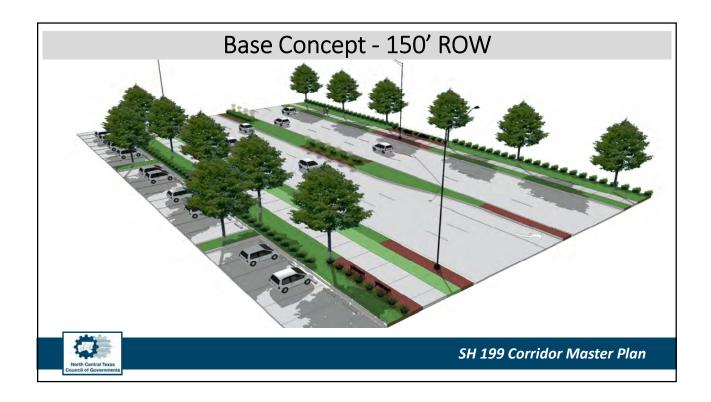


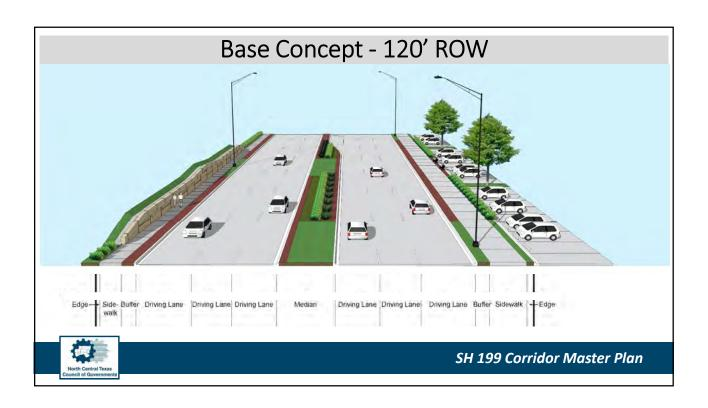


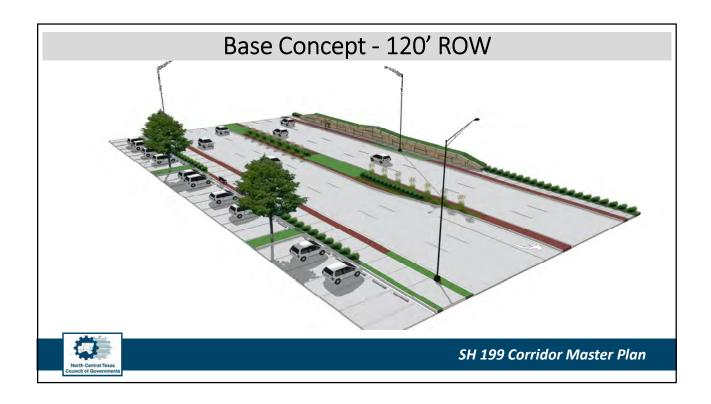


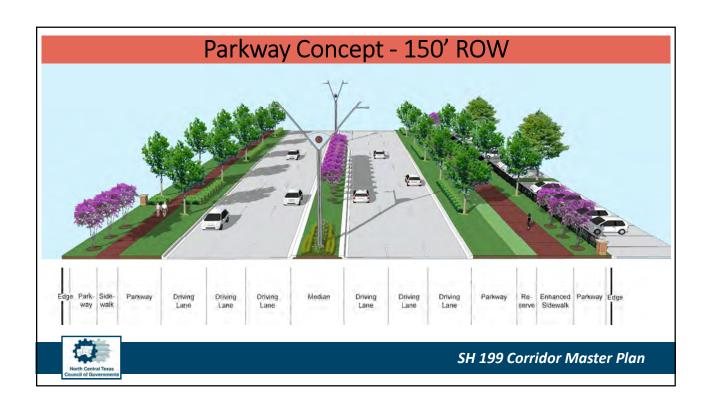




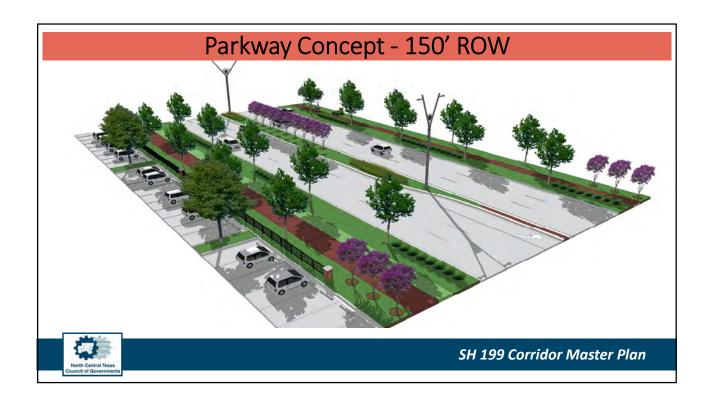


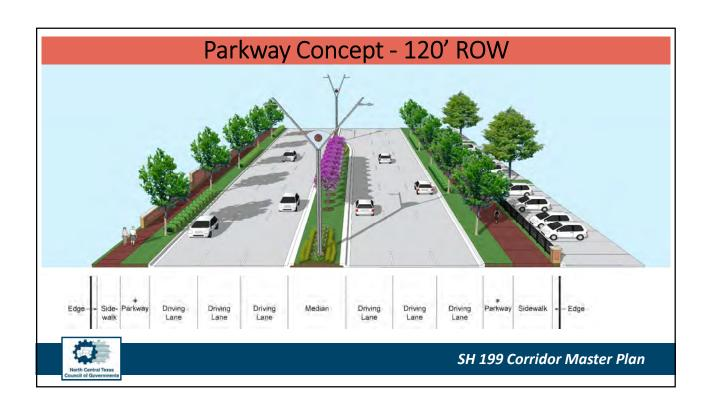




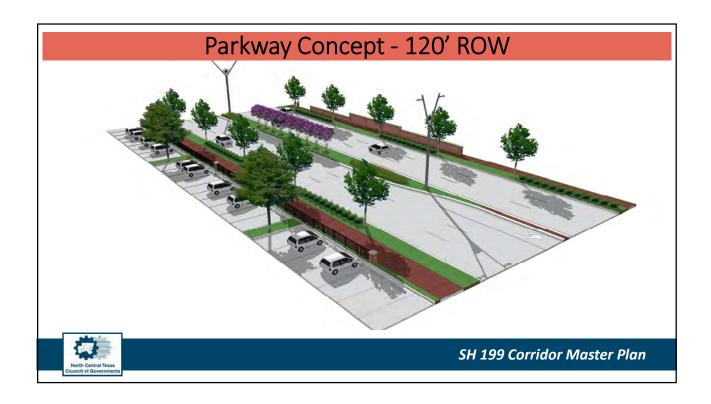


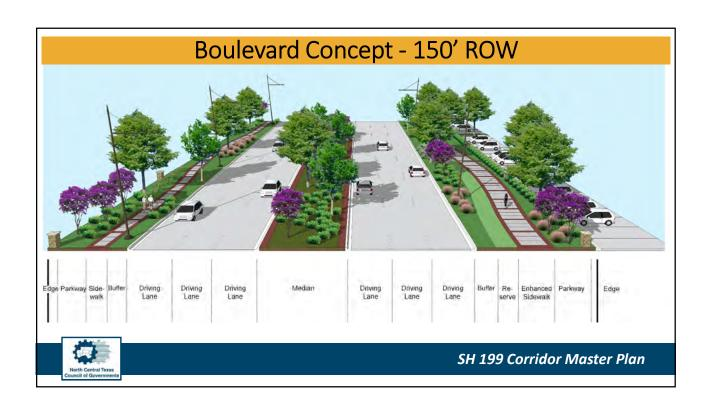
Meeting Date: April 20, 2017




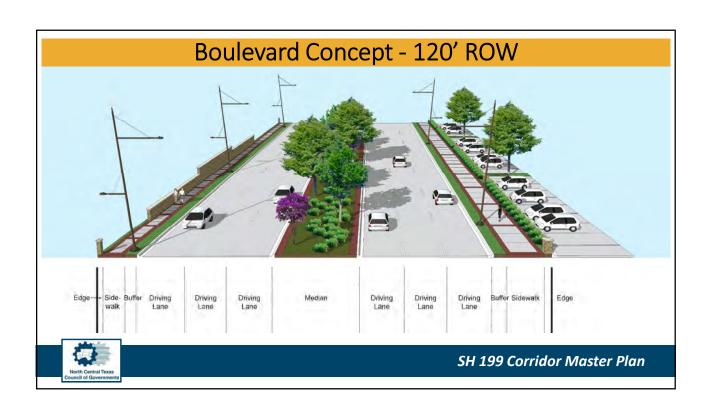



Meeting Date: April 20, 2017

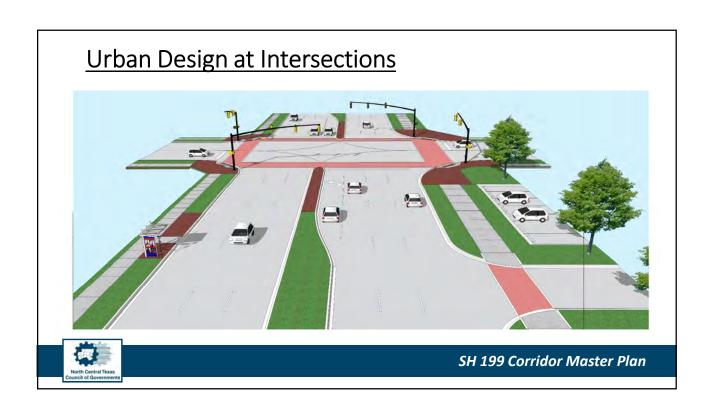












Project Concepts

- Crosswalks
- Special Paving
- Streetlights
- Traffic Signals
- ROW Edge
- Landscape

- Street Furnishings
- Bus Shelters
- Headwalls / Retaining Walls
- Gateways
- Public Art

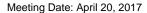


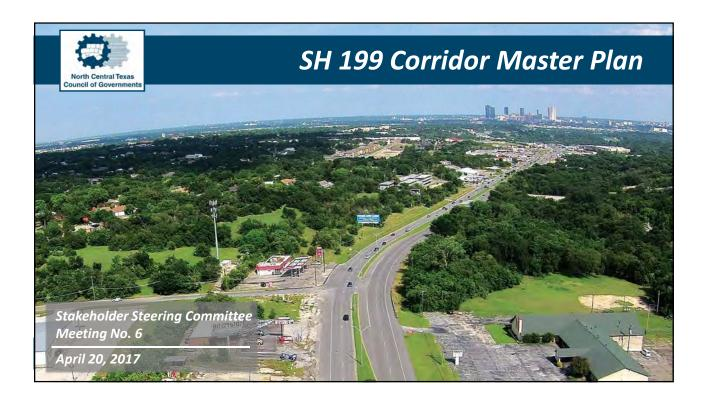
SH 199 Corridor Master Plan

Next Steps

- 4/27/2017
 - Presentation to Sansom Park Business Appreciation Luncheon
- 5/9/2017
 - · Briefing to Fort Worth City Council
- 5/31/2017 SH 199 Community Meeting
 - River Oaks Community Center 6 PM to 8 PM
- Stakeholder Steering Committee Meeting No. 7







State Highway 199 Corridor Master Plan

From IH 820 to Belknap Street

Stakeholder Steering Committee Meeting No. 7 August 24, 2017 Technical Memorandum

Submittal Date:

August 25, 2017

Prepared For:

North Central Texas Council of Governments

Prepared By:

Freese and Nichols, Inc. 4055 International Plaza, Suite 200 Fort Worth, Texas 76109 817-735-7300 Texas Registered Engineering Firm F-2144



1.0 STAKEHOLDER STEERING COMMITTEE MEETING, AUGUST 24, 2017

The seventh stakeholder steering committee meeting was held on August 24, 2017, at Sansom Park City Hall. Personnel attending this meeting ranged from Texas Department of Transportation (TxDOT) staff, North Central Texas Council of Governments (NCTCOG) staff, City of Fort Worth staff, City of Sansom Park staff, Tarrant County staff, Fort Worth Transportation Authority (FWTA) staff, City of Lake Worth staff, Naval Air Station Joint Reserve Base Fort Worth (NASJRB) staff, and consultant team members. In total, 17 individuals attended the committee meeting.

The consultant team began the meeting by summarizing project meetings and presentations that were given at the City of Sansom Park Business Appreciation Luncheon, City of Fort Worth City Council. Tarrant County Commissions Court, the second Community Meeting, and the United States Army Corps of Engineers (USACE) and Tarrant Regional Water District (TRWD) staff. The consultant team reviewed the coordination meeting between NCTCOG, USACE, TRWD, and the consultant team by explaining the State Highway (SH) 199 bridge crossing alternatives at the Clear Fork of the Trinity River and the eastern flood-control levee. The consultant team showed the plan and profile alternatives of an at-grade crossing of the levee, a 7.5-foot vertical clearance crossing of the levee, and a 15-foot vertical clearance crossing of the levee. Next, NCTCOG presented the status of the technical memorandums, the outline of the final report, and the schedule for publication of the final report. NCTCOG described the plan to publish the final report electronically. No attendees showed objection to publishing the document electronically and no attendees requested hardcopies. Finally, TxDOT staff and a TxDOT-hired consultant explained the scope and the progress to date of a project from Interstate Highway (IH) 820 to White Settlement Road and a project from Azle Avenue to IH 820, including the IH 820 interchange.

During the committee meeting, the attendees showed support for the progress of the SH 199 Corridor Master Plan and TxDOT work to date. The City of Fort Worth requested that the urban design and economic development opportunities be considered when evaluating alternatives for the TxDOT design projects.

As the meeting concluded, NCTCOG and the consultant team requested that the meeting attendees continue to be engaged during the planning, design, and construction phases of both the SH 199 and SH 183 projects.

2.0 ATTACHMENTS

- A. Sign-In Sheet
- B. Agenda and Handout
- C. PowerPoint Presentations

Attachment A

Sign-In Sheet

Stakeholder Steering Committee Meeting #7 Sign-In Sheet SH 199 Corridor Master Plan

Date: 8/24/2017 Location: Sansom City Hall, 5705 Azle Avenue, Sansom Park, TX 76114

	Location:	Location: Ganson Oily Hall, 51 05 7216 Avenue, Car	lide, Carlsolli I alk, 17 701	110101				The second second
Initial	al Name	Job Title	Affiliation	Address	City	Zip	e-mail	Office Phone
	Jim Barnett	Mayor	Sansom Park	5705 Azle Avenue	Sansom Park	76114	76114 jbarnettjr@sansompark.org	817-626-3791
	Chris Bosco	Principal	Freese & Nichols	& Nichols 4055 International Plaza, Suite 200	Fort Worth	76109	76109 CB@freese.com	817-735-7517
W	Mike Branum	Community Planning Liaison Officer	NAS Fort Worth, JRB				Michael.branum@navy.mil	817-782-7609
学	Todd Buckingham	Transportation/Infrastructure	Freese & Nichols	Freese & Nichols 4055 International Plaza, Suite 200	Fort Worth	76109	76109 tcb@freese.com	817-735-7517
	Loyl Bussell	Deputy District Engineer	TxDOT	2501 S W Loop 820	Fort Worth	76133	76133 Loyl.Bussell@txdot.gov	817-370-6514
	John Cordary	Director of Transportation Planning and Development	TxDOT	2501 S W Loop 820	Fort Worth	76133	John.Cordary@txdot.gov	
	Sean Densmore			3805 Adam Grubb	Lake Worth	76135	sdensmore@lakeworthtx.org	817-237-1211 Ext. 202
	Ron Douglas	Director of Community Development	Sansom Park	5705 Azle Avenue	Sansom Park	76114	rdouglas@sansompark.org	817-626- 3791, x104
	Nathan Drozd	Senior Transportation Planner	NCTCOG	616 Six Flags Drive, Centerpoint Two	Arlington	76011	76011 ndrozd@nctcog.org	817-704-5635
	Erie Fladager	Planning Manager	ort	1000 Throckmorton Street	Fort Worth	76102	76102 eric.fladager@fortworthtexas.gov	817-392-8011
%	Aureliano Flores	Assistant Area Engineer	TxDOT	2501 W Euless Boulevard	Euless	76040	aureliano.flores@txdot.gov	817-399-4300
• •	Marvin Gregory	City Administrator	City of River Oaks	4900 River Oaks Boulevard	River Oaks	76114	76114 mgregory@riveroakstx.com	817-626-5421
	Randle Harwood	Director, Planning and Development Department	Fort	1000 Throckmorton Street	Fort Worth	76102	Randle. Harwood@fortworthtexas.gov	817-392-6101
ģ	Curvie Hawkins	Assistant Vice President, Planning	FWTA	801 Cherry Street, Suite 850	Fort Worth	76102	curvie.hawkins@fwta.org	817-215-8632
8	Brian Jahn		City of Fort Worth	1000 Throckmorton Street	Fort Worth	76102	76102 brian.jahn@fortworthtexas.gov	
P	Pan Kessler	Assistant Director of Transportation	NCTCOG	616 Six Flags Drive, Centerpoint Two	Arlington	76011	Arlington 76011 dkessler@nctcog.org	817-695-9248
	Dan Lamers	Senior Program Manager	NCTCOG	616 Six Flags Drive, Centerpoint Two	Arlington	76011	76011 dlamers@nctcog.org	817-695-9263
	Lenny Lasher	Executive Director of Student Services and Operations	Castleberry ISD	5228 Ohio Garden	Fort Worth	76114	LasherL@Castleberryisd.net	
	John Ramos	Superindendent	Castleberry ISD	5228 Ohio Garden	Fort Worth	76114	76114 ramosjohn@castleberryisd.net	817-252-2011

Stakeholder Steering Committee Meeting #7 Sign-In Sheet

	The state of the s	SASAS INC.	Marillo - Barrier - Sale	Section 1	Section 1		No. of Particular Part
Name	Job Title	Affiliation	Address	City	Zip	e-mail	Office Phone
Cody Richardson		Freese & Nichols	Nichots 4055 International Plaza, Suite 200	Fort Worth	76109	76109 csr@freese.com	
	Transportation Services Director	Tarrant County	100 E. Weatherford, Suite 401	Fort Worth	76196	wcriley@tarrantcounty.com	817-884-1173
	District Director for Councilman Shingleton	City of Fort Worth	1000 Throckmorton Street	Fort Worth	76102	sami.roop@fortworthtexas.gov	817-392-8807
		FWTA	801 Cherry Street, Suite 850	Fort Worth	76102	sandip.sen@fwta.org	817-215-8713
Dennis Shingleton	Councilman, District 7	City of Fort Worth	1000 Throckmorton Street	Fort	76102	76102 Dennis.Shingleton@fortworthtexas.go	817-392-8807
Randy Skinner	Planning Manager, Transportation Services	Tarrant County	100 E. Weatherford, Suite 401	Fort Worth	76196	76196 rvskinner@tarrantcounty.com	817-884-1653
Joseph Slack	cursalant Mat Office	TxDOT	2501 S W Loop 820	Fort	76133	76133 Joseph.Slack@txdot.gov	
Gordon Smith	Public Works Director	City of River Oaks	4900 River Oaks Boulevard	River Oaks	76114	gsmith@riveroakstx.com	817-626-5421 ext 322
Tom Stallings	Chief of Staff	Tarrant County	100 E. Weatherford	Fort Worth		trstallings@TarrantCounty.com	
Steven Townsend	Office of Commissioner JD Johnson	Tarrant County	6713 Telephone Road, Suite 301	Fort Worth	76135	76135 SBTownsend@TarrantCounty.com	817-238-4400
	North Tarrant County Area Engineer	TxDOT	2501 W Euless Boulevard	Euless	76040	76040 Minh. Tran@txdot.gov	817-399-4300
Karla Weaver	Program Manager	NCTCOG	616 Six Flags Drive, Centerpoint Two	Arlington	76011	76011 kweaver@nctcog.org	817-608-2376
Samuel Werschky	Assistant Director of Transportation & Public Works	City of Fort Worth	ton Street	Fort Worth	76102	Samuel.Werschky@fortworthtexas.go v	
Sandy Wesch	Project Engineer	NCTCOG	616 Six Flags Drive, Centerpoint Two	Arlington	76011	Arlington 76011 swesch@nctcog.org	817-704-5632
Debbie Whitley	Assistant City Manager/Director of Finance	City of Lake Worth	3805 Adam Grubb	Lake Worth	76135	76135 dwhitley@lakeworthtx.org	817-237-1211
Angie Winkle	City Administrator	City of Sansom Park	5705 Azle Avenue	Sansom Park	76114	76114 awinkle@sansompark.org	817-626-3791 Ext. 103
Sam Yacoub	Transportation Engineer	TxDOT	2501 S W Loop 820	Fort	76133	Sam.Yacoub@txdot.gov	
NVO NICK Sprace	Cmo Supervisor	TX DOT					
Abulkhar Zhaya	yd Rajet Manager	Cobin Fendley	2801 Network 19/2, #870	Frisco	75034	azobayed ecobbendleg, can	972-335-
Curens Lorns		Tx DOT APD	2701 SW LOOF 620 Fort worth, Tx 76133			coots, lettis a tralet, sou	27-770-64

SH 199 Corridor Master Plan Stakeholder Steering Committee Meeting #7 Sign-In Sheet

	Office Phone	6136 623										
	e-mail	SI)ENSMICAR CHROWOLMER 7817										
f	dIZ											
i	City	12										
	Address	1865 130A 0000 14 Ke 20 14										
	Affiliation	City Of CAKEWORA										
	Job Title	125/ic wooks Dig care work										
	Name	SEAU										
	Initial	200										

Attachment B

Agenda and Handout

SH 199 Corridor Master Plan Stakeholder Steering Committee Meeting

August 24, 2017 Sansom Park City Hall

- 1. Welcome and Introductions
- 2. SH 199 Corridor Master Plan Update
 - Meetings:
 - Stakeholder Steering Committee Meeting No. 6 4/20/2017
 - o City of Sansom Park Business Appreciation Lunch 4/27/2017
 - o City of Fort Worth Council Briefing 5/9/2017
 - Tarrant County Commissioners Court 5/23/2017
 - Community Meeting #2 5/31/2017
 - Coordination with USACE and TRWD 6/29/2017
 - Technical Memorandum Submittals
 - Structure and Purpose of Final Report
 - Schedule
- 3. TxDOT Project Updates
 - SH 199 Project West of IH 820
 - IH 820 and SH 199 Interchange Project
 - SH 199 Project from IH 820 to West Fork of the Trinity River Bridge
- 4. Next Steps
 - Meeting to Review Intersections with Stakeholders
 - Publish Corridor Master Plan
 - Stakeholder Involvement

Contact Information

Sandy Wesch, P.E., AICP Project Engineer North Central Texas Council of Governments 817.704.5632 | swesch@nctcog.org Nathan Drozd Transportation Planner North Central Texas Council of Governments 817.704.5635 | ndrozd@nctcog.org



PROJECT 1 CSJ: 0171-04-078

- Western Center Boulevard to FM 1886
- Construct freeway mainlanes
- Est. Construction Cost: \$56M

Under Construction

Est. Construction Completion: Spring 2020

PROJECT 2 CSJ: 0171-04-050

808 **287**

Azle

Western Center Blvd

199 TEXAS

Project 1

PARKER

- FM 1886 to Azle Avenue
- Construct freeway mainlanes and frontage roads
- Est. Construction Cost: \$115M
- Construction plans Under Design

35%

Project 3

Project 2

989

Confederate Park Rd

· Est. Construction Start: Spring 2020

PROJECT 3 CSJ: 0171-05-068

Project 4

- Azle Avenue to I-820
- Construct freeway mainlanes and interchange at I-820
- Est. Construction Cost: \$200M

Fort Worth

183 TEXAS

820

TNAAAAT

- Schematic Under Design
- Est. Construction Start: Spring 2024

Most Fork Timit And Park

9

NOTE: Highlighted areas are not drawn to scale.

PROJECT 4 CSJ: 0171-05-094

- · I-820 to West Fork Trinity River
- Reconstruct to 6-lane urban roadway
- Est. Construction Cost: \$100M

TxDOT graphic

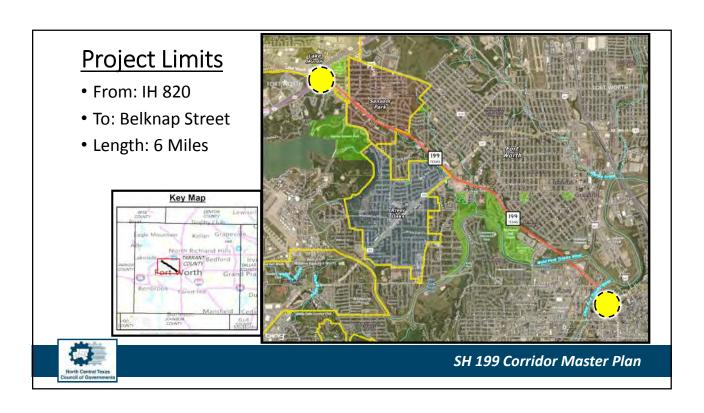
- Schematic Under Design
- Est. Construction Start: Fall 2023



Attachment C

PowerPoint Presentations





Project Scope

- A. Data Collection / Existing Conditions Analysis
- B. Traffic Assessment
- C. Economic Market Analysis
- D. Stakeholder and Public Involvement
- E. Corridor Design and Operation
 - i. Drainage Assessment
 - ii. Urban Design / Streetscape Alternatives
 - iii. Multi-modal Safety
- F. Corridor Master Plan Report (Technical Report with Exhibits)



SH 199 Corridor Master Plan

Project Updates

- 4/20/2017
 - Stakeholder Steering Committee Meeting No. 6
- 4/27/2017
 - City of Sansom Park Business Appreciation Lunch
- 5/9/2017
 - · City of Fort Worth Council Briefing
- 5/23/2017
 - Tarrant County Commissioners Court
- 5/31/2017
 - · Community Meeting #2
- 6/29/2017
 - · Coordination with USACE and TRWD



Project Updates

- 4/20/2017
 - Stakeholder Steering Committee Meeting No. 6
- 4/27/2017
 - City of Sansom Park Business Appreciation Lunch
- 5/9/2017
 - City of Fort Worth Council Briefing
- 5/23/2017
 - Tarrant County Commissioners Court
- 5/31/2017
 - Community Meeting #2
- 6/29/2017
 - Coordination with USACE and TRWD





SH 199 Corridor Master Plan

Project Updates

- 4/20/2017
 - Stakeholder Steering Committee Meeting No. 6
- 4/27/2017
 - City of Sansom Park Business Appreciation Lunch
- 5/9/2017
 - City of Fort Worth Council Briefing
- 5/23/2017
 - Tarrant County Commissioners Court
- 5/31/2017
 - Community Meeting #2
- 6/29/2017
 - Coordination with USACE and TRWD





Project Updates

- 4/20/2017
 - Stakeholder Steering Committee Meeting No. 6
- 4/27/2017
 - City of Sansom Park Business Appreciation Lunch
- 5/9/2017
 - · City of Fort Worth Council Briefing
- 5/23/2017
 - Tarrant County Commissioners Court
- 5/31/2017
 - Community Meeting #2
- 6/29/2017
 - · Coordination with USACE and TRWD



55 Attendees



SH 199 Corridor Master Plan

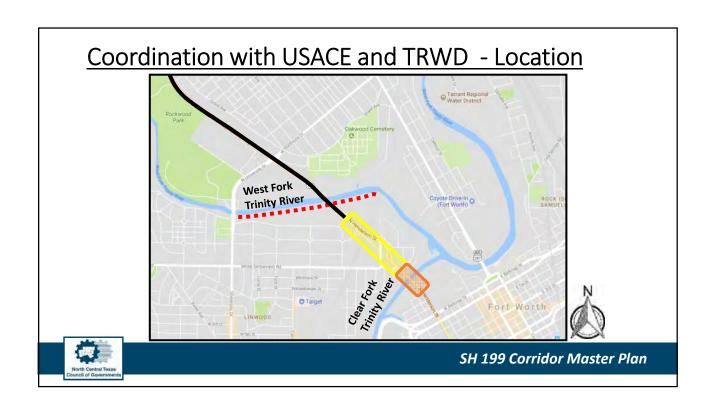
Project Updates

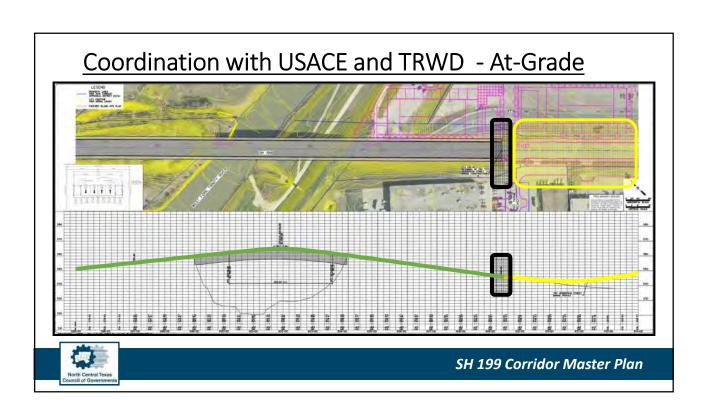
- 4/20/2017
 - Stakeholder Steering Committee Meeting No. 6
- 4/27/2017
 - City of Sansom Park Business Appreciation Lunch
- 5/9/2017
 - City of Fort Worth Council Briefing
- 5/23/2017
 - Tarrant County Commissioners Court
- 5/31/2017
 - Community Meeting #2
- 6/29/2017
 - Coordination with USACE and TRWD

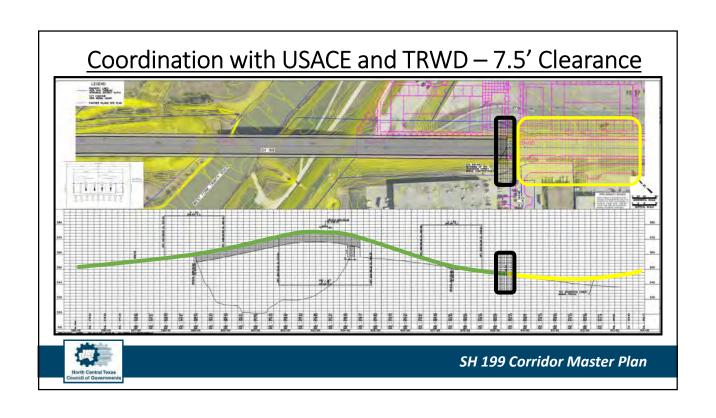


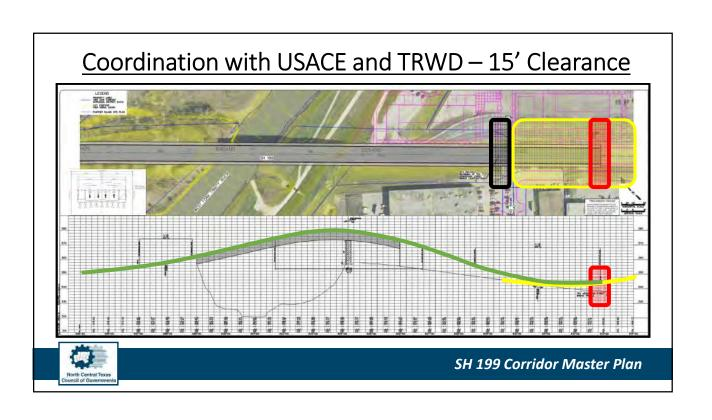












SH 199 Technical Memorandums

Completed

Completed

Drafted and Reviewed

- Previous and Related Studies
- Existing Character Zones
- Demographics
- Environmental Considerations
- Franchise and City-Owned Utilities
- Existing Right-of-Way and Corridor Configuration
- Crash Data
- Existing Conditions Drainage Assessment
- · Economic Market Analysis
- Proposed Drainage Improvements

- · Urban Design Consideration
- Meeting Summaries:
 - Steering Committee Meetings (6)
 - Community Meetings (2)
 - Coordination Meetings (5)
 - Briefings (2)
 - TRWD and USACE Coordination Meeting
 - TxDOT Coordination Meeting
- Proposed Conditions Traffic Analysis
- Access Management
- Pedestrian and Bicycle Accommodations
- Bus Transit

Under Development

- Proposed Roadway
 Configuration
- Cost Estimate
- · Steering Committee #7



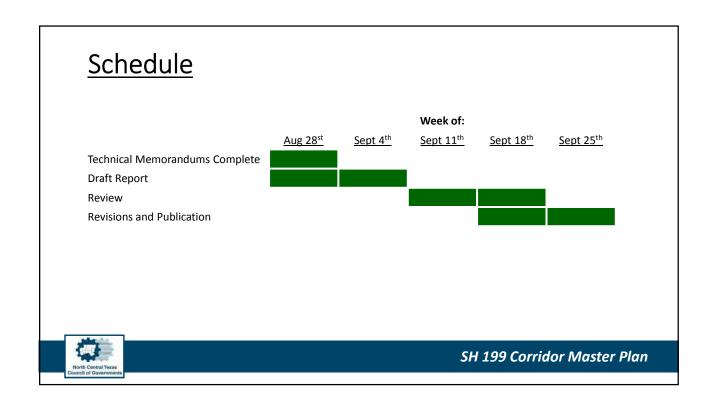
SH 199 Corridor Master Plan

Outline of Final Report

- Volume I: Final Report
 - Executive Summary
 - Section 1 Introduction: Describes the study area, study purpose and approach, and previous and related studies.
 - o Section 2 Existing Conditions
 - Section 3 Economic Market Analysis
 - Section 4 Conceptual Design and Operations
 - Section 5 Public and Stakeholder Involvement
 - Section 6 Recommendations

- Volume II: Mapping
 - Includes the mapping of the social, economic, natural environment, and other physical conditions
- Volume III: Public and Stakeholder Involvement
 - documents the meetings and coordination efforts associated with the study along with comments received from the public and stakeholders.
- Volume IV: Technical Memorandums
 Compilation of the 18 technical memorandums















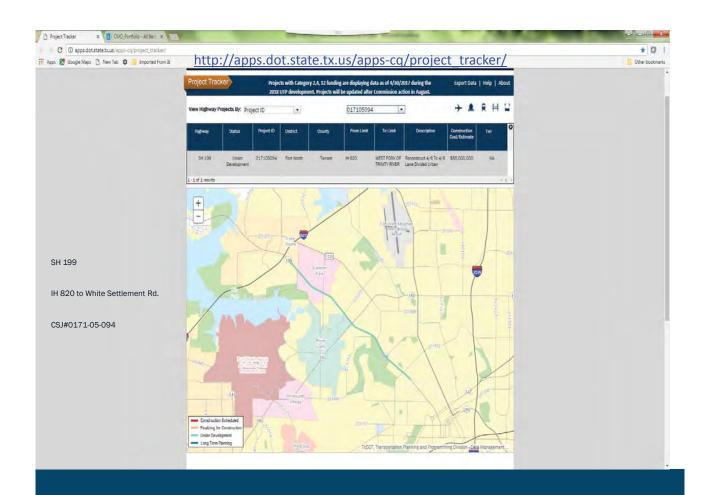












Project Overview

Limits: IH 820 to White Settlement Road Length: 6.4 Miles (1,400' Lake Worth)

Freese & Nichols

Joe Slack, P.E.-CMO PM

Scope

- Schematic and Environmental Contract
- Stakeholder and Public Involvement
- Corridor Design and Operation
 - o Drainage Assessment
 - Urban Design/Streetscape
 Alternatives
 - Multi-Modal Safety



Project Need and Purpose

- Project Need:
 - Update hodgepodge design dating back to 1930's
 - Excessive vehicle /pedestrian incidents
- Project Purpose:
 - Improve safety
 - Add Capacity





Project Scope

- Update to current urban standards from IH 820 to White Settlement Road.
- Increase from 4 to 6 lanes IH 820 to University Dr.
- Create multimodal, pedestrian, and business friendly corridor while incorporating historic context.



5

820

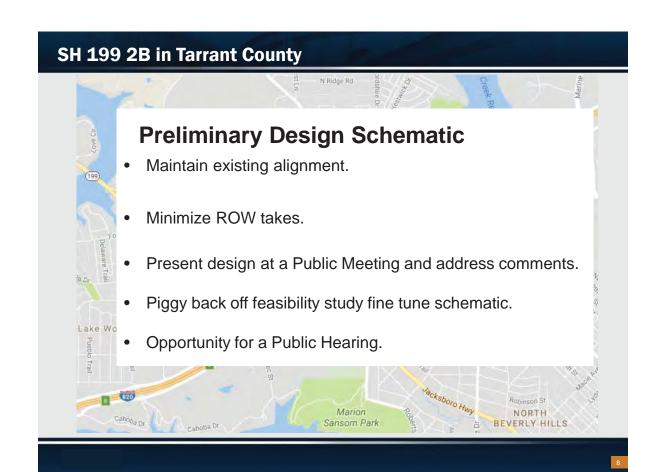
SH 199 2B in Tarrant County

Consultant' Scope: Freese & Nichols

- Survey
- Traffic Counts
- Stakeholders' Input
- Public Involvement
- Preliminary Design Schematic
- Environmental Assessment







Project Funding • DCIS lists cost for reconstruction at \$83M • letting in August 2023 • Funding Source 2302M

Marion

Sansom Park

NORTH

BEVERLY HILLS

Design, Construction Information System

8 820

Preliminary Project Schedule

Timeline assumptions:

- a) Consultant on board mid to late September
- b) Schematic completion Winter 2019, based on Schematic / ENV taking 33 months.
- c) Assumed plans finished 1 year prior to allow for ROW & Utilities clearance.

Preliminary Design Environmental Clearance Design Spring 2020 Summer 2020 Finalize Design Year 2022 Year 2023 Pear 2023



TEXAS DEPARTMENT OF TRANSPORTATION





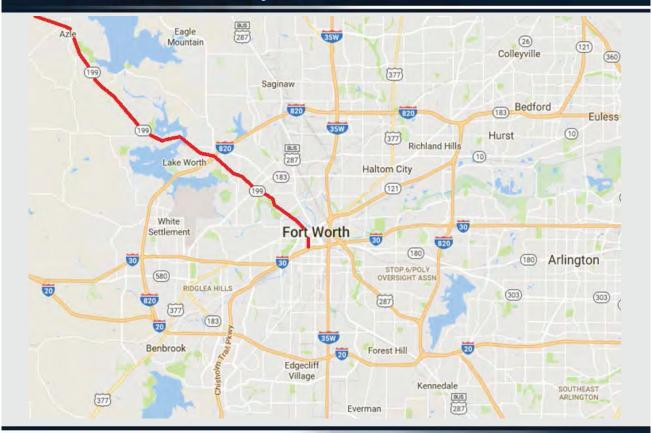
SH 199

(AZLE AVE EAST TO IH-820) TARRANT COUNTY CSJ: 0171-05-068



AUGUST 2017

SH 199 - Corridor History

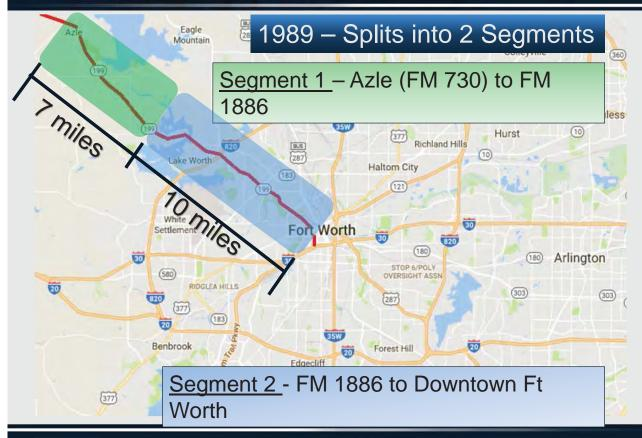


SH 199 - Corridor History

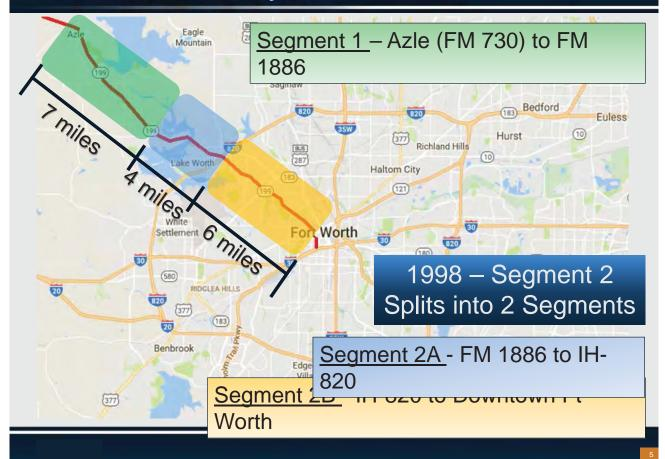


1987 - Corridor study along 17 miles of SH 199 from Azle (FM 730) to Downtown Ft Worth to determine the need for a freeway.

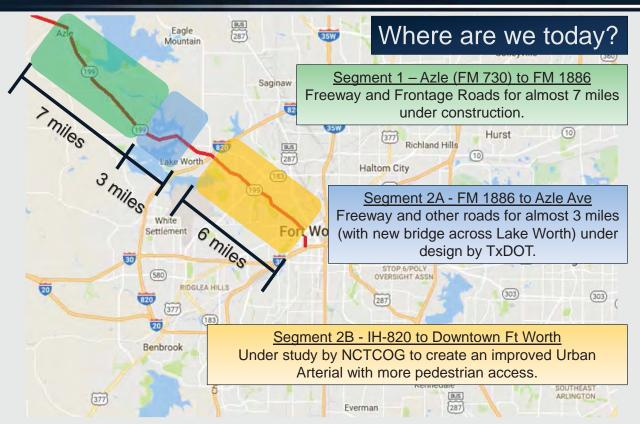
SH 199 - Corridor History



SH 199 - Corridor History



SH 199 - Corridor History



SH 199 - Corridor History

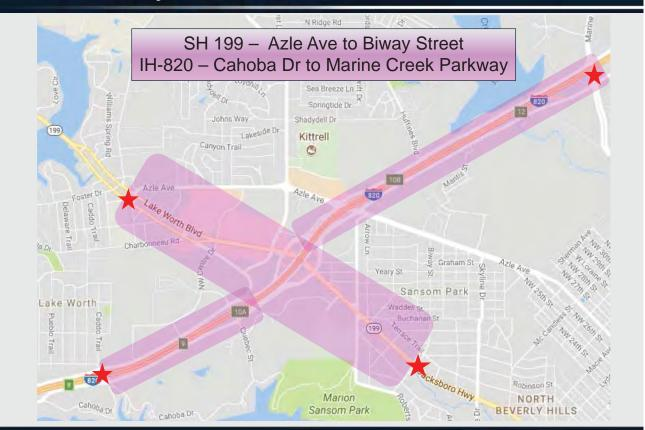


SH 199 - Project Limits



7

SH 199 - Study Limits



SH 199 - Project Issues

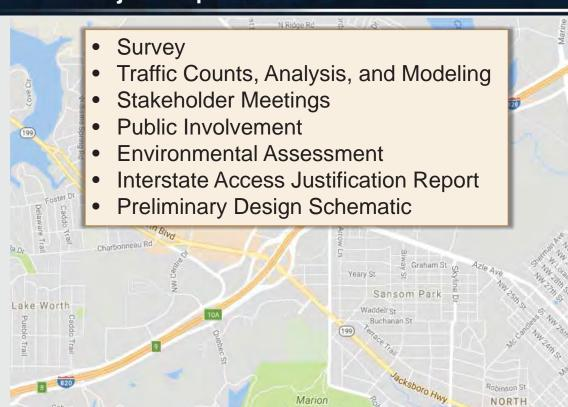


SH 199 - Project Need/Purpose

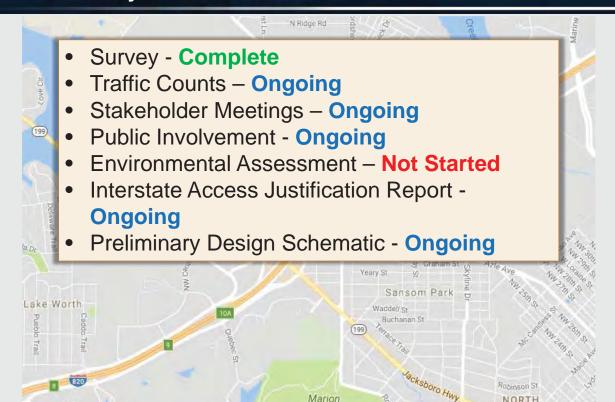
- Add capacity and improve mobility
- Improve SH 199/IH-820 interchange
- Improve geometry and layout
- Improve safety for cars, pedestrians, and bicycles
- Opportunity for potential future development (Park and Ride)



SH 199 - Project Scope

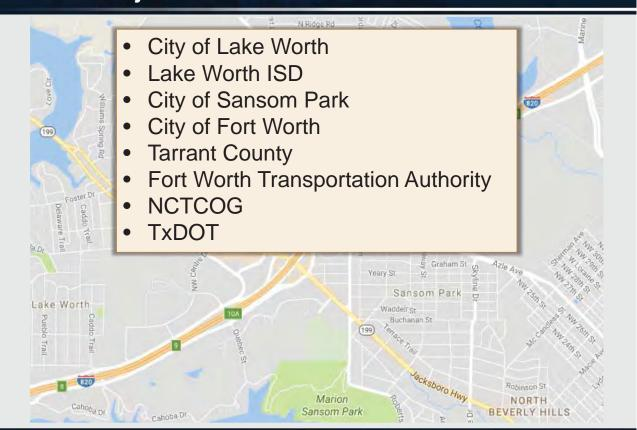


SH 199 - Project Status



Sansom Park

SH 199 - Major Stakeholders



SH 199 - Preliminary Design Schematic

- Develop three Alternatives to address the needs
- Display these Alternatives at a Public Meeting
- Select the Preferred Alternative
- Refine Preferred Alternative
- Display the Preferred Alternative at 2nd Public Meeting
- Final Schematic revision
- · Opportunity for a Public Hearing



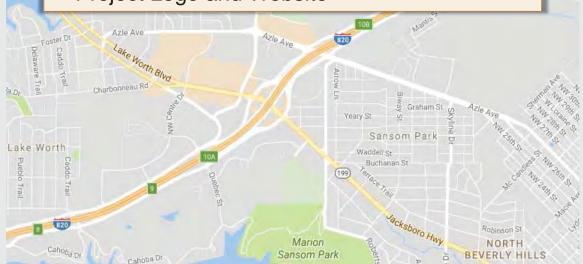
SH 199 - Public Involvement



- Public Meeting #2 Early 2019
- Opportunity for Public Hearing Summer 2019
- Newsletters

199

• Project Logo and Website



15

SH 199 - Project Funding Status

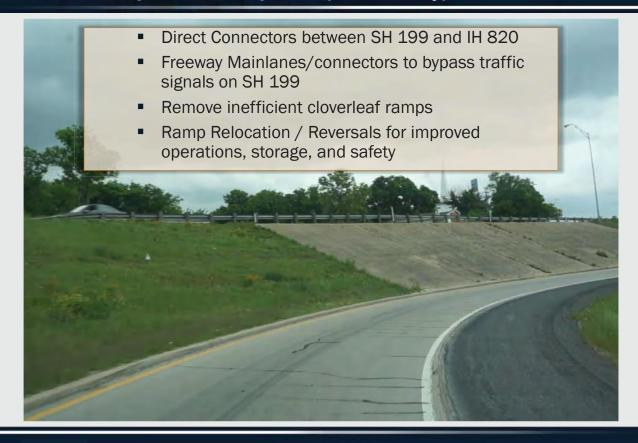
Approximate Preliminary Cost for Improvements: • \$200 Millions (DCIS) • \$134 Millions (Authorized ± \$73 M) (UTP 2017) **Toling of the Conyon Trail **Conyon Trail **Cony

SH 199 - Overall Project Schedule*

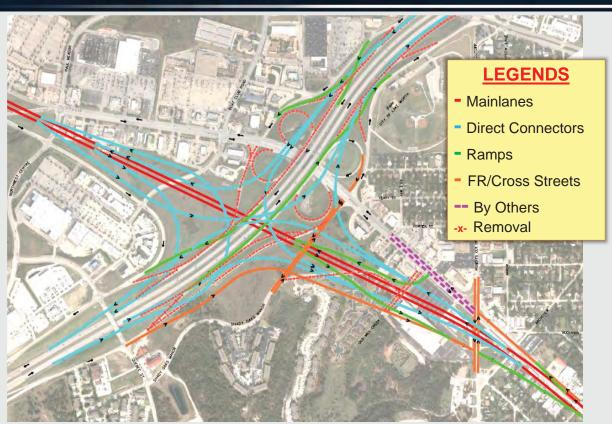


*This project schedule and dates are preliminary and subject to change.

SH 199 – Improvement Options (Preliminary)

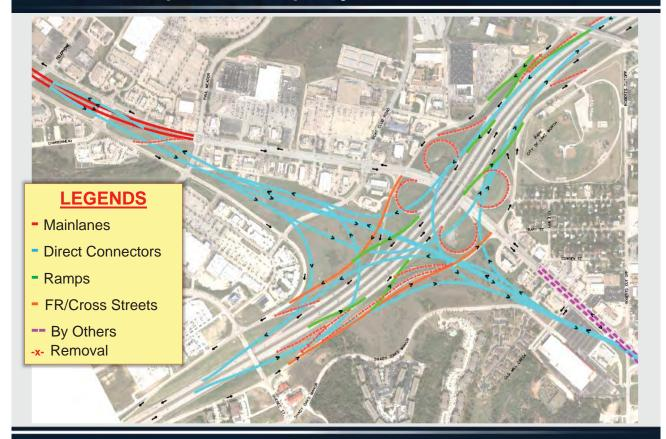


SH 199 - Simplified Concept Layout: Alternative 1

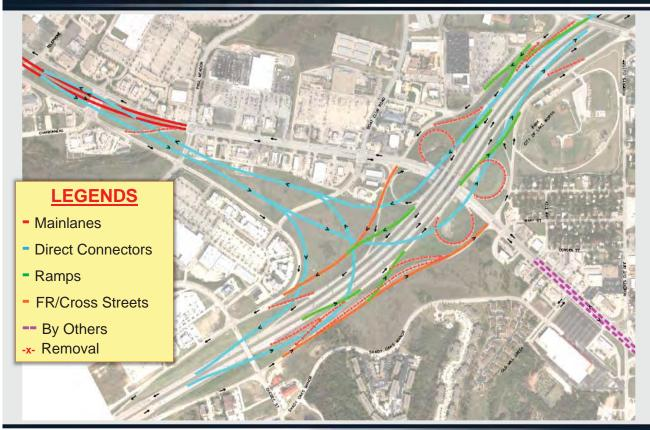


29

SH 199 - Simplified Concept Layout: Alternative 2



SH 199 - Simplified Concept Layout: Alternative 3



3



TEXAS DEPARTMENT OF TRANSPORTATION





SH 199

(AZLE AVE EAST TO IH-820) TARRANT COUNTY CSJ: 0171-05-068



AUGUST 2017

Appendix III-B Coordination Meeting Summaries

September 2017 III-B-1

SH 199 Corridor Master Corridor Plan Study From IH 820 to Belknap Street

•	Stakeholder Update Meeting, June 4, 2015	III-B-3
	Stakeholder Meetings, October 25, 2016, and October 26, 2016	
	TxDOT Coordination Meeting, January 24, 2017	
	Fort Worth Pedestrian and Bicycle Advisory Commission, February 23, 2017,	
	and March 29, 2017	III-B-21
•	TRWD and USACE Coordination Meeting, June 29, 2017	

September 2017 III-B-2

This Page Intentionally Left Blank.

This Page Intentionally Left Blank.

SH 199 (Jacksboro Highway) Corridor Master Plan Update Meeting

June 3, 2015 NCTCOG Offices

Proposed Tasks

Task 1: Project Management

Task 2: Data Collection/Existing Conditions Analysis

Task 3: Economic Market Analysis

- A. Opportunities and Constraints Identification
- B. Supply and Demand Analysis
- C. Market and Development Opportunities and Constraints Assessment

Task 4: Meetings and Public Involvement

- A. Stakeholder Meetings (estimated at two meetings)
- B. Stakeholder Steering Committee (estimated at six meetings)
- C. Coordination Meetings (estimated at three meetings)
- D. Community Meetings (estimated at three meetings)
- E. Economic Survey

Task 5: Conceptual Design and Operations

Task 6: Assist with the Development of the Corridor Master Plan Report

Proposed Schedule for the Study

Task

Project Management
Data Collection
Existing Conditions Analysis
Economic Market Analysis
Meetings/Public Involvement

Conceptual Design/Operations
Corridor Master Plan Report

1	2	3	4	5	6	7	8	9	10	11	12	13	14	15	16	17	18

Status/Schedule of Consultant Selection

May 26th NCTCOG published Request for Proposals

June 19th Responses from potential consultants due to NCTCOG June 22nd Proposals sent to consultant selection committee (CSC)

Week of June 29th Meeting of CSC to discuss proposals

July 6th Inform short-listed consultants of interview, if needed or select consultant

Week of July 13th Interviews, if needed July - August Contract negotiations

August 27th NCTCOG Executive Board approval September 1st Issue Notice to Proceed to Consultant

SH 199 Meeting June 6, 2014

			Julie 0, 2017		
Initial	Name	Title	Entity	Phone	Email
	Jim Barnett Jr.	Mayor	Sansom Park	817-626-3791	jbarnettjr@sansompark.org
	Walter Bowen	Mayor	Lake Worth		wbowen@lakeworthtxcc.org
	Dana Burghdoff		City of Fort Worth		dana.burghdoff@fortworthtexas.gov
35	Sal Espino	Councilmember	City of Fort Worth	817-793-0842	sal.espino@fortworthtexas.gov
B	Eric Fladager	Comprehensive Planning Manager	City of Fort Worth		eric.fladager@fortworthtexas.gov
•	Randle Harwood		City of Fort Worth		randle.harwood@fortworthtexas.gov
SYCK SYCK	Greg Huston	City Administrator	City of Sansom Park	817-626-3791	ghergon@sansompark.org
	JD Johnson	County Commissioner	Tarrant County		commissionerpct4admin@tarrantcounty.com
1	Dan Kessier	Assistant Director of Transportation	NCTCOG		dkessler@nctcog.org
M	Dan Lamers	Senior Program Manager	NCTCOG	10.	dlamers@nctcog.org
的外	Brett McGuire	City Manager	City of Lake Worth	817-237-1211 (ext. 222)	817-237-1211 (ext. 222) bmcguire@lakeworthtx.org
SIK	Dennis Shingleton	Councilmember	City of Fort Worth	817-392-8807	dennis.shingleton@fortworthtexas.gov
173	Randy Skinner	Planning Manager	Tarrant County	817-884-1653	rvskinner@tarrantcounty.com
	Scot Smith	District Design Engineer	тхрот	817-370-6673	scot.smith@txdot.gov
O	Steve Townsend	Precinct Four Administrator	Tarrant County	817-238-4400	SBTownsend@TarrantCounty.com
1	Doug Weirsig	Transportation & Public Works Director	City of Fort Worth		doug weirsig@fortworthtexas.gov
\W\	Kendall Wendling	Transportation Planner III	NCTCOG		kwendling@nctcog.org
200	Sandy Wesch	Project Engineer	NCTCOG	817-704-5632	swesch@nctcog.org
٥	Glen Whitley	County Judge	Tarrant County		gwhitley@tarrantcounty.com
	Zim Zimmerman	Councilmember	City of Fort Worth	A.	zim.zimmerman@fortworthtexas.gov
	ZMAN Back				
	Du Ruey	TRAILTIGHT ALION SOURCE DIE.	TAPPALK COUNTY		WERIGHTARPANTCOUNTHICOM
	BRIAN SAHN	TRAFFIC ENGR. MANAGER	LOFW -	682 215 5350	brian, inho & fortwarthy seas, or
NYS	NEK Spenar	TRDOT-PDO SUPERVINE	TXDOT	8173706570	NICHAIS. SPENCE-10 TX 407, 201
	Ali Mozdbai	Manship Cost.	CFW	1817)7091824	ali. mozdbare to twoth toxas. 30v

State Highway 199 Corridor Master Plan

From IH 820 to Belknap Street

Stakeholder Meetings October 25, 2016, and October 26, 2016 Technical Memorandum

Submittal Date:

August 14, 2017

Prepared For:

North Central Texas Council of Governments

Prepared By:

Freese and Nichols, Inc. 4055 International Plaza, Suite 200 Fort Worth, Texas 76109 817-735-7300 Texas Registered Engineering Firm F-2144



1.0 STAKEHOLDER MEETINGS

To understand the challenges and the opportunities that the multiple stakeholders along the State Highway (SH) 199 have, North Texas Council of Governments (NCTCOG) and the project team met with six groups between October 25, 2016, and October 26, 2016. The stakeholders were asked to provide information and insight on existing plans, known projects, and existing conditions that could influence the recommendations of the SH 199 Corridor Master Plan. In addition, the stakeholders were asked to explain ideas that they may not embrace or support. Finally, the stakeholders were asked how the proposed improvements can be recommended to assist the organization with their vision of the corridor.

1.1 City of Sansom Park, 9:00 a.m., October 25, 2016

At 9:00 a.m. on October 25, 2016, NCTCOG and the project team met with the City of Sansom Park to review the SH 199 Corridor Master Plan. During the project meeting, the City of Sansom Park provided the following input:

- Parking in rear of development should be relocated with minimal parking along SH 199 with a preference of store fronts along right-of-way and sidewalks.
- Separated bike lane, shared use path, or enhanced sidewalk is preferred within the SH 199 right-of-way.
- A walkable corridor to attract businesses and customers is preferred.
- The development of multi-family, urban dwelling opportunities is a priority.
- The consolidation of driveways for property access and corridor safety is favored.
- A raised median with appropriately sized turn lanes to assist with access management and safety should be considered. Limit the number of cross overs.
- Because of maintenance cost, prefer drought tolerant plants in the median.
- Roadway and pedestrian lighting should be implemented to encourage safety for all users.
- The SH 199 development should be considered the "downtown" or city center for the City of Sansom Park. Biway Street is the city's center and needs to be a focus point for the city.
- The city has established a tax increment financing district and is working on an overlay district.
- The city wants to attract "mom and pop" type types of businesses.
- Vehicular speeds are a challenge to making this an attractive corridor for all users.
- Roberts Cut Off Road, Biway Street, and Skyline Drive are the major north and south corridors for the City of Sansom Park along SH 199.
- There is a lot of history with the SH 199 corridor (Thunder Road) and the city has tried a rebranding effort with breweries and restaurants.

The following individuals attended the project meeting:

City of Sansom Park

- Mayor Jim Barnett
- Ron Douglas
- Angie Winkle
- Wendy Blocker

NCTCOG

- Sandy Wesch
- Nathan Drozd

Freese and Nichols

Todd Buckingham

Toole Design Group

- Ian Lockwood
- Ken Ray
- Ashley Haire

1.2 Fort Worth Transportation Authority, 11 a.m., October 25, 2016

At 11:00 a.m. on October 25, 2016, NCTCOG and the project team met with the Fort Worth Transportation Authority (FWTA) to review the SH 199 Corridor Master Plan. During the project meeting, the FWTA provided the following input:

- SH 199 is planned as an express bus corridor, a premium type service with real time arrival kiosks and enhanced bus stops. Premium service would have a higher level of service (15 minute headways or better) and may have limited stops.
- An opportunity for a park-and-ride at the IH 820 and SH 199 intersection has been identified.
- SH 199 corridor is Route 46 within the FWTA system.
- Service changes to bus routes are planned to be implemented in March/April 2017.
- No bus pullouts are expected along SH 199, except at the transfer stations at the intersection of SH 183 and at commercial developments (e.g., Walmart) where transit riders may need to load larger quantities of goods.
- FWTA has received complaints regarding the lack of pedestrian accommodations along SH 199. There needs to be a focus on pedestrian elements in the corridor.
- The SH 199 improvements could be planned to have TxDOT build the concrete bus shelter pad and the FWTA could provide the shelter infrastructure.
- Far-side bus stop locations are preferred, but the context of the bus stop should be considered.
- Currently, bikes can be mounted on the front of the buses, but no bike parking is available at the bus stops.
- FWTA will work with the project team during the schematic phase to finalize the locations of the bus stops.

The following individuals attended the project meeting:

FWTA

- Curvie Hawkins
- Detra Whitmore

NCTCOG

- Sandy Wesch
- Nathan Drozd

Freese and Nichols

Todd Buckingham

Toole Design Group

- Ian Lockwood
- Ken Ray
- Ashley Haire

1.3 Tarrant County, 1:00 p.m., October 25, 2016

At 1:00 p.m. on October 25, 2016, NCTCOG and the project team met with Tarrant County to review the SH 199 Corridor Master Plan. During the project meeting, Tarrant County provided the following input:

- Six vehicular travel lanes from University Drive to Belknap Street should be considered in the plan.
- Off-street bicycle accommodations are preferred due to the speed and volume of the motor vehicles traveling this corridor.
- The number and width of driveways within the corridor is a concern.
- Tarrant County is working with multiple cities to update the low density, multi-family housing in the area.
- Reduction of the driveways and the inclusion of bike lanes may impact businesses along the corridor.
- Project team should explore the layout of Rockwood Golf Course because it is understood
 that a tee box and green may have been aligned such that players would be hitting toward
 the SH 199 roadway.
- Multiple businesses currently encroach on the SH 199 right-of-way.
- The development of Panther Island and the associated increased traffic along SH 199 because of the development is a concern.
- Roundabouts are not preferred along SH 199.
- The project team should not lose focus on the need to move people towards northwest Tarrant County.

The following individuals attended the project meeting:

Tarrant County

- Bill Riley
- Randall Skinner
- Steven Townsend
- Russell Schaffner
- Patricia Ward

NCTCOG

- Sandy Wesch
- Nathan Drozd

Freese and Nichols

- Todd Buckingham
- John Dewar
- Cody Richardson

Toole Design Group

- Ian Lockwood
- Ken Ray
- Ashley Haire

1.4 City of Fort Worth, 8:30 a.m., October 26, 2016

At 8:30 a.m. on October 26, 2016, NCTCOG and the project team met with the City of Fort Worth to review the SH 199 Corridor Master Plan. During the project meeting, the City of Fort Worth provided the following input:

- The city is trying to move away from on-street bicycle facilities.
- Bicycle and pedestrian connections to the Trinity Trails were requested.
- The Fort Worth Pedestrian and Bicycle Advisory Commission should be briefed.
- Grade-separated intersection at SH 183 and SH 199 is not preferred.
- Project team should explore traffic signal synchronization, especially during peak hour periods.
- Drainage issues exist in Sansom Park, River Oaks, and Fort Worth where multiple cross culverts are only sized to convey two-year to five-year storm events.
- Xeriscape for the median landscaping is recommended.
- A historical survey is recommended to avoid conflicts and to assist in the conceptual design.
- There is an interest in weaving the local history into urban design elements.
- Need to coordinate with the Tarrant Regional Water District and US Army Corps of Engineers on bridge over the West Fork of the Trinity River.
- Low impact development drainage alternatives should be explored.

The following individuals attended the project meeting:

City of Fort Worth

- Murray Miller
- Randy Hutchinson
- Clair Davis
- Jennifer Dyke
- Bryan Beck

NCTCOG

- Sandy Wesch
- Nathan Drozd

Freese and Nichols

- Todd Buckingham
- Chris Bosco
- John Dewar
- Wendy Shabay

Toole Design Group

- Ian Lockwood
- Ken Ray
- Ashley Haire

1.5 City of Lake Worth, 10:30 a.m., October 26, 2016

At 10:30 a.m. on October 26, 2016, NCTCOG and the project team met with the City of Lake Worth to review the SH 199 Corridor Master Plan. During the project meeting, the City of Lake Worth provided the following input:

- Roberts Cut Off Road sees a high volume of eastbound to southbound vehicular movements during the morning peak hour.
- Roberts Cut Off Road sees a high volume of northbound to westbound vehicular movements during the evening peak hour.
- Pedestrian and bicycle accommodations outside of the six vehicular travel lanes are recommended and a connection to Marion Sansom Park would be beneficial to users.
- The lack of pedestrian and bicycle accommodations at the IH 820 intersection of SH 199 is a concern. Not supportive of bike lanes or on-street bicycle accommodations.
- Intersection of SH 199 and Roberts Cut Off Road has many crashes (pedestrian, bicycle, and motor vehicles) with multiple fatalities.
- Low maintenance landscape improvements should be made.
- Sight distance should be considered by the project team when preparing landscape plans.
- Adjacent businesses have not shown an interest in redevelopment of sites. A large existing building at Roberts Cut Off is being redeveloped.
- No known flooding issues have been reported.

The following individuals attended the project meeting:

City of Lake Worth

- Mayor Walter Bowen
- Brett McGuire
- Debbie Whitley

NCTCOG

- Sandy Wesch
- Nathan Drozd

Freese and Nichols

Todd Buckingham

Toole Design Group

Ken Ray

1.6 City of River Oaks, 1:30 p.m., October 26, 2016

At 1:30 p.m. on October 26, 2016, NCTCOG and the project team met with the City of River Oaks to review the SH 199 Corridor Master Plan. During the project meeting, the City of River Oaks provided the following input:

- There is concern with queuing of motor vehicles on side streets that intersect SH 199.
- Roadway users travel along Long Avenue to bypass the SH 183 and SH 199 intersection.
- Roadway light fixtures for safety should be installed.
- Overhead utilities should be placed underground.
- Low maintenance median treatments, including concrete/brick pavers, are favored.

- Drainage is a problem in the vicinity of the SH 183 and SH 199 intersection and the City of River Oaks is downstream.
- City of River Oaks has installed branding at the SH 183 and SH 199 intersection to denote the entrance into the City.
- Crashes occur along the SH 199 adjacent to the City of River Oaks and many are fatal.
- Turn bays in the median need to be added for safety.
- City of River Oaks is interested in transit and has talked to the FWTA about extending service into their City.
- Current development trends are dense house and multi-family housing. The city is built out and focused on redevelopment.
- Due to development interest, traffic is expected to increase. The two main SH 199 intersections in River Oaks are Long Avenue and SH 183.
- If the drainage along SH 199 is improved, that may make land more developable for the City
 of River Oaks.
- Requested that Castleberry Independent School District be included in future project meetings as a stakeholder.

The following individuals attended the project meeting:

City of Lake Worth

- Mayor Herman Earwood
- Marvin Gregory
- Gordon Smith

NCTCOG

- Sandy Wesch
- Nathan Drozd

Freese and Nichols

Todd Buckingham

Toole Design Group

Ken Ray

This Page Intentionally Left Blank.

This Page Intentionally Left Blank.

MEETING MINUTES



Innovative approaches Practical results Outstanding service

PROJECT: State Highway 199 Corridor Master Plan

NAME OF MEETING: TxDOT Coordination Meeting

RECORDED BY: Todd Buckingham **DATE:** January 24, 2017

LOCATION: Freese and Nichols Fort Worth Office

ATTENDEES: Todd Buckingham, FNI John Cordary, TxDOT

Chris Bosco, FNI Curtis Loftis, TxDOT
Sandy Wesch, NCTCOG Curtis Hanan, TxDOT
Nathan Drozd, NCTCOG Minh Tran, TxDOT

Faisal Abdelqadar, TxDOT Javier Salinas, TxDOT

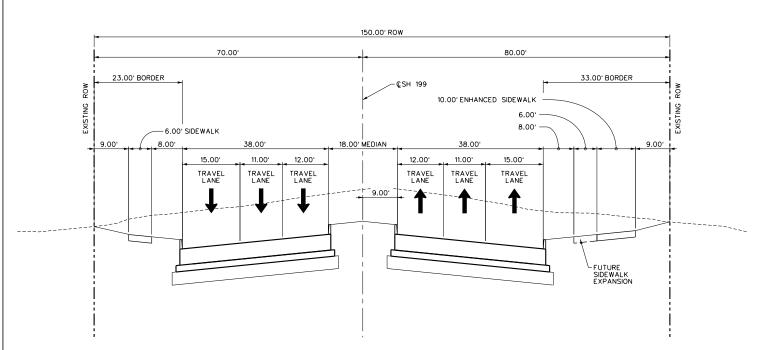
The following reflects our understanding of the items discussed during the subject meeting. If you do not notify us within five working days, we will assume that you are in agreement with our understanding.

ITEM	DESCRIPTION	PRESENTER
1.	Reviewed project limits (from Loop 820 to Belknap Street) and current and future project tasks that are and will be completed by the project team • Data Collection / Existing Conditions Analysis • Traffic Assessment • Economic Market Analysis • Stakeholder and Public Involvement • Corridor Design and Operation • Drainage Assessment • Urban Design / Streetscape Alternatives • Multi-modal Safety • Corridor Master Plan Report (Technical Report with Exhibits)	FNI and NCTCOG
2.	Presented roadway cross section concepts for the 120' ROW and the 150' ROW sections TxDOT In-Meeting Input: During the summer time, HMAC surface for separated bike facility maybe warmer than concrete and may buckling may occur Explore option for 10' shared sidepath on either side of SH 199. 10' sidewalks, with on-street shared lanes, which are being installed with the TRV bridge project In typical sections, provide dimensions to face-of-curb, 8" wide curb, 1' horizontal offset from curb, median width (between 16' to 20') To aid in driver understanding of the separated bike facility, add truncated domes/detectable surface and review the need for As necessary, design exceptions will be review/approved by TxDOT – Fort Worth District Review border width and offset from curb to edge of sidewalk at locations of FWTA bus stops Design Team Post-Meeting Input: 10' wide concrete enhanced sidewalk (to serve pedestrian and bicyclists) on the south side of SH 199 (in lieu of the north side) would reduce the number of driveway and side street crossings and is planned for the corridor	FNI

ITEM	DESCRIPTION	PRESENTER
	 For future consideration: a separated bike facility with HMAC pavement may aid in will aid in delineating the surface from the walkable and drivable surface and may allow for a smoother riding surface 	
3.	Presented a draft access management plan between west of Norfleet Street and east of Biway Street TxDOT In-Meeting Input: Driveway modifications and access management will need to be completed with TxDOT ROW agent and during future PS&E process TxDOT ROW agent can provide input for small section of driveway modifications shown during the project meeting Presented an alternative intersection alignment at Roberts Cut Off Road	FNI
4.	TxDOT In-Meeting Input: TxDOT In-Meeting Input: This intersection is within the TxDOT study area of the IH 820 and SH 199 interchange, whose design contract is under negotiation Design Team Post-Meeting Input: NCTCOG will assist TxDOT in the coordination of the SH 199 Corridor Master Plan and the IH 820 interchange project	FNI
5.	Requested input for the payment for enhanced sidewalk and streetscape improvements TxDOT In-Meeting Input: • At this time of the meeting, John Cordary and Minh Tran had to leave the team meeting for another meeting and were identified as the best individuals to answer this question Design Team Post-Meeting Input: • Team will request input from John Cordary and Minh Tran through e-mail and in-person stakeholder meetings	FNI
6.	Presented proposed temporary and permanent easements for general construction and future access in 120' ROW section TxDOT In-Meeting Input: Drainage behind the retaining wall will need to be addressed during the PS&E process In areas where ROW or easement acquisition is challenging, median width can be reduced to 4' face-to-face Minimum access easement width of 10' is required next to the retaining wall Roadway should not be superelevated to discourage motorists to travel at a higher rate of speed and to align the drainage structures on the outside edge of the roadway When appropriate heights are encountered, pedestrian rails should be included on the top of the retaining walls for safety purposes Design Team Post-Meeting Input: To plan for drainage structures behind retaining walls and for drilled shaft structures, the face of the retaining walls should be planned to be a minimum of 4' from the right-of-way To resolve easement issues, the design team will explore the alternative of narrowing the median width and shifting the roadway alignment away from the Rockwood Golf Course. These alternatives will aid in the future environmental process.	FNI

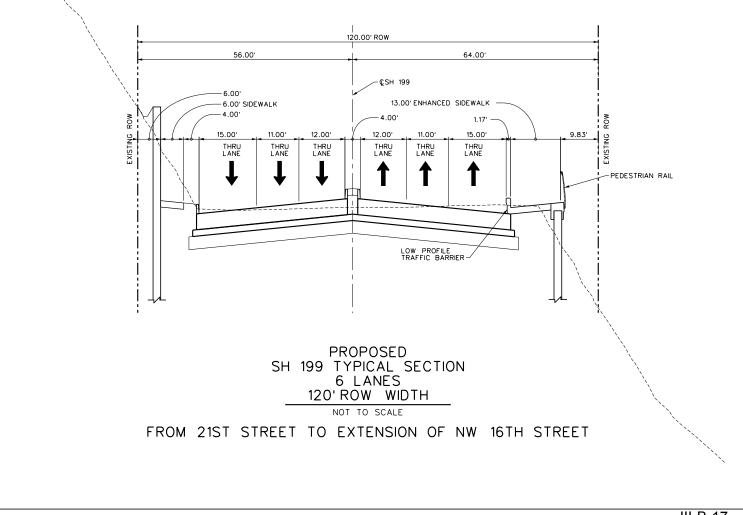
ITEM	DESCRIPTION	PRESENTER
	 Rockwood Golf Course is a City of Fort Worth Municipal Golf Course and is considered a recreational facility Retaining wall on the north side of SH 199 (north of University Drive intersection) is a contributing element to the Grand Avenue Historic District (registered on the National Register of Historic Places) 	
7.	Reviewed progress of memorandum to document the decision to construct a four-lane roadway section on SH 199 (between University Drive and Belknap Street).	NCTCOG

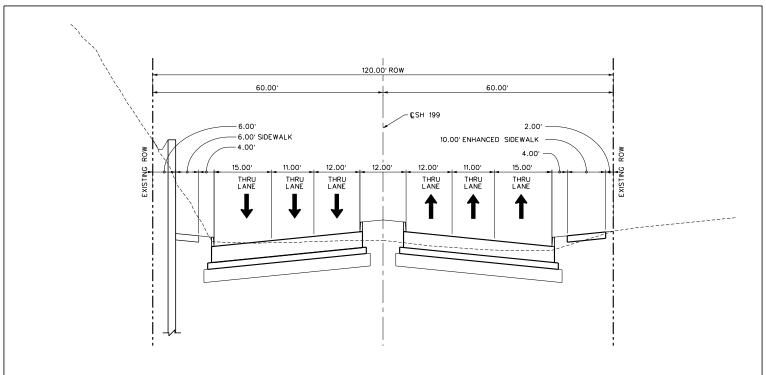
ACTION ITEMS								
WHAT	WHO	WHEN	STATUS					
Send TRVA traffic study	FNI	3/2017	In Progress					
2. Send Miovision traffic counts for SH 199 to TxDOT	FNI	1/25/2017	Completed					
3. Provide updated corridor typical sections (120' ROW and 150' ROW) with in-meeting recommendations	FNI	2/24/2017	Completed					
4. Provide exhibit of draft access management plan between west of Norfleet Street and east of Biway Street for TxDOT ROW agent to review and provide driveway location input	FNI	2/24/2017	Completed					
Coordinate with TxDOT public involvement team	NCTCOG	Prior to Community Meeting No. 2	In Progress					
6. Review if Land and Water Conservation Funds were used to improve or acquire land (after opening in 1938) for Rockwood Golf Course	FNI	3/2017	In Progress					



PROPOSED SH 199 TYPICAL SECTION 6 LANES 150' ROW WIDTH NOT TO SCALE

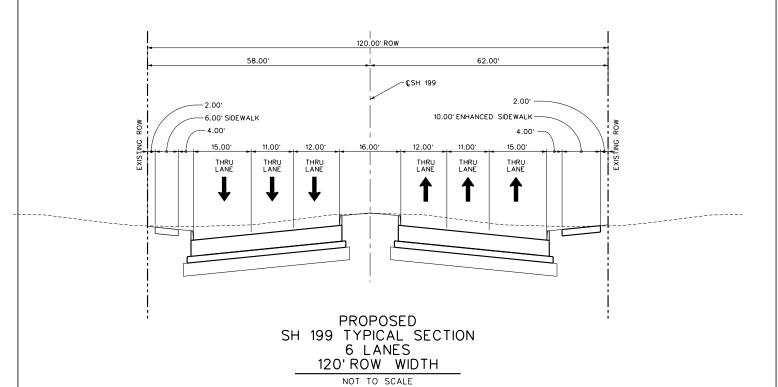
FROM IH-820 TO 21ST STREET



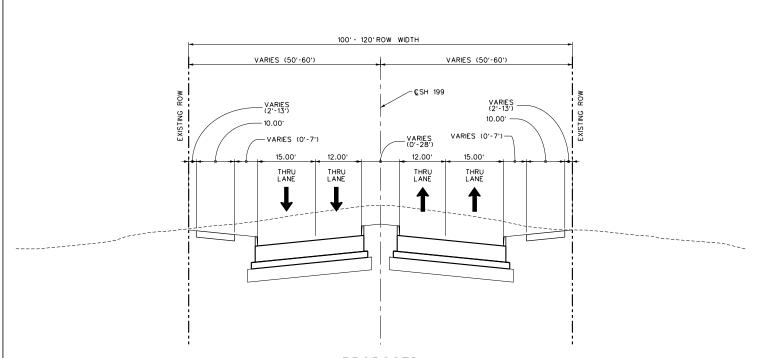


PROPOSED
SH 199 TYPICAL SECTION
6 LANES
120' ROW WIDTH
NOT TO SCALE

FROM EXTENSION OF NW 16TH STREET TO APPROACH TO UNIVERSITY DRIVE

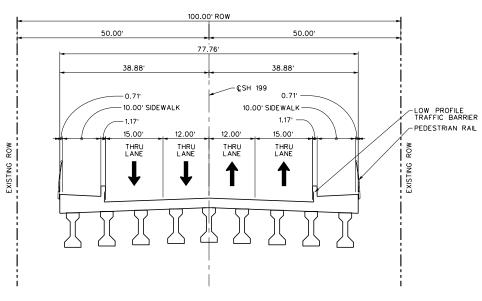


FROM APPROACH TO UNIVERSITY DRIVE TO UNIVERSITY DRIVE INTERSECTION



PROPOSED
SH 199 TYPICAL SECTION
4 LANES
100'-120' ROW WIDTH
NOT TO SCALE

FROM UNIVERSITY DRIVE INTERSECTION TO BRIDGE AT WEST FORK TRINITY RIVER



PROPOSED
SH 199 TYPICAL SECTION
4 LANES
100' ROW WIDTH
NOT TO SCALE

FROM BRIDGE AT WEST FORK TRINITY RIVER TO PANTER ISLAND LIMITS OF CONSTRUCTION

This Page Intentionally Left Blank.

State Highway 199 Corridor Master Plan

From IH 820 to Belknap Street

City of Fort Worth Pedestrian and Bicycle Advisory Commission February 23, 2017 March 29, 2017 Technical Memorandum

Submittal Date:

May 15, 2017

Prepared For:

North Central Texas Council of Governments

Prepared By:

Freese and Nichols, Inc. 4055 International Plaza, Suite 200 Fort Worth, Texas 76109 817-735-7300 Texas Registered Engineering Firm F-2144



1.0 CITY OF FORT WORTH PEDESTRIAN AND BICYCLE ADVISORY COMMISSION

The consultant team and North Central Texas Council of Governments (NCTCOG) staff continued to gather stakeholder feedback by attending, presenting, and facilitating a workshop to the City of Fort Worth Pedestrian and Bicycle Advisory Commission (FW PABAC). The FW PABAC is a nine-member Commission that was created by Ordinance No. 21707-03-2015, which was adopted on March 23, 2015, by the Fort Worth City Council. This Commission was established to offer recommendations to the City Manager, City Plan Commission, and the City Council concerning pedestrian and bicycle plans, policies, programs, and projects to advance the environment for non-motorized travelers within the City of Fort Worth. To garner the necessary feedback, the consultant team and NCTCOG presented at two separate FW PABAC meetings at the Tarrant Regional Water District Conference Room at 6:00 PM at 800 East Northside Drive in Fort Worth, Texas.

1.0.1 February 23, 2017 Meeting

The first meeting with FW PABAC was on February 23, 2017. Sandy Wesch and Kevin Kokes, NCTCOG representatives, presented an introduction to the State Highway (SH) 199 Corridor Master Plan, an assessment of the existing conditions, preliminary roadway recommendations, options for pedestrian and bicycle accommodations, and solicited input. NCTCOG staff specifically asked the FW PABAC for input regarding preferred bicycle and pedestrian facility type, connectivity opportunities, and status of improvements within or near the study area.

In response to the questions posed by NCTCOG, the Commission emphasized the need to protect vulnerable users within the right-of-way. Commission members requested that Fort Worth Transportation Authority (FWTA) bus stops be emphasized and available to the traveling public, traffic signal technologies be implemented for pedestrians and cyclists, and access management strategies be considered to better define the space between the edge of the road and the right-of-way. Due to a high level of interest from the Commission and an agenda of other topics that needed to be addressed, the FW PABAC requested a separate SH 199 workshop at a future time. NCTCOG and the consultant team agreed that this would be the best approach and that a future meeting would be setup.

1.0.2 March 29, 2017 Meeting

Per the request of the FW PABAC, NCTCOG and the consultant team met on March 29, 2017, to conduct a workshop regarding the pedestrian and bicycle improvements within the SH 199 Corridor Master Plan study area. To begin the workshop, NCTCOG and the consultant team presented an overview of the project scope and the existing conditions. When describing the existing conditions, the consultant team reviewed the planned improvements within the Panther Island area, available pedestrian and bicycle user data, and existing driveway widths. The consultant team then reviewed the access management opportunities and preliminary cross sections within the corridor. Finally, NCTCOG presented the general recommendations of a ten-foot enhanced sidewalk on the southern side and a six-foot sidewalk on the northern side of SH 199, from Interstate Highway (IH) 820 to University Drive, and ten-foot enhanced sidewalks on the northern side and the southern side of SH 199, from University Drive to Belknap Street, to the Commission. NCTCOG noted that the ten-foot enhanced sidewalk was recommended on the southern side due to the lower number of driveways versus the northern side. It was noted that the ten-foot enhanced sidewalk, from IH 820 to Ohio Garden Road, would be placed in a location where a future six-foot widening would be possible.

After the brief presentation, the FW PABAC was asked to provide feedback regarding connectivity and linkage opportunities. A summary of the received feedback is as follows:

- Review opportunity to connect SH 199 pedestrian and bicycle improvements to the Trinity River Trail along Ohio Garden Road to Isbell Road intersection and the bridge across the West Fork of the Trinity River
- Preference for pedestrian and bicycle accommodations to be attractive for all user types
- Include a center yellow stripe on the ten-foot enhanced sidewalk
- Include signage and/or enhanced pavements at driveway or street crossings
- Provide ten-foot enhanced sidewalks on both sides of the roadway, reduce the outside lane width from 15 feet to 12 feet, and introduce speed reduction measures
- For safety and comfort purposes, provide lighting for both the roadway and the sidewalk
- Where appropriate, provide trees on both sides of the roadway

On March 31, 2017, the FW PABAC provided a letter of support and recommendations for the SH 199 Corridor Master Plan.

2.0 ATTACHMENTS

- A. Meeting Agenda February 23, 2017
- B. PowerPoint Presentation February 23, 2017
- C. Meeting Agenda March 29, 2017
- D. PowerPoint Presentation March 29, 2017
- E. City of Fort Worth PABAC SH 199 Support and Recommendations

Submittal Date: May 15, 2017

This Page Intentionally Left Blank.

Attachment A

Meeting Agenda - February 23, 2017



PEDESTRIAN AND BICYCLE ADVISORY COMMISSION AGENDA

Thursday February 23rd, 2017, 6:00 PM Tarrant Regional Water District, Conference Room 800 E Northside Drive Fort Worth, Texas 76102

Members

Jason Lamers (Chair, Place 1) Mark Espinosa, Jr. (Place 2) Adelaide Leavens (Place 3)

Kyle Jensen (Place 4)
Ben Robertson (Place 5)
David Hill (Place 6)

Michael O'Brien (Place 7)
Ben Watson (Place 8)
Amy Buresh (Place 9)

Jeremy Williams, Staff Liaison Doug Black, Staff Legal

- I. Call to Order
- II. Approval of Meeting Minutes for December 8th, 2016
- III. Announcements by Commissioners and Staff
- IV. Presentation Regarding the SH 199 Corridor Master Plan Sandy Wesch and Kevin Kokes, North Central Texas Council of Governments (NCTCOG)
- V. Bicycle and Pedestrian Crash Data Amanda Robbins, Fort Worth Safe Communities Coalition, and Kevin Kokes, NCTCOG
- VI. Tarrant Regional Water District (TRWD) Interactive Map Rachel Navejar Phillips, TRWD
- VII. Citizen Presentations
- VIII. Request for Future Agenda Items
- IX. Adjourn

ASSISTANCE AT THE PUBLIC MEETING:


This facility is wheelchair accessible. Persons with disabilities who plan to attend this meeting and who may need accommodations, auxiliary aids, or services such as interpreters, readers, or large print are requested to contact the City's ADA Coordinator at (817) 392-8552 or e-mail ADA@FortWorthTexas.gov at least 48 hours prior to the meeting so that appropriate arrangements can be made. If the City does not receive notification at least 48 hours prior to the meeting, the City will make a reasonable attempt to provide the necessary accommodations upon request.

I, the undersigned authority do hereby certify that this Notice of Meeting was posted on the City of Fort Worth official website and official bulletin board, places convenient and readily accessible to the general public at all times and said Notice was posted on the following date and time **Friday**, **February 17, 2017 at 5:00 p.m.** and remained so posted continuously for at least 72 hours preceding the scheduled time of said meeting.

City Secretary for the City of Fort Worth, Texas

Attachment B

PowerPoint Presentation - February 23, 2017



- Overview of the Study
- Assessment of Existing Conditions
- Preliminary Roadway Recommendations
- Options for Pedestrians and Bicycles
- Next Steps





Some Comments from Elected Officials and Staff

What is Great?

- Historical context of the corridor
- Parks in the area
- Adjacent neighborhoods
- Vistas and views
- Redevelopment opportunities

What are the Challenges?

- Drainage
- Number and size of driveways
- Speed
- Traffic volumes
- Pedestrian access
- Making the corridor attractive to businesses

What are the Opportunities?

- Right-of-way width
- Increase pedestrian/bike connectivity to parks and trails
- Consider a park and ride near IH 820
- More mixed-use development



Study Purpose and Goals

Provide a basis for the future design of the roadway and develop a phased approach for making improvements to SH 199

Goals:

- Evaluate alternatives to maintain the flow of traffic through the corridor
- Provide transportation options for all modes
- Improve drainage
- Provide economic development opportunities



SH 199 Corridor Master Plan

Recommended Number of Lanes Based on 2040 Traffic

- 6 lanes from IH 820 to University Dr/Northside Dr
- 4 lanes from University Dr/Northside Dr to Belknap St

VPD = vehicles per day

- ¹ 2016 Average Daily Traffic (ADT) Based on Traffic Counts Taken in April
- ² Projected 2027 and 2040 Traffic Volumes Based on NCTCOG *Mobility 2040*





Pedestrian and Bicycle Considerations for SH 199

Challenges

- High traffic volumes
- High speeds
- Numerous driveways
- Topography
- High crash rate (2010 to 2014)
 - o 1,191 vehicle crashes with 9 fatalities
 - 18 pedestrian related crashes with 3 fatalities
 - 3 bicycle related crashes with 0 fatalities

Opportunities

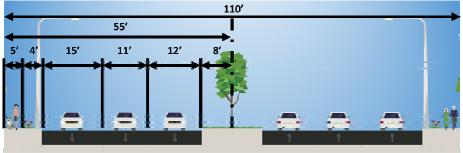
- Full roadway reconstruction
- One of the highest ridership routes for the FWTA
- Potential for connections to regional trail systems



SH 199 Corridor Master Plan

Bicycle and Pedestrian Accommodations – TxDOT Minimum Standards

	Pedestrian	Bicycle
TxDOT Minimum	• 5-foot sidewalk on each side set 4-	Wide curb lane for shared use or striped
	foot behind the curb	bike lane
	ADA Ramping	



North Central Texas Council of Governments

Typical Roadway Standards – Urban Arterial

	Existing		Desirable Standards		Minimum Standards	
Location	Right-of- Way Width	Proposed Number of Lanes	Roadway Section Width	Remaining Right-of- Way ³	Roadway Section Width	Remaining Right-of- Way ³
IH 820 to 21st St	150'	6	118′	32'	110′	40′
21 st St to University Dr	120′	6	118′	2′	110′	10'
University Dr to West Fork Trinity River	120′	4	94'	26'	88'	32'

Note 3: Any retaining walls, utilities and construction/maintenance easements would need to be accommodated in the remaining right-of-way



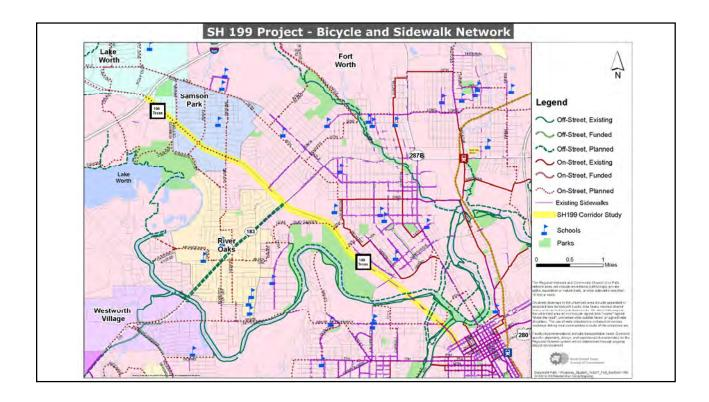
SH 199 Corridor Master Plan

Potential Bicycle and Pedestrian Accommodations along SH 199 – Enhanced⁴

	Pedestrian	Bicycle
TxDOT Minimum	5-foot sidewalk on each side set 4- foot behind the curbADA ramping	Wide curb lane for shared use or striped bike lane
Potential Enhancements ⁴	Wider sidewalksSidepathWider buffer between street and sidewalk	On-street buffered bike lane Sidepath

Note 4: Some enhancements (e.g., sidepath) would require funding by local governments and could be phased (built later) if accommodated in the ultimate design





Questions

Bicycle

- On street vs. off street bicycle facility
- Connectivity
- Status (e.g., funding, schedule) of other proposed on-street and off-street improvements

Pedestrian

- Coordination with transit
- Connectivity



Next Steps

Evaluate Public Input

Develop Conceptual Design and Costs

Hold Additional Stakeholder Meetings

Hold Community Meeting in Early 2017

Finalize Recommendations and Final Report by July 2017



SH 199 Corridor Master Plan

Contacts

Sandy Wesch, P.E., AICP swesch@nctcog.org

817.704.5632

Kevin Kokes, AICP

kkokes@nctcog.org 817.695.9275



Attachment C

Meeting Agenda - March 29, 2017



PEDESTRIAN AND BICYCLE ADVISORY COMMISSION STATE HIGHWAY 199 WORKSHOP AGENDA

Wednesday, March 29th, 2017, 6:00 PM
Tarrant Regional Water District, Conference Room
800 E Northside Drive
Fort Worth, Texas 76102

Members

Jason Lamers (Chair, Place 1) Mark Espinosa, Jr. (Place 2) Adelaide Leavens (Place 3) Kyle Jensen (Place 4) Ben Robertson (Place 5) David Hill (Place 6) Michael O'Brien (Place 7) Ben Watson (Place 8) Amy Buresh (Place 9)

Jeremy Williams, Staff Liaison Doug Black, Staff Legal

- I. Call to Order
- II. Presentation Regarding the SH 199 Corridor Master Plan Sandy Wesch and Kevin Kokes, North Central Texas Council of Governments (NCTCOG)
- III. Workshop commission will lead a discussion regarding appropriate pedestrian and bicycle infrastructure for the SH 199 corridor, and recommend preferred design characteristics.
- IV. Adjourn

ASSISTANCE AT THE PUBLIC MEETING:


This facility is wheelchair accessible. Persons with disabilities who plan to attend this meeting and who may need accommodations, auxiliary aids, or services such as interpreters, readers, or large print are requested to contact the City's ADA Coordinator at (817) 392-8552 or e-mail ADA@FortWorthTexas.gov at least 48 hours prior to the meeting so that appropriate arrangements can be made. If the City does not receive notification at least 48 hours prior to the meeting, the City will make a reasonable attempt to provide the necessary accommodations upon request.

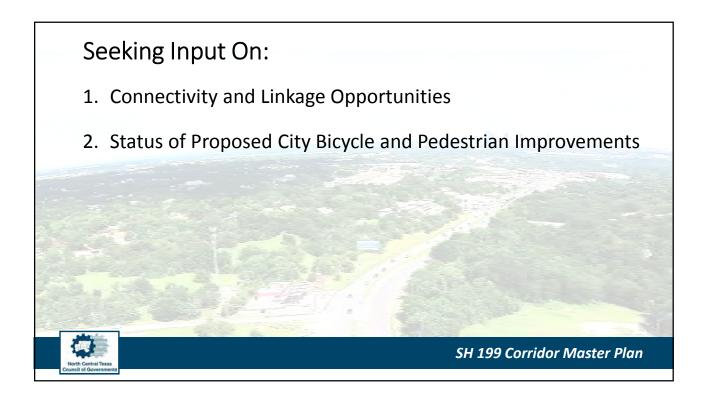
I, the undersigned authority do hereby certify that this Notice of Meeting was posted on the City of Fort Worth official website and official bulletin board, places convenient and readily accessible to the general public at all times and said Notice was posted on the following date and time <u>Friday</u>, **March 24, 2017 at 5:00 p.m.** and remained so posted continuously for at least 72 hours preceding the scheduled time of said meeting.

City Secretary for the City of Fort Worth, Texas

Attachment D

PowerPoint Presentation - March 29, 2017





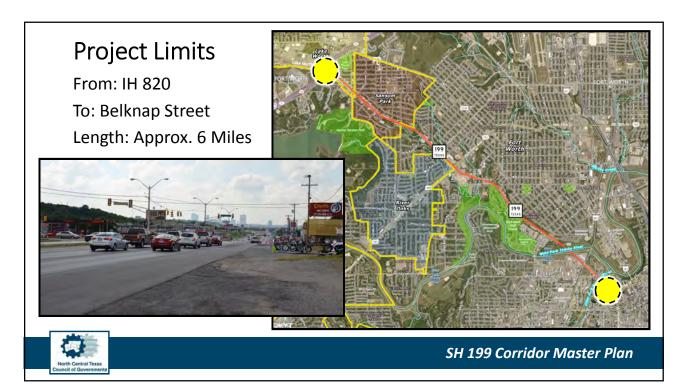
Purpose and Goals

Provide a basis for the future design of the roadway and develop a phased approach for making improvements to SH 199

Goals:

- · Evaluate alternatives to maintain the flow of traffic through the corridor
- Provide transportation options for all modes
- · Improve local drainage
- Provide economic development opportunities





Pedestrian and Bicycle Considerations for SH 199

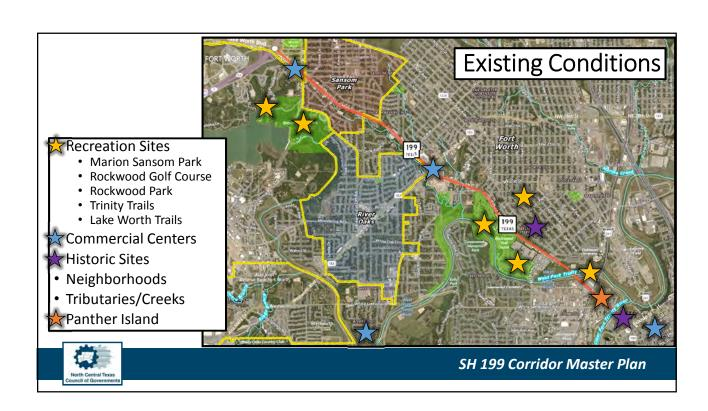
Challenges

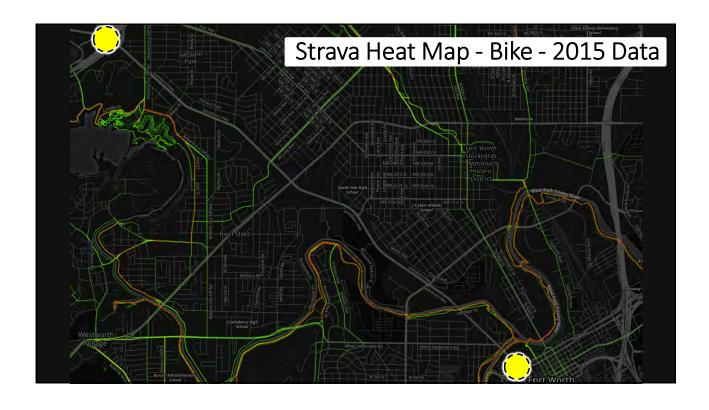
- High traffic volumes (> 50,000 VPD)
- High speeds (45 MPH)
- Numerous driveways
- Topography
- High crash rate (2010 to 2014)
 - o 1,191 vehicle crashes with 9 fatalities
 - 18 pedestrian related crashes with 3 fatalities
 - 3 bicycle related crashes with 0 fatalities

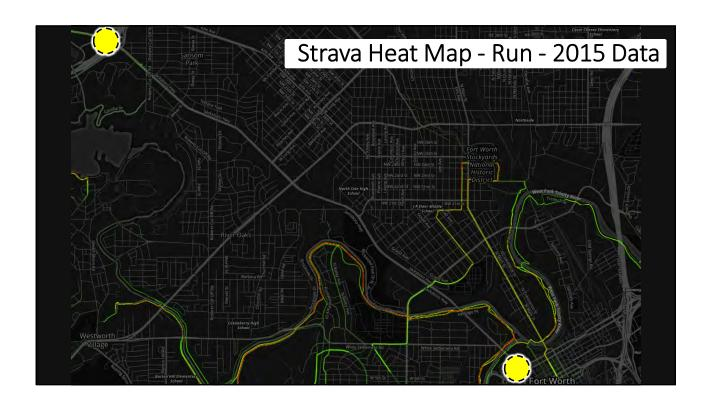
Opportunities

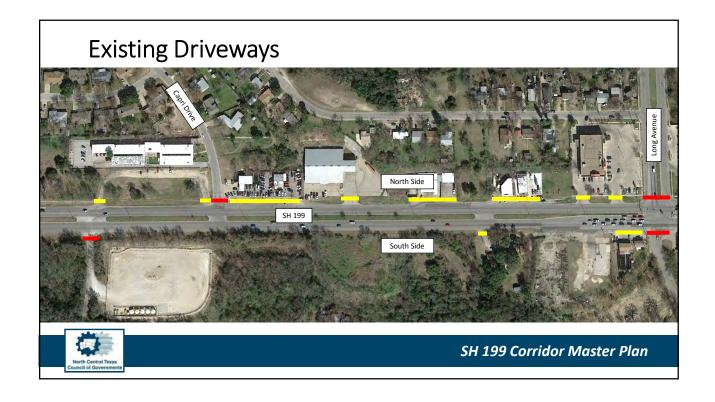
- Full roadway reconstruction
- One of the highest ridership routes for the FWTA
- Potential for connections to regional trail systems

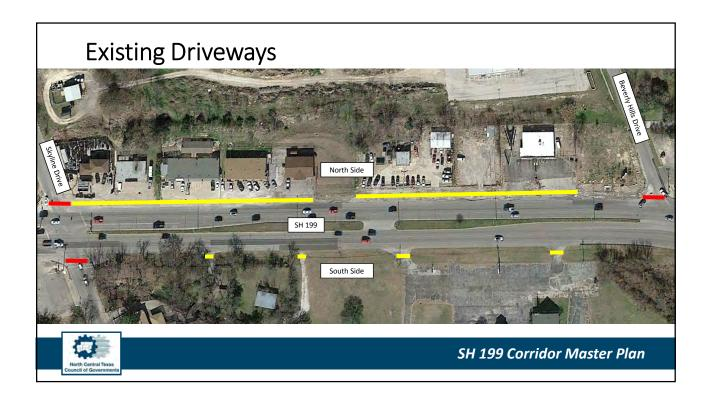


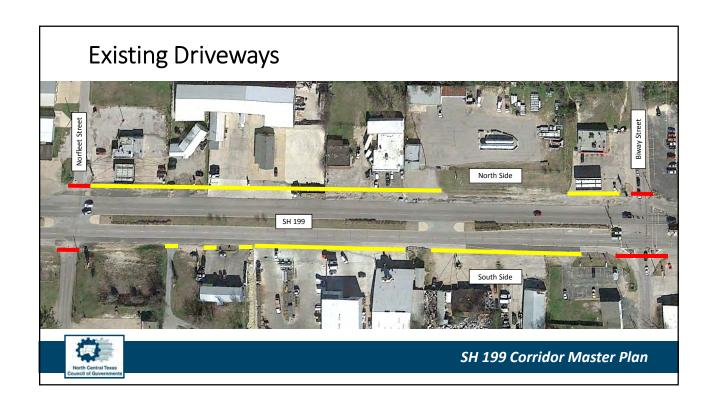












Existing Driveways

	Driveway Length (feet)	Number of Driveways	Cross Street Length (feet)	Number of Cross Streets
North Side	9,470	117	1,125	31
South Side	7,465	93	1,190	21
Total	16,935	210	2,315	52

Existing Conditions

- > 20% Driveways on North Side
- Average Driveway Length > 80 feet
- North Side Average Driveway Every 270 feet
- South Side Average Driveway Every 340 feet

Proposed Conditions

- Average Driveway Length = 30 feet
- Reduce Driveway Widths By > 60%
- North Side Driveway Length = 3,510 feet
- South Side Driveway Length = 2,790 feet



SH 199 Corridor Master Plan

Corridor Cross Sections

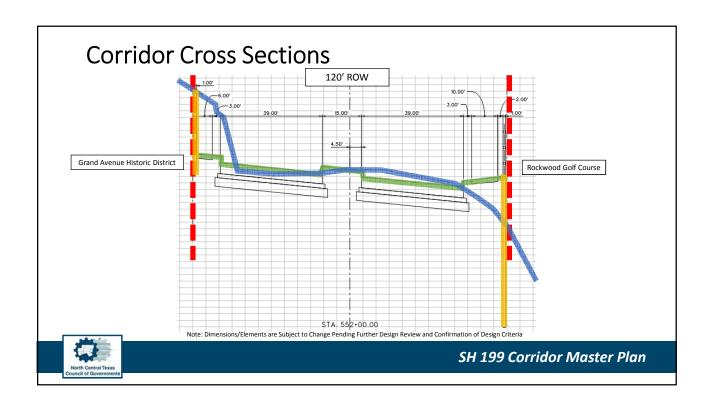


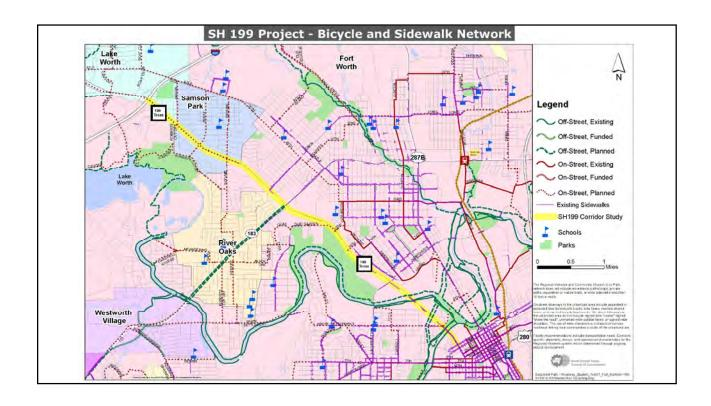


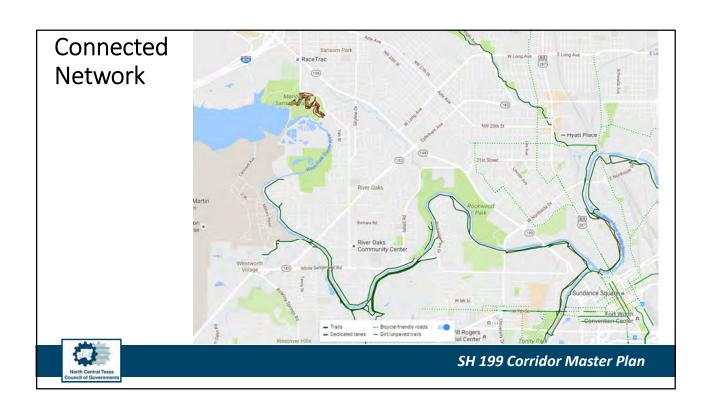
Corridor Cross Sections

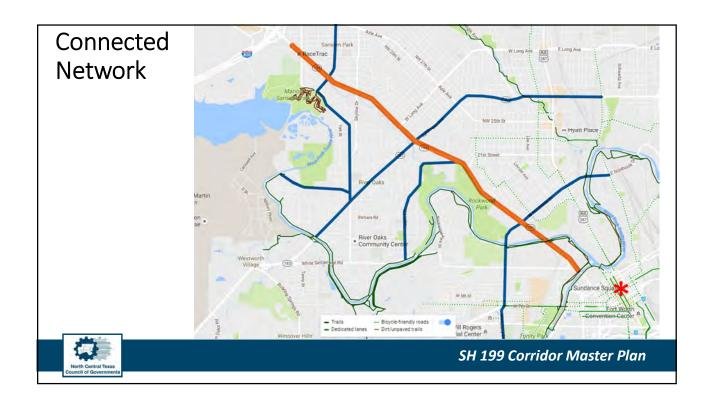




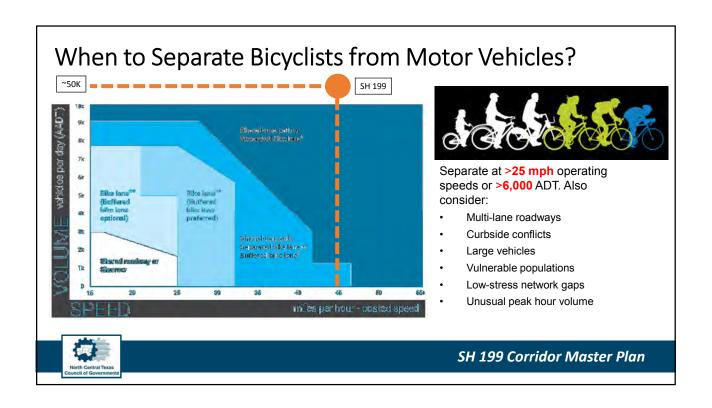


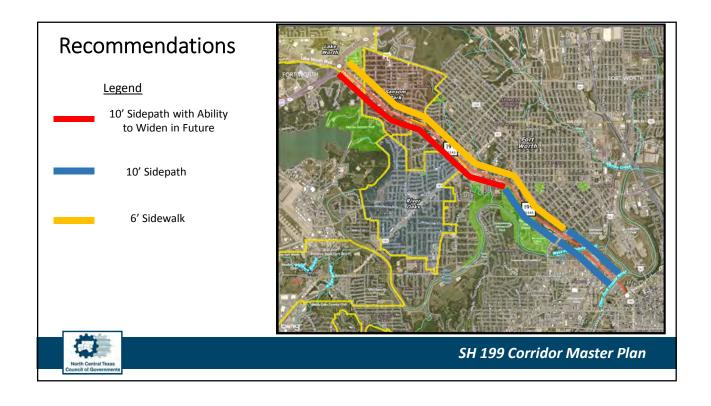


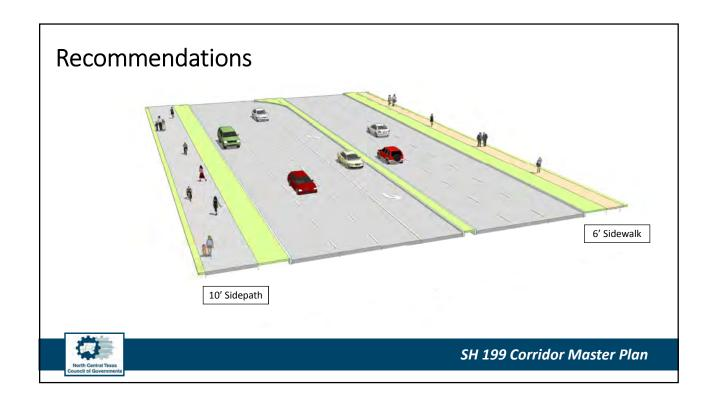


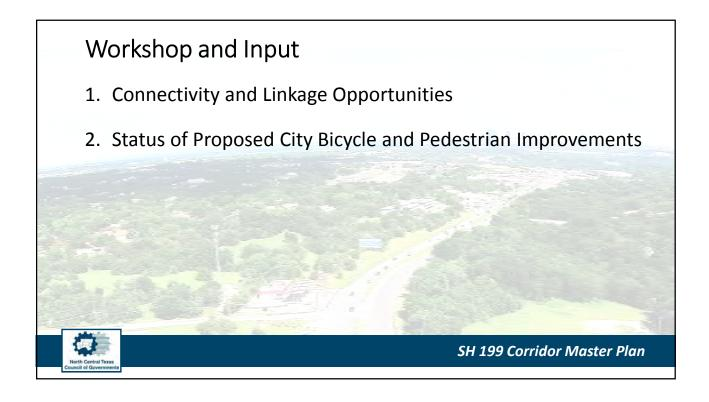












Contacts

Sandy Wesch, P.E., AICP <u>swesch@nctcog.org</u> 817.704.5632

Karla Weaver, AICP kweaver@nctcog.org 817.608.2376

Kevin Kokes, AICP kkokes@nctcog.org 817.695.9275 Todd Buckingham, P.E., ENV SP todd.Buckingham@freese.com 817.735.7517

Ashley Haire, Ph.D., P.E. ahaire@tooledesign.com 720.204.7061 x183



Attachment E

City of Fort Worth PABAC – SH 199 Support and Recommendations



TO:

North Central Texas Council of Governments

FROM:

Fort Worth Pedestrian and Bicycle Advisory Commission

DATE:

March 31, 2017

SUBJECT:

State Highway 199 Corridor Master Plan

The North Central Texas Council of Governments (NCTCOG), represented by Ms. Sandy Wesch and Mr. Kevin Kokes, has twice addressed the City of Fort Worth's Pedestrian and Bicycle Advisory Commission regarding their efforts to include bicycle and pedestrian improvements within the State Highway 199 (SH 199) Corridor Master Plan. After their first address (February 23, 2017), the Commission requested that NCTCOG return for a workshop to further discuss appropriate pedestrian and bicycle infrastructure for the SH199 corridor and to recommend preferred design characteristics. At the workshop (March 29, 2017), Ms. Wesch updated the commission on their refined plans with the assistance of Mr. Todd Buckingham of Freese and Nichols. These plans included a 10-foot wide enhanced sidewalk along the southern side of SH199 for the length of the corridor plan. These plans also included a 6-foot wide sidewalk along the northern side of SH 199 from IH-820 to University Drive.

On March 29, the Pedestrian and Bicycle Advisory Commission voted in support of the proposed plans presented by NCTCOG with the following additional recommendations:

- 1.) The 10-foot enhanced sidewalks should include center striping.
- 2.) Driveway/street crossings of the 10-foot enhanced sidewalks should include signage and/or colored pavements to alert drivers of crossing bicyclists and pedestrians, and the same should be implemented for the 6-foot sidewalk, where appropriate. Furthermore, the Commission would appreciate the opportunity to provide input on the design and location of such safety features.
- 3.) The Commission would prefer a 10-foot enhanced sidewalk on both sides of the roadway. Outside lanes should be reduced to 12 feet to allow for a 10-foot enhanced sidewalk on the north side of the roadway, to decrease the crossing distance for pedestrians, and to decrease the speed of vehicle traffic.
- 4.) Pedestrian-oriented lighting should be included on both sides of the corridor.
- 5.) The Commission would support the addition of trees along both sides of the roadway, where appropriate, to provide shade without limiting driver's sight distance.

The Commission appreciates NCTCOG's partnership on this important project, and we look forward to continue working closely with the NCTCOG team throughout this process. Please Contact Jeremy Williams at 817-392-2536 of Jeremy.williams@fortworthtexas.gov for further coordination.

Sincerely.

Jason Lamers, Chair

Pedes rian and Bicycle Advisory Commission

State Highway 199 Corridor Master Plan

From IH 820 to Belknap Street

TRWD and USACE Coordination Meeting June 29, 2017 Technical Memorandum

Submittal Date:

August 18, 2017

Prepared For:

North Central Texas Council of Governments

Prepared By:

Freese and Nichols, Inc.
4055 International Plaza, Suite 200
Fort Worth, Texas 76109
817-735-7300
Texas Registered Engineering Firm F-2144



1.0 TRWD AND USACE COORDINATION MEETING

North Texas Council of Governments (NCTCOG) and the project team met with Tarrant Regional Water District (TRWD) and United States Army Corps of Engineers (USACE) on June 29, 2017, at 9:00 a.m. to review the State Highway (SH) 199 crossing of the West Fork of the Trinity River and the eastern flood-control levee. The project team presented two bridge alternatives at the West Fork of the Trinity River and asked for stakeholder input on these alternatives. The presented bridge alternatives included an at-grade crossing (see Exhibit 1) and a 15-foot grade separated crossing (see Exhibit 2) of the eastern levee of the Trinity River. The eastern construction limits of the SH 199 project are considered to be approximately 500 feet east of the eastern levee of the Trinity River. During the project meeting, TRWD and USACE provided the following input:

- A third bridge alternative should be considered and should include a clearance of seven and a half feet above the top of the flood-control levee (see Exhibit 3).
- A flood wall will be required with the construction of a bridge at-grade with the top of the levee on the east side of the West Fork of the Trinity River.
- Cable matting and articulated concrete should be planned within the banks of the Trinity River.
- Demolition of existing bridge should be planned to occur in pieces to allow as much continued vehicular traffic across the bridge as possible.
- Water quality in vicinity to the Trinity River is important to TRWD and USACE. The design and construction of the SH 199 project will need to follow the regional water quality criteria (see Attachment A).
- Closure of the Trinity Trails, which are along the southern levee of the West Fork of the Trinity River, will not be allowed between 5:00 a.m. and 10:00 p.m.
- The existing Trinity Trail below the West Fork of the Trinity River bridge is 11 feet wide.
- Environmental and hydraulic coordination will be required with the design and the construction of the bridge at the West Fork of the Trinity River.
- Meeting attendees requested that future design project coordination meetings occur as the project progresses.

The following individuals attended the project meeting:

TRWD

- Woody Frossard
- Harlan Karbs
- Dean Kuhn
- Dorota Koterba
- Louie Verreault

USACE

- David Little
- Michael Danella
- Michael Gilbert

NCTCOG

- Sandy Wesch
- Nathan Drozd

Freese and Nichols, Inc.

Todd Buckingham

2.0 EXHIBITS

- 1. Conceptual Bridge Profile and Layout At-Grade Crossing of Levee
- 2. Conceptual Bridge Profile and Layout 15' Clearance of Levee
- 3. Conceptual Bridge Profile and Layout 7.5' Clearance of Levee

3.0 ATTACHMENTS

A. Stormwater Pollutant Control within Fort Worth Floodway

This Page Intentionally Left Blank.

Exhibit 1

Conceptual Bridge Profile and Layout - At-Grade Crossing of Levee

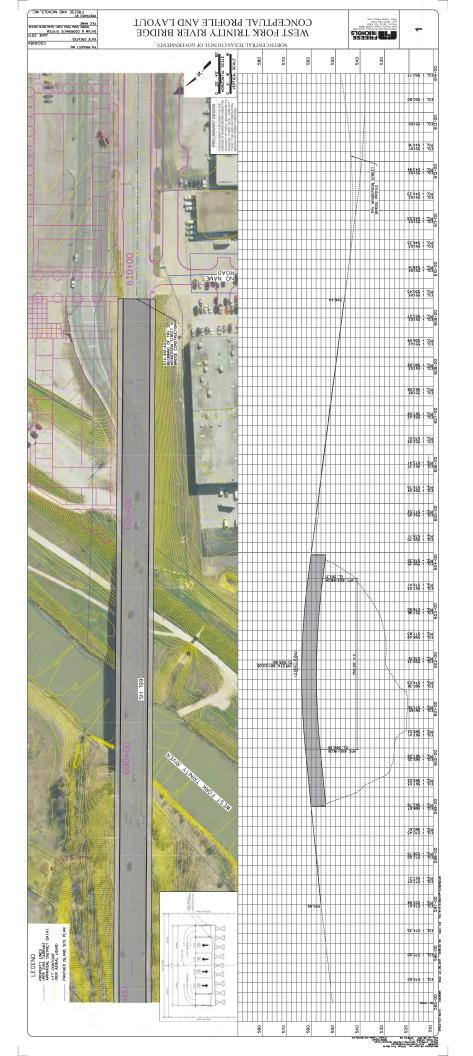


Exhibit 2

Conceptual Bridge Profile and Layout - 15' Clearance of Levee

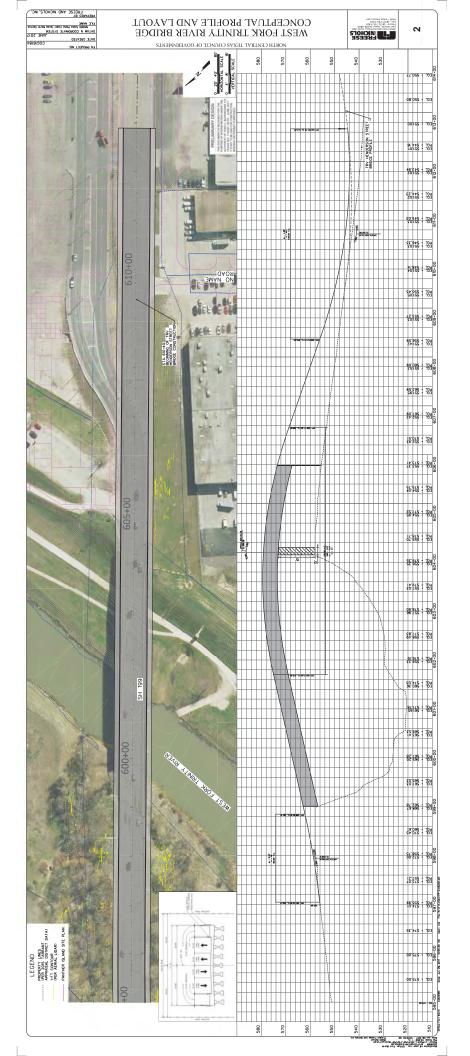



Exhibit 3

Conceptual Bridge Profile and Layout - 7.5' Clearance of Levee



Attachment A

Stormwater Pollutant Control within Fort Worth Floodway

Stormwater Pollutant Control

- SCOPE: The following sections apply to all areas of new development or significant redevelopment on sites that are within or that discharge directly to the Fort Worth Floodway (defined as "Floodway" in Article I of the General Ordinance of the Tarrant Regional Water District).
 - Applicants are required, through the use of on-site measures, to control trash and floatable material; suspended solids; nutrients and bacteria, discharged from the site.
- 2. PRACTICES: Proposed stormwater treatment shall:
 - i. Treat the Water Quality Capture Volume (WQC_v) as defined in the Development Review Tool (DRT), using calculation methods in the DRT;
- 3. DOCUMENTATION: The following must be submitted and approved by TRWD. The Developer should submit preliminary construction plans that are prepared by a Texas Professional Registered Engineer and shall include:
 - i. Plans, specifications, and description of stormwater controls and practices;
 - ii. Site map depicting
 - 1. site/watershed area with existing, proposed and ultimate impervious and pervious area,
 - 2. existing and proposed stormwater infrastructure and the areas to which they apply, and
 - 3. surface runoff patterns, existing and proposed.
 - iii. Completed "TRWD Stormwater Quality Site Development Review Tool" (DRT) and other information demonstrating compliance.
 - iv. Inspection and maintenance requirements for all treatment controls and practices; and
 - v. Identification of the owner/operator responsible for installation/implementation, operation, and maintenance of stormwater treatment and control practices. This will include a copy of the signed Facility Maintenance Agreement between the Developer and the City of Fort Worth, if the project is located within the city limits.
 - vi. No construction activities shall commence until the final stormwater system construction plans stamped by a Texas Professional Registered Engineer have been approved by TRWD and an Approval Letter has been received.
- 4. REPORTING: The owner/operator responsible for the stormwater treatment practice(s) on the site shall submit as-builts after the construction and a maintenance report to TRWD on July 1st of each year following the year of installation. Maintenance reports shall include dates and volumes of sediments and floatables removed from treatment practices and will document any source control practices applied on the site.
- 5. VARIANCES: Variance to this criteria will be considered on an individual basis and granted at the discretion of TRWD. Variances will only be considered after completion of the DRT and maximum removal rates have been removed. The Developer shall use a 0.9" rainfall event for calculations pertaining to any device considered under the Variance process.
- 6. OTHER: All discharge pipes that end at a waterbody owned and/ or controlled by the District shall be installed below conservation elevation of the receiving waterbody (normal water surface elevation).

Appendix III-C Community Meeting Summaries

September 2017 III-C-1

•	Community Meeting No. 1, October 24, 2016	III-C-3
•	Community Meeting No. 2, May 31, 2017	III-C-63

September 2017 III-C-2

State Highway 199 Corridor Master Plan

From IH 820 to Belknap Street

Community Meeting No. 1 October 24, 2016 Technical Memorandum

Submittal Date:

May 5, 2017

Prepared For:

North Central Texas Council of Governments

Prepared By:

Freese and Nichols, Inc.
4055 International Plaza, Suite 200
Fort Worth, Texas 76109
817-735-7300
Texas Registered Engineering Firm F-2144



1.0 COMMUNITY MEETING, OCTOBER 24, 2016

The first community meeting was held on October 24, 2016, at River Oaks Community Center at 5300 Blackstone Drive, River Oaks, Texas 76144. The community meeting began at 6:00 P.M. and included a welcome and introduction from Dan Kessler [North Central Texas Council of Governments (NCTCOG)], Sal Espino (Councilmember, City of Fort Worth), Jim Barnett (Mayor, City of Sansom Park), and Walter Bowen (Mayor, City of Lake Worth).

After the welcome and introductions were completed, Sandy Wesch (NCTCOG) presented the limits, purpose, and goals of the SH 199 Corridor Master Plan. Next, Sandy described the comments that elected officials and city staff have provided in stakeholder steering committee meetings leading up to the community meeting. Specifically, Sandy reported on the responses to the questions "What is Great?" "What are Challenges?" and "What are the Opportunities?" Sandy continued by describing the diverse existing conditions within the project study area. The existing 2016, projected 2027, and projected 2040 average daily traffic (ADT) volumes were presented along with the intersection level of service associated with the ADT. After the existing and projected ADTs were presented, Sandy discussed the recommended number of lanes and existing right-of-way conditions within the project limits. Finally, Sandy described the Texas Department of Transportation desirable and minimum design standards and possible options for the remaining right-of-way.

After the brief presentation, the attendees were encouraged to review the project-related maps that were displayed within the meeting room and provide feedback to the consultant team. A summary of the received feedback is as follows:

- Public transportation, pedestrian, and bicycle improvements are recommended
- Include landscaping, shade trees, and well-lit roadway
- Prefer family-friendly and local shops
- · Provide crosswalks for access north and south
- Include public art
- Connect bike paths on SH 199 to the Trinity River Trails
- Provide curb, sidewalk, and access management
- Noise with future improvements and construction impacts are a concern
- Do not prefer pawn shops and car lots, and prefer locally owned business
- SH 199 is a great transportation linkage
- Regional developments will help support economic improvements along SH 199
- While driving along SH 199, view of city skyline is great
- Improvements should embrace historic character of the area
- Signal timing at peak hours and intersection safety needs to be improved

The community meeting included approximately 120 attendees and concluded at 8:00 P.M. During the meeting, attendees showed favor toward the purpose and progress of the SH 199 Corridor Master Plan.

2.0 ATTACHMENTS

- A. Open House Announcement
- B. Sign-In Sheets
- C. Presentation
- D. Community Comments
- E. Displayed Maps

Attachment A

Open House Announcement



The SH 199 corridor (from IH 820 to downtown Fort Worth) was identified as a vital regional transportation facility in *Planning for Livable Military*

Communities, with visionary concepts to balance mobility and accessibility improvements with economic development.

As a next step, a corridor master plan study for SH 199 is being developed to advance these visions into a design. The corridor master plan will use context sensitive solution principles and modern engineering concepts to



recommend phased improvements to increase the livability in the corridor, provide transportation options for different users and improve drainage. The corridor master plan will study many elements such as landscaping and streetscaping, intersection improvements, water runoff and drainage, economic market analysis, parking, bicycle and pedestrian improvements, public transportation and roadway widening.









NCTCOGtrans



MONDAY, OCT. 24, 2016

6 - 8 PM

River Oaks Community Center 5300 Blackstone Drive River Oaks, TX 76114

For special accommodations due to a disability or language translation, contact Jahnae Stout at 817-608-2335 or <u>istout@nctcoq.org</u> at least 72 hours prior to the meeting. Reasonable accommodations will be made. Para ajustes especiales por discapacidad o para interpretación de idiomas, llame al 817-608-2335 o por email: <u>istout@nctcoq.org</u> con 72 horas (mínimo) previas a la junta. Se harán las adaptaciones razonables.



SH 199 CORRIDOR MASTER PLAN OPEN HOUSE

SH 199 CORRIDOR MASTER PLAN

With Brief Presentation at 6:15 pm

OPEN HOUSE

With Brief Presentation at 6:15 pm



with visionary concepts to balance transportation facility in Planning for Livable Military Communities mprovements with economic mobility and accessibility development.

with visionary concepts to balance

mprovements with economic

development.

mobility and accessibility

transportation facility in Planning

for Livable Military Communities,

The SH 199 corridor (from IH 820

to downtown Fort Worth) was

identified as a vital regional

recommend phased improvements elements such as landscaping and visions into a design. The corridor modern engineering concepts to improvements, water runoff and As a next step, a corridor master sensitive solution principles and corridor, provide transportation to increase the livability in the improve drainage. The corridor plan study for SH 199 is being options for different users and developed to advance these master plan will use context master plan will study many streetscaping, intersection

199

88

recommend phased improvements

corridor, provide transportation

to increase the livability in the

199

88

improve drainage. The corridor

master plan will study many

options for different users and

modern engineering concepts to

sensitive solution principles and

master plan will use context

visions into a design. The corridor

As a next step, a corridor master

plan study for SH 199 is being

developed to advance these

820

820

elements such as landscaping and

streetscaping, intersection

improvements, water runoff and

drainage, economic market

analysis, parking, bicycle and pedestrian improvements, public transportation and roadway widening. drainage, economic market

 ■ River Oaks Community Center
 ⑤300 Blackstone Drive, River Oaks, TX 76114 Monday, Oct. 24, 2016












analysis, parking, bicycle and pedestrian improvements, public transportation and roadway widening.

5300 Blackstone Drive, River Oaks, TX 76114 **River Oaks Community Center**



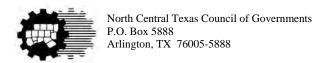














SH 199 CORRIDOR MASTER PLAN OPEN HOUSE

With Brief Presentation at 6:15 pm

Monday, Oct. 24, 2016 6 - 8 pm River Oaks Community Center 5300 Blackstone Drive River Oaks, TX 76114



For special accommodations due to a disability or language translation, contact Jahnae Stout at 817-608-2335 or istout@nctcog.org at least 72 hours prior to the meeting. Reasonable accommodations will be made. Para ajustes especiales por discapacidad o para interpretación de idiomas, llame al 817-608-2335 o por email: istout@nctcog.org con 72 horas (mínimo) previas a la junta. Se harán las adaptaciones razonables.



North Central Texas Council of Governments P.O. Box 5888 Arlington, TX 76005-5888



SH 199 CORRIDOR MASTER PLAN OPEN HOUSE

With Brief Presentation at 6:15 pm

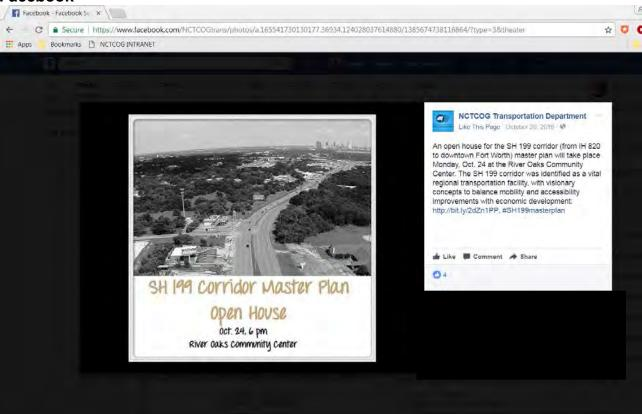
Monday, Oct. 24, 2016 6 - 8 pm River Oaks Community Center 5300 Blackstone Drive River Oaks, TX 76114



For special accommodations due to a disability or language translation, contact Jahnae Stout at 817-608-2335 or jstout@nctcog.org at least 72 hours prior to the meeting. Reasonable accommodations will be made. Para ajustes especiales por discapacidad o para interpretación de idiomas, llame al 817-608-2335 o por email: jstout@nctcog.org con 72 horas (mínimo) previas a la junta. Se harán las adaptaciones razonables.

Social Media Posts

Facebook



Twitter



This Page Intentionally Left Blank.

Attachment B

Sign-In Sheets



PLEASE PRINT CLEARLY Name:	hus Haine	Company/Organizat	ion:
Address: 5/7/7	Tyribals.	Ble.	
til	Dat 5		
City:		State:	Zip: 70//
Email: Sherr	MODANELLZO	May, Con	nt /
How did you hear about us?	Newspaper (Print)	☐ Notice in Mail	☐ Flyer from Library or City Hall
(Check all that apply.)	Newspaper (Online)	☐ NCTCOG Website	E-mail
Check if you <u>DO NOT</u> want	to receive public meeting notices.	Other:	
Name:		Company/Organizat	tion:
Address:			
C:h.:			7:
City:		State:	Zip:
Email:			
How did you hear about us? (Check all that apply.)	□ Newspaper (Print)	☐ Notice in Mail	☐ Flyer from Library or City Hall
	☐ Newspaper (Online)to receive public meeting notices.	☐ NCTCOG Website☐ Other:	E-mail
Name:		Company/Organiza	tion:
Name: Address:		Company/Organiza	tion:
		Company/Organizat	tion:
Address:			
Address: City: Email: How did you hear about us?	☐ Newspaper (Print)		
Address: City: Email:		State:	Zip:
Address: City: Email: How did you hear about us? (Check all that apply.)	☐ Newspaper (Print)	State:	Zip: ☐ Flyer from Library or City Hall
Address: City: Email: How did you hear about us? (Check all that apply.)	☐ Newspaper (Print) ☐ Newspaper (Online)	State: Notice in Mail NCTCOG Website	Zip: ☐ Flyer from Library or City Hall ☐ E-mail
Address: City: Email: How did you hear about us? (Check all that apply.) Check if you DO NOT want	☐ Newspaper (Print) ☐ Newspaper (Online)	State: Notice in Mail NCTCOG Website Other:	Zip: ☐ Flyer from Library or City Hall ☐ E-mail
Address: City: Email: How did you hear about us? (Check all that apply.) Check if you DO NOT want Name:	☐ Newspaper (Print) ☐ Newspaper (Online) t to receive public meeting notices.	State: Notice in Mail NCTCOG Website Other:	Zip: ☐ Flyer from Library or City Hall ☐ E-mail
Address: City: Email: How did you hear about us? (Check all that apply.) Check if you DO NOT want Name: Address:	☐ Newspaper (Print) ☐ Newspaper (Online) t to receive public meeting notices.	State: Notice in Mail NCTCOG Website Other: Company/Organiza	Zip: Flyer from Library or City Hall E-mail tion:
Address: City: Email: How did you hear about us? (Check all that apply.) Check if you DO NOT want Name: Address: City: Email: How did you hear about us?	☐ Newspaper (Print) ☐ Newspaper (Online) t to receive public meeting notices.	State: Notice in Mail NCTCOG Website Other: Company/Organiza	Zip: Flyer from Library or City Hall E-mail tion:
City: Email: How did you hear about us? (Check all that apply.) Check if you DO NOT want Name: Address: City: Email:	☐ Newspaper (Print) ☐ Newspaper (Online) t to receive public meeting notices.	State: Notice in Mail NCTCOG Website Other: Company/Organiza	Zip: Flyer from Library or City Hall E-mail tion:

Name: Mane:	Company/Organizati	ion: ACI Grap
ddress: 1001 Mopac Cir.		
City: Austin	State:	Zip: 78746
Email: Mjansing & aci-groupine	+	
How did you hear about us? Newspaper (Print) Check all that apply.) Check if you DO NOT want to receive public meeting notices.	☐ Notice in Mail☐ NCTCOG Website	☐ Flyer from Library or City Hall ☐ E-mail
Name:	Company/Organizat	tion:
Address:		
City:	State:	Zip:
Email:		
How did you hear about us? Check all that apply.) Newspaper (Print) Newspaper (Online)	☐ Notice in Mail ☐ NCTCOG Website	☐ Flyer from Library or City Hall ☐ E-mail
Check if you <u>DO NOT</u> want to receive public meeting notices	**************************************	
Name:	Company/Organiza	tion:
Address:		
City:	State:	Zip:
Email:		
How did you hear about us? Check all that apply.) Newspaper (Print) Newspaper (Online)	☐ Notice in Mail ☐ NCTCOG Website	☐ Flyer from Library or City Hall☐ E-mail
☐ Check if you <u>DO NOT</u> want to receive public meeting notices	S. Other:	
Name:	Company/Organiza	ation:
Address:		
City:	State:	Zip:
Email:		
How did you hear about us? (Check all that apply.) Newspaper (Print) Newspaper (Online)	☐ Notice in Mail☐ NCTCOG Website	☐ Flyer from Library or City Hal☐ E-mail
☐ Check if you <u>DO NOT</u> want to receive public meeting notice	s. Other:	

Name: Bun fampton		Company/Organizati	ion:
Address: 2900 L	4/4 St		
City: Fart War	th	State:	zip: 76106
Email:		,	
How did you hear about us? (Check all that apply.) Check if you DO NOT want	Newspaper (Print)Newspaper (Online)to receive public meeting notices.	Notice in Mail NCTCOG Website Other:	☐ Flyer from Library or City Hall ☐ E-mail
Name: Jue Ast	7104	Company/Organizat	ion: C; ty of R; yer Oak
Address:			, , , , , ,
City:		State:	Zip:
Email:			
How did you hear about us? (Check all that apply.) Check if you DO NOT want	☐ Newspaper (Print)☐ Newspaper (Online)to receive public meeting notices.	☐ Notice in Mail ☐ NCTCOG Website ☐ Other:	☐ Flyer from Library or City Hall☐ E-mail
Name:		Company/Organiza	tion:
Address:			
City:			
		State:	Zip:
Email:		State:	Zip:
Email: How did you hear about us? (Check all that apply.)	☐ Newspaper (Print)☐ Newspaper (Online)	Notice in Mail NCTCOG Website	Zip: ☐ Flyer from Library or City Hall ☐ E-mail
How did you hear about us? (Check all that apply.)		☐ Notice in Mail	☐ Flyer from Library or City Hall
How did you hear about us? (Check all that apply.)	Newspaper (Online)	☐ Notice in Mail☐ NCTCOG Website	☐ Flyer from Library or City Hall ☐ E-mail
How did you hear about us? (Check all that apply.) Check if you DO NOT want	Newspaper (Online)	Notice in MailNCTCOG WebsiteOther:	☐ Flyer from Library or City Hall ☐ E-mail
How did you hear about us? (Check all that apply.) Check if you DO NOT want Name: Address:	Newspaper (Online)	☐ Notice in Mail ☐ NCTCOG Website ☐ Other: Company/Organiza	☐ Flyer from Library or City Hall ☐ E-mail tion:
How did you hear about us? (Check all that apply.) Check if you DO NOT want Name: Address: City:	Newspaper (Online)	Notice in MailNCTCOG WebsiteOther:	☐ Flyer from Library or City Hall ☐ E-mail
How did you hear about us? (Check all that apply.) Check if you DO NOT want Name: Address: City: Email:	☐ Newspaper (Online) to receive public meeting notices.	☐ Notice in Mail ☐ NCTCOG Website ☐ Other: ☐ Company/Organiza State:	☐ Flyer from Library or City Hall ☐ E-mail tion: Zip:
How did you hear about us? (Check all that apply.) Check if you DO NOT want Name: Address: City: Email: How did you hear about us? (Check all that apply.)	Newspaper (Online)	☐ Notice in Mail ☐ NCTCOG Website ☐ Other: ☐ Company/Organiza State: ☐ Notice in Mail ☐ NCTCOG Website	☐ Flyer from Library or City Hall ☐ E-mail tion:

Monday, Oct. 24, 2016 – 6:00 pm River Oaks Community Center River Oaks, Texas

PLEASE PRINT CLEARLY REECE PETTIGREW Company/Organization: JAGEE PROPERITIES Name: Address: 9600 City: TX 76147 State: Zip: EW Email: agec. co recce C How did you hear about us? Newspaper (Print) Notice in Mail Flyer from Library or City Hall (Check all that apply.) Newspaper (Online) □ NCTCOG Website □ E-mail Check if you DO NOT want to receive public meeting notices. Other: Company/Organization: Nov Name: Address: City: State: Email: WIND @ amar I. com How did you hear about us? Newspaper (Print) Notice in Mail ☐ Flyer from Library or City Hall (Check all that apply.) □ NCTCOG Website Newspaper (Online) Other: NCT Check if you DO NOT want to receive public meeting notices. Name: Company/Organization: Address: City: State: Zip: Email: How did you hear about us? Newspaper (Print) ☐ Notice in Mail Flyer from Library or City Hall (Check all that apply.) Newspaper (Online) □ NCTCOG Website ☐ E-mail Check if you **DO NOT** want to receive public meeting notices. Other: Name: Company/Organization: Address: City: State: Zip: Email: How did you hear about us? □ Newspaper (Print) ☐ Notice in Mail Flyer from Library or City Hall (Check all that apply.) □ Newspaper (Online) □ NCTCOG Website ☐ E-mail Check if you <u>DO NOT</u> want to receive public meeting notices. Other:

Name: Kub and John Lyd	liek Company/Organization: H/FW Realty Pas
Address: 201 Rupert, Suite	101
City: The Wo Da	State: T _X Zip: 76107
Email: Mydickahfucupita	
How did you hear about us? Newspaper (Pri (Check all that apply.) Newspaper (On Check if you DO NOT want to receive public mee	nt)
Name: GLYNDA WATERS	Company/Organization:
Address: M48 HILLSIDE DR.	
City: FT. WORTH	State: Zip: 76114
Email:	
How did you hear about us? ☐ Newspaper (Pri (Check all that apply.) ☐ Newspaper (Or	
Check if you <u>DO NOT</u> want to receive public mee	eting notices.
Name:	Company/Organization:
Name: Address:	Company/Organization:
	Company/Organization: State: Zip:
Address:	
Address: City:	State: Zip: int)
Address: City: Email: How did you hear about us? Newspaper (Prof. (Check all that apply.)	State: Zip: int)
Address: City: Email: How did you hear about us? Newspaper (Procedure Control of the Control	State: Zip: int)
City: Email: How did you hear about us? Newspaper (Procheck all that apply.) Newspaper (Or Check if you DO NOT want to receive public medians.	State: Zip: int)
Address: City: Email: How did you hear about us? Newspaper (Procedure of the control of the	State: Zip: int)
City: Email: How did you hear about us? Newspaper (Procedure of the content of	State: Zip: int)
City: Email: How did you hear about us? Newspaper (Procedure of the content of	State: Zip: int)

Name: URUK	HAWKINS	Company/Organizati	ion: Futt
Address: 801 Cher	ry st.		
	.d		
City: ft. Wort	h	State: 7/	Zip: 76102
Email:			
How did you hear about us? (Check all that apply.)	Newspaper (Print)	Notice in Mail	☐ Flyer from Library or City Hall
	☐ Newspaper (Online)to receive public meeting notices.	☐ NCTCOG Website☐ Other:	E-mail
Name: ALE	ENlen	Company/Organizat	ion: NOS FN TRES
Address:			
City:		State:	Zip:
Email:			
How did you hear about us?	Newspaper (Print)	Notice in Mail	☐ Flyer from Library or City Hall
(Check all that apply.)	Newspaper (Online)	✓ NCTCOG Website	☐ E-mail
Check if you DO NOT want	to receive public meeting notices.	Other:	
Name: CYRTIS L	oftis	Company/Organizat	tion: Tx DoT
- CAKID L	oftis v Loor 820	Company/Organizat	tion: Tx Pol
		Company/Organizat	tion: TX POT
	n Loof 820	Company/Organizat	Zip: 76/33
Address: 750/50	n Loof 820		, , , , , , , , , , , , , , , , , , ,
Address: 7501 St. City: Fort Word! Email: How did you hear about us?	n Loof 820		, , , , , , , , , , , , , , , , , , ,
City: For Work Email: How did you hear about us? (Check all that apply.)	Newspaper (Print) Newspaper (Online)	State: Notice in Mail NCTCOG Website	Zip: 76/33
City: For Work Email: How did you hear about us? (Check all that apply.)	Newspaper (Print)	State: Notice in Mail NCTCOG Website	Zip: 76/33
City: For Work Email: How did you hear about us? (Check all that apply.)	Newspaper (Print) Newspaper (Online)	State: Notice in Mail NCTCOG Website	Zip: 76/33 ☐ Flyer from Library or City Hall ☐ E-mail
City: For Work Email: How did you hear about us? (Check all that apply.) Check if you DO NOT want	Newspaper (Print) Newspaper (Online)	State: Notice in Mail NCTCOG Website Other:	Zip: 76/33 ☐ Flyer from Library or City Hall ☐ E-mail
City: Fort Work Email: How did you hear about us? (Check all that apply.) Check if you DO NOT want Name:	Newspaper (Print) Newspaper (Online)	State: Notice in Mail NCTCOG Website Other:	Zip: 76/33 ☐ Flyer from Library or City Hall ☐ E-mail
City: Fort Work Email: How did you hear about us? (Check all that apply.) Check if you DO NOT want Name:	Newspaper (Print) Newspaper (Online)	State: Notice in Mail NCTCOG Website Other:	Zip: 76/33 ☐ Flyer from Library or City Hall ☐ E-mail
Address: 75 of SC City: Foet Ward Email: How did you hear about us? (Check all that apply.) Check if you DO NOT want Name: Address:	Newspaper (Print) Newspaper (Online)	State: /\ Notice in Mail NCTCOG Website Other: Company/Organizat	Zip: 76/33 Flyer from Library or City Hall E-mail tion:
Address: 75 of SC City: Foet War: Email: How did you hear about us? (Check all that apply.) Check if you DO NOT want Name: Address: City: Email: How did you hear about us?	Newspaper (Print) Newspaper (Online)	State: /\ Notice in Mail NCTCOG Website Other: Company/Organizat	Zip: 76/33 Flyer from Library or City Hall E-mail tion:
Address: 75 of SC City: Foet War: Email: How did you hear about us? (Check all that apply.) Check if you DO NOT want Name: Address: City: Email: How did you hear about us? (Check all that apply.)	Newspaper (Print) Newspaper (Online) to receive public meeting notices.	State: Notice in Mail NCTCOG Website Other: Company/Organizate State: Notice in Mail NCTCOG Website	Zip: 76/33 Flyer from Library or City Hall E-mail tion:

PLEASE PRINT CLEARLY		0 0 0
Name: AVGELA WHILE	Company/Organizat	ion: City of Janson
Address: 5\$65 Ane Auc		
Ü		
City: Jew	State:	Zip: 7611+
Email: awinkle @ Sanson park. @	ra	
How did you hear about us? Newspaper (Print) (Check all that apply.)	☐ Notice in Mail ☐ NCTCOG Website	☐ Flyer from Library or City Hall ☐ E-mail
Check if you DO NOT want to receive public meeting notice		
Name: Richard CarrAda	Company/Organizat	tion: Representative
Address: 2240 Skyline		
City:	State:	Zip: 76114
Email: richardccar 20 sbcglot	pal. net	/
How did you hear about us? Newspaper (Print)	□ Notice in Mail	Flyer from Library or City Hall
☐ Newspaper (Online) ☐ Check if you <u>DO NOT</u> want to receive public meeting notice	☐ NCTCOG Website ces. ☐ Other:	☐ E-mail
Name: Tressa Hilluru	Company/Organizat	tion:
Name: Tressa Hillara Address: 15/7 Lincoln Ave.	Company/Organizat	tion:
	Company/Organizat	tion:
•	Company/Organizat	Zip: 76(64
Address: 15/7 Lincoln Ave.		
City: Fort Worth Email: tressahilburn 1@6mail.com How did you hear about us? Newspaper (Print) (Check all that apply)	State:	Zip: ☐ 6 (6 €) ☐ Flyer from Library or City Hall
City: Fort Worth Email: tresshilburn 1@6mail.com	State: Notice in Mail NCTCOG Website	Zip: 76(64
City: Fort Worth Email: treshiburn 1 @ Gmail.com How did you hear about us? Newspaper (Print) (Check all that apply.) Newspaper (Online)	State: Notice in Mail NCTCOG Website	Zip: 76(69 Flyer from Library or City Hall E-mail meeting:
City: Fort Worth Email: tresshilburn 1 @ Gmail.com How did you hear about us? Newspaper (Print) (Check all that apply.) Newspaper (Online) Check if you DO NOT want to receive public meeting notice	State:	Zip: 76(69 Flyer from Library or City Hall E-mail meeting:
City: Fort Worth Email: tresshiburn 1 @ Gmail.com How did you hear about us? Newspaper (Print) (Check all that apply.) Newspaper (Online) Check if you DO NOT want to receive public meeting notice.	State:	Zip: 76(69 Flyer from Library or City Hall E-mail meeting:
City: Fort Worth Email: tresshiburn 1 @ Gmail.com How did you hear about us? Newspaper (Print) (Check all that apply.) Newspaper (Online) Check if you DO NOT want to receive public meeting notice.	State:	Zip: 76(69 Flyer from Library or City Hall E-mail meeting:
City: For + Worth Email: +reschulburn 1 @ Gmail.com How did you hear about us? Newspaper (Print) (Check all that apply.) Newspaper (Online) Check if you DO NOT want to receive public meeting notice Name: Address:	State: Notice in Mail NCTCOG Website Ces. Company/Organizat	Zip: 76/64 Flyer from Library or City Hall E-mail meeting:
City: Fort Worth Email: tresshiburn 1 @ Gmail.com How did you hear about us? Newspaper (Print) (Check all that apply.) Newspaper (Online) Check if you DO NOT want to receive public meeting notice Name: Address: City: Email: Newspaper (Print) (Check all that apply.) Newspaper (Print)	State: Notice in Mail NCTCOG Website Ces. Company/Organizat	Zip: 76/64 Flyer from Library or City Hall E-mail meeting:
City: Fort Worth Email: treschilburn 1 @ Gmail.com How did you hear about us? Newspaper (Print) (Check all that apply.) Newspaper (Online) Check if you DO NOT want to receive public meeting notice Name: Address: City: Email:	State: Notice in Mail NCTCOG Website Other: Nother: Notice in Mail Notice in Mail NCTCOG Website	Zip: 76(69 Flyer from Library or City Hall E-mail meeting: tion:

Name: Arid	VALERIE WA	○	tion:
16 -1 0	ICLE RIDGE h		
City: FRRT W	ORTH	State: V	Zip: 76 [((
Email: VWade 20	agmail.c		
How did you hear about us? (Check all that apply.)	☐ Newspaper (Print) ☐ Newspaper (Online)	Notice in Mail NCTCOG Website	☐ Flyer from Library or City Hall
Check if you DO NOT want	t to receive public meeting notices		
Name: David É	Bette Ruttav	Company/Organizat	tion:
	releRidge Dr.	West	
City: FEWORT		State: /X	Zip: 76/14
Email: bkcattai	nocharter. Net		
How did you hear about us? (Check all that apply.)	Newspaper (Print)	Notice in Mail	☐ Flyer from Library or City Hall
Check if you DO NOT wan	Newspaper (Online)t to receive public meeting notices		☐ E-mail
Name: Jim 5	19rn(H	Company/Organiza	tion: (ty of Sasat
Address:	grndd	Company/Organiza	tion: (+ of Sesent
7, 2	Rank	Company/Organiza	zip: 761 (Y
Address:	Paul		
Address:	Newspaper (Print) Newspaper (Online)		
Address: City: City: Email: How did you hear about us? (Check all that apply.)	☐ Newspaper (Print)	State: Notice in Mail NCTCOG Website	Zip: 6 (\(\)
Address: City: City: Email: How did you hear about us? (Check all that apply.)	Newspaper (Print) Newspaper (Online)	State: Notice in Mail NCTCOG Website	Zip: 6 (\(\)
Address: City:	Newspaper (Print) Newspaper (Online)	State: Notice in Mail NCTCOG Website Other:	Zip: 6 (\(\)
Address: City: Some Email: How did you hear about us? (Check all that apply.) Check if you DO NOT wanted the polyment of th	Newspaper (Print) Newspaper (Online)	State: Notice in Mail NCTCOG Website Other:	Zip: C (C Flyer from Library or City Hall E-mail E-m
Address: City: Some Email: How did you hear about us? (Check all that apply.) Check if you DO NOT want Name: Patrilla Address: 2244	Newspaper (Print) Newspaper (Online)	State: Notice in Mail NCTCOG Website Other: Company/Organiza	Zip: 6 (\(\)
Address: City: Email: How did you hear about us? (Check all that apply.) Check if you DO NOT want Name: Address: City: Email: How did you hear about us? (Check all that apply.)	Newspaper (Print) Newspaper (Online)	State: Notice in Mail NCTCOG Website Other: Company/Organiza State: Notice in Mail NCTCOG Website	Zip: C (C Flyer from Library or City Hall E-mail E-m

Monday, Oct. 24, 2016 – 6:00 pm River Oaks Community Center River Oaks, Texas

PLEASE PRINT CLEARLY Name: Company/Organization: pusiness Solutions Inc. Address: thwu more City: State: " american How did you hear about us? Newspaper (Print) Notice in Mail Flyer from Library or City Hall (Check all that apply.) Newspaper (Online) □ NCTCOG Website ☐ E-mail Check if you DO NOT want to receive public meeting notices. Other: Name: Company/Organization: Address: leer Fork Bicycle City: State: Zip: 76028 Email: colrectivo chatmail.com How did you hear about us? □ Newspaper (Print) Notice in Mail Flyer from Library or City Hall (Check all that apply.) □ NCTCOG Website Newspaper (Online) E-mail Check if you DO NOT want to receive public meeting notices. Other: Friend Name: Company/Organization: Address: City: State: Zip: Email: How did you hear about us? Newspaper (Print) ☐ Notice in Mail Flyer from Library or City Hall (Check all that apply.) Newspaper (Online) □ NCTCOG Website ☐ E-mail Check if you **DO NOT** want to receive public meeting notices. Other: Name: (Company/Organization: Address: WORTH State: Zip: Email: How did you hear about us? Notice in Mail ☐ Flyer from Library or City Hall (Check all that apply.) Newspaper (Online) □ NCTCOG Website ☐ E-mail Check if you DO NOT want to receive public meeting notices. Other:

PLEASE PRINT CLEARLY Name: Loy Hart	Company/Organizat	ion:
Address: Stip Jacksboro Luy		
City: Sanso m lay	State: Tx	zip: 76[14
Email204C@ sbcglobal, net	A.	
How did you hear about us? ☐ Newspaper (Print) (Check all that apply.) ☐ Newspaper (Online)	D Notice in Mail ☐ NCTCOG Website	☐ Flyer from Library or City Hall☐ E-mail
Check if you DO NOT want to receive public meeting notice	es. Other:	
Name: Mantha Dent	Company/Organizat	tion: TAR
Address: 23/1 Wild 6005e	Way	
city: Ar lington	State:	zip: 7606
Email:		
How did you hear about us? (Check all that apply.) Newspaper (Print) Newspaper (Online)	☐ Notice in Mail☐ NCTCOG Website	☐ Flyer from Library or City Hall
• Check if you <u>DO NOT</u> want to receive public meeting notice	tooomi	
Name: DLIN SAJE	Company/Organiza	tion: OL, NJAVE & ASSOC. LU
Name: OLIN SATE Address: DD DOY 861348	Company/Organiza	tion: OLIN JATE & ASSUC. LU
1	Company/Organiza	zip: 7508 t
Address: P\$ 120x 861348		7/201.
Address: Provide Supply	State: Notice in Mail	Zip: 7508 Flyer from Library or City Hall
Address: PS POY S61348 City: PLOVO Email: How did you hear about us? Newspaper (Print)	State: Notice in Mail NCTCOG Website	Zip: 7508 t
Address: City: Email: How did you hear about us? (Check all that apply.) Newspaper (Online)	State: Notice in Mail NCTCOG Website	Zip: 7508 Flyer from Library or City Hall E-mail
Address: City: Email: How did you hear about us? Newspaper (Print) (Check all that apply.) Newspaper (Online) Check if you DO NOT want to receive public meeting notice	State: Notice in Mail NCTCOG Website es. Other:	Zip: 7508 Flyer from Library or City Hall E-mail
Address: City: Email: How did you hear about us? Newspaper (Print) (Check all that apply.) Newspaper (Online) Check if you DO NOT want to receive public meeting notice Name: Aura Ditturth Address: Main St.	State: Notice in Mail NCTCOG Website es. Other: Company/Organiza	Zip: 7508 Flyer from Library or City Hall E-mail tion: Jacob 5
Address: City: PLOVO Email: How did you hear about us? Newspaper (Print) Newspaper (Online) Check all that apply.) Newspaper (Online) Check if you DO NOT want to receive public meeting notice Name: Aura Diffurth Address: Main St.	State: Notice in Mail NCTCOG Website es. Other:	Zip: 7508 Flyer from Library or City Hall E-mail
Address: City: Email: How did you hear about us? Newspaper (Print) (Check all that apply.) Newspaper (Online) Check if you DO NOT want to receive public meeting notice Name: Aura Ditturth Address: Main St.	State: Notice in Mail NCTCOG Website es. Other: Company/Organiza	Zip: 7508 Flyer from Library or City Hall E-mail tion: Jacob 5

PLEASE PRINT CLEARLY		
Name: Nancy Tetens	Company/Organizat	tion:
Address: 801 GUSTAV		
City: River Oaks	State: 7×	Zip: 76114
Email:		/
How did you hear about us? (Check all that apply.) Newspaper (Print) Newspaper (Online)	☐ Notice in Mail ☐ NCTCOG Website	☐ Flyer from Library or City Hall
Check if you <u>DO NOT</u> want to receive public meeting notices		sor Neighborhood
Name: GEORGE JOHNNID15	Company/Organizat	ion:
Address: 300 EMBER GLEN DR		
ARLINGTON	TX	76018
City:	State:	Zip:
Email: 123 gmj@ GMAIL. Com		
How did you hear about us? Newspaper (Print) (Check all that apply.)	✓ Notice in Mail	☐ Flyer from Library or City Hall
☐ Newspaper (Online) ☐ Check if you DO NOT want to receive public meeting notices	☐ NCTCOG Website	☐ E-mail
I Check if you bo not want to receive public meeting notices	. Other:	
		ion:
		ion:
Name: Robert & Cindy Shonnon		ion:
Name: Robert & Cindy Shonnon		zip: 76085
Name: Robert & Cindy Shonnon Address: 472 valley hane City: Weatherford	Company/Organizat	
Name: Robert & Cindy Shannon Address: 472 Valley hane City: Weatherford Email: +009 ween bee @ ao/. Co How did you hear about us? Newspaper (Print) (Check all that apply)	Company/Organizat State: Notice in Mail	
Name: Robert & Cindy Shonnon Address: 472 Valley hane City: Weatherford Email: +09 veen bee @ ao . Ca How did you hear about us? Newspaper (Print) (Check all that apply.) Newspaper (Online)	Company/Organizat State: Notice in Mail NCTCOG Website	Zip: 76085
Name: Robert & Cindy Shonnon Address: 472 Valley Lane City: Weatherford Email: +09 veen bce @ao/. Ca How did you hear about us? Newspaper (Print) (Check all that apply.) Newspaper (Online) Check if you DO NOT want to receive public meeting notices	State: Notice in Mail NCTCOG Website Other:	Zip: 76085
Name: Robert & City Shannon Address: 472 Valley hane City: Weatherford Email: +009 ween bee @aol. Ca How did you hear about us? Newspaper (Print) (Check all that apply.) Newspaper (Online) Check if you DO NOT want to receive public meeting notices Name: Walter Bower	Company/Organizat State: Notice in Mail NCTCOG Website	Zip: 76085
Name: Robert & Cindy Shannon Address: 472 Valley Lane City: Weatherford Email: +009 Ween bee each. Co How did you hear about us? Newspaper (Print) (Check all that apply.) Newspaper (Online) Check if you DO NOT want to receive public meeting notices Name: Walter Bower Address:	State: Notice in Mail NCTCOG Website Other:	Zip: 76085
Name: Robert & Cindy Shannon Address: 472 Valley Lane City: Weatherford Email: +009 Ween bee Rag Colored How did you hear about us? Newspaper (Print) (Check all that apply.) Newspaper (Online) Check if you DO NOT want to receive public meeting notices Name: Walter Bower Address:	State: Notice in Mail NCTCOG Website Other:	Zip: 76085
Name: Robert & Cindy Shannon Address: 472 Valley Lane City: Weatherford Email: +009 Ween bee each. Co How did you hear about us? Newspaper (Print) (Check all that apply.) Newspaper (Online) Check if you DO NOT want to receive public meeting notices Name: Walter Bower Address:	State: Notice in Mail NCTCOG Website Other:	Zip: 76085
Name: Robert & Cindy Shannon Address: 472 Valley Lane City: Weatherford Email: +009 Ween bee Rag Colored How did you hear about us? Newspaper (Print) (Check all that apply.) Newspaper (Online) Check if you DO NOT want to receive public meeting notices Name: Walter Bower Address:	Company/Organizat State: Notice in Mail NCTCOG Website Other: Company/Organizat	Zip: 76085
Name: Robert & Cindy Shannon Address: 472 Valley Lane City: Weatherford Email: +009 veen bee each. Ca How did you hear about us? Newspaper (Print) (Check all that apply.) Newspaper (Online) Check if you DO NOT want to receive public meeting notices Name: Walter Bower Address: 6200 Rocky Point Te City: LAKE Worth	Company/Organizat State: Notice in Mail NCTCOG Website Other: Company/Organizat	Zip: 76085

Monday, Oct. 24, 2016 – 6:00 pm River Oaks Community Center River Oaks, Texas

PLEASE PRINT CLEARLY

Name: CAROLY,		Company/Organizati	on:
Address:			
City:		State:	Zip:
Email:			
How did you hear about us? (Check all that apply.) Check if you DO NOT want	☐ Newspaper (Print) ☐ Newspaper (Online) to receive public meeting notices.	☐ Notice in Mail☐ NCTCOG Website☐ Other:	☐ Flyer from Library or City Hall ☐ E-mail
Name: Om	uttenden	Company/Organizat	ion:
Address: 4800	Mace In.		
City: FT W	`	State:	Zip: 76 114
Email:		(1
How did you hear about us? (Check all that apply.)	Newspaper (Print)Newspaper (Online)	Notice in MailNCTCOG WebsiteOther:	☐ Flyer from Library or City Hall☐ E-mail
	to receive public meeting notices.		
Name: Geoffied Address: (724 A	zle Avenue	Company/Organiza	
City: Fort U	W-tZ	State: Tex	Zip: 16135
Email:			
How did you hear about us? (Check all that apply.) Check if you DO NOT want	☐ Newspaper (Print)☐ Newspaper (Online)to receive public meeting notices	☐ Notice in Mail☐ NCTCOG Website☐ Other:	Flyer from Library or City Hall
Name: XFA/A/ /	1// Jam 5	Company/Organiza	ation: ///A(ADP) AA
Address: 2500	NW 18745T		
City: Fy hoei	TH	State: TX	Zip: 46/06
How did you hear about us? (Check all that apply.)	☐ Newspaper (Print) ☐ Newspaper (Online) t to receive public meeting notices	Notice in Mail NCTCOG Website Other:	☐ Flyer from Library or City Hall ☐ E-mail
			III_C-23

Name: Marvid Gallaway	Company/Organization:
Address: 900 Shady Creek Dr	
city: Kennedale	State: 7
Email: Cjgallaway @ 5bcglobal.n	e
How did you hear about us? ☐ Newspaper (Print) (Check all that apply.) ☐ Newspaper (Online) ☐ Check if you DO NOT want to receive public meeting notices	Notice in Mail
Name: JIM WISON	Company/Organization: Ben Brook City Cour
Address: All Winscorr Rd	· ·
City: Benzreok	State: 7/17/19
Email: Place 5 @ Cign	State: TX Zip: 74124 OF BENBROOK. COM
How did you hear about us? Newspaper (Print) (Check all that apply.) Newspaper (Online) Check if you DO NOT want to receive public meeting notices	Notice in Mail Flyer from Library or City Hall NCTCOG Website E-mail
Name: Debarch Teage	Company/Organization:
Address: 8524 McConnich Cp	
City: FTW	State: 7 Zip: 76179
Email:	
Email: How did you hear about us? (Check all that apply.) Newspaper (Print) Newspaper (Online)	 Notice in Mail □ Flyer from Library or City Hall □ NCTCOG Website □ E-mail
How did you hear about us? Newspaper (Print)	☐ Notice in Mail ☐ Flyer from Library or City Hall ☐ NCTCOG Website ☐ E-mail
How did you hear about us? (Check all that apply.) Newspaper (Print) Newspaper (Online)	☐ Notice in Mail ☐ Flyer from Library or City Hall ☐ NCTCOG Website ☐ E-mail
How did you hear about us? Newspaper (Print) (Check all that apply.) Newspaper (Online) Check if you DO NOT want to receive public meeting notices	☐ Notice in Mail ☐ Flyer from Library or City Hall ☐ NCTCOG Website ☐ E-mail S. ☐ Other:
How did you hear about us? Newspaper (Print) (Check all that apply.) Newspaper (Online) Check if you DO NOT want to receive public meeting notices Name: Rysell	☐ Notice in Mail ☐ Flyer from Library or City Hall ☐ NCTCOG Website ☐ E-mail S. ☐ Other:
How did you hear about us? Newspaper (Print) (Check all that apply.) Newspaper (Online) Check if you DO NOT want to receive public meeting notices Name: Rysell	☐ Notice in Mail ☐ Flyer from Library or City Hall ☐ NCTCOG Website ☐ E-mail S. ☐ Other:
How did you hear about us? Newspaper (Print) (Check all that apply.) Newspaper (Online) Check if you DO NOT want to receive public meeting notices Name: Rysell Address: S710 Tacksborr Hay	Notice in Mail Flyer from Library or City Hall NCTCOG Website E-mail Other: Company/Organization:
How did you hear about us? Newspaper (Print) (Check all that apply.) Newspaper (Online) Check if you DO NOT want to receive public meeting notices Name: Rysell Address: Sile Tacksbor Hay City: A Wolff	Notice in Mail Flyer from Library or City Hall NCTCOG Website E-mail Other: Company/Organization:

Name: COSTA CAGLAGE	Company/Organizat	ion:
Address: 117 TERRALE AVE		
	,,,,,,,,,,,,,,,,,,,,,,,,,,,,,,,,,,,,,,,	
City: Fω	State: T+	Zip: 76164
Email:		
How did you hear about us? Newspaper (Print) (Check all that apply.)	Notice in Mail	☐ Flyer from Library or City Hall
☐ Newspaper (Online) ☐ Check if you DO NOT want to receive public meeting notices	☐ NCTCOG Website ☐ Other:	☐ E-mail
Name: Patricia Stant	Company/Organizat	ion:
Address: 5408 Judobac Hy	IT WAN 2	761hj
City:	State:	Zip:
Email: phast 610 sho old	al rel	
How did you hear about us? Newspaper (Print)	☐ Notice in Mail	☐ Flyer from Library or City Hall
(Check all that apply.) ☐ Newspaper (Online) ☐ Check if you DO NOT want to receive public meeting notices	☐ NCTCOG Website . ☐ Other:	☐ E-mail
check if you <u>bottot</u> want to receive public meeting hotices	. U Other.	
		<u></u>
Name: gença Drefet	Company/Organizat	iion:
Name: Genca Drefet Address: PD Box 10709	Company/Organizat	tion:
Address: POBOL 10709		
Address: POBOL 10709 City: Ft water	State:	zip: 76114
Address: POBOL 10709 City: Ft wate Email: QQ CONNER @ 5BC 91	State: TY	Zip: 76114
Address: PBox 10709 City: Ft wate	State:	
Address: Boy 10709 City: Fig. 10709 Email: Qo Conver @ 58c g (How did you hear about us? Newspaper (Print) (Check all that apply)	State: TO Bull . Motice in Mail NCTCOG Website	Zip: 7 6 114
Address: Boy 10709 City: For work and Second and Secon	State: TO Bull . Motice in Mail NCTCOG Website	Zip: 7 6 114 ☐ Flyer from Library or City Hall ☐ E-mail
Address: City:	State: TO Raw . Notice in Mail NCTCOG Website Other:	Zip: 7 6 114 ☐ Flyer from Library or City Hall ☐ E-mail
Address: City:	State: TO Raw . Notice in Mail NCTCOG Website Other:	Zip: 7 6 114 ☐ Flyer from Library or City Hall ☐ E-mail
Address: City:	State: TO Raw . Notice in Mail NCTCOG Website Other:	Zip: 7 6 114 ☐ Flyer from Library or City Hall ☐ E-mail
Address: City:	State: TO Row . Mail Notice in Mail NCTCOG Website Other: Company/Organizar	Zip: 7614 Flyer from Library or City Hall E-mail
Address: City:	State: TO Row . Mail Notice in Mail NCTCOG Website Other: Company/Organizar	Zip: 7614 Flyer from Library or City Hall E-mail

Monday, Oct. 24, 2016 – 6:00 pm River Oaks Community Center River Oaks, Texas

PLEASE PRINT CLEARLY Contown Bowling eve Wunderlost Company/Organization: River Oaks Blud Address: City: Worth State: * 76114 Email: How did you hear about us? Newspaper (Print) Flyer from Library or City Hall (Check all that apply.) Newspaper (Online) □ NCTCOG Website □ E-mail Check if you **DO NOT** want to receive public meeting notices. Other: Name: Company/Organization:< O DIRCLE RIDGE W Address: T. WORTH City: State: Email: @GMAIL C FULLER How did you hear about us? ☐ Flyer from Library or City Hall Notice in Mail (Check all that apply.) Newspaper (Online) □ NCTCOG Website ☐ E-mail Check if you **DO NOT** want to receive public meeting notices. Other: Name: Company/Organization: Address: Wiew Ru City: State: Zip: 6109 CKime 2 C yahor. Email: How did you hear about us? Newspaper (Print) Notice in Mail Flyer from Library or City Hall (Check all that apply.) Newspaper (Online) ☐ NCTCOG Website E-mail Check if you <u>DO NOT</u> want to receive public meeting notices. Other: Name: Company/Organization: Address: City: State: Zip: Email: How did you hear about us? Newspaper (Print) Notice in Mail ☐ Flyer from Library or City Hall (Check all that apply.) Newspaper (Online) □ NCTCOG Website ☐ E-mail ☐ Check if you <u>DO NOT</u> want to receive public meeting notices. Other:

PLEASE PRINT CLEARLY	O	
Name:	Company/Organizati	On:
Address: 175 Ovara Aul		
City: At () and	State: _	Zip: 76/64
Email: //) / and a Flash, N	et	
How did you hear about us? Newspaper (Print) (Check all that apply.)	☑ Notice in Mail ☐ NCTCOG Website	☐ Flyer from Library or City Hall☐ E-mail
☐ Newspaper (Online) ☐ Check if you <u>DO NOT</u> want to receive public meeting notice		\
Name: VICTOR MARTIN	Company/Organizat	ion:
Address: 2401 SKULINE DR		
City: FT, WONTH	State: 7 ×	Zip: 76114
Email: VICTOR MARTIN SRD ME.	COM	
How did you hear about us? Newspaper (Print)	☐ Notice in Mail	☐ Flyer from Library or City Hall
(Check all that apply.) Newspaper (Online)	☐ NCTCOG Website	☐ E-mail
☐ Check if you <u>DO NOT</u> want to receive public meeting notion	ices. Other: OTHO	- 2
	The second secon	
Name: Genral Garcia	Company/Organiza	tion:
Name: George Garcia Address: 1901 GOAND AVE	Company/Organiza	tion:
Name: George Garcia Address: 1901 GRAND AVE	Company/Organiza	tion:
	Company/Organiza	zip: 76/64
City: FW	State: TX	7////
City: FW Email: 91no-11-FW Qyahes, Cor	State: TX	Zip: 76/64
Email: 91no-111_ Fur Qyahes, Cor How did you hear about us? Newspaper (Print)	State: TX M Notice in Mail	Zip: 76/64
City: FW Email: 91n0-11/- FW Qyahes. Cor How did you hear about us? Newspaper (Print) (Check all that apply.) Newspaper (Online)	State: TX Notice in Mail NCTCOG Website	Zip: 76/64
City: FW Email: 91nu-111_ FW Qyahes. Cor How did you hear about us? Newspaper (Print) (Check all that apply.) Newspaper (Online) Check if you DO NOT want to receive public meeting not	State:	Zip: 76/64 Flyer from Library or City Hall E-mail
City: FW Email: 91n0-11/- FW Qyahes. Cor How did you hear about us? Newspaper (Print) (Check all that apply.) Newspaper (Online)	State: TX Notice in Mail NCTCOG Website	Zip: 76/64 Flyer from Library or City Hall E-mail
City: FW Email: 91n0-111_FW Qyahes. Cor How did you hear about us? Newspaper (Print) (Check all that apply.) Newspaper (Online) Check if you DO NOT want to receive public meeting not	State:	Zip: 76/64 Flyer from Library or City Hall E-mail
City: Email: 91n0-11- Fw Qyahes. Con How did you hear about us? Newspaper (Print) (Check all that apply.) Newspaper (Online) Check if you DO NOT want to receive public meeting not	State:	Zip: 76/64 Flyer from Library or City Hall E-mail
City: FW Email: 91nd-1M-FW Qyahes. Cor How did you hear about us? Newspaper (Print) (Check all that apply.) Newspaper (Online) Check if you DO NOT want to receive public meeting not Name: 9 G Espino Address: For A Work Color Addres	State:	Zip: 76/64 Flyer from Library or City Hall E-mail Cty (cure)
City: PW Email: 91n0-11-FW Qyahes. Con How did you hear about us? Newspaper (Print) (Check all that apply.) Newspaper (Online) Check if you DO NOT want to receive public meeting not Name: 99 Espino Address: For A War to Call	State:	Zip: 76/64 Flyer from Library or City Hall E-mail ation: Fort Wurth Cty (cure) - Distict 2 Ty Zip: 76/02
City: FW Email: 91no-111_ FW @yahes. Cor How did you hear about us? Newspaper (Print) (Check all that apply.) Newspaper (Online) Check if you DO NOT want to receive public meeting not Name: 96 Espinol Address: Fort Worth Cort City: FW Email: Sql.cspinol Newspaper (Print)	State:	Zip: 76/64 Flyer from Library or City Hall E-mail Concert Concert Zip: 76/10/2 Flyer from Library or City Hall Flyer from Lib
City: FW Email: 91no-111_ FW @yahes. Cor How did you hear about us? Newspaper (Print) (Check all that apply.) Newspaper (Online) Check if you DO NOT want to receive public meeting not Name: 99 Espino Address: Fort Worth Color City: FW Email: Sql.cspinou forthwork	State:	Zip: 76/64 Flyer from Library or City Hall E-mail ation: fort Wurth Color (curce) - Distict 2 Ty Zip: 76/02 Listict 2 Fortuge to fortune to forces, sur

PLEASE PRINT CLEARLY	Two care, 1	Ona
Name: Donna Bell	Company/Organization: Sansom Park Cin	4
Address: 5704 Graham St.	Counci	7
City: Fort Worth	State: TX Zip: 76114	
Email: donnabell@lakecountry d	ental. com	
How did you hear about us? Newspaper (Print)	Notice in Mail ☐ Flyer from Library or City Ha	ll
☐ Newspaper (Online) ☐ Check if you <u>DO NOT</u> want to receive public meeting notice	☐ NCTCOG Website ☐ E-mail	
Name: Jerry Sewall	Company/Organization: Sanson Park	***************************************
Address: 5704 Graham St.	City Council	
	· ·	
City: Fort Worth	State: Zip: 76/14	
Email: jerry sewall @ gmail. com		
How did you hear about us? Newspaper (Print)	Notice in Mail Flyer from Library or City Hal	l
☐ Newspaper (Online) ☐ Check if you <u>DO NOT</u> want to receive public meeting notices	☐ NCTCOG Website ☐ E-mail Dither:	
Name: Caen - Ca-Ti		·
Name: GORDON SMITH Address: 4900 RIVING DAVE DIVID	Company/Organization: CTTY OF RIVER OAK	
Name: GORDON SMITH Address: 4900 RIVER OAKS BLVD.		
Address: 4900 RIVER OAKS BLVD.	Company/Organization: CTY OF RIVER OAK DIRECTOR OF PUBLIC W	
Address: 4900 RIVER OAKS BLVD. City: PIVER DAKS	Company/Organization: CTYOFRIVER ONK DIRECTOR OF PUBLIC W State: TX Zip: 76114	
City: RIVER DAKS Email: 65MITH @RIVER OAKSTY. COI	Company/Organization: CTY OF RIVER OAK DIRECTOR OF PUBLIC W State: TX Zip: 76114	
Address: 4900 RIVER OAKS BLVD. City: RIVER DAKS Email: 65MITH @RIVER OAKSTA. COI How did you hear about us? Newspaper (Print) (Check all that apply)	Company/Organization: CTY OF RIVER ONK DIRECTOR OF PUBLIC W State: TX Zip: 76/14 Notice in Mail Flyer from Library or City Hall	ORK
Address: 4900 RIVER OAKS BLVD, City: RIVER DAKS Email: 65MITH @RIVER OAKSTY, COI How did you hear about us? Newspaper (Print)	Company/Organization: CTY OF RIVER ONK DIRECTOR OF PUBLIC W State: Zip: 76//4 Notice in Mail	ORK
Address: \$\(\frac{4900}{900} \) \(\text{NUR OAKS BLVD}, \) City: \(\text{P} \) \(\text{VeR OAKS FX}, \(\text{Co} \) \(\text{How did you hear about us?} \) \(\text{Newspaper (Print)} \) \(\text{Check all that apply.} \) \(\text{Newspaper (Online)} \) \(\text{Check if you } \(\text{DO NOT} \) want to receive public meeting notices	Company/Organization: CTY OF RIVER ONK DIRECTOR OF PUBLIC W State: Zip: 76/1/4 Notice in Mail	ORK
Address: 4900 RIVER OAKS BLVD, City: RIVER DAK S Email: 65 MITH @RIVER OAKSTY, COI How did you hear about us? Newspaper (Print) (Check all that apply.) Newspaper (Online)	Company/Organization: CTY OF RIVER ONK DIRECTOR OF PUBLIC W State: Zip: 76/14 Notice in Mail	ORK
Address: 4900 RIVER OAKS BLVD, City: RIVER DAKS Email: 65 MITH @RIVER OAKSTY, COI How did you hear about us? Newspaper (Print) (Check all that apply.) Newspaper (Online) Check if you DO NOT want to receive public meeting notices Name: Randy Skimer	Company/Organization: CTY OF RIVER ONK DIRECTOR OF PUBLIC W State: Zip: 76/1/4 Notice in Mail	ORK
Address: 4900 RIVER OAKS BLVD, City: RIVER DAKS Email: 65 MITH @RIVER OAKSTY, COI How did you hear about us? Newspaper (Print) (Check all that apply.) Newspaper (Online) Check if you DO NOT want to receive public meeting notices Name: Randy Skimer	Company/Organization: CTY OF RIVER ONK DIRECTOR OF PUBLIC W State: Zip: 76/1/4 Notice in Mail	ORK
City: PIVER DAKS Email: CSMITH DAIVER OAKSTY. COI How did you hear about us? Newspaper (Print) (Check all that apply.) Newspaper (Online) Check if you DO NOT want to receive public meeting notices Name: Randy Skimer Address:	Company/Organization: CTY OF RIVER ONK DIRECTOR OF PUBLIC W State: TX Zip: 76/14 Notice in Mail	ORK
City: PIVER DAKS Email: CSMITH DRIVER OAKSTY. COI How did you hear about us? Newspaper (Print) (Check all that apply.) Newspaper (Online) Check if you DO NOT want to receive public meeting notices Name: Randy Skimer Address: City: Email: Newspaper (Print) How did you hear about us? Newspaper (Print)	Company/Organization: CTY OF RIVER ONK DIRECTOR OF PUBLIC W State: TX Zip: 76/14 Notice in Mail	ORK
City: PIVER DAKS Email: GSMITH DRIVER OAKSTY, COI How did you hear about us? Newspaper (Print) (Check all that apply.) Newspaper (Online) Check if you DO NOT want to receive public meeting notices Name: Randy Skimer Address: City: Email: NSKimer & tarant county. Com	Company/Organization: CTY OF RIVER ONK DIRECTOR OF PUBLIC W State: Zip: 76/14	ORK

Name: POND (HPD 2 2)	CompanyOrganizat	ion. ,
Name: YONAJO SHEARER	Company/Organizat	ion: D157 2 1N727-D1.
Address: 3414 X Z L M 57		The HANG CL
City: 71 wo77H	State: 74	Zip: 76106
Email:		
How did you hear about us? Newspaper (Print) (Check all that apply.)	☐ Notice in Mail	☐ Flyer from Library or City Hall
☐ Newspaper (Online) ☐ Check if you <u>DO NOT</u> want to receive public meeting notices	NCTCOG Website Other:	E-mail
Name: Play GINANTOS	Company/Organiza	tion:
Address: 4804 Spivel O and		<u>^</u>
et worth	2C	76114
City:	State:	Zip:
Email:		
How did you hear about us? Newspaper (Print)	☐ Notice in Mail	☐ Flyer from Library or City Hall
(Check all that apply.) Newspaper (Online)	□ NCTCOG-Website Other: □ M M	E-mail A CA COMMENT
Check if you DO NOT want to receive public meeting notices	other.	A COLOR
Name: Joe ranme	Company/Organiza	tion: larrat Couty
Address: Weaker Hd	Company/Organiza	tion: Javat Couty
- Joe Hanne	Company/Organiza	tion: Jarrat Couty
- Joe Hanne	Company/Organiza	zip: 76/96
Address: Weaker STE 401	State:	Tarrac Coury
Address: weaker had STF 40 City: Ft Worth Email: trammel@ta How did you hear about us? Newspaper (Print) (Check all that apply)	State: TX rat county - Notice in Mail	Zip: 76/96
Address: Weakerful STE 401 City: Ft - Worth Email: trammel a ta	State: TX Tat county - Notice in Mail NCTCOG Website	zip: 76/96
Address: STF 40 City: Ft Worth Email: trammel a ta How did you hear about us? Newspaper (Print) (Check all that apply.) Newspaper (Online) Check if you DO NOT want to receive public meeting notices	State: Tat county Notice in Mail NCTCOG Website	Zip: 76/96 Com Flyer from Library or City Hall E-mail
Address: Weakerful STF 40 City: Ft Worth Email: trammela ta ta How did you hear about us? Newspaper (Print) (Check all that apply.) Newspaper (Online) Check if you DO NOT want to receive public meeting notices Name: Weakerful Name: State State Name: State Name: State State Name: State State Name: State State Name:	State: Notice in Mail NCTCOG Website Other: WS NCTCOG Website	Zip: 76/96 Com Flyer from Library or City Hall E-mail
Address:	State: Notice in Mail NCTCOG Website Other: WS NCTCOG Website	Zip: 76/96 Com Flyer from Library or City Hall E-mail
Address: Weakerful STF 40 City: Ft Worth Email: trammela ta ta How did you hear about us? Newspaper (Print) (Check all that apply.) Newspaper (Online) Check if you DO NOT want to receive public meeting notices Name: Weakerful Name: State State Name: State Name: State State Name: State State Name: State State Name:	State: Tot County Notice in Mail NCTCOG Website Other: Company/Organiza	Zip: 76/96 Com Flyer from Library or City Hall E-mail
Address:	State: Tat county Notice in Mail NCTCOG Website Other: Company/Organiza	Zip: 76/96 Com Flyer from Library or City Hall E-mail tion: Sama Mass ocu
Address:	State: Tat county Notice in Mail NCTCOG Website Other: Company/Organiza	Zip: 76/96 Com Flyer from Library or City Hall E-mail tion: Sama Mass ocu
Address:	State: Notice in Mail NCTCOG Website Company/Organiza The State: Notice in Mail NCTCOG Website	Zip: 76/96 Com Flyer from Library or City Hall E-mail tion: Signary Turns (C NIGH ASG ocus Zip:

PLEASE PRINT CLEARLY		
Name: PARLOS E. FLORE	∑ Company/Organiza	tion: ZONING COMMISSION FT
Address: 1415 CIRCLE PK BLVI)_	
City: Ff. WORTH	State:	Zip: 76/6/
Email: carestflores eyahoo	o.can	
How did you hear about us? Newspaper (Print) (Check all that apply.)	Notice in Mail	Flyer from Library or City Hall
☐ Newspaper (Online ☐ Check if you <u>DO NOT</u> want to receive public meeting		DE-mail NTX COG COMMITTEE MEMBE
A. U. a.		
Name: Cathy Gatica	Company/Organiza	tion:
Address: 4925 Terrace 7	RAI	
7		
City: Ft. Worth	State:	Zip: 7614
Email: gatica cathy @ ga	hos.com	
How did you hear about us? Newspaper (Print) (Check all that apply.)	☐ Notice in Mail	Flyer from Library or City Hall
☐ Newspaper (Online		E-mail
Check if you DO NOT want to receive public meeting		ifu Trevino
Name: WAYN & WILLAMS	_	tion: Williams Ca'Z
Address: 6121 OVER LAKED	1>	
City: FORT WORTH	State:	Zip: 76/35
City: FORTWORTH Email: WWCO C FTW COM		Zip: 76/35
City: FORTWORTH Email: WWC6 C FTW CoM How did you hear about us? Newspaper (Print)		Zip: 76/35
City: FORTWORTH Email: WWC6 C FTW CoM How did you hear about us? Newspaper (Print) (Check all that apply.) Newspaper (Online)	State: Notice in Mail NCTCOG Website	
City: FORTWORTH Email: WW66 @ PTW CoM How did you hear about us? Newspaper (Print)	State: Notice in Mail NCTCOG Website	☐ Flyer from Library or City Hall
City: FORTWORTH Email: WWC6 C FTW CoM How did you hear about us? Newspaper (Print) (Check all that apply.) Newspaper (Online)	State: Notice in Mail NCTCOG Website	☐ Flyer from Library or City Hall ☐ E-mail
City: FORTWORTH Email: WWCO PTW CoM How did you hear about us? Newspaper (Print) (Check all that apply.) Newspaper (Online Check if you DO NOT want to receive public meeting	State: Notice in Mail NCTCOG Website notices. Other:	☐ Flyer from Library or City Hall ☐ E-mail
City: FORTWORTH Email: WW66 @ PTW CoM How did you hear about us? Newspaper (Print) (Check all that apply.) Newspaper (Online Check if you DO NOT want to receive public meeting Name: Hortworth	State: Notice in Mail NCTCOG Website notices. Other:	☐ Flyer from Library or City Hall ☐ E-mail
City: FORTWORTH Email: WW66 @ PTW CoM How did you hear about us? Newspaper (Print) (Check all that apply.) Newspaper (Online Check if you DO NOT want to receive public meeting Name: Hortworth	State: Notice in Mail NCTCOG Website notices. Other:	☐ Flyer from Library or City Hall ☐ E-mail
City: FORTWORTH Email: WWGO C FTW CoM How did you hear about us? Newspaper (Print) (Check all that apply.) Newspaper (Online Check if you DO NOT want to receive public meeting Name: FT FT A Address: 1808 Long A	State: Notice in Mail NCTCOG Website notices. Other: Company/Organiza	☐ Flyer from Library or City Hall ☐ E-mail tion:
City: FORTWORTH Email: WWCO CFTW CoM How did you hear about us? Newspaper (Print) (Check all that apply.) Newspaper (Online Check if you DO NOT want to receive public meeting Name: Address: SOS Long A City: Email: How did you hear about us? Newspaper (Print)	State: Notice in Mail NCTCOG Website notices. Other: Company/Organiza	Flyer from Library or City Hall E-mail tion:
City: FORTWORTH Email: WWC6 CFTW CoM How did you hear about us? Newspaper (Print) (Check all that apply.) Newspaper (Online Check if you DO NOT want to receive public meeting Name: Address: 1808 Long A River Oaks City: Email:	State: Notice in Mail NCTCOG Website Other: Company/Organiza State: Notice in Mail NCTCOG Website	☐ Flyer from Library or City Hall ☐ E-mail tion:

Name: Frank Stanl	Company/Organizat	ion:
2	ir. West	
	V	
City: I wash	State:	Zip: 76114
Email: Stark Fla AoL, Com		
How did you hear about us? (Check all that apply.) ☐ Newspaper (Print) ☐ Newspaper (Online)	Notice in Mail NCTCOG Website	☐ Flyer from Library or City Hall☐ E-mail
Check if you DO NOT want to receive public meeting notices	s. Other:	
Name: Paula that chings	Company/Organiza	tion:
Address: 5609 Jaylor Rd		
3		
City: River Oaks	State:	Zip: 76114
Email: Cityslicker_48@ yahou	o. Com	
How did you hear about us? (Check all that apply.) Newspaper (Print) Newspaper (Online)	☐ Notice in Mail☐ NCTCOG Website	☐ Flyer from Library or City Hall ☐ E-mail
Check if you <u>DO NOT</u> want to receive public meeting notice	s. Other: <u>515+6v</u>	
Name: Layla Loople	Company/Organiza	tion:
	Company/Organiza	tion:
Name: Laylu Xoople	Company/Organiza	tion:
Name: Laylu Xoople	Company/Organiza	zip: 761/4
Name: Llufu Yooplu Address: 220 Skylino Ni		~/ 1/1/
Name: Langu Your Address: 220 Skyling No. City: The Email: Dreff pin Langue (Print) How did you hear about us? Newspaper (Print)		~/ 1/1/
Name: Lufu Your Address: Skyling N Email: Deff pin Loses & After How did you hear about us? Newspaper (Print) (Check all that apply.) Newspaper (Online)	State: OVA Notice in Mail NCTCOG Website	Zip: 761/4
Name: Layla South Address: Styling No. City: Styling No. Email: Deff pin Langes (Print) (Check all that apply.) Newspaper (Print) (Check if you DO NOT want to receive public meeting notice	State: OVA Notice in Mail NCTCOG Website	Zip: 76//
Name: Lufu Your Address: DD Skyling No. City: Skyling No. Email: DR H J NW LHO SCS CO CHECK How did you hear about us? Newspaper (Print) (Check all that apply.) Newspaper (Online) Check if you DO NOT want to receive public meeting notice	State: OVA Notice in Mail NCTCOG Website	Zip: 76// Flyer from Library or City Hall E-mail
Name: Sufu South Address: Skylwo N Email: Deff pin (40 Ses & After the ses of the ses	State! Our Notice in Mail NCTCOG Website s. Other: Company/Organiza	Zip: 76// Flyer from Library or City Hall E-mail
Name: Layla South Address: Styling No. City: Styling No. Email: Deff pin Langes (Print) (Check all that apply.) Newspaper (Print) (Check if you DO NOT want to receive public meeting notice	State! Our Notice in Mail NCTCOG Website s. Other: Company/Organiza	Zip: 76// Flyer from Library or City Hall E-mail
Name: Lufu Your Address: DD Skyling No. City: Skyling No. Email: DR H J NW LHO SCS CO CHECK How did you hear about us? Newspaper (Print) (Check all that apply.) Newspaper (Online) Check if you DO NOT want to receive public meeting notice	State! Our Notice in Mail NCTCOG Website s. Other: Company/Organiza	Zip: 76// Flyer from Library or City Hall E-mail
Name: Sufus South Address: Job Skyling No. City: Skyling No. Email: Droff pin Lth Ses Co (After How did you hear about us? Newspaper (Print) (Check all that apply.) Newspaper (Online) Newspaper (Online) Name: TERESA Dickenson Address: 1715 GRAND AVE	State: Notice in Mail NCTCOG Website S. Other: Company/Organiza	Zip: 7/01// Flyer from Library or City Hall E-mail
Name: Sufu Soople Address: 2020 Skyling No. Email: Dreff pin Lth Ses Co After How did you hear about us? Newspaper (Print) (Check all that apply.) Newspaper (Online) Check if you DO NOT want to receive public meeting notice Name: TERESA Dickerson Address: 1715 GRAND AVE City: FT. Worth	State: Notice in Mail NCTCOG Website S. Other: Company/Organiza	Zip: 7/01// Flyer from Library or City Hall E-mail

PLEASE PRINT CLEARLY		
Name: Linda Paris	Company/Organizat	ion:
Address: 5812 Buchanan St		
City: FW	State: (X	zip: 76114
Email:		
How did you hear about us? Newspaper (Print) (Check all that apply.)	Notice in Mail	☐ Flyer from Library or City Hall
☐ Newspaper (Online) ☐ Check if you <u>DO NOT</u> want to receive public meeting notices		☐ E-mail
Name: Neal & Sue Owens	Company/Organizat	ion:
Address: 936 Banks		
COU BAVERS		
City: T(A)	State:	Zip: 7614
Email:		1011
How did you hear about us? Newspaper (Print)	☐ Notice in Mail	Flyer from Library or City Hall
(Check all that apply.) Newspaper (Online)	☐ NCTCOG Website	☐ E-mail
Check if you <u>DO NOT</u> want to receive public meeting notices.	Other: Word of	mouth
Name: Bic Ricey	Company/Organizat	ion:
Name: BILL RILEY Address: 100 E. WESTHONEDD	Company/Organizat	ion:
	Company/Organizat	ion:
	Company/Organizat	ion: Zip:
Address: 100 E. WESTHOREGED		
City: FT. WORTH Email: WCRICEY@THRRANTCOUNTY.COM How did you hear about us? Newspaper (Print)		
City: T. WORTH Email: WCRICEYETHRRANTCOUNTY. COM How did you hear about us? Newspaper (Print) (Check all that apply.) Newspaper (Online)	State: Notice in Mail NCTCOG Website	Zip: ☐ Flyer from Library or City Hall ☐ E-mail
City: FT. WORTH Email: WCRINGY@THRRANTCOUNTY.COM How did you hear about us? Newspaper (Print) (Check all that apply.) Newspaper (Online) Check if you DO NOT want to receive public meeting notices.	State: Notice in Mail NCTCOG Website Other:	Zip: ☐ Flyer from Library or City Hall ☐ E-mail 6 OF Proves
City: T. WORTH Email: WCRICEYETHRRANTCOUNTY. COM How did you hear about us? Newspaper (Print) (Check all that apply.) Newspaper (Online)	State: Notice in Mail NCTCOG Website	Zip: ☐ Flyer from Library or City Hall ☐ E-mail 6 OF Proves
City: FT. WORTH Email: WCRINGY@THRRANTCOUNTY.COM How did you hear about us? Newspaper (Print) (Check all that apply.) Newspaper (Online) Check if you DO NOT want to receive public meeting notices.	State: Notice in Mail NCTCOG Website Other:	Zip: Flyer from Library or City Hall E-mail
City: FT. WORTH Email: WCRILEY ETHRRANICOUNTY. COM How did you hear about us? Newspaper (Print) (Check all that apply.) Newspaper (Online) Check if you DO NOT want to receive public meeting notices. Name: David Brikett	State: Notice in Mail NCTCOG Website Other:	Zip: Flyer from Library or City Hall E-mail
City: FT. WORTH Email: WCRILEY ETHRRANICOUNTY. COM How did you hear about us? Newspaper (Print) (Check all that apply.) Newspaper (Online) Check if you DO NOT want to receive public meeting notices. Name: David Brikett	State: Notice in Mail NCTCOG Website Other:	Zip: Flyer from Library or City Hall E-mail
City: FT. WORTH Email: WICKINGY ETHRRANICOUNTY. COM How did you hear about us? Newspaper (Print) (Check all that apply.) Newspaper (Online) Check if you DO NOT want to receive public meeting notices. Name: David Brikett Address: 4000 Fossil (reck Bl.)	State: Notice in Mail NCTCOG Website Other: Company/Organizat	Zip: Flyer from Library or City Hall E-mail France France Jalff Associate
City: FT. WORTH Email: WICKINGY ETHRRANIC OUNTY. COM How did you hear about us? Newspaper (Print) (Check all that apply.) Newspaper (Online) Check if you DO NOT want to receive public meeting notices. Name: David Brikett Address: 4000 Fossil (reck Bld City: Ft Worth Email: Dorkett Chalft. Com How did you hear about us? Newspaper (Print) (Check all that apply.)	State: Notice in Mail NCTCOG Website Other: Company/Organizat	Zip: Flyer from Library or City Hall E-mail France France Jalff Associate
City: FT. WORTH Email: WCRILEYETHRRANTCOUNTY. COM How did you hear about us? Newspaper (Print) (Check all that apply.) Newspaper (Online) Check if you DO NOT want to receive public meeting notices. Name: David Brikett Address: 4000 Fossil (reck Bld City: Ft Worth Email: dburkett@halft.com	State: Notice in Mail NCTCOG Website Other: KHOWLEDG Company/Organizat	Zip: Flyer from Library or City Hall E-mail France France Jalff Associate Zip: 76137

PLEASE PRINT CLEARLY		
Name: Ben maous	Company/Organiza	tion: Struens Paint Bo
Address: 5416 Jacks boro Huy		¿ auto
City: Sonson Par IC	State: 7>	Zip: 76114
Email: stevenspla a gmoil. com		
How did you hear about us? Newspaper (Print) (Check all that apply.) Newspaper (Online) Check if you DO NOT want to receive public meeting notices	Notice in Mail NCTCOG Website Other:	☐ Flyer from Library or City Hall ☐ E-mail
Name: Rolling Falact	Company/Organiza	tion:
Address: 3123 Ridge True Cir.		
city: Mansfield	State:	Zip: 76063
Email:		
How did you hear about us? Newspaper (Print) (Check all that apply.) Newspaper (Online) Check if you DO NOT want to receive public meeting notices	☐ Notice in Mail ☐ NCTCOG Website ☐ Other:	☐ Flyer from Library or City Hall
Name: Parl Adamopalos	Company/Organiza	tion: St Demotitos
Address: 6821 Whithan Ave		Greek Crthodox (hu
City: FW	State:	zip: 76(33
Email: PJGREEKE Sbcglobal, NE		
How did you hear about us? Newspaper (Print) (Check all that apply.) Newspaper (Online) Check if you DO NOT want to receive public meeting notices	☐ Notice in Mail NCTCOG Website	☐ Flyer from Library or City Hall ☐ E-mail
Name: Colin DuBois	Company/Organizat	tion: Universal Field Service
Address: 6737 S 85th Fast Aug 14	1577 Midray Ro	
City: Addison	State:	Zip: 75001
Email: cdubois @ utsm a com		
How did you hear about us? (Check all that apply.) Newspaper (Online) Check if you DO NOT want to receive public meeting notices.	☐ Notice in Mail ☐ NCTCOG Website ☐ Other:	☐ Flyer from Library or City Hall ☐ E-mail

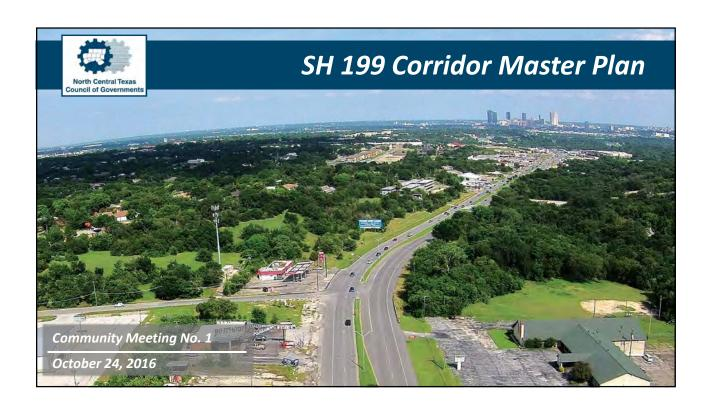
PLEASE PRINT CLEARLY		*	
Name: /Lyan /	MIES	Company/Organization	on: 7×207
Address: 250/ 5W	Loop 820		
City: FORT WORT	*	State: 7X	Zip: 76/33
Email: ryan hayes @	trootiga		
(Check all that apply.)	Newspaper (Print) Newspaper (Online)		☐ Flyer from Library or City Hall ☑ E-mail
Name: Balt 1		Other:Company/Organization	on:
Address: 1646 Sh	enna		
city: River Oa	Kg 4	State:	Zip: 76114
Email: Joy betty 0	500 glosa	y. nex	
(Check all that apply.)	Newspaper (Print) Newspaper (Online)	Notice in Mail NCTCOG Website Other:	☐ Flyer from Library or City Hall ☐ E-mail
Name: SMELIND Address: 22/8/	A TADMY	SorCompany/Organization	on:
City: FL LDO	52-4-4	State:	Zip: 76/64
Email:			<u> </u>
(Check all that apply)	lewspaper (Print) lewspaper (Online)	☑ Notice in Mail☑ NCTCOG Website	☐ Flyer from Library or City Hall ☐ E-mail
Check if you <u>DO NOT</u> want to rece	ive public meeting notices.	Other:	
Name: Mary Low	Martinez	Company/Organization	on: NiBererly Hills 1
Address: 4900 Terrai	ce Trail		
City: Fort Worth		State:	Zip: 76/14
Email: maryloum	rtnzagol.co	m	
(Check all that apply.)	lewspaper (Print)	☐ Notice in Mail ☐ NCTCOG Website	Flyer from Library or City Hall
☐ Check if you <u>DO NOT</u> want to rece	ive public meeting notices.	Other: //ex+	dobr tlourailman top

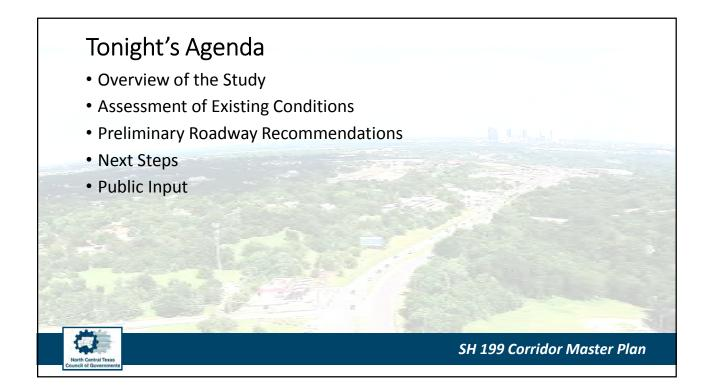
PLEASE PRINT CLEARLY	River Oaks, Texa
Name: Sr. Nicholas Haczellis	Company/Organization: St. Demetrios Goc
Address: 20 70 NW 7/5	31. Venetrios Gol
City: Fort Work TX	State: 7/ Zip: 7////
Email: finicholas@ stdemetrios. net	/ 0/ 5/
How did you hear about us? Newspaper (Print)	☐ Notice in Mail ☐ Flyer from Library or City Hall
(Check all that apply.) Newspaper (Online)	□ NCTCOG Website □ F-mail
Check if you <u>DO NOT</u> want to receive public meeting notices.	Other:
Name: John Cordany	Company/Organization:
Address: 2501 SW Coop 820	1201
City: Fact 11/antla	
1 DY VORIN	State: Zip: 16/33
Email:	
How did you hear about us? Newspaper (Print) (Check all that apply.)	☐ Notice in Mail ☐ Flyer from Library or City Hall
☐ Newspaper (Online) ☐ Check if you <u>DO NOT</u> want to receive public meeting notices.	☐ NCTCOG Website☐ E-mail☐ Other:
Name: Dea Whatley	Company/Organization:
Name: Dea Unatley Address: 4224 Woodlake Dy	Company/Organization:
Name: Dea Condition Of Address: 4224 wood lake Dy	
Name: Dea Whatley Address: 4224 woodlake Dr City: Fort work Email: Whorleydearayahoo.com	Company/Organization: State: Zip: 35
Name: Dea Land Ey Address: 4274 woodlake Dy City: Fart work Email: Woodleydearayahoo.com How did you hear about us? Newspaper (Print) (Check all that apply.)	Company/Organization: Zip: 35 Notice in Mail Flyer from Library or City Hall
Name: Dea Unat ley Address: 4274 woodlake Dy City: Fart work Email: What ley deavay a hoo com How did you hear about us? Newspaper (Print)	Company/Organization: State: Zip: 35
Name: Address: City: Fart wood dake Dy Email: Whorkey dear a yahoo com How did you hear about us? (Check all that apply.) Newspaper (Online)	Company/Organization: State: Zip: 35 35 Notice in Mail Flyer from Library or City Hall NCTCOG Website E-mail Other: Facchook
Name: Address: City: Fart word Email: What ey dear a yahoo . com How did you hear about us? Newspaper (Print) (Check all that apply.) Newspaper (Online) Check if you DO NOT want to receive public meeting notices.	Company/Organization: State: Zip: 3 5 Notice in Mail Flyer from Library or City Hall NCTCOG Website E-mail
Address: City: Fart word and a Ro Dy Email: What ey dear a yahoo com How did you hear about us? Newspaper (Print) (Check all that apply.) Newspaper (Online) Check if you DO NOT want to receive public meeting notices. Name: Vancy Franch Address: 240 (2000)	Company/Organization: State: Zip: 35 35 Notice in Mail Flyer from Library or City Hall NCTCOG Website E-mail Other: Facchook
Name: Address: City: Fart word a ke Dy Email: What ey dear a yahoo com How did you hear about us? Newspaper (Print) (Check all that apply.) Newspaper (Online) Check if you DO NOT want to receive public meeting notices. Name: Vancy Franch Address: 3412 Farmendows	Company/Organization: State: Zip: 35 35 Notice in Mail Flyer from Library or City Hall NCTCOG Website E-mail Other: +acebook Company/Organization:
Name: Address: City: Fart word a ke Dy Email: What ey dear a yahoo com How did you hear about us? Newspaper (Print) (Check all that apply.) Newspaper (Online) Check if you DO NOT want to receive public meeting notices. Name: Vancy Franch Address: 3412 Farmendows	Company/Organization: Zip: 7 3 5 Notice in Mail Flyer from Library or City Hall NCTCOG Website E-mail Other: 1 Company/Organization:
Address: City: Fort word and or com Email: Who dey dead you how com How did you hear about us? Newspaper (Print) (Check all that apply.) Newspaper (Online) Check if you DO NOT want to receive public meeting notices. Name: Vancy Franch Address: 2412 An Meadow 5 City: Fort Word Email: Newspaper (Print) How did you hear about us? Newspaper (Print)	Company/Organization: State: Zip: 35 Notice in Mail Flyer from Library or City Hall NCTCOG Website E-mail Other: Facebook Company/Organization: Zip: 76123
Address: 4274 Wood dake Dr City: Fort Word and Jake Dr Email: Wood ey dear a yahoo com How did you hear about us? Newspaper (Print) (Check all that apply.) Newspaper (Online) Check if you DO NOT want to receive public meeting notices. Name: Vancy Franch Address: 2412 An mendows City: Fort Word Email: Nefrench & Merch & Merch	Company/Organization: State: Zip:

PLEASE PRINT CLEARLY		River Oaks, Texas
Name: James Chanes	Company/Organiz	eation: USIC Utility Locure
Address: 2720 Watermark Dr Hace		as I C Utility locate
Trayer	V	
City: FT Worth	State: TX	Zip: 76/25
Email:		. (8/5)
How did you hear about us? (Check all that apply.) Newspaper (Print) Newspaper (Online)	Notice in MailNCTCOG Website	☐ Flyer from Library or City Hall ☐ E-mail
Check if you DO NOT want to receive public meeting notices	S. Other:	
Name: I Mes Mellel	Company/Organiza	ation: LH Meeter LAND ELC
Address: 2250 ACG Baco :	741/7	
	100	
City:	State:	Zip:
Email: LAMIMO Model-	NC COM	
How did you hear about us? Newspaper (Print) (Check all that apply.)	Notice in Mail	Flyer from Library or City Hall
☐ Newspaper (Online) ☐ Check if you <u>DO NOT</u> want to receive public meeting notices	☐ NCTCOG Website	☐ E-mail
Pablic meeting houses	. Uther:	
Name:		ition:
Name: Josje Godina	Company/Organiza	ition:
Name: Jose Godina		ition:
Name: Josje Godina		
Name: Josje Godina Address: 5401 Pomona Ave City: River Oaks	Company/Organiza	zip: 76/14
Name: Jose Godina Address: 540 Pomona Ave City: Riser Oaks Email: josegodina agmail. com How did you hear about us? Newspaper (Print)	Company/Organiza	Zip: 76/14
Name: Jose Godina Address: 540 Pomona Ave City: Rise Oaks Email: josegodina agmail. com How did you hear about us? Newspaper (Print) (Check all that apply.) Newspaper (Online)	State: Notice in Mail NCTCOG Website	
Name: Jose Godina Address: 540 Pomona Ave City: River Oaks Email: josegodina agmail.com How did you hear about us? Newspaper (Print) (Check all that apply.) Newspaper (Online) Check if you DO NOT want to receive public meeting notices.	State: Notice in Mail NCTCOG Website	Zip: 76/14 ☐ Flyer from Library or City Hall
Name: Jose Godina Address: 540 Pomona Ave City: Rise Oaks Email: josegodina agmail. com How did you hear about us? Newspaper (Print) (Check all that apply.) Newspaper (Online)	State: Notice in Mail NCTCOG Website	Zip: 76/14 Flyer from Library or City Hall E-mail
Name: Jose Godina Address: 540 Pomona Ave City: River Oaks Email: josegodina agmail.com How did you hear about us? Newspaper (Print) (Check all that apply.) Newspaper (Online) Check if you DO NOT want to receive public meeting notices.	State: Notice in Mail NCTCOG Website Other:	Zip: 76/14 Flyer from Library or City Hall E-mail
Name: Jose Godina Address: 540 Panana Ave City: River Oaks Email: Josegodina agmail.com How did you hear about us? Newspaper (Print) (Check all that apply.) Newspaper (Online) Check if you DO NOT want to receive public meeting notices. Name: Nam	State: Notice in Mail NCTCOG Website Other:	Zip: 76/14 Flyer from Library or City Hall E-mail
Name: Jose Godina Address: 540 Panana Ave City: River Oaks Email: Josegodina agmail.com How did you hear about us? Newspaper (Print) (Check all that apply.) Newspaper (Online) Check if you DO NOT want to receive public meeting notices. Name: Nam	State: Notice in Mail NCTCOG Website Other:	Zip: 76/14 Flyer from Library or City Hall E-mail
Name: Jose Godina Address: 540 Pomona Ave City: Rise Oaks Email: Josegodina agmail. com How did you hear about us? Newspaper (Print) (Check all that apply.) Newspaper (Online) Check if you DO NOT want to receive public meeting notices. Name: Nick Papaohn Address: Jalua Jan Address: Jan Address	State: Notice in Mail NCTCOG Website Other: Company/Organizat	Zip: 76/14 Flyer from Library or City Hall E-mail
Name: Jose Godina Address: 540 Pomona Ave City: Riser Oaks Email: Josegodina agmail.com How did you hear about us? Newspaper (Print) (Check all that apply.) Newspaper (Online) Check if you DO NOT want to receive public meeting notices. Name: Nick Papaph Address: Jacas Jac	State: Notice in Mail NCTCOG Website Other: Company/Organizat	Zip: 76/14 Flyer from Library or City Hall E-mail

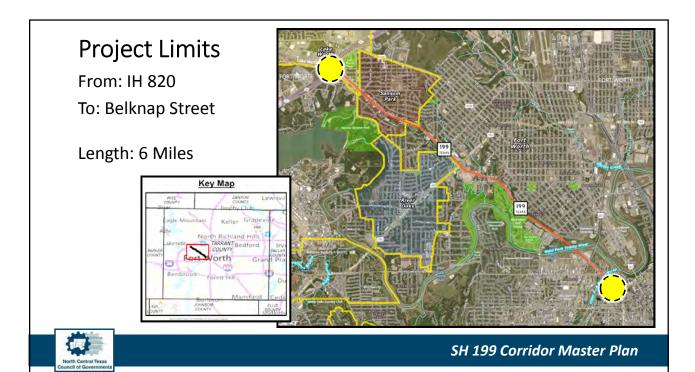
Atachment C

Presentation





Meeting Date: October 24, 2016 Attachment C - Presentation



Study Purpose and Goals

Provide a basis for preliminary design/engineering and develop a phased approach for making improvements to SH 199

Goals:

- Evaluate alternatives to maintain the flow of traffic through the corridor
- Provide transportation options for all modes
- Improve drainage
- Providing economic development opportunities
- Include context sensitive solutions principles and transportation engineering concepts to increase the livability in the corridor



Some Comments from Elected Officials and Staff

What is Great?

- Historical Context of the Corridor
- · Parks in the Area
- Adjacent Neighborhoods
- Vistas and Views
- Redevelopment Opportunities

What are the Challenges?

- Drainage
- Number and Size of Driveways
- Speed
- Traffic Volumes
- Pedestrian Access
- Making the Corridor Attractive to Businesses

What are the Opportunities?

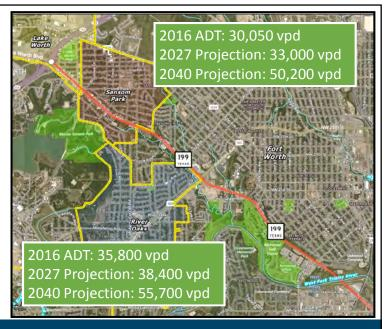
- Right-of-Way Width
- Increase Pedestrian/Bike Connectivity to Parks and Trails
- Consider a Park and Ride near IH 820
- More Mixed-Use Development



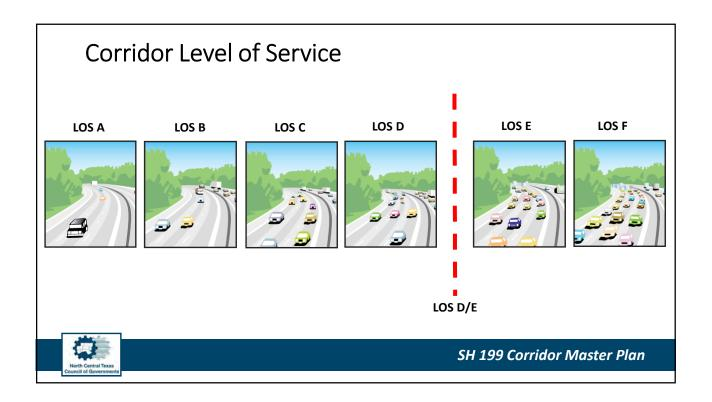


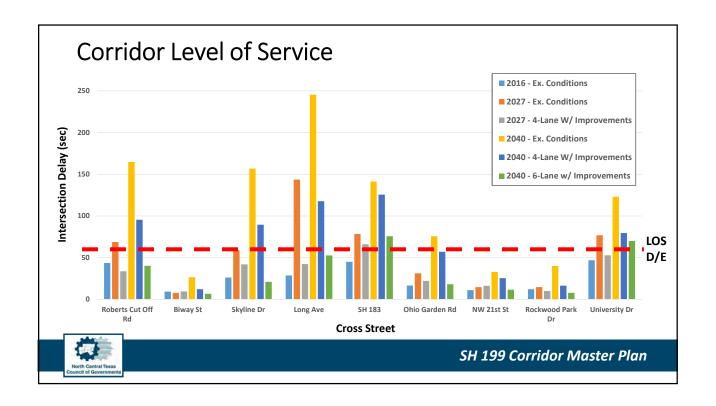
Corridor Volumes

- 2016 Average Daily Traffic (ADT) Based on Traffic Counts Taken in April 2016
- Projected 2027 and 2040 Traffic Volumes Based on NCTCOG Mobility 2040









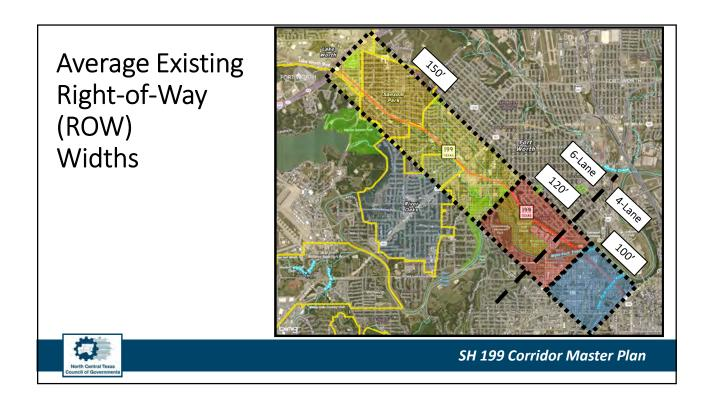
Recommended Number of Lanes

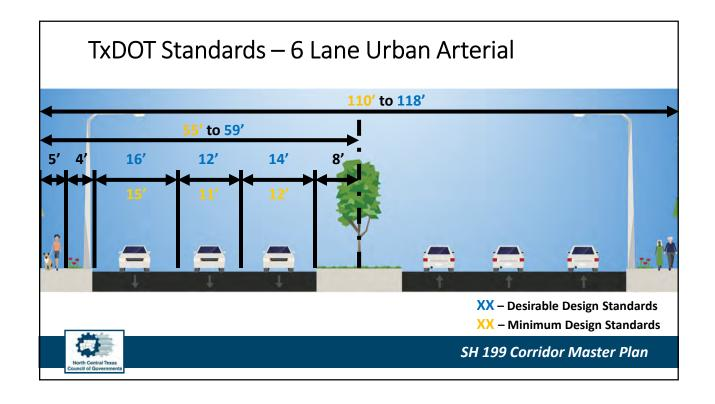
Based on 2040 Traffic Volumes:

- 6 lanes from IH 820 to University
- 4 lanes from University to Belknap









Typical Roadway Standards – Urban Arterial

			Desirable	Standards	Minimum	Standards
Location	Existing ROW Width	Proposed Number of Lanes	Roadway Section Width	Remaining ROW*	Roadway Section Width	Remaining ROW*
IH 820 to 21st St	150′	6	118′	32'	110′	40'
21 st St to University Dr	120′	6	118′	2′	110′	10′
University Dr to West Fork Trinity River	120′	4	94'	26'	88′	32'

^{*} Utilities would need to be accommodated in the remaining ROW



SH 199 Corridor Master Plan

Possible Options for Remaining Right-of-Way



Buffered Bike Lane and Enhanced Landscaping*



Sidepath* and Transit
Stops



Site Furnishings*



Wayfinding and Public Art*

* Enhancements would likely require funding by local governments



Next Steps

Evaluate Public Input

Develop Conceptual Design and Costs

Hold Additional Stakeholder Meetings

Hold Community Meeting in Early 2017

Finalize Recommendations and Final Report by July 2017



SH 199 Corridor Master Plan

Study Information and Contact

www.nctcog.org/PlanningProjects

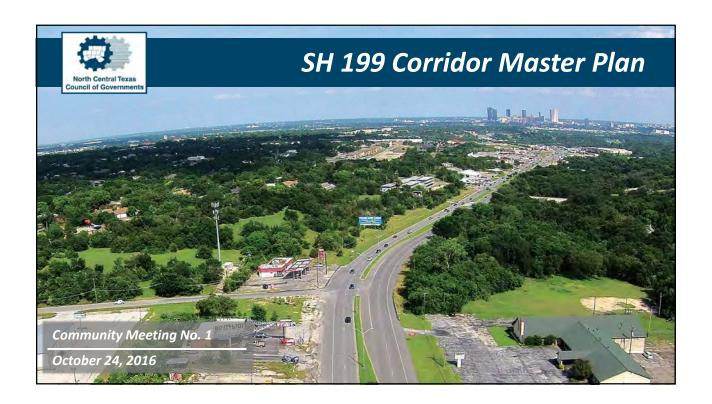
E-mail Comments and/or Questions to: transinfo@nctcog.org



What Do You Think?

- What is great about the corridor?
- What needs improvement and what would you fix?
- What features/elements/transportation would you like to see in the corridor?





Attachment D

Community Comments and Input Boards



Name Cal Restivo

SH 199 Public Meeting Comment Form

Organization Clearfork Bioyale (126
Address 560 Bretts Way Barleson, Tx 76026
Date 24 Oct 16
NSERT QUESTIONS>>>
Strongly support this Plan.
As a cyclist and representative for CFBC
I want to express our gratitude for what
your doing with this Plan and making such
a viable plan that will enhance expling and
pedestrian pethnoy in the Greet FW crec.
I also want to say as a transportation
manager for a local whose in FW worth
I fed its great plan, Anytime we
improve the SAFE Flow of Traffic thru an
orea we much better Off.
I support this multi-Faciled Project that
will improve the this area transmodisty

To submit comments or questions by mail, fax, or e-mail, please send to: North Central Texas Council of Governments, Transportation Department

P.O. Box 5888, Arlington, TX 76005-5888

Fax: (817) 640-3028

E-mail: transinfo@nctcog.org
Website: http://www.nctcog.org/trans



SH 199 Public Meeting Comment Form

Name	/
Organization Place 5 Ben3200k	City Council
Address 911 WINSCOTT Rd	BOBZOOK TX
Name P/ACE S $BENBROOK$ Address 911 Winscorr Rd Date 24 Der 2014	
INSERT QUESTIONS>>>	
Please provide written comments below:	
Strongly Support Plan Appreciate SigniFicant	Public outreach

To submit comments or questions by mail, fax, or e-mail, please send to: North Central Texas Council of Governments, Transportation Department P.O. Box 5888, Arlington, TX 76005-5888 Fax: (817) 640-3028

E-mail: transinfo@nctcog.org Website: http://www.nctcog.org/trans

North Central Texas Council of Governments	Community Meeting No. 1 - October 2016 State Highway 199 From Loop 820 to Belknap Street
Project Ideas, Visions, and Comments W	Protection property values Flowers / Klants Like Chisholm Pkwy. Whice place to spendtime W/ Bixing walking nature access = water features
Name:	Gorene Beck And MANNA
Address:	Brand Ave, FW, TX 76164
	E-mail Comments or Questions to: transinfo@nctcog.org

North Central Texas Council of Governments	Community Meeting No. 1 - October 2016 State Highway 199 From Loop 820 to Belknap Street	199 TEXAS
Project Ideas, Visions, and Comments	NW 21st Street intersection: Saint Demetrior Church entrance be affected by moving intersection up we are concerned about accessebility.	
Name:	Chris Kime, Father Nicholar Hadrells	
Address:	2020 NW 214 Street	
	E-mail Comments or Questions to: transinfo@nctcog.org	III-C-50

	Community Meeting No. 1 - October 2016
North Central Texas Council of Governments	State Highway 199 From Loop 820 to Belknap Street
Project Ideas, Visions, and Comments	Re: Sansom Park Area Need drainage problem Fixed. Will project have curb and Sutter along 1992
Name:	Connie Gallaway
Address:	owner Commercial Property

E-mail Comments or Questions to: transinfo@nctcog.org

North Central Texas Council of Governments	Community Meeting No. 1 - October 2016 State Highway 199 From Loop 820 to Belknap Street	199 TEXAS
Project Ideas, Visions, and Comments	No Bicycle Lane	
Name:	David Rattan	
Address:	5168 Circle Ridgedt West. 76114	Market and the second s
	E-mail Comments or Questions to: transinfo@nctcog.org	III-C-51

|--|


SH199 Corridor MASTER PLA

// LAT MOULD MOULLING TO CEE?

WHAT WOULD YOU LIKE TO SEE?

Open minded to the existency basiness for turn lanes and median crossings.

Don't woste space of confuse drivers of portestrions with dedicated bicyle lanes on the spaint system.



Examples:
Traffic Management
Drainage Systems
Economic Development
Multi-Modal Transportation

Constructon Imputer Hoise with future improvements. S Concern. Beautiful landscaping Shade trees Will Lit Rendway Lught sate Fed crossings Easy Access to lasts



Incertise for
existing builder,
Lighting Medica
Signage turn
Longs

Bus step inparents Shelto send water Padi

III-C-53

Crosswalks Horn-South Access. Want landscaping

Ho bikes
Soften Concerns

No paun shops No Car lots Remain Smill busines Small strops. LOCAL SUNES Family Friends Small shops Local Retail Ly Milytons.

Public Art

B From Daks

In field by Modolds

Dut door Spree

Banks






Trees Curb Access Management Crosswalks Sidowalks

SH199 Corridor North Central Texas Council of Governments NASTER PLANT

WHAT IS GREAT?

TRANS PURTITION LINKAGE


FIVER BENT of CAYSIAL SPEINE DEPLOPMENTS




SH199 Corridor North Central Texas Council of Government North Central Texas Council of Council

WHAT NEEDS IMPROVEMENT?

Examples:
Traffic Management
Drainage Systems
Economic Development
Multi-Modal Transportation





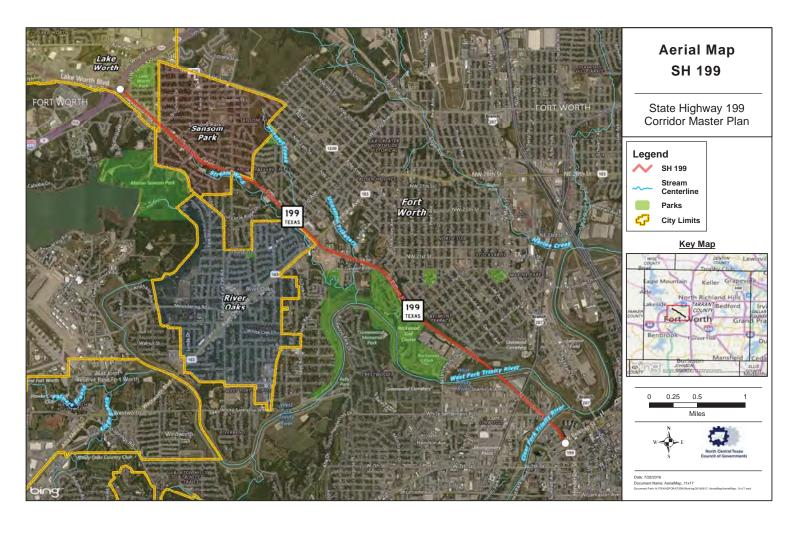
SIGNAL TINNAG SUGNI G PEAK PEASOS ON MITOL WIELSCOTTONS



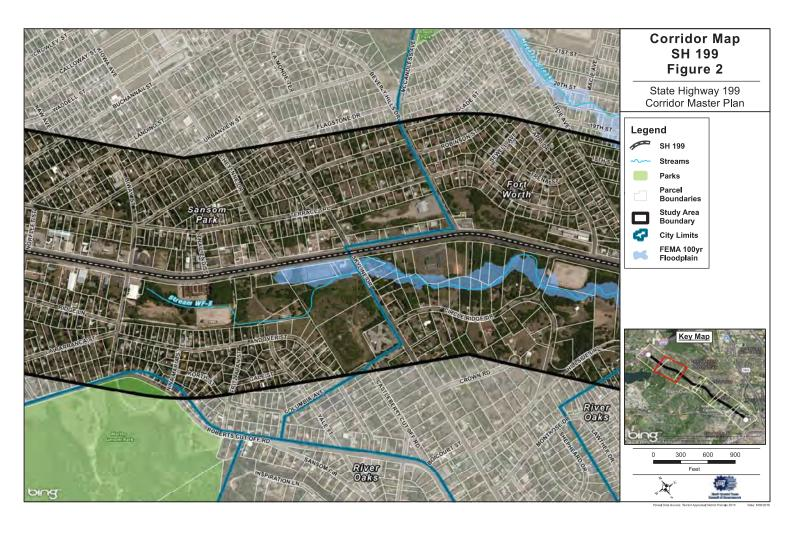
This Page Intentionally Left Blank.

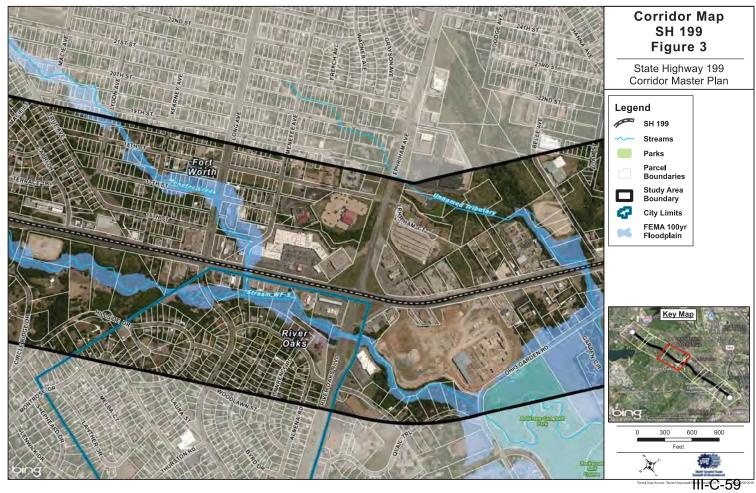
Attachment E

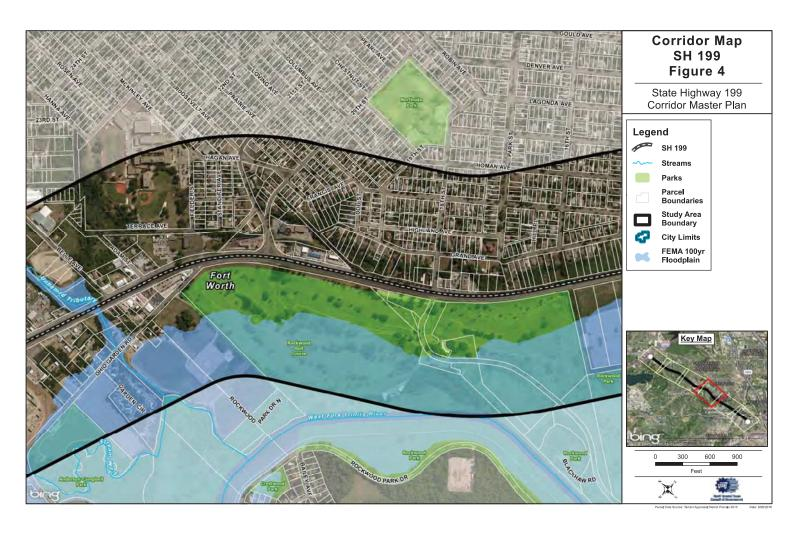
Displayed Maps

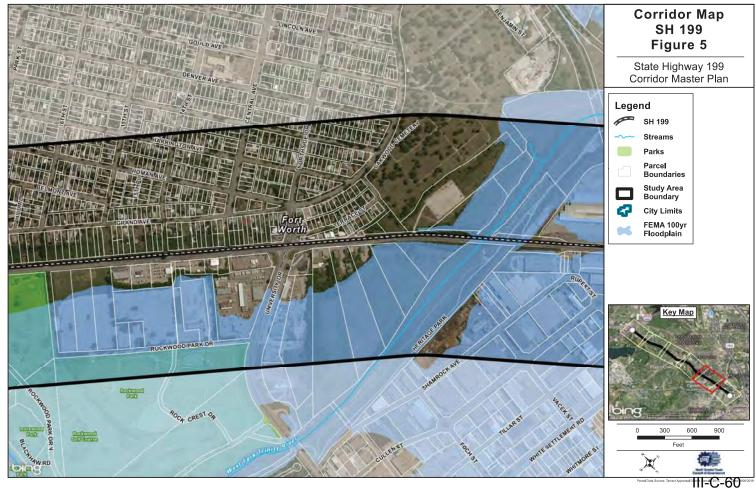


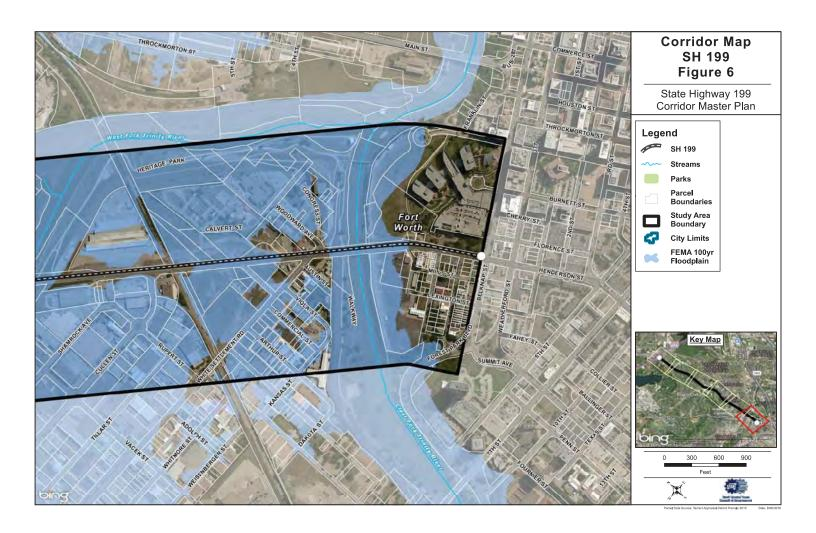












This Page Intentionally Left Blank.

State Highway 199 Corridor Master Plan

From IH 820 to Belknap Street

Community Meeting No. 2 May 31, 2017 Technical Memorandum

Submittal Date:

June 23, 2017

Prepared For:

North Central Texas Council of Governments

Prepared By:

Freese and Nichols, Inc.
4055 International Plaza, Suite 200
Fort Worth, Texas 76109
817-735-7300
Texas Registered Engineering Firm F-2144



1.0 COMMUNITY MEETING, MAY 31, 2017

The second community meeting was held on May 31, 2017, at River Oaks Community Center at 5300 Blackstone Drive, River Oaks, Texas 76144. The community meeting began at 6:15 p.m. and included a welcome and introduction from Dan Kessler [North Central Texas Council of Governments (NCTCOG)]. During the introduction, Dan Kessler explained the purpose of the NCTCOG organization and the intention of the State Highway (SH) 199 Corridor Master Plan to preserve the quality of life of the surrounding community.

After the welcome and introductions were completed, Sandy Wesch (NCTCOG) presented the limits, purpose, and goals of the SH 199 Corridor Master Plan. Next, Sandy reviewed the comments that elected officials and City staff have provided in stakeholder steering committee meetings leading up to the community meeting. Sandy continued by describing the existing average daily traffic volumes, the projected daily traffic volumes in 2040, the crash data within the study area between 2010 and 2014, and the existing right-of-way conditions. After the existing and projected daily traffic volumes were shared. Sandy described the need for SH 199 to be reconstructed with six lanes between Interstate Highway (IH) 820 and University Drive and four lanes between University Drive and Belknap Street. To meet Texas Department of Transportation standards, Sandy said that SH 199 will be reconstructed as an urban street with vertical curbs and sidewalks. Next, Sandy shared conceptual intersection layouts at major intersections such as Roberts Cut Off Road, SH 183, and University Drive. To acknowledge the comments that NCTCOG received during the previous community meetings, Sandy described the potential effects that the SH 199 project may have on local property owners. Sandy described a potential change in property access, location of median openings, and impacts during the construction phase of the project. Sandy continued the discussion of private property within the SH 199 study area by describing the four economic development nodes that the team identified. Finally, Sandy described the urban design concepts that the consultant team had developed within the corridor.



Figure 1. Sandy Wesch (NCTCOG) Presenting at Community Meeting No. 2

Source: Freese and Nichols, Inc., 2017

After the presentation, the attendees provided NCTCOG and the consultant team with verbal and written feedback. A summary of the received feedback is as follows:

- Support for improvements to SH 199
- Prefer to maintain residential and commercial driveway access to SH 199
- Improvements should be made to pedestrian accommodations along SH 199
- Improvements to median and parkway, as shown in urban design concepts, are preferred to the existing conditions of SH 199
- Prefer local restaurants and public meeting spaces
- Concerned about residential and commercial foundation integrity during construction phase
- Concerned about noise abatement and vehicular speeds during and after the construction phase
- Concerned about the impacts that the reconstruction of the right-of-way may have due to the proximity of some of the existing buildings and development to the right-of-way

The community meeting included approximately 55 total attendees, of which 41 signed in. The meeting concluded at 8:00 p.m. During the meeting, attendees continued to show favor toward the purpose and progress of the SH 199 Corridor Master Plan.

2.0 ATTACHMENTS

- A. Open House Announcement
- B. Sign-In Sheets
- C. Presentation
- D. Community Comments
- E. Displayed Maps

This Page Intentionally Left Blank.

Attachment A

Open House Announcement

SH 199 CORRI OPEN HOUSE WITH BRIEF PRESENTATION AT 6:15 PM

In 2016, a corridor master plan study for SH 199 was initiated by the North Central Texas Council of Governments in coordination with local governments and the Texas

Department of Transportation. The purpose of the study is to evaluate improvements to maintain the flow of traffic through the corridor. increase the livability in the corridor, provide transportation options for different users and improve drainage. The corridor master plan has also studied many elements such as intersection improvements,



North Central Texas

Council of Governments

urban design and economic development opportunities.

The recommendations for improvements to the SH 199 corridor (from IH 820 to downtown Fort Worth) will be presented. Maps and drawings of the proposed improvements will be on display for public review and comment during the Open House and staff from the project team will be available to answer questions about the recommendations.









NCTCOGtrans

WEDNESDAY, MAY 31, 2017

6-8PM

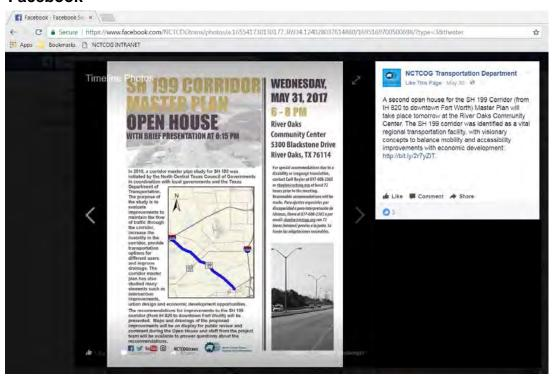
River Oaks Community Center 5300 Blackstone Drive River Oaks, TX 76114

For special accommodations due to a disability or language translation, contact Carli Baylor at 817-608-2365 or cbaylor@nctcog.org at least 72 hours prior to the meeting. Reasonable accommodations will be made. Para ajustes especiales por discapacidad o para interpretación de idiomas, llame al 817-608-2365 o por email: cbaylor@nctcoq.org con 72 horas (mínimo) previas a la junta. Se harán las adaptaciones razonables.



Social Media Posts

Facebook



Twitter



A second open house for the SH 199 Corridor (from IH 820 to downtown Fort Worth) Master Plan will take place tomorrow at the River Oaks Community Center. The SH 199 corridor was identified as a vital regional transportation facility, with visionary concepts to balance mobility and accessibility improvements with economic development. http://bit.ly/2r7yZiT.



This Page Intentionally Left Blank.

Attachment B

Sign-In Sheets

Wednesday, May 31, 2017 – 6:00 pm River Oaks Community Center River Oaks, Texas

PLEASE PRINT CLEARLY BOOMEr Company/Organization: 5915 Name: 10024 Address: Zip: 76185 City: State: oomer @ Email: How did you hear about us? □ Newspaper (Print) Notice in Mail ☐ Flyer from Library or City Hall (Check all that apply.) □ Newspaper (Online) □ NCTCOG Website □ E-mail Check if you **DO NOT** want to receive public meeting notices. Other: Company/Organization: Name: Address: City: State: Zip: Email: How did you hear about us? □ Newspaper (Print) ☐ Notice in Mail ☐ Flyer from Library or City Hall (Check all that apply.) □ Newspaper (Online) NCTCOG Website E-mail Check if you DO NOT want to receive public meeting notices. ☐ Other: Name: Company/Organization: Address: City: State: Zip: Email: How did you hear about us? □ Newspaper (Print) Notice in Mail ☐ Flyer from Library or City Hall (Check all that apply.) □ Newspaper (Online) NCTCOG Website □ E-mail Check if you DO NOT want to receive public meeting notices. Other: Name: Company/Organization: Address: City: State: Zip: Email: How did you hear about us? □ Newspaper (Print) ■ Notice in Mail ☐ Flyer from Library or City Hall (Check all that apply.) □ Newspaper (Online) □ NCTCOG Website □ E-mail Other: Check if you DO NOT want to receive public meeting notices.

Name: W W) elicen	Company/Organiza	tion:
Address: 612 101	ver luke De		
city: 71 W	7	State:	Zip: 76135
Email: WWCO	e FTW Con		
How did you hear about us? (Check all that apply.) Check if you <u>DO NOT</u> want	☐ Newspaper (Print) ☐ Newspaper (Online) to receive public meeting notices.	✓ Notice in Mail ☐ NCTCOG Website ☐ Other:	☐ Flyer from Library or City Hall ☐ E-mail
Name:		Company/Organiza	tion:
Address:			
City:		State:	Zip:
Email:			
How did you hear about us? (Check all that apply.) Check if you <u>DO NOT</u> want	☐ Newspaper (Print) ☐ Newspaper (Online) to receive public meeting notices.	☐ Notice in Mail ☐ NCTCOG Website ☐ Other:	☐ Flyer from Library or City Hal
Name:		Company/Organiza	tion:
Address:			
City:		State:	Zip:
Email:			
How did you hear about us? (Check all that apply.)	☐ Newspaper (Print)	☐ Notice in Mail	Flyer from Library or City Hall
	Newspaper (Online) to receive public meeting notices.	☐ NCTCOG Website☐ Other:	E-mail
	Newspaper (Online) to receive public meeting notices.	Other:	
Check if you <u>DO NOT</u> want			
Check if you <u>DO NOT</u> want Name:		Other:	
☐ Check if you <u>DO NOT</u> want Name: Address:		Other:Company/Organiza	tion:

PLEASE PRINT CLEARLY Name: Patricia I	-ngram Company	//Organization:
Address: 2201 True	Ave	
City: Fort Wor	+h State: Tx	Zip: 76//4
(Check all that annly)	vspaper (Print) Notice in vspaper (Online) NCTCOG public meeting notices. Other:	Website
Name:	Company	//Organization:
Address:		
City:	State:	Zip:
Email:		
(Check all that apply)	vspaper (Print) Notice in vspaper (Online) NCTCOG Dublic meeting notices.	Website E-mail
Name:	Company	/Organization:
Name: Address:	Company	/Organization:
	Company State:	/Organization:
Address:		
Address: City: Email: How did you hear about us? New (Check all that apply.)	State: /spaper (Print)	Zip: Mail
Address: City: Email: How did you hear about us? New (Check all that apply.) New	State: /spaper (Print)	Zip: Mail
City: Email: How did you hear about us? New (Check all that apply.) New Check if you DO NOT want to receive	State: /spaper (Print)	Zip: Mail
City: Email: How did you hear about us? New (Check all that apply.) New New Name: Address:	State: /spaper (Print)	Zip: Mail Flyer from Library or City Hall Website E-mail //Organization:
City: Email: How did you hear about us? New (Check all that apply.) New Check if you DO NOT want to receive	State: //spaper (Print)	Zip: Mail

PLEASE PRINT CLEARLY Name:	REALES	Company/Organiza	tion:
5 0	TEN HILL RI) h	SUPP
City: WESTENON	RTH VILLAGE	State:	Zip: 76/14
Email:			
How did you hear about us? (Check all that apply.) Check if you DO NOT want	☐ Newspaper (Print) ☐ Newspaper (Online) to receive public meeting notices.	☐ Notice in Mail ☐ NCTCOG Website ☐ Other:	☐ Flyer from Library or City Hall ☐ E-mail
Name: ARY Address: 321 P.	4 JEL COBBII	Company/Organiza	tion: ARVYSUED FIRE
city: Wal	R	State:	Zip: 74/00
Email:			
How did you hear about us? (Check all that apply.) Check if you DO NOT want	Newspaper (Print)Newspaper (Online)to receive public meeting notices.	☐ Notice in Mail ☐ NCTCOG Website ☐ Other:	☐ Flyer from Library or City Hall ☐ E-mail
Name:		Company/Organiza	tion:
Address:			
City:		State:	Zip:
Email:			
How did you hear about us? (Check all that apply.) Check if you DO NOT want	☐ Newspaper (Print) ☐ Newspaper (Online) to receive public meeting notices.	☐ Notice in Mail ☐ NCTCOG Website ☐ Other:	☐ Flyer from Library or City Hall ☐ E-mail
Name:		Company/Organiza	tion:
Address:			
City:	i i sui-un	State:	Zip:
Email:			
How did you hear about us? (Check all that apply.)	☐ Newspaper (Print)☐ Newspaper (Online)	☐ Notice in Mail ☐ NCTCOG Website	☐ Flyer from Library or City Hall

Name: (IRTIS HANAN	Company/Organiza	tion: TKOOT
Address: 2501 5W COUP 820		
City: FORT WORTH	State: TX	Zip: 76133
Email: C_ HANAN @ns.v.con		
How did you hear about us? Newspaper (Print) (Check all that apply.)	Notice in Mail	Flyer from Library or City Hall
☐ Newspaper (Online) ☐ Check if you <u>DO NOT</u> want to receive public meeting notices	☐ NCTCOG Website i. ☐ Other:	☐ E-mail
		4 110 1 114
Name: Mary Lon Martinez	Company/Organiza	tion: Ni Beverly Hills
Address: 4900 Terrace (vai)		
	<u> </u>	
City: FW	State:	zip: 76114
Email: maryloumrtnzadol.co	~	
How did you hear about us? Newspaper (Print)	☐ Notice in Mail	☐ Flyer from Library or City Hall
Check all that apply.)	□ NCTCOG Website	E-mail '
Check if you DO NOT want to receive public meeting notices	. Other:	
Name: Eric Fladager	Company/Organiza	tion: Cigot Fort Wor
Address: 200 Texas St.		
1112		
City: FortWast	State:	zip: 7610 >
Email: eric, Fladager a	fortworks to	2X05.90V
How did you hear about us? Newspaper (Print)	☐ Notice in Mail	☐ Flyer from Library or City Hall
(Check all that apply.) Newspaper (Online)	□ NCTCOG Website	E-mail
Check if you <u>DO NOT</u> want to receive public meeting notices	Other:	
Name:	Company/Organiza	tion:
Address:		
City:	State:	Zip:
Email:		
How did you hear about us? Newspaper (Print)	☐ Notice in Mail	☐ Flyer from Library or City Hall
Check all that apply.)	☐ NCTCOG Website	☐ E-mail
Check if you DO NOT want to receive public meeting notices	_	

PLEASE PRINT CLEARLY	. 1. /	0	" N/- A 1/
	ydick	Company/Organiza	tion: H/FW Realty
Address: 20(N,	Rupert St.		
City: Ffwort	-	State:	Zip: 76.107
	ckohfwcapit	1 0 - 1	16 10 1
How did you hear about us?	☐ Newspaper (Print)	☐ Notice in Mail	Flyer from Library or City Hall
(Check all that apply.)	☐ Newspaper (Online)	NCTCOG Website	☐ E-mail
Check if you DO NOT war	t to receive public meeting notices		
Name: Randy S	Kinner	Company/Organiza	tion: Tarao Courty
Address:]
City:		State:	Zip:
Email:		110	
How did you hear about us?	Newspaper (Print)	☐ Notice in Mail	Flyer from Library or City Hall
(Check all that apply.)	□ Newspaper (Online)	□ NCTCOG Website	☐ E-mail
Check if you <u>DO NOT</u> war	t to receive public meeting notices		
Name: Work	wood Slaz	Company/Organizat	tion:
Address: 16\$7	TRADY AVENC	Bec	MINT TELENCE
		N	FIRM, ASSOCITION
City: Foor W	0 6.46	State:	Zip: 76164
Email:			
How did you hear about us?	☐ Newspaper (Print)	☐ Notice in Mail	Flyer from Library or City Hall
(Check all that apply.)	Newspaper (Online)	☐ NCTCOG Website	E-mail
☐ Check if you <u>DO NOT</u> wan	t to receive public meeting notices		
Name:		Company/Organizat	tion:
Address:			
City:		State:	Zip:
Email:			

PLEASE PRINT CLEARLY			
Name: SANDR	J. KLIDA:	Company/Organiza	tion:
Address: 5 305	DAK MILL	D.P.	
City: FORT W	VORTH	State:	Zip: 76135
Email:	-1-1-	/	
How did you hear about us?	☐ Newspaper (Print)	Notice in Mail	☐ Flyer from Library or City Hall
(Check all that apply.)	□ Newspaper (Online)	NCTCOG Website	E-mait
Check if you <u>DO NOT</u> war	nt to receive public meeting notices.	Other:	
Name: Ray Bra	su les	Company/Organiza	tion:
Address: 5717 Jac	ks boro Huy		- H
	·	_	
City: Ft, Wort	4	State: TX	Zip: 76/14
Email: Paybrawles	reyshoo, con		
How did you hear about us?	☐ Newspaper (Print)	Notice in Mail	☐ Flyer from Library or City Hall
(Check all that apply.)	□ Newspaper (Online)	□ NCTCOG Website	☐ E-mail
Check if you DO NOT war	nt to receive public meeting notices.	☐ Other:	
Name: FRAN	K RILEY	Company/Organiza	tion: RILEY - PLUMBI
Address: 570H	ATIF AVE		<u> </u>
01-12	110/	<u> </u>	
City: / AKE	Wanth	State:	zip: 76/35
Email: PDM	221@ aol.co		10/33
How did you hear about us?	□ Newspaper (Print)	Notice in Mail	☐ Flyer from Library or City Hall
(Check all that apply.)	☐ Newspaper (Online)	NCTCOG Website	E-mail
☐ Check if you <u>DO NOT</u> wan	at to receive public meeting notices.	_	
Name:		Company/Organizat	tion:
Address:		3	
City:		State:	Zip:
Email:	w		
How did you hear about us?	☐ Newspaper (Print)	☐ Notice in Mail	☐ Flyer from Library or City Hall
3000	☐ Newspaper (Print) ☐ Newspaper (Online)	☐ Notice in Mail ☐ NCTCOG Website	☐ Flyer from Library or City Hall ☐ E-mail

PLEASE PRINT CLEARLY		C - 1 . DILL 1 001
Name: GORDON SMITH, DIRECTORO	Company/Organiza	tion: CITY OF TIVER OHN
Name: GORDON SMITH, DIRECTORO, Address: 4900 RIVER OARS BLVL)	,
City: RIVER OAKS	State: TEXAS	Zip: 76/14
Email: 65MITH @ RIVEROARS 7	Tr. Com	
How did you hear about us? Newspaper (Print) (Check all that apply.) Newspaper (Online) Check if you DO NOT want to receive public meeting notices.	☐ Notice in Mail	☐ Flyer from Library or City Hall ☐ E-mail ☐ PLANAING TEAM
Name: CURTIS BECK	Company/Organiza	tion:
Address: 1619 GRAND AUE		
City: FORT WORTH	State: TX	zip: 76164
Email:		
How did you hear about us? Newspaper (Print) (Check all that apply.) Newspaper (Online) Check if you DO NOT want to receive public meeting notices.	Notice in Mail NCTCOG Website Other:	☐ Flyer from Library or City Hall
Name (1 , 1/.	6	
Name: Chris Kime	Company/Organiza	tion: Flatchis LCP
Name: Chris Kime Address: 4713 Ranch View Rd	Company/Organiza	tion: Flaichis LCP
Address: 4713 Ranch View Rd	Company/Organiza	tion: Fenichis LCP
	Company/Organiza	zip: 76109
Address: 4713 Ranch View Rd		
City: Fort Worth Email: (Kime 2 e yahoo. com How did you hear about us? Newspaper (Print)	State: TX Notice in Mail	Zip: 76/0 9 ☐ Flyer from Library or City Hall
City: Fort Worth Email: (Kime 2 e Yahoo.com	State: Notice in Mail NCTCOG Website	Zip: 76109
Address: 4713 Ranch View Rd City: Fort Worth Email: (Kime 2 e Vahoo. com How did you hear about us? Newspaper (Print) (Check all that apply.) Newspaper (Online)	State: Notice in Mail NCTCOG Website	Zip: 76/0 9 Flyer from Library or City Hall E-mail
City: Fort Worth Email: (Kime 2 e yahoo. (om How did you hear about us? Newspaper (Print) (Check all that apply.) Newspaper (Online) Check if you DO NOT want to receive public meeting notices. Name: Hala Saad	State: Notice in Mail NCTCOG Website Other:	Zip: 76/0 9 Flyer from Library or City Hall E-mail
City: Fort Work Email: (Kime 2 e yahoo. com How did you hear about us? Newspaper (Print) (Check all that apply.) Newspaper (Online) Check if you DO NOT want to receive public meeting notices. Name: Hala Saad	State: Notice in Mail NCTCOG Website Other:	Zip: 76/0 9 Flyer from Library or City Hall E-mail
City: Fort Worth Email: (Kime 2 e yahoo. (om How did you hear about us? Newspaper (Print) (Check all that apply.) Newspaper (Online) Check if you DO NOT want to receive public meeting notices. Name: Hala Saad	State: Notice in Mail NCTCOG Website Other:	Zip: 76/0 9 Flyer from Library or City Hall E-mail
City: Fort Lock Email: (Kime 2 e yahoo. (om How did you hear about us? Newspaper (Print) (Check all that apply.) Newspaper (Online) Check if you DO NOT want to receive public meeting notices. Name: Hala Saaol Address: 414 Miles Sheek	State: Notice in Mail NCTCOG Website Other: Company/Organiza	Zip: 76/0 9 Flyer from Library or City Hall E-mail
City: Fort Work Email: (Kime 2 e yahoo.com How did you hear about us? Newspaper (Print) (Check all that apply.) Newspaper (Online) Check if you DO NOT want to receive public meeting notices. Name: Hala Sand Address: 214 Mile Sheet Email: halasaad & Sbcgloba How did you hear about us? Newspaper (Print)	State: TX Notice in Mail NCTCOG Website Other: Company/Organiza	Zip: 76/0 9 Flyer from Library or City Hall E-mail
City: Fort Worth Email: (Kime 2 e yahoo. com How did you hear about us? Newspaper (Print) (Check all that apply.) Newspaper (Online) Check if you DO NOT want to receive public meeting notices. Name: Hala Sand Address: 214 Mile Sheet Email: halasaad & Sbcgloba	State: Notice in Mail NCTCOG Website Other: Company/Organiza State: X Notice in Mail NCTCOG Website	Zip: 76/09 Flyer from Library or City Hall E-mail tion:

Wednesday, May 31, 2017 – 6:00 pm River Oaks Community Center River Oaks, Texas

PLEASE PRINT CLEARLY Name: Company/Organization: Address: City: State: Zip: EULESS Email: How did you hear about us? □ Newspaper (Print) □ Notice in Mail Flyer from Library or City Hall (Check all that apply.) □ Newspaper (Online) □ NCTCOG Website ☐ E-mail ☐ Check if you <u>DO NOT</u> want to receive public meeting notices. ☐ Other: Name: Company/Organization: Kenken our-men 407 Address: State: Zip:7010 City: ourtney renkencimail How did you hear about us? Newspaper (Print) ☐ Notice in Mail ☐ Flyer from Library or City Hall (Check all that apply.) Newspaper (Online) □ NCTCOG Website Check if you DO NOT want to receive public meeting notices. M Other: Company/Organization: Wo-th City: 76135 State: Zip: Email: How did you hear about us? Newspaper (Print) ☐ Notice in Mail ☐ Flyer from Library or City Hall (Check all that apply.) □ Newspaper (Online) □ NCTCOG Website ₩E-mail Check if you <u>DO NOT</u> want to receive public meeting notices. Other: Name: Company/Organization: Address: City: State: Zip: 76164 Email: How did you hear about us? Newspaper (Print) Notice in Mail ☐ Flyer from Library or City Hall (Check all that apply.) Newspaper (Online) □ NCTCOG Website ☐ E-mail Check if you DO NOT want to receive public meeting notices. Other:

Name: IF RESA			
TE PESA	DICKENSON	Company/Organizati	ion:
Address: 1715 GR	AND AVE		
City: FT. WORT	l .	State: 7	Zip: 76164
Email: +dickel	127@yahoo.com		
How did you hear about us? (Check all that apply.)	☐ Newspaper (Print) ☐ Newspaper (Online) t to receive public meeting notices.	Notice in Mail NCTCOG Website	☐ Flyer from Library or City Hall ☐ E-mail
Name: Mike	Costan CA	Company/Organizati	ion:
Address: 4324	GARIAND		
City: LANTON	1 Cdy	State:	Zip: 7(17
Email: Mikee		3MAIL - COM	J
How did you hear about us? (Check all that apply.) Check if you DO NOT want	Newspaper (Print) Newspaper (Online) t to receive public meeting notices.	Notice in Mail NCTCOG Website Other:	☐ Flyer from Library or City Hall ☐ E-mail
Name: WALTER	- BOWER	Company/Organizati	ion: City of LAKE WORT
Address:			
Address: City:		State:	Zip:
		State:	
Email: How did you hear about us?	□ Newspaper (Print)□ Newspaper (Online)	State: Notice in Mail NCTCOG Website	
City: Email: How did you hear about us? (Check all that apply.)		☐ Notice in Mail	Zip:
City: Email: How did you hear about us? (Check all that apply.)	Newspaper (Online)	☐ Notice in Mail ☐ NCTCOG Website	Zip: Flyer from Library or City Hall E-mail
City: Email: How did you hear about us? (Check all that apply.) Check if you DO NOT want Name:	Newspaper (Online)	☐ Notice in Mail ☐ NCTCOG Website ☐ Other:	Zip: Flyer from Library or City Hall E-mail
City: Email: How did you hear about us? (Check all that apply.) Check if you DO NOT want Name:	Newspaper (Online) to receive public meeting notices.	☐ Notice in Mail ☐ NCTCOG Website ☐ Other:	Zip: Flyer from Library or City Hall E-mail
City: Email: How did you hear about us? (Check all that apply.) Check if you DO NOT want Name: Address: 2243	Newspaper (Online) to receive public meeting notices. GUNTER SALLS BORO	□ Notice in Mail □ NCTCOG Website □ Other: Company/Organizati	Zip: Flyer from Library or City Hall E-mail On: GUNTER MM

Name: Dan + Connie McPlerson	Company/Organization:
Address: 4833 Terrace Trail	
city: Fort Work	State: 7k Zip: 76114
Email:	
How did you hear about us? Newspaper (Print) (Check all that apply.) Newspaper (Online) Check if you DO NOT want to receive public meeting notices.	Notice in Mail
Name: JENIFER REINER	Company/Organization: DUNAMAT
Address: 550 BAILEY AVE STE 40	00
City: FURT WORTH TX	State: Zip: 76107
Email: UREINERC DUNAWATASOCIA	TES, COM
How did you hear about us? Newspaper (Print) (Check all that apply.) Newspaper (Online) Check if you DO NOT want to receive public meeting notices.	☐ Notice in Mail ☐ Flyer from Library or City Hall ☐ NCTCOG Website ☐ E-mail ☐ Other: FW NEWSCETTER
Name: 126 bert & Bobbie Armstra	0
ICONELL A HOODIELLINGTED	ong Company/Organization:
Address: 5005 Terrace Trail	5,7 Company/Organization:
	State: 7x, Zip: 76114
Address: 5005 Terrace Trail	
City: Sonsom Park	
Address: 5005 Terrace Trail City: Sansom Park Email: How did you hear about us? (Check all that apply.) Newspaper (Print) Newspaper (Online)	State: 7x . Zip: 76/14 Notice in Mail
City: Sanson Park Email: How did you hear about us? Newspaper (Print) (Check all that apply.) Newspaper (Online) Check if you DO NOT want to receive public meeting notices.	State: 7x . Zip: 76/14 Notice in Mail
City: Sons Terrace Troil City: Sonsom Park Email: How did you hear about us? Newspaper (Print) (Check all that apply.) Newspaper (Online) Check if you DO NOT want to receive public meeting notices.	State: 7x . Zip: 76/14 Notice in Mail
City: Sons Terrace Trail City: Sonsom Park Email: How did you hear about us? Newspaper (Print) (Check all that apply.) Newspaper (Online) Check if you DO NOT want to receive public meeting notices. Name: Sam Wesschler Address: 7312 73.shop CT	State: 7x . Zip: 76/14 Notice in Mail Flyer from Library or City Hall NCTCOG Website E-mail Other: Company/Organization: C. T. T.T. Worra.

Wednesday, May 31, 2017 – 6:00 pm River Oaks Community Center River Oaks, Texas

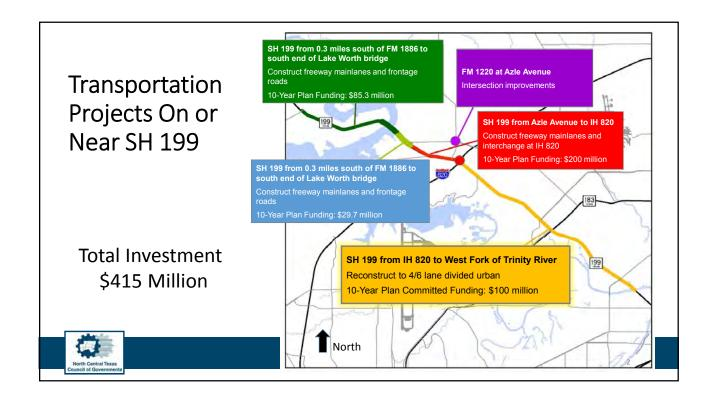
PLEASE PRINT CLEARLY Company/Organization: / Name: Address: ircle City: State: Email: How did vou hear about us? □ Newspaper (Print) Notice in Mail ☐ Flyer from Library or City Hall (Check all that apply.) □ Newspaper (Online) NCTCOG Website E-mail North Tx Business Daily Check if you <u>DO NOT</u> want to receive public meeting notices. Company/Organization: Name: Address: City: State: 760)0 Email: How did you hear about us? Newspaper (Print) ☐ Notice in Mail Flyer from Library or City Hall (Check all that apply.) Newspaper (Online) □ NCTCOG Website ☐ E-mail Check if you DO NOT want to receive public meeting notices. X Other: Name: Company/Organization: FWTA Address: Fort Wark City: State: 76102 Zip: Phil. dupler @ futa.ora Email: How did you hear about us? Newspaper (Print) ☐ Notice in Mail ☐ Flyer from Library or City Hall (Check all that apply.) Newspaper (Online) □ NCTCOG Website ☑ E-mail Check if you <u>DO NOT</u> want to receive public meeting notices. Other: Name: Company/Organization: Address: City: State: Zip: 99 conner@sucquosal. net Email: How did you hear about us? Newspaper (Print) ■ Notice in Mail ☐ Flyer from Library or City Hall (Check all that apply.) Newspaper (Online) □ NCTCOG Website E-mail Check if you <u>DO NOT</u> want to receive public meeting notices. ☐ Other:

PLEASE PRINT CLEARLY		
Name: Sherry Unger	Company/Organizat	tion: Seal Muster
Address: 4455 Camp Bowie Blud, #	-114-69	
<u>'</u>		
city: Fort worth	State: TX	zip: 76107
Email: Sherry O Se almaster. com	~	,
How did you hear about us? Newspaper (Print) (Check all that apply.)	Notice in Mail	Flyer from Library or City Hall
☐ Newspaper (Online) ☐ Check if you <u>DO NOT</u> want to receive public meeting notices.		☐ E-mail
111 511		Non.
TOTT STAMPED	Company/Organizat	uon:
Address: 5416 AVWMN (ACV)		
(0)		0.
City: YW	State:	Zip: Helog
Email: tom@mosaicsp.com		
How did you hear about us? Newspaper (Print) (Check all that apply.)	Notice in Mail	Flyer from Library or City Hall
☐ Newspaper (Online)	NCTCOG Website	E-mail
Check if you <u>DO NOT</u> want to receive public meeting notices.		
	Company/Organizat	tion: T.D. T
11		tion: I.D. I
Name: WILK KARANGES		tion: I.D. I
Name: WILK KARANGES Address: 930 W. FIW + 54.		zip: 7/10 Z
Name: WILK KARANGES Address: 930 W. FIW + 54.	Company/Organizat	
Name: MILK KARANGES Address: 930 W. FILL + 54. City: FONT WOLLH Email: NICKO IDI-TX - COM How did you hear about us? Newspaper (Print)	Company/Organizat	
Name: MILK KARANGES Address: 930 W. FILL + 54. City: FONT WOLL + Email: NICK DIDI-TX - COM How did you hear about us? Newspaper (Print) (Check all that apply.) Newspaper (Online)	Company/Organizat	zip: 7/102
Name: MILK KARANGES Address: 930 W. FILL + 5+. City: FONT WOLLL Email: NICK DIDI-TX - Com How did you hear about us? Newspaper (Print) (Check all that apply.) Newspaper (Online) Check if you DO NOT want to receive public meeting notices.	Company/Organizat State: Notice in Mail NCTCOG Website Other:	Zip: 7/10 Z Flyer from Library or City Hall E-mail
Name: MILK KARANGES Address: 930 W. FILL + 5+. City: FONT WOLL + Email: NILK DIDI-TX - COM How did you hear about us? Newspaper (Print) (Check all that apply.) Newspaper (Online) Check if you DO NOT want to receive public meeting notices. Name: Hattie Barrier	Company/Organizat	Zip: 7/10 Z Flyer from Library or City Hall E-mail
Name: MILK KARANGES Address: 930 W. FILL + 5+. City: FONT WOLLA Email: NILKO 1D1-TX - CDM How did you hear about us? Newspaper (Print) (Check all that apply.) Newspaper (Online) Check if you DO NOT want to receive public meeting notices.	Company/Organizat State: Notice in Mail NCTCOG Website Other:	Zip: 7/10 Z Flyer from Library or City Hall E-mail
Name: MILK KARANGES Address: 930 W. FILL + 54. City: FONT WOLL + 54. Email: NILKO DI-TX - COM How did you hear about us? Newspaper (Print) (Check all that apply.) Newspaper (Online) Check if you DO NOT want to receive public meeting notices. Name: A + HILE BARNET Address: 77 24 5 Kylane	Company/Organizat State: Notice in Mail NCTCOG Website Other: Company/Organizat	Zip: 7/10 Z Flyer from Library or City Hall E-mail
Name: MILK KARANGES Address: 930 W. FIW + 54. City: FONT WOLL HOW LICENSTITUTE (Check all that apply.) Check if you DO NOT want to receive public meeting notices. Name: FATHE BARNET Address: 77 24 SKALANE L	Company/Organizat State: Notice in Mail NCTCOG Website Other:	Zip: 7/10 Z Flyer from Library or City Hall E-mail
Name: MILK KARANGES Address: 930 W. FILL + 54. City: FONT WOLL + 54. Email: NILKO DI-TX - COM How did you hear about us? Newspaper (Print) (Check all that apply.) Newspaper (Online) Check if you DO NOT want to receive public meeting notices. Name: A + HILE BARNET Address: 77 24 5 Kylane	Company/Organizat State: Notice in Mail NCTCOG Website Other: Company/Organizat	Zip: 7/102 Flyer from Library or City Hall E-mail tion: 72/ Gellrar Co PROPERTIE
Name: MILK KARANGES Address: 930 W. FIW + 54. City: FONT WOLL HOW LICENSTITUTE (Check all that apply.) Check if you DO NOT want to receive public meeting notices. Name: FATHE BARNET Address: 77 24 SKALANE L	Company/Organizat State: Notice in Mail NCTCOG Website Other: Company/Organizat	Zip: 7/102 Flyer from Library or City Hall E-mail tion: 72/ Gellrar Co PROPERTIE

Attachment C

Presentation





Meeting Date: May 31, 2017

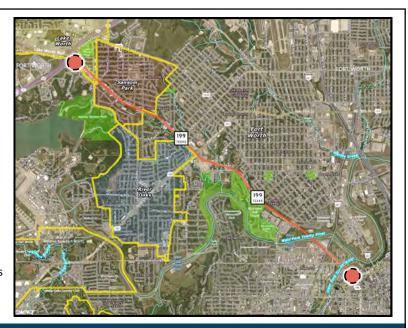
Study Overview

Limits: IH 820 to Belknap

Length: 6 Miles

Scope

- Existing Conditions Analysis
- Traffic Assessment
- Economic Market Analysis
- Stakeholder and Public Involvement
- Corridor Design and Operation
 - o Drainage Assessment
 - o Urban Design/Streetscape Alternatives
 - o Multi-Modal Safety





SH 199 Corridor Master Plan

Study Purpose and Goals

Provide a basis for the future design of the roadway and develop a phased approach for making improvements to SH 199

Goals:

- Evaluate alternatives to maintain the flow of traffic through the corridor
- Provide transportation options for all modes
- Improve drainage
- Provide economic development opportunities



SH 199 Corridor Master Plan

Challenges and Opportunities

What is Great?

- Historical Context of the Corridor
- Parks in the Area
- Adjacent Neighborhoods
- Vistas and Views
- Redevelopment Opportunities

What are the Challenges?

- Traffic Volumes
- Drainage
- Topography
- Number and Size of Driveways
- Speed
- Safety
- Pedestrian Access
- Making the Corridor Attractive to Businesses
- Adjacency to Park Land and a Historic Neighborhood

What are the Opportunities?

- Right-of-Way Width
- Increase Pedestrian/Bike Connectivity to Parks and Trails
- Park and Ride near IH 820
- More Mixed-Use Development
- Enhanced Urban Design



SH 199 Corridor Master Plan

Traffic Data

2016 Average Daily Traffic ¹ 30,050 to 35,800 vpd

2040 Projections² 50,200 to 55,700 vpd

Crash Data (2010-2014)

- 1,191 vehicle crashes with 9 fatalities
- 18 pedestrian related crashes with 3 fatalities
- 3 bicycle related crashes with 0 fatalities

VPD = vehicles per day

- $^{\rm 1}$ Based on Traffic Counts Taken in April 2016
- ² Projected Traffic Volumes Based on NCTCOG *Mobility 2040*





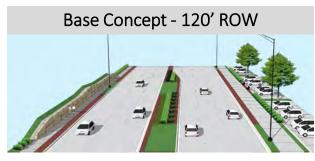
SH 199 Corridor Master Plan

Proposed Improvements

- Reconstruct and widen the existing roadway
 - 6 lanes from IH 820 to University Drive/Northside Drive
 - 4 lanes from University Drive/ Northside Drive to Belknap Street
- Convert rural cross section (open drainage ditches) to urban (curb and gutter with wide sidewalks)

No significant purchases of land (right-of-way) are anticipated







SH 199 Corridor Master Plan

Meeting Date: May 31, 2017

Conceptual Intersection Layouts







SH 199 Corridor Master Plan

Potential Effects to Properties Along SH 199

- Change to property access
- Change in locations of median openings
- Construction impacts will suggest that TxDOT explore quarterly meetings with property owners

These will be addressed by TxDOT during the preliminary engineering and environmental process



SH 199 Corridor Master Plan

Potential Economic Development Nodes

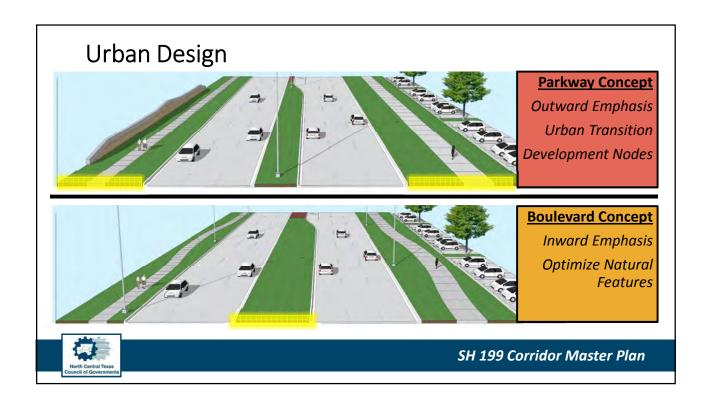
- Conducted market assessment within trade area
- Reviewed projected industry and corridor trends
- Completed parcel-by-parcel analysis by studying zoning, land use, topography, land values, land assembly, and ownership type
- High nodal development potential

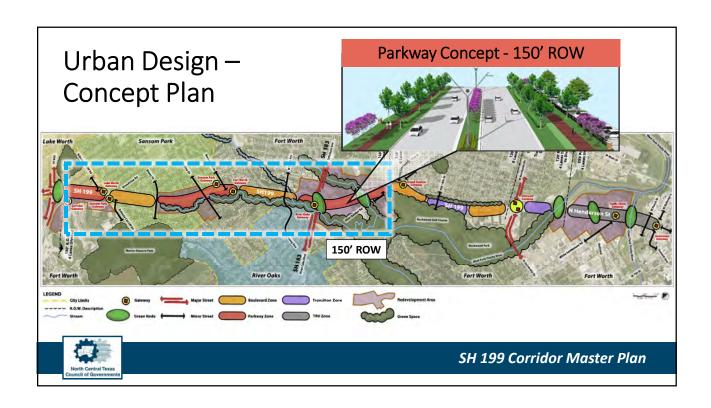


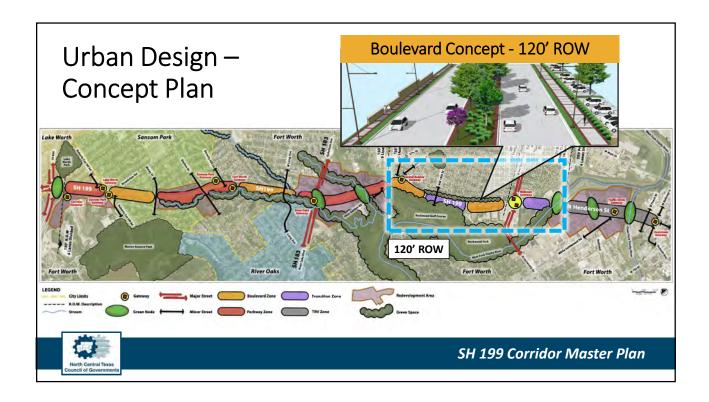


SH 199 Corridor Master Plan

Urban Design Base Concept Parkway Concept Boulevard Concept SH 199 Corridor Master Plan







Stakeholder and Public Involvement

- Stakeholder Steering Committee Meetings
- Stakeholder meetings with staff and elected officials
- Community Meeting #1 October 2016
- Numerous presentations including:
 - o Coffee and Conversation with Mayor Barnett
 - Fort Worth Pedestrian and Bicycle Advisory Commission
 - o Samsom Park Annual Business Luncheon
 - o Fort Worth City Council
 - o Tarrant County Commissioners Court





SH 199 Corridor Master Plan

Next Steps

- Finalize recommendations and cost estimates
- Prepare final report
- Work with TxDOT to initiate preliminary engineering and environmental process for the project



SH 199 Corridor Master Plan

What Do You Think About..

- Roadway Design
- Urban Design
- Economic Development Opportunities



SH 199 Corridor Master Plan

Meeting Date: May 31, 2017

Study Information and Contact www.nctcog.org/PlanningProjects E-mail Comments and/or Questions to: transinfo@nctcog.org SH 199 Corridor Master Plan



This Page Intentionally Left Blank.

Attachment D

Community Comments and Input Boards



Public Meeting Comment Form

Instructions:

- 1. Please mark the box indicating whether you would like to make an oral comment, a written comment, or both oral and written comments.
- 2. Please fill in your name and affiliation as well as the date and location of meeting.
- 3. If you are submitting a written comment, please write your comment on this form.
- 4. Please return this form to an NCTCOG employee at the registration desk.

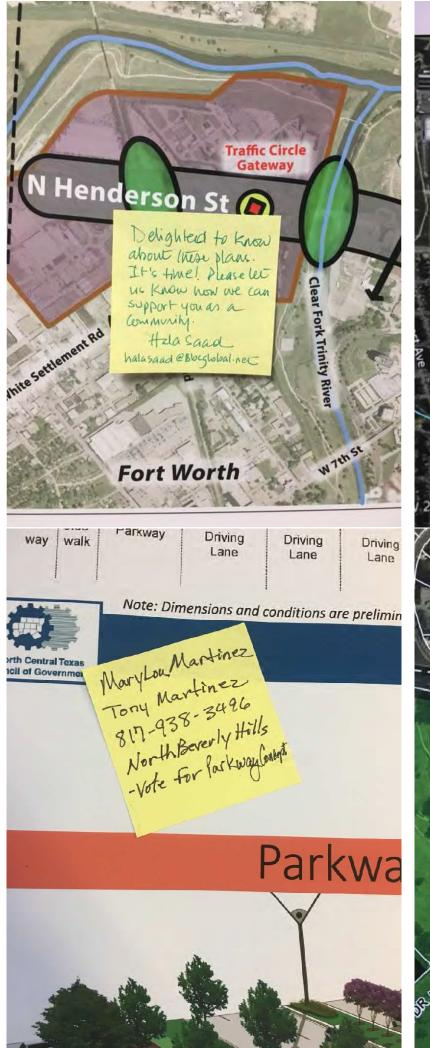
4. If lease fetall this form to all No 1000 employee at the regionation desic.
 I wish to make an oral comment at the public meeting I wish to submit a written comment at the public meeting I wish to make both oral and written comments at the public meeting
Name Bill Bosmer Organization 5915 Jacks Boizes Hallus Ltb.
Organization 5915 JACKSBORES HIGHWAY Ltb.
Date 5 - 31 - 17
Meeting Location 12 yer Obks
Please provide written comments below:
DISPLAYED EZ STUDY AREA I
SHIPP & ROBERTS CUT-OFF

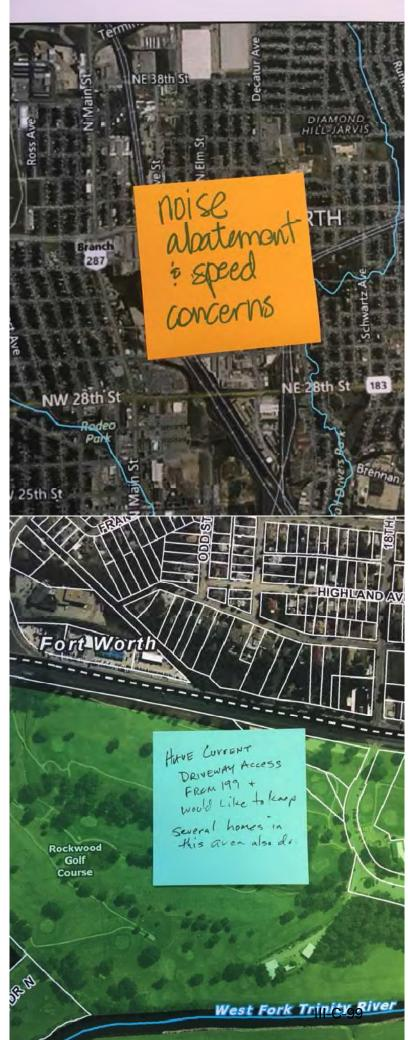
To submit comments or questions by mail, fax, or e-mail, please send to:

North Central Texas Council of Governments, Transportation Department

P.O. Box 5888, Arlington, TX 76005-5888 Phone: (817) 695-9240 Fax: (817) 640-3028

E-mail: transinfo@nctcog.org Website: http://www.nctcog.org/trans

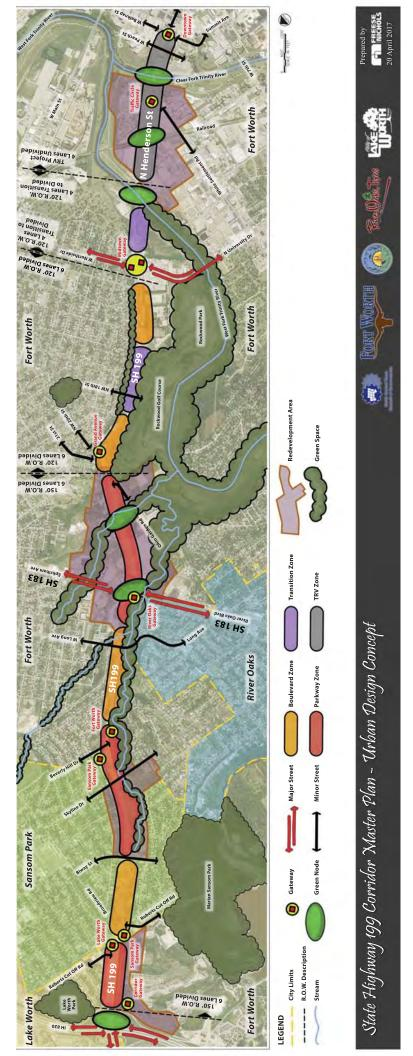


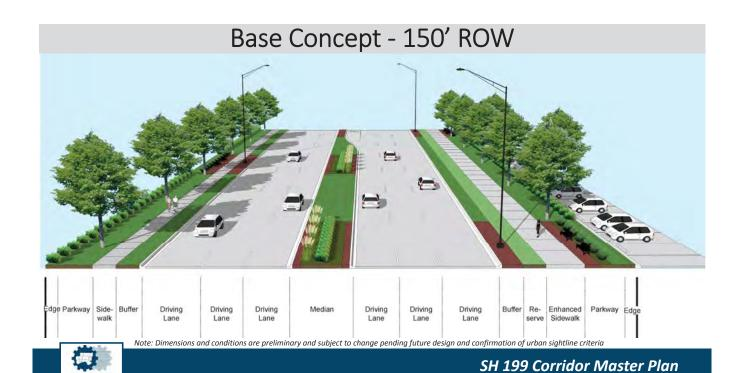


This Page Intentionally Left Blank.

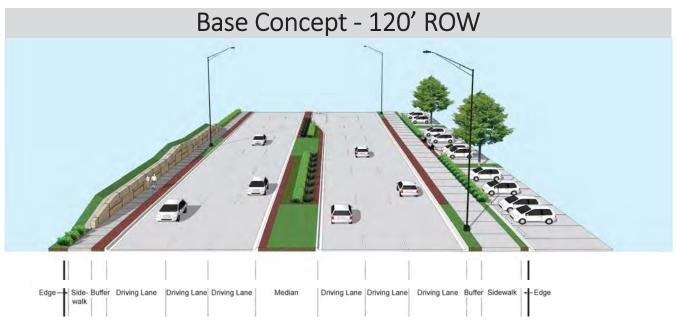
Attachment E

Displayed Maps





Note: Dimensions and conditions are preliminary and subject to change pending future design and confirmation of urban sightline criteria



Note: Dimensions and conditions are preliminary and subject to change pending future design and confirmation of urban sightline criteria


SH 199 Corridor Master Plan

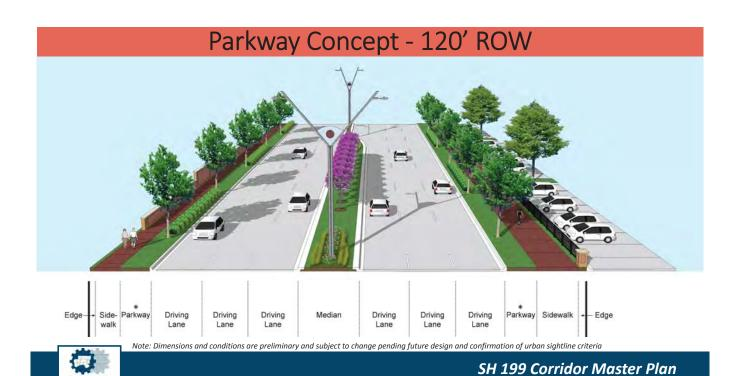




Note: Dimensions and conditions are preliminary and subject to change pending future design and confirmation of urban sightline criteria

SH 199 Corridor Master Plan





Parkway Concept - 120' ROW

Note: Dimensions and conditions are preliminary and subject to change pending future design and confirmation of urban sightline criteria

Boulevard Concept - 150' ROW



Note: Dimensions and conditions are preliminary and subject to change pending future design and confirmation of urban sightline criteria

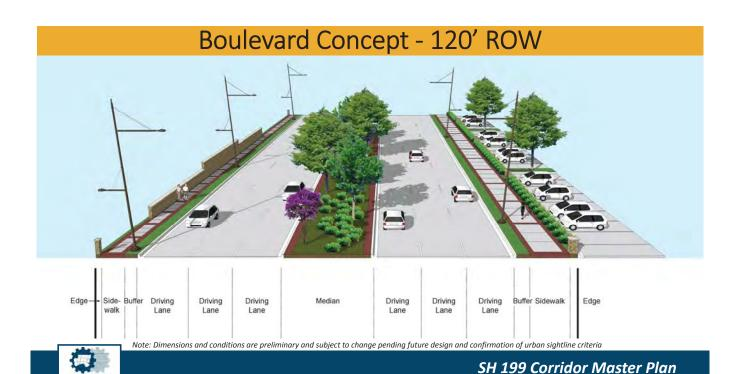
North Central Texas Council of Governments

SH 199 Corridor Master Plan

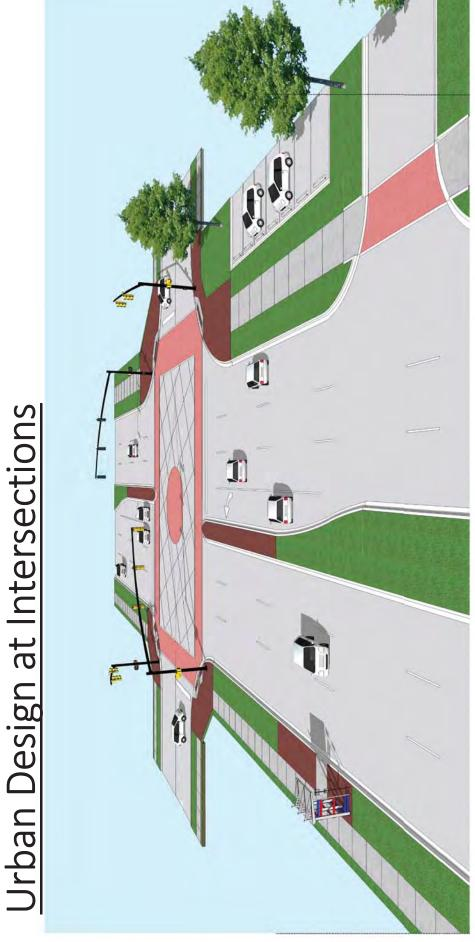
Boulevard Concept - 150' ROW



North Central Texas Council of Governments

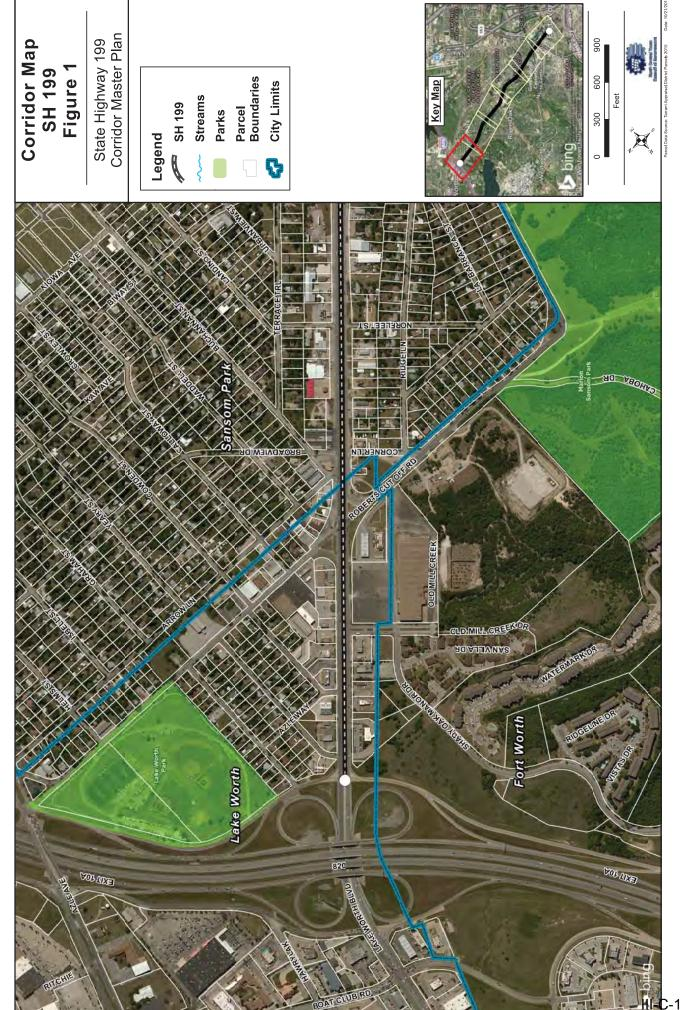


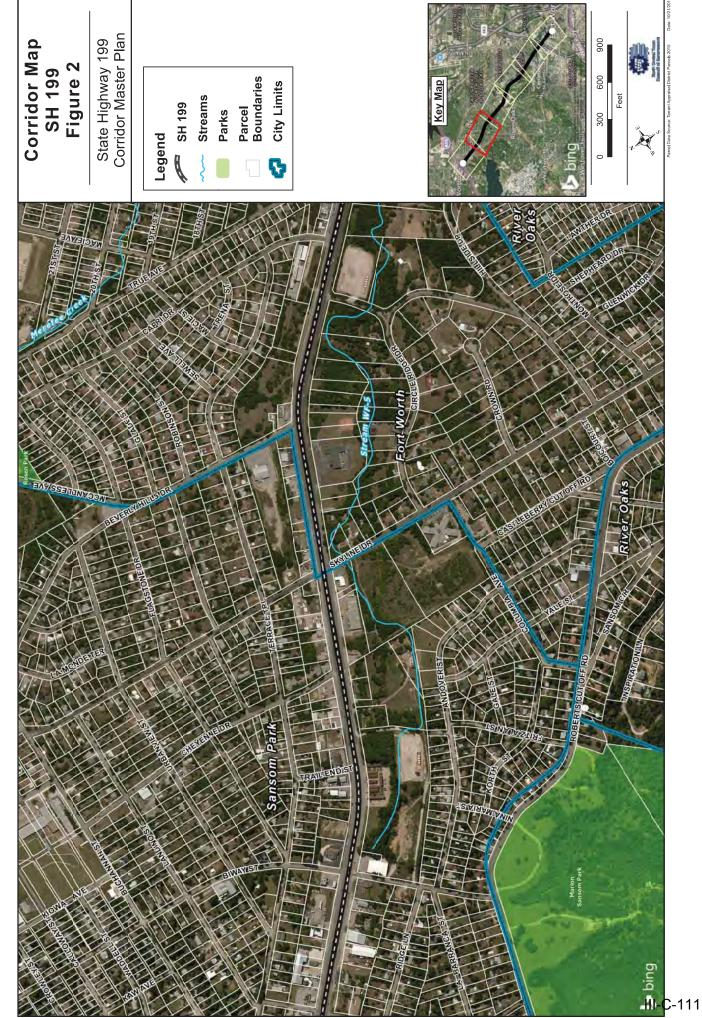
Boulevard Concept - 120' ROW Note: Dimensions and conditions are preliminary and subject to change pending future design and confirmation of urban sightline criteria

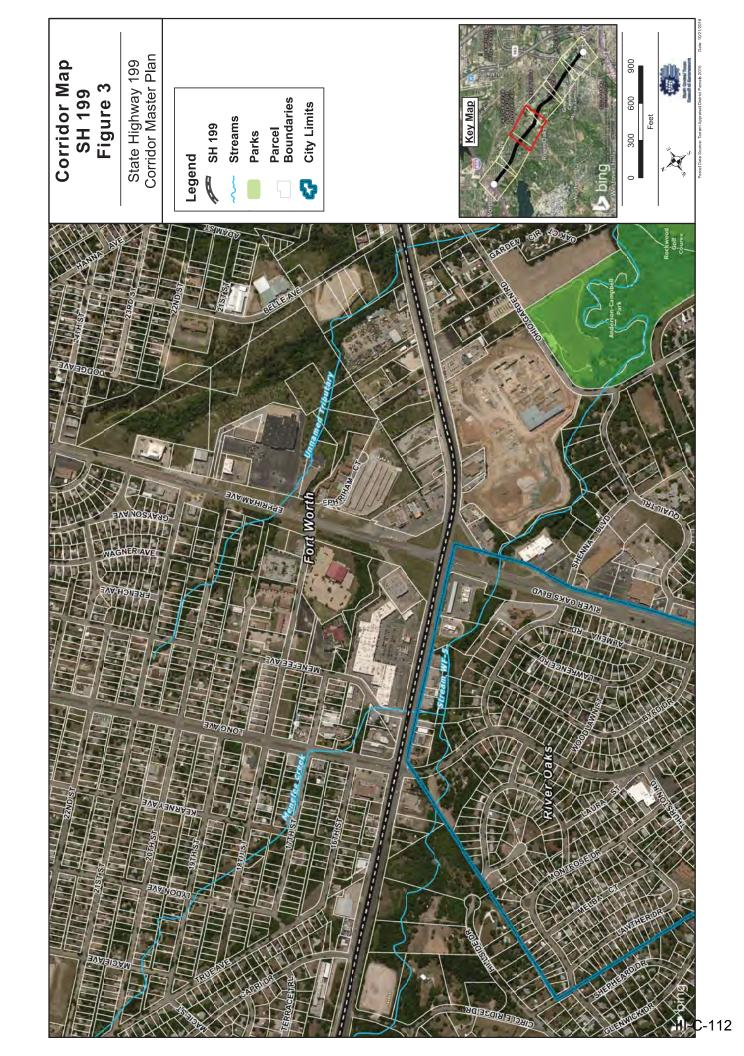


Note: Dimensions and conditions are preliminary and subject to change pending future design and confirmation of urban sightline criteria

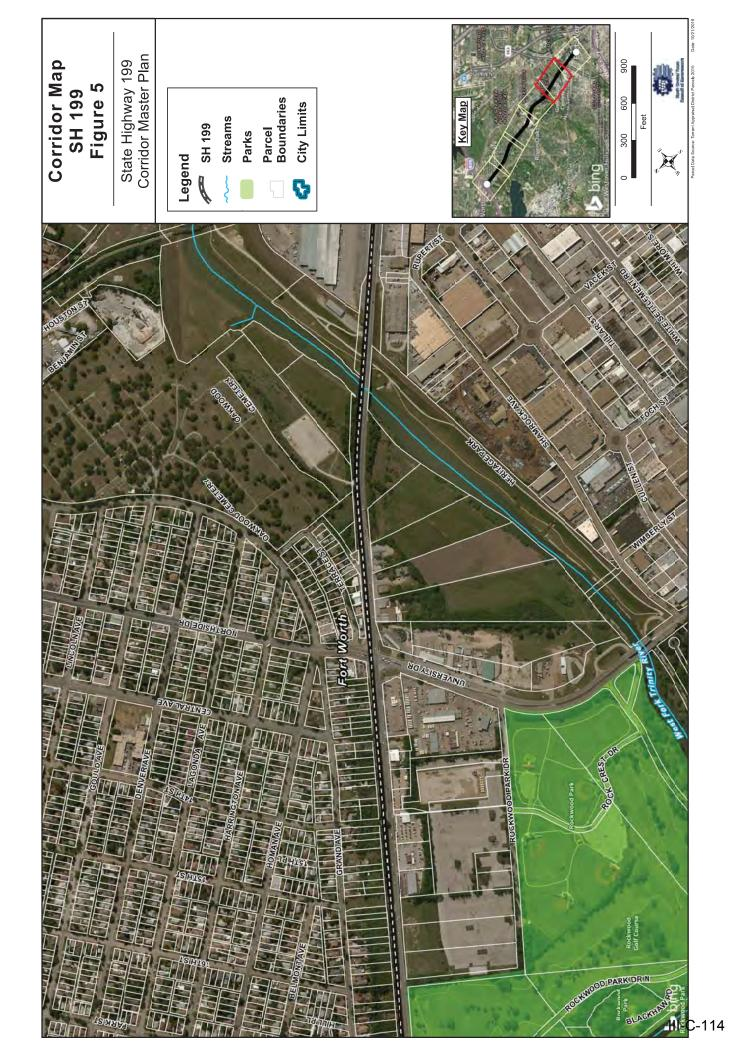














On Control Page



The study area focuses on the 199 corridor from the 820 intersection to Roberts Cut Off Road as an opportunity to better define this gateway. This area is marked by a combination of both newer pad site commercial development and older dilapidated retail development.

There are geometric challenges with the Roberts Cut Off intersection, and surplus rights of way along 199.

SH 199 Corridor Master Plan

Study Area 1: Concepts

Development Area 1:







Apartment Residences

The combination of these things creates a more defined mixeduse urban streetscape on 199

Secondary street system allows for a more legible and scaled development pattern

Roberts Cut Off realigned to allow for new mixed-use development node

Surplus TXDOT property leveraged to allow for new development gateway

Creek Rd Old Mill

IH 820



Development Area 2:



Mixed-Use Office/Retail

SH 199 Corridor Master Plan

North Committees

SH 199 Corridor Master Plan



O North Control Tea

This area is marked by a combination of natural features / mature tree stands and older dilapidated commercial development.

The study area centers on the land from Biway to just east of Skyline (NW Bible Church) in which the existing creek is a central connector.

There are larger tracts of undeveloped land that can be leveraged to form a new identity within Sansom Park.

SH 199 Corridor Master Plan

Study Area 2: Concepts pment Area 1:



Development Area 2:













Senior and Residential Infill

SH 199 Corridor Master Plan

North Contrast Taxass

Dutdoor Dining

The peninsula of land around NW Bible can evolve to become a residential / senior living facility.

eventually be repurposed as a central community center. The existing homestead can

gateway experience south of 199. A new street entry at Cheyenne allows for a new community

subdivided along the headlands of the existing creek corridor. New single family lots can be





This area is marked by a combination of new and The study area centers on the land the 199/183 old retail development and natural features. intersection to Belle Avenue.

There are underutilized natural features and land parcels in the area.

SH 199 Corridor Master Plan







SH 199 Corridor Master Plan

SH 199 Corridor Master Plan

Blighted properties are redeveloped in manner that delivers a village identity.

Careful infill of retail and pad sites around Walmart will allow for proper retail synergy.

Shared parking lots allow the surplus right of way at 199/183 to be developed positively.

New Small Office

Development Area 1:

Study Area 3: Concepts



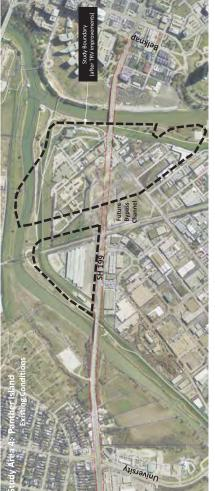








O House Control Taxa



This area is marked by a combination of older light industrial and institutional uses.

The study area centers on the existing and reclaimed land created by Trinity River Vision.

downtown and new improvements. There is a direct adjacency to

Martin Comins

SH 199 Corridor Master Plan





This area has been full planned as part of the Trinity River Vision process and master plan.











This Page Intentionally Left Blank.

Appendix III-D Presentations and Briefings

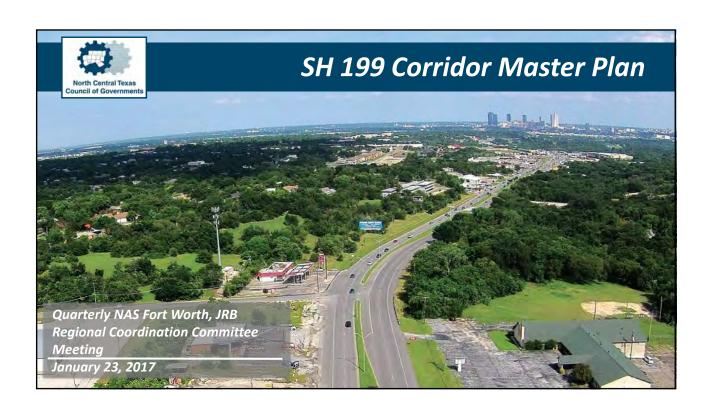
September 2017 III-D-1

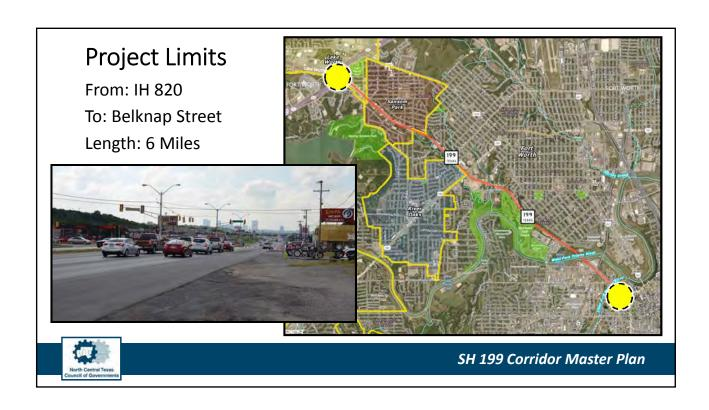
•	NAS Fort Worth JRB Regional Coordination Meeting, January 23, 2017	III-D-3
•	Coffee and Conversation with Mayor Jim Barnett, February 23, 2017	III-D-9
	Sansom Park Business Appreciation Luncheon, April 27, 2017	
	Fort Worth City Council, May 9, 2017	
	Tarrant County Commissioners Court, May 23, 2017	

September 2017 III-D-2

This Page Intentionally Left Blank.

This Page Intentionally Left Blank.





Study Purpose and Goals

Provide a basis for the future design of the roadway and develop a phased approach for making improvements to SH 199

Goals:

- Evaluate alternatives to maintain the flow of traffic through the corridor
- Provide transportation options for all modes
- Improve drainage
- Provide economic development opportunities



SH 199 Corridor Master Plan

Some Comments from Elected Officials and Staff

What is Great?

- Historical Context of the Corridor
- Parks in the Area
- Adjacent Neighborhoods
- Vistas and Views
- Redevelopment Opportunities

What are the Challenges?

- Drainage
- Number and Size of Driveways
- Speed
- Traffic Volumes
- Pedestrian Access
- Making the Corridor Attractive to Businesses

What are the Opportunities?

- Right-of-Way Width
- Increase Pedestrian/Bike Connectivity to Parks and Trails
- Consider a Park and Ride near IH 820
- More Mixed-Use Development



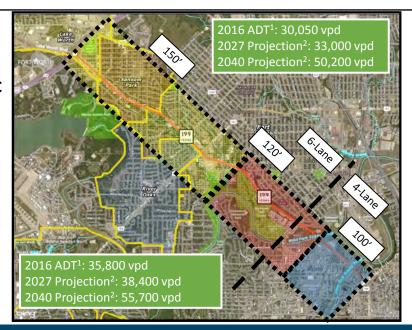
Recommended Number of Lanes Based on 2040 Traffic

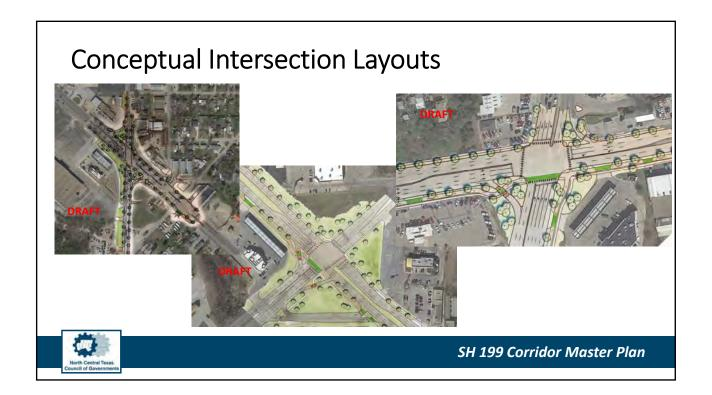
- 6 lanes from IH 820 to University Dr/Northside Dr
- 4 lanes from University Dr/Northside Dr to Belknap St

VPD = vehicles per day

- ¹ 2016 Average Daily Traffic (ADT) Based on Traffic Counts Taken in April
- ² Projected 2027 and 2040 Traffic Volumes Based on NCTCOG *Mobility 2040*







Possible Options for Remaining Right-of-Way



Buffered Bike Lane Enhanced Landscaping*



Sidepath* Transit Stops



Site Furnishings*



Wayfinding Public Art*

* Enhancements would likely require funding by local governments



SH 199 Corridor Master Plan

Next Steps

Finalize Conceptual Roadway and Intersection Designs

Develop Streetscape Alternatives

Develop Cost Estimates

Hold Community Meeting in Spring 2017

Finalize Recommendations and Final Report by July 2017



Study Information and Contact

www.nctcog.org/PlanningProjects

Sandy Wesch, P.E., AICP swesch@nctcog.org 817.704.5632



This Page Intentionally Left Blank.

COFFEE & CONVERSATION With Mayor Jim Barnett

Hear from the North Central Texas Council of Governments discuss the future of Jacksboro Highway.

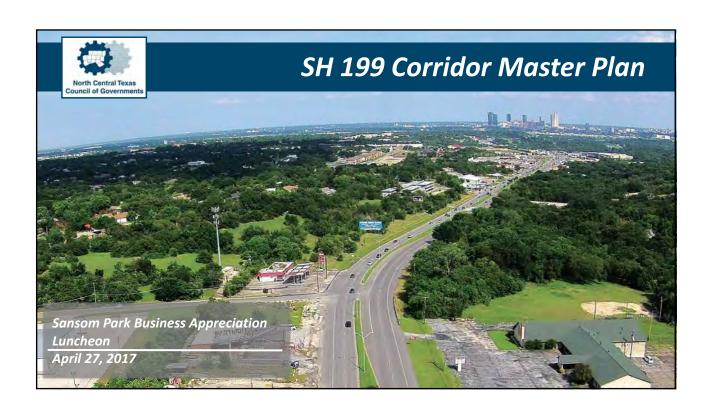
THURSDAY FEBRUARY 23RD

7:30-9 AM RUSSELL HALL

5710 Jacksboro Hwy. Sansom Park 76114

RSVP JACK@ORASIDEVELOPMENT.COM

This Page Intentionally Left Blank.



Study Overview Limits: IH 820 to Belknap

Length: 6 Miles

<u>Scope</u>

- Existing Conditions Analysis
- Traffic Assessment
- Economic Market Analysis
- Stakeholder and Public Involvement
- Corridor Design and Operation
 - o Drainage Assessment
 - o Urban Design/Streetscape Alternatives
 - o Multi-Modal Safety







Study Purpose and Goals

Provide a basis for the future design of the roadway and develop a phased approach for making improvements to SH 199

Goals:

- Evaluate alternatives to maintain the flow of traffic through the corridor
- Provide transportation options for all modes
- Improve drainage
- Provide economic development opportunities



SH 199 Corridor Master Plan

Challenges and Opportunities

What is Great?

- Historical Context of the Corridor
- Parks in the Area
- Adjacent Neighborhoods
- Vistas and Views
- Redevelopment Opportunities

What are the Challenges?

- Traffic Volumes
- Drainage
- Number and Size of Driveways
- Speed
- Safety
- Pedestrian Access
- Making the Corridor Attractive to Businesses
- Topography
- Adjacency to Parkland and a Historic Neighborhood

What are the Opportunities?

- Right-of-Way Width
- Increase Pedestrian/Bike Connectivity to Parks and Trails
- Transit: Route 46 is highest ridership routes for the FWTA
- Park and Ride near IH 820
- More Mixed-Use Development
- Enhanced Urban Design



Traffic Data

2016 Average Daily Traffic ¹ 30,050 to 35,800 vpd

2040 Projections² 50,200 -55,700 vpd

Crash Data (2010-2014)

- 1,191 vehicle crashes with 9 fatalities
- 18 pedestrian related crashes with 3 fatalities
- 3 bicycle related crashes with 0 fatalities

VPD = vehicles per day

¹ Based on Traffic Counts Taken in April 2016

² Projected Traffic Volumes Based on NCTCOG Mobility 2040



SH 199 Corridor Master Plan



Proposed Roadway Improvements

- Reconstruct the roadway and convert rural cross section (open drainage ditches) to urban (curb & gutter with wide sidewalks)
 - 6 lanes from IH 820 to University Drive/Northside Drive
 - 4 lanes from University Drive/ Northside Drive to Belknap Street
- Drainage improvements
- New traffic signals



No significant purchases of land (right-of-way) are anticipated



Potential Effects to Businesses Along SH 199

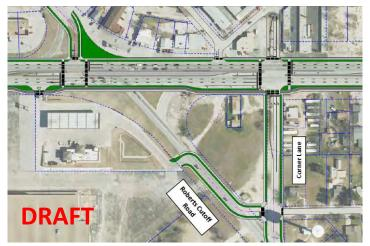
- Change to property access
- Change in locations of median openings
- Construction impacts will suggest that TxDOT will explore quarterly meetings with property owners

These will be addressed by TxDOT during the preliminary engineering and environmental process

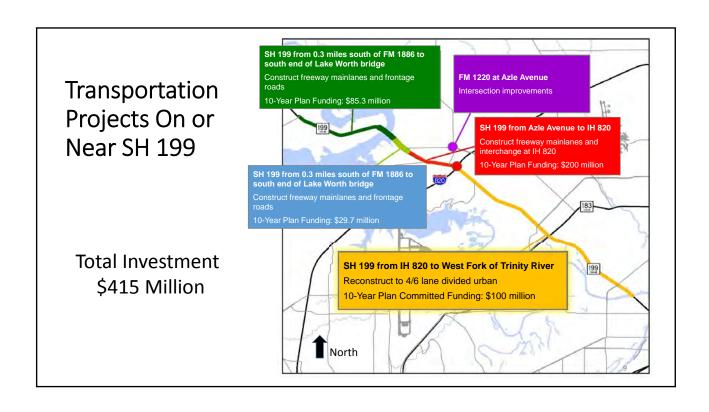



SH 199 Corridor Master Plan

Potential Layout for Roberts Cut Off Road









Summary of Forecasted Market Programming









Attached Townhomes

Senior and Independent Living

Mixed-Use Residential/Office Retail

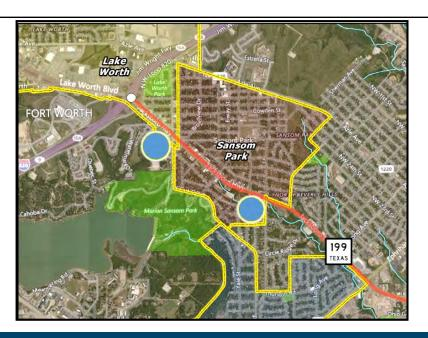
Streetscape-Node Development

- Despite regional strength, the Corridor is challenged by its brand identity, rather meek 10-year program potential, and real estate conditions including higher land values and complexity of assembly.
- As such, the involved Cities will need to take a proactive approach to guide new interest and investment to the corridor through a placemaking strategy targeted on "nodes"
- This strategy should be targeted around concepts that attract a younger demographic while better positioning the adjacent single family neighborhoods.
- The concepts shown in the development potential slides go beyond the identified market demand, but provide a target for economic development effort

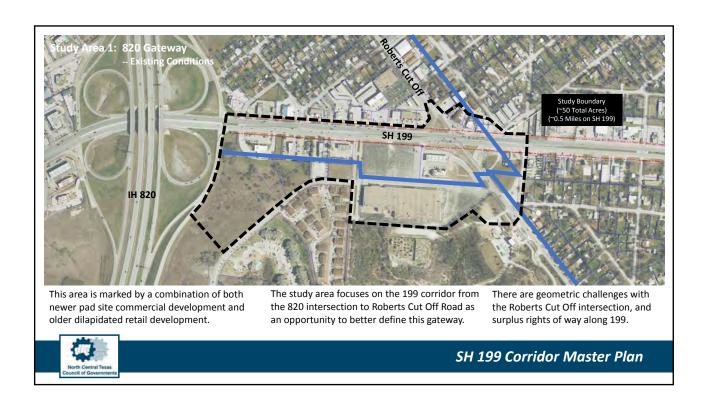


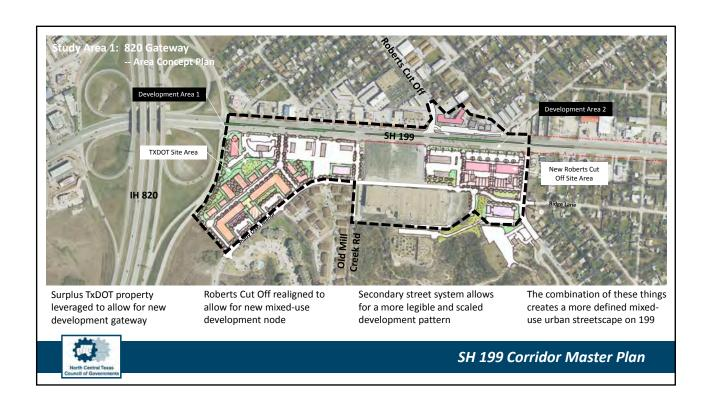
SH 199 Corridor Master Plan

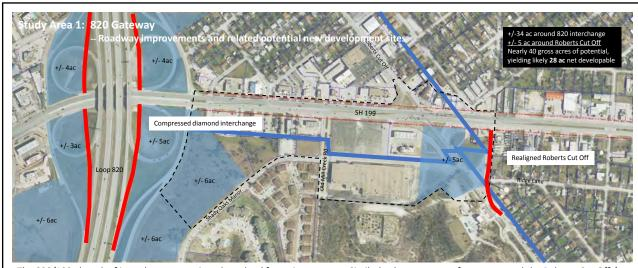
Economic Development Nodes









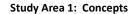


The 820/199 cloverleaf interchange occupies a large land footprint that may be converted into an urban diamond interchange in order to provide for a new development gateway to the 199 corridor.

Similarly, the geometry of access around the Roberts Cut Off / 199 intersection may also be simplified to be a safer intersection while creating new development opportunities.



SH 199 Corridor Master Plan



Development Area 1:



Senior and Assisted Living





Apartment Residences



Multi-Tenant Office

Development Area 2:





Mixed-Use Office/Retail



Streetscape-Based Development



Residential Townhomes





This area is marked by a combination of natural features / mature tree stands and older dilapidated commercial development.

The study area centers on the land from Biway to just east of Skyline (NW Bible Church) in which the existing creek is a central connector.

There are larger tracts of undeveloped land that can be leveraged to form a new identity within Sansom Park.



SH 199 Corridor Master Plan




subdivided along the headlands of the existing creek corridor.

A new street entry at Cheyenne allows for a new community gateway experience south of 199.

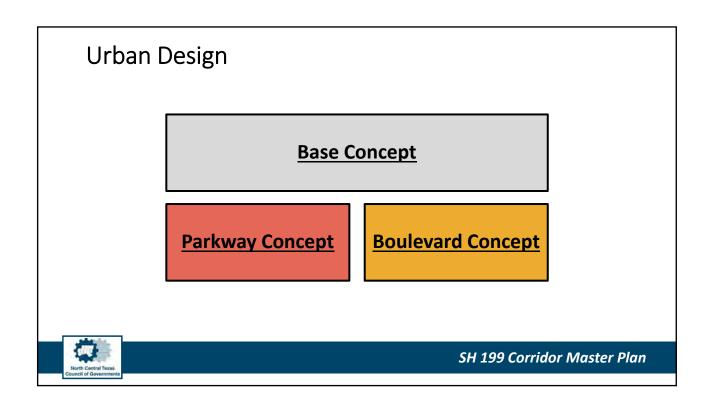
The existing homestead can eventually be repurposed as a central community center.

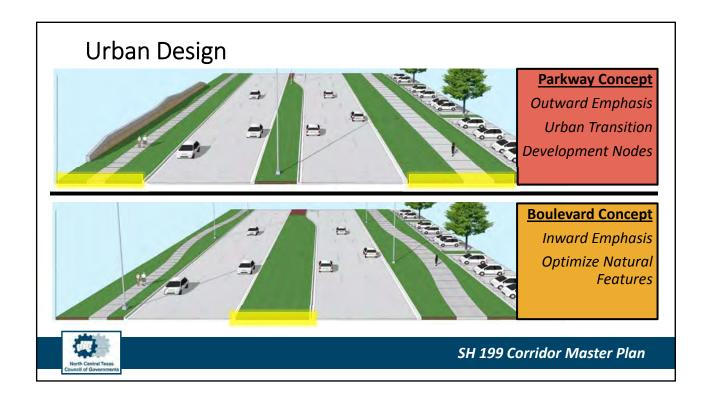
The peninsula of land around NW Bible can evolve to become a residential / senior living facility.

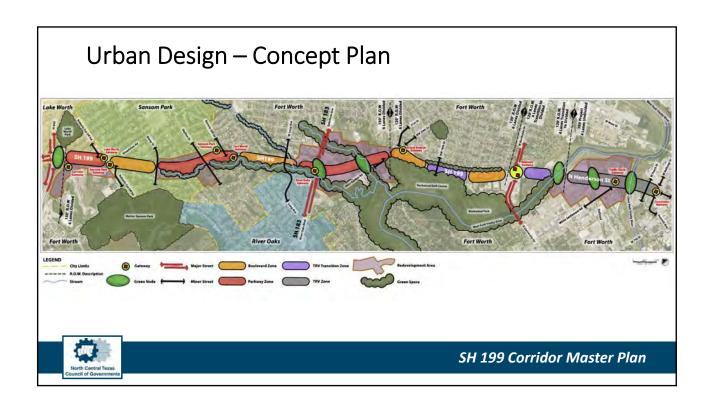


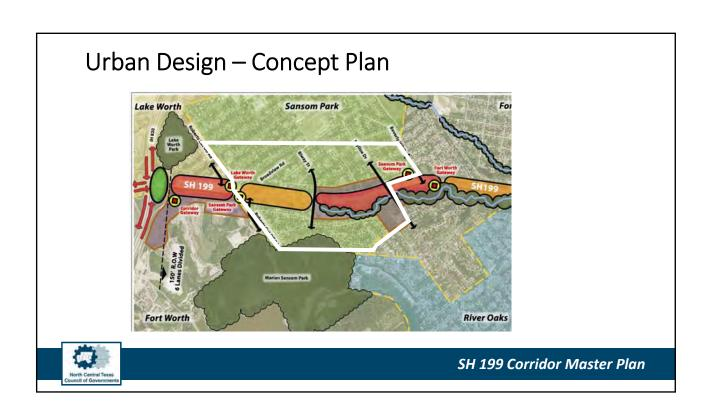


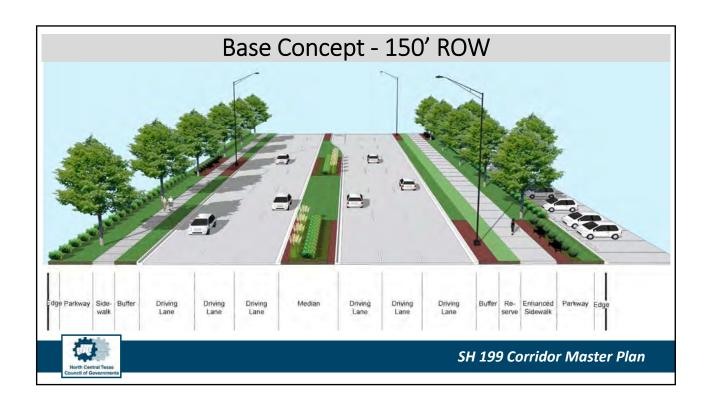


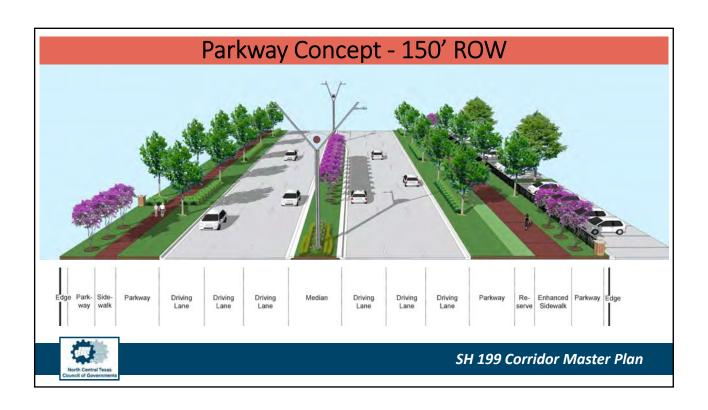


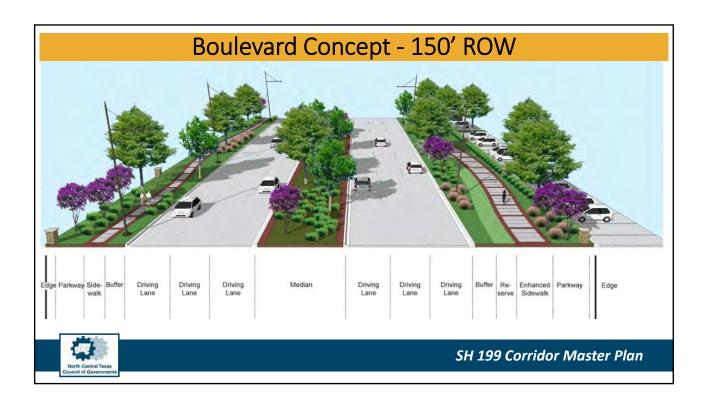












Next Steps

- Finalize Recommendations
- Develop Cost Estimates
- SH 199 Community Meeting at River Oaks Community Center on Wednesday, May 31st from 6 pm to 8 pm
- Prepare Final Report





This Page Intentionally Left Blank.

State Highway 199 Corridor Master Plan

From IH 820 to Belknap Street

City of Fort Worth Council Work Session May 9, 2017 Technical Memorandum

Submittal Date:

August 14, 2017

Prepared For:

North Central Texas Council of Governments

Prepared By:

Freese and Nichols, Inc. 4055 International Plaza, Suite 200 Fort Worth, Texas 76109 817-735-7300 Texas Registered Engineering Firm F-2144



1.0 CITY OF FORT WORTH COUNCIL WORK SESSION, MAY 9, 2017

A project briefing for State Highway (SH) 199 was given to the City of Fort Worth Council Work Session on May 9, 2017 at the Fort Worth City Hall at 200 Texas Street, Fort Worth, Texas 76102. The meeting began at 2:00 p.m. and the SH 199 briefing began at approximately 2:20 p.m. and included an introduction by Michael Morris (NCTCOG). During the introduction, Michael explained the context of the project and the effort of balancing throughput and access to land use that the design team has been tasked with. Michael explained that a critical component of this project is the transitional elements that are required as the purpose of the roadway changes from Interstate Highway (IH) 820 to Belknap Street. The roadway is an onsystem state highway and it is being assumed that the roadway will stay a TxDOT roadway unless directed by the city council. This will minimize local costs because TxDOT will cover the funding match and require the design to be developed to TxDOT standards. In addition, Michael announced that the Regional Transportation Council approved \$100,000,000 for improvements to SH 199 between IH 820 and the West Fork of the Trinity River as part of the ten-year Unified Transportation Program.

After the project introduction was completed, Sandy Wesch (NCTCOG) presented the limits, purpose, and goals of the SH 199 Corridor Master Plan. Next, Sandy reviewed the comments that elected officials, City staff members, and community members have provided in various project meetings. Sandy continued to describe the reconstruction of the roadway cross section from a rural standard to an urban standard, which would include concrete curb and gutter and bicycle, pedestrian, and transit accommodations. Sandy briefly reviewed the crash data along the corridor, including the pedestrian and bicyclist fatalities. In addition, Sandy described the need for SH 199 to be reconstructed with six lanes between IH 820 and University Drive and four lanes between University Drive and Belknap Street. Next, Sandy shared the existing right-of-way widths and that significant right-of-way acquisitions to reconstruct the roadway are not expected. During the presentation, Sandy mentioned the presentation and the workshop that was given to and conducted with the City of Fort Worth Pedestrian and Bicycle Advisory Commission. Finally, Sandy described the transitional urban design concepts that the consultant team had developed within the corridor.

After the briefing was concluded, the Fort Worth City Council praised the NCTCOG leadership in developing a plan that coordinated input from four different cities. In addition, the Fort Worth City Council reiterated the potential for business development and connectivity to parks, neighborhoods, and schools that exist along the corridor.

2.0 ATTACHMENTS

- A. Agenda from City Council Work Session
- B. Minutes from City Council Work Session
- C. PowerPoint Presentation

Attachment A

Agenda from City Council Work Session



CITY COUNCIL WORK SESSION FOR THE MEETING AT 03:00 P.M. TUESDAY, MAY 9, 2017 CITY COUNCIL CONFERENCE ROOM 290, FORT WORTH CITY HALL 200 TEXAS STREET, FORT WORTH, TEXAS

- 1. Report of the City Manager David Cooke, City Manager
 - a. Changes to the City Council Agenda
 - b. <u>Upcoming and Recent Events</u>
 - c. <u>Organizational Updates and Employee Recognition(s)</u>
 - d. <u>Informal Reports</u>
 - 1. <u>IR 10007: Texas Enterprise Zone Nomination for Dillard Texas Four-</u> Point LLC

IR 10007

2. IR 10008: March 29, 2017 Severe Thunderstorms Update

IR 10008

3. <u>IR 10009: Storm-Related Call Center Operations</u>

IR 10009

4. IR 10010: Operation of Traffic Signals and Street Lights

IR 10010

- 2. <u>Current Agenda Items City Council Members</u>
- 3. <u>Presentation on SH199 Corridor Study Update Michael Morris and Sandy</u>
 Wesch, North Central Texas Council of Governments

SH199 Corridor Study Update Presentation

5. <u>Presentation on the Creation of a High Speed Rail Local Government Corporation - Jay Chapa, City Manager's Office</u>

High Speed Rail Local Government Corporation Presentation

4. <u>Update on the Fort Worth Literacy Partnership - Fernando Costa, City Manager's Office, Kristin Sullivan, Fort Worth Literacy Partnership and Gleniece Robinson, Library</u>

Fort Worth Literacy Partnership Intro Presentation Fort Worth Literacy Partnership Presentation

6. <u>Briefing on Neighborhood Empowerment Zone Program - Carmella Kendry, Neighborhood Services</u>

Neighborhood Empowerment Zone (NEZ) Presentation

- 7. Responses to Items Continued from a Previous Week
- 8. <u>City Council Requests for Future Agenda Items and/or Reports</u>
- 9. <u>Executive Session (CITY COUNCIL CONFERENCE ROOM, CITY HALL, ROOM 290)</u>

This Page Intentionally Left Blank.

Attachment B

Minutes from City Council Work Session

CITY OF FORT WORTH, TEXAS CITY COUNCIL WORK SESSION MAY 9, 2017

Present:

Mayor Betsy Price

Mayor Pro tem Dennis Shingleton, District 7

Council Member Salvador Espino, District 2

Council Member W.B. "Zim" Zimmerman, District 3

Council Member Cary Moon, District 4

Council Member Gyna Bivens, District 5

Council Member Jungus Jordan, District 6

Council Member Kelly Allen Gray, District 8

Council Member Ann Zadeh, District 9

Staff Present:

David Cooke, City Manager Sarah Fullenwider, City Attorney Mary J. Kayser, City Secretary

With a quorum of the City Council Members present, Mayor Price called the Fort Worth City Council Work Session to order at 3:02 p.m. on Tuesday, May 9, 2017, in City Council Conference Room 290 of the Fort Worth City Hall, 200 Texas Street, Fort Worth, Texas.

1. Report of the City Manager - David Cooke, City Manager

a. Changes to the City Council Agenda

There are no changes to the agenda.

b. Upcoming and Recent Events

Affordable Housing 101, May 13, 2017, 10:00 a.m. – 12:00 p.m. at the Southside Community Center.

c. Organizational Updates and Employee Recognition(s)

Fire Chief Rudy Jackson recognized Ms. Cynthia Tyree, Information Technology Solutions Department, who completed the National Fire Academy's Executive Officer Course.

d. Informal Reports

1. IR 10007: Texas Enterprise Zone Nomination for Dillard Texas Four-Point LLC

- 2. IR 10008: March 29, 2017 Severe Thunderstorms Update
- 3. IR 10009: Storm-Related Call Center Operations
- 4. IR 10010: Operation of Traffic Signals and Street Lights

2. Current Agenda Items - City Council Members

There were none.

3. Presentation of SH199 Corridor Study Update – Michael Morris and Sandy Wesch, North Central Texas Council of Governments

Mr. Michael Morris and Ms. Sandy Wesch, North Central Texas Council of Governments, provided information on the SH 199 Corridor Study. The study will provide a basis for the future design of the roadway and develop a phased approach for making improvements to SH 199. Proposed improvements include reconstructing and widening the existing roadway and converting rural cross section to urban with curb and gutter with wide sidewalks. No significant purchases of land (ROW) are anticipated. The next steps include a community meeting, finalizing recommendations, preparing the final report and working with TxDOT to initiate preliminary engineering and environmental process for the project.

4. <u>Update on the Fort Worth Literacy Partnership – Fernando Costa, City Manager's Office, Kristin Sullivan, Fort Worth Literacy Partnership and Gleniece Robinson, Library Department</u>

Assistant City Manager Fernando Costa introduced Dr. Gleniece Robinson, Library Director, and Ms. Kristen Sullivan, Executive Director of the Fort Worth Literacy Partnership. They discussed the mission and vision of the Fort WORTH Literacy Partnership, presented the third grade reading dashboard and discussed the Summer Reading Program pilot project in Stop Six and the City wide reading program.

5. Presentation on the Creation of a High Speed Rail Local Government Corporation – Jay Chapa, City Manager's Office

Assistant City Manager Jay Chapa and Mr. Michael Morris from the North Central Texas Council of Governments discussed the creation of a High Speed Rail (HSR) Local Government Corporation to own and operate HSR in the DFW region. The Council will vote on the resolution on the Local Government Corporation on the May 9, 2017, Council agenda.

<u>6. Briefing on Neighborhood Empowerment Zone Program – Carmella Kendry, Neighborhood Services Department</u>

Ms. Carmella Kendry, Neighborhood Services Department, provided a presentation on the performance of the current Neighborhood Empowerment Zones (NEZs); recommendations for potential revisions to the NEZ and underlying Tax Abatement Policy.

A resolution electing to remain eligible to participate in Tax Abatement as authorized by Chapter 312 of the Tax Code and establishing a policy will be on the May 16, 2017, Council agenda for action. Changes to the policy and process will be presented to Council after the summer break.

7. Responses to Items Continued from a Previous Week

There were none.

8. <u>City Council Requests for Future Agenda Items and/or Reports</u>

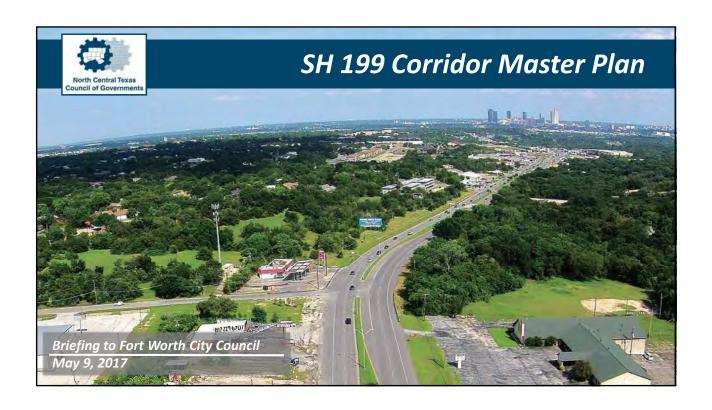
Council Member Moon – Authority of Development Related Boards and Commissions

Council Member Allen Gray – Briefing on NLC's REAL (Race, Equity and Leadership) Talk race relations initiative.

There being no further business, Mayor Price adjourned the City Council Work Session at 5:12 p.m.

Attachment C

PowerPoint Presentation



Early Clarification on Policy Questions

- Balance mobility and land use access?
- Keep on-system status?
- Maximize TxDOT revenues?

In December 2016, RTC approved \$100 million for SH 199 south of IH 820 as part of the 10-year UTP



Study Overview

Limits: IH 820 to Belknap

Length: 6 Miles

Scope

- Existing Conditions Analysis
- Traffic Assessment
- Economic Market Analysis
- Stakeholder and Public Involvement
- Corridor Design and Operation
 - o Drainage Assessment
 - o Urban Design/Streetscape Alternatives
 - o Multi-Modal Safety





SH 199 Corridor Master Plan

Study Purpose and Goals

Provide a basis for the future design of the roadway and develop a phased approach for making improvements to SH 199

Goals:

- Evaluate alternatives to maintain the flow of traffic through the corridor
- Provide transportation options for all modes
- Improve drainage
- Provide economic development opportunities



Challenges and Opportunities

What is Great?

- Historical Context of the Corridor
- Parks in the Area
- Adjacent Neighborhoods
- Vistas and Views
- Redevelopment Opportunities

What are the Challenges?

- Traffic Volumes
- Drainage
- Topography
- Number and Size of Driveways
- Speed
- Safety
- Pedestrian Access
- Making the Corridor Attractive to Businesses
- Adjacency to Parkland and a Historic Neighborhood

What are the Opportunities?

- Right-of-Way Width
- Increase Pedestrian/Bike Connectivity to Parks and Trails
- Park and Ride near IH 820
- More Mixed-Use Development
- Enhanced Urban Design

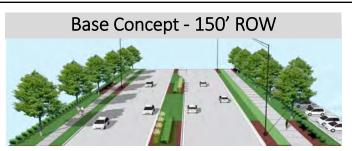



SH 199 Corridor Master Plan

Proposed Improvements

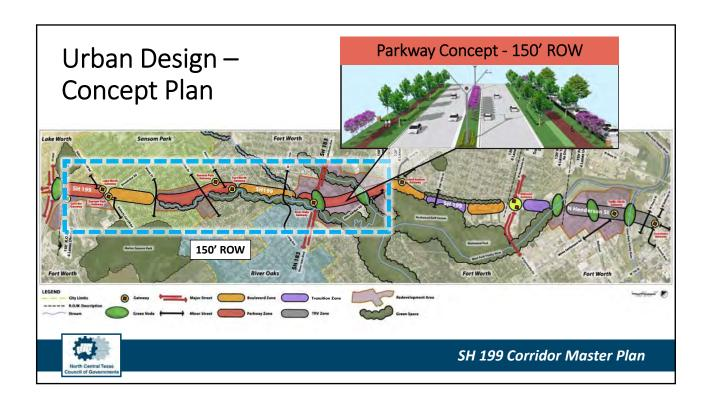
- Reconstruct and widen the existing roadway
 - 6 lanes from IH 820 to University Drive/Northside Drive
 - 4 lanes from University Drive/ Northside Drive to Belknap Street
- Convert rural cross section (open drainage ditches) to urban (curb & gutter with wide sidewalks)

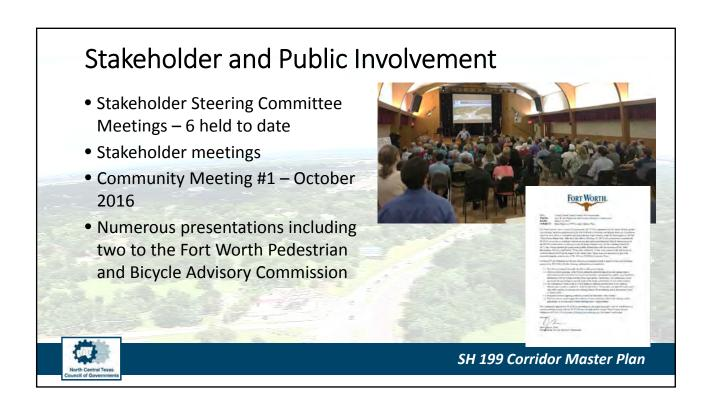
No significant purchases of land (right-of-way) are anticipated











Next Steps

- SH 199 Community Meeting #2 at River Oaks Community Center on Wednesday, May 31st from 6 pm to 8 pm
- Finalize recommendations and cost estimates
- Prepare final report
- Work with TxDOT to initiate preliminary engineering and environmental process for the project



State Highway 199 Corridor Master Plan

From IH 820 to Belknap Street

Tarrant County Commissioners Court May 23, 2017 Technical Memorandum

Submittal Date:

August 14, 2017

Prepared For:

North Central Texas Council of Governments

Prepared By:

Freese and Nichols, Inc.
4055 International Plaza, Suite 200
Fort Worth, Texas 76109
817-735-7300
Texas Registered Engineering Firm F-2144



1.0 TARRANT COUNTY COMMISSIONERS COURT, MAY 23, 2017

A project briefing for State Highway (SH) 199 was given to the Tarrant County Commissioners Court meeting on May 23, 2017, at the Tarrant County Administration Building at 100 East Weatherford Street, Fort Worth, Texas 76196. The meeting began at 10:00 a.m. and the SH 199 briefing began at approximately 10:40 a.m. and included an introduction by Michael Morris (NCTCOG). During the introduction, Michael explained the history of transportation plans for SH 199 and its original planned connection to a toll road on the north side of the City of Fort Worth. Michael explained the need for the project to balance mobility for all users, the access to adjacent land uses, and to comply with Texas Department of Transportation (TxDOT) standards and guidelines. In addition, Michael announced that the Regional Transportation Council approved \$100,000,000 for improvements to SH 199 between Interstate Highway (IH) 820 and the West Fork of the Trinity River as part of the ten-year Unified Transportation Program.

After the project introduction was completed, Sandy Wesch (NCTCOG) presented the limits, purpose, and goals of the SH 199 Corridor Master Plan. Next, Sandy reviewed the comments that elected officials, City staff members, and community members have provided in various project meetings. Sandy continued to describe the reconstruction of the roadway cross section from a rural standard to an urban standard, which would include concrete curb and gutter and bicycle, pedestrian, and transit accommodations. In addition, Sandy described the need for SH 199 to be reconstructed with six lanes between IH 820 and University Drive and four lanes between University Drive and Belknap Street. Next, Sandy shared the existing right-of-way widths and that significant right-of-way acquisitions to reconstruct the roadway is not expected. Finally, Sandy described the transitional urban design concepts that the consultant team had developed within the corridor.

After the briefing was concluded, the Tarrant County Commissioners asked questions regarding property access along the corridor and the expected timeline for design and construction. NCTCOG commented that access management to adjacent businesses would be a design element that TxDOT would be conducting and that design and construction are expected to be completed within the next five to seven years. The Tarrant County Commissioners requested that traffic signal synchronization be explored along SH 199 due to recent success along other corridors within Tarrant County.

2.0 ATTACHMENTS

- A. Briefing Agenda
- B. Minutes of Commissioners Court
- C. PowerPoint Presentation

Attachment A

Briefing Agenda



TARRANT COUNTY COMMISSIONERS COURT AGENDA

Commissioners' Courtroom Tarrant County Administration Building 100 East Weatherford Street, 5th Floor Fort Worth, Texas 76196

TUESDAY, MAY 23, 2017 - 10:00 AM

- I. CALL TO ORDER AND ROLL CALL
- II. INVOCATION
- III. PLEDGES OF ALLEGIANCE TO THE UNITED STATES AND THE STATE OF TEXAS
- IV. AGENDA ANNOUNCEMENTS
- V. APPROVAL OF THE MINUTES
 - A. Minutes for Regular Meeting of May 16, 2017
- VI. PROCLAMATIONS, RESOLUTIONS AND PRESENTATIONS
 - A. Resolution of Commendation Texas Christian University Horned Frogs: 2017 National Invitation Tournament Men's Basketball National Champions (Commissioner Brooks)
 - **B.** Proclamation Mount Olivet Memorial Day Service (Judge Whitley)
 - C. <u>Certificates of Recognition Arlington Independent School District Valedictorian, Salutatorian, and Top Scholar Athletes (Commissioner Nguyen)</u>

VII. CONSENT AGENDA

All items with asterisks (**) are a part of the Consent Agenda. Public hearing and review are held collectively unless opposition is presented, in which case the contested item will be heard separately.

VIII. REPORTS AND BUSINESS

A. Administrator (G.K. Maenius)

- 1. Action Concerning the Tarrant County Elections Administrator
- 2. <u>Approval of the Nomination of Alcon Research, Ltd. as a Texas Enterprise Project and Approval of an Interlocal Agreement with the City of Fort Worth Relating to the Nomination</u>
- 3. Approval of the Nomination of Higginbotham Insurance Agency, Inc. as a Texas Enterprise Project and Approval of an Interlocal Agreement with the City of Fort Worth Relating to the Nomination
- 4. Approval of a Resolution Relating to Arlington Higher Education Finance
 Corporation's Use of Tax Exempt Financing on Behalf of Uplift
 Education Charter Schools for Certain Facilities Located in Tarrant
 County, Texas
- 5. ** Approval of Sale of Foreclosure Properties Located at 5005 Yeary Street, 5017 Yeary Street and 5004 Cowden Street, Held in Trust by the Castleberry Independent School District, at Below Market Value, Judgment or Taxes Due
- 6. ** Receive and File the Texas Floodplain Management Association 2017

 John Ivey Higher Standards Award from the North Central Texas Council

 of Governments
- 7. ** Receive and File the Administrative Order Formalizing the Reappointment of the Tarrant County Auditor by the District Judges of Tarrant County, Texas and Approval of the Certificate of Self-Insurance by Tarrant County in Lieu of Bond
- 8. ** Approval of Amendment No. 9 to the Lease Agreement with Guinn Healthcare Technologies, LLC for Space at the Resource Connection
- 9. ** Approval of the 2017 Tarrant County Housing Assistance Office
 Annual Agency Plan and the Housing and Urban Development
 Certification Form Housing Assistance
- 10. ** Approval of HAP Subsidy Payments between Landlords and Tarrant County, d/b/a Tarrant County Housing Assistance Office
- 11. ** Approval of HAP Contracts and/or Contract Amendments between Landlords and Tarrant County, d/b/a Tarrant County Housing Assistance Office
- 12. ** Approval of Amendment No. 1 to the Fiscal Year 2016-2017 HIV

 Health and Social Services Subrecipient Contract with AIDS Outreach

 Center HIV Administrative Agency

- 13. ** Receive and File Briefing Agenda
- 14. ** Approval of Out-of-State Travel Requests

B. Auditor (Renee Tidwell)

1. Approval of Release of Depository Collateral

C. Budget and Risk Management (Debbie Schneider)

- 1. ** Approval of Fiscal Year 2017 Appropriation Adjustments
- 2. ** Approval of Exceptions to Fee Schedule for Court Interpreters
- 3. ** Receive and File Risk Management Board Minutes April 26, 2017

D. Criminal District Attorney (Sharen Wilson)

1. ** Approval Of Professional Service Contract between Tarrant County and Registered Nurse Sherri Lynn Montoya for Phlebotomist Services During the No Refusal Program Holidays

E. District Clerk (Tom Wilder)

1. ** Authorization to Remove Uncollectible Court Costs from the Taxing Units Accounts Receivable Balances

F. Facilities Management (David Phillips)

- 1. ** Approval of Contract with Mas-Tek Engineering and Associates, Inc. for Construction Materials Engineering Testing Services for the Dionne Phillips Bagsby Southwest Subcourthouse Expansion and Renovation Project, 6551 Granbury Road, Fort Worth
- 2. ** Approval of Amendment No. 1 to the Professional Architectural Services Contract with Hahnfeld Hoffer Stanford for Additional Project Administration and Security Consulting Services to Design Security Surveillance Systems
- 3. ** Approval of Building Alterations in the Information Technology

 Department on the 4th Floor of the Tarrant County Plaza Building, 200

 Taylor Street, Fort Worth
- 4. ** Approval of a Building Alteration to Tarrant County's Credit Union 2nd Floor Lobby Area in the Plaza Building, 200 Taylor Street, Fort Worth

5. ** Receive and File Special Warranty Deed, Owner's Title Policy and Lease Agreement for Real Property Located at 350 West Belknap Street, Fort Worth

G. Human Resources (Tina Glenn)

- 1. Receive and File the Personnel Agenda
- 2. ** Approval of Changes to the Table of Organization Information Technology
- 3. ** Approval of Change to the Table of Organization Domestic Relations
 Office
- 4. ** Approval of Change to the Table of Organization Criminal District Attorney's Office
- 5. ** Rescind Court Order No. 125148 and Approve Changes to the Table of Organization Public Health
- 6. ** Receive and File Tarrant County Civil Service Meeting Report of May 10, 2017

H. Public Health (Vinny Taneja)

- 1. Approval of Contract with The Center for Transforming Lives to Provide Childcare Services in a Family Assistance Center to Support the Medical Examiner in the Event of a Mass Disaster
- 2. ** Approval of Amendment No. 2 to Fiscal Year 2015-2016 Texas

 Department of State Health Services Community Preparedness

 Section/Bioterrorism Ebola Fund Grant Contract
- 3. ** Approval of Six Fiscal Year 2017-2018 Community Youth Development Service Provider Contract Renewals with Big Brothers Big Sisters Lone Star, Boys and Girls Clubs of Greater Fort Worth, Camp Fire First Texas, Girls Inc. of Tarrant County, Headline Mentors and Performing Arts, and Northside Inter-Community Agency, Inc.

I. Purchasing (Jack Beacham)

- 1. <u>Bid No. 2017-061 Annual Contract for Janitorial Supplies Countywide Various Vendors Per Unit Price</u>
 - a) Award Recommendation
- 2. <u>RFP No. 2017-068 Enterprise Disease Surveillance and Management System Public Health Commonwealth Informatics \$778,100.00</u>
 - a) Award Recommendation

- b) Contract Approval
- 3. <u>Bid No. 2017-072 Annual Contract for Purchase of Equipment Trailers Transportation Services and All Precincts Various Vendors Per Unit Price</u>
 - a) Award Recommendation
- 4. RFP No. 2017-081 Highly Specialized Transition and Aftercare Program
 Juvenile Services Brighter Possibilities Family Counseling \$141,875.00
 - a) Award Recommendation
 - b) Contract Approval
- 5. <u>Bid No. 2017-083 Annual Contract for Custom File Folders District Clerk's Office Various Vendors Per Unit Price</u>
 - a) Award Recommendation
- 6. RFP No. 2017-086 Out-Patient Treatment Services for Juveniles with Sexual Behavior Problems Juvenile Services Various Vendors \$120,000.00
 - a) Award Recommendation
 - b) Contract Approval
- 7. RFQ No. 2017-103 Suppliers of Vaccines Manufactured by Merck & Co., Inc. Public Health Various Vendors
 - a) Approval to Conduct Negotiations
- 8. <u>Bid No. 2015-103 Annual Contract for Pharmacy Services for Prescription Drug Dispensing Public Health</u>
 - a) Contract Extension
- 9. ** Bid No. 2015-106 Annual Contract for 340B Prescription Drug Wholesaler/Distributors Public Health Dixon Shane, d/b/a R&S Northeast Exercise Second Option for Renewal Same Firm Fixed Prices
 - a) Contract Renewal
- 10. ** Bid No. 2016-114 Annual Contract for U.S., Texas, and Tarrant County Flags Facilities Management Various Vendors Exercise First Option for Renewal Same Firm Fixed Prices
 - a) Contract Renewal

- 11. ** RFQ No. 2016-160 Mammography Services Public Health Various Vendors Exercise First Option for Renewal Same Contract Terms
 - a) Contract Renewal
- 12. ** RFP No. 2016-020 Operation of the Tarrant County Reentry First Stop Center Administrator's Office Cornerstone Assistance Network
 - a) Contract Approval
- 13. ** Approval of Subscriber Agreement for WGL Payroll Compliance on Checkpoint with Thomson Reuters
 - a) Contract Approval
- 14. ** RFQ No. 2017-724 Tarrant County Plaza Building Parking Garage Fire Alarm Replacement Facilities Management Guy Brown Fire & Safety, Inc., d/b/a Great Southwestern Fire and Safety \$28,414.00
 - a) Acceptance of Payment Bond
- 15. ** Hyland Software, Inc. SIRE Software Information Technology
 - a) Sole Source Designation
- 16. ** Life Technologies/Thermo Fisher Scientific Maintenance Support
 Services for Life Technologies Equipment Public Health and Medical
 Examiner's Office
 - a) Sole Source Renewal
- 17. ** Mortech Manufacturing, Inc. Hydraulic Autopsy Carriers Medical Examiner's Office
 - a) Sole Source Renewal
- 18. ** Approval of Interlocal Agreement between Travis County and Tarrant County for Cooperative Purchasing of Goods and Services
- 19. ** Permission to Take Bids/RFPs
- J. Sheriff's Department (Bill Waybourn)
 - 1. ** Approval of Fiscal Year 2018 Grant Application to the Texas Automobile Burglary and Theft Prevention Authority Auto Crimes Task Foce
- K. Tax Assessor-Collector (Ron Wright)

- 1. ** Approval of Property Tax Refunds
- 2. ** Approval of Property Tax Waivers of Penalty and Interest

L. Transportation Services (Bill Riley)

- 1. ** Approval of the Renewal of an Interlocal Agreement with the City of Fort Worth Related to the 2006 Transportation Bond Program
- 2. ** Plat Approval Allred Addition Precinct 1

M. County Judge and Commissioners

- 1. Interlocal Agreement, Precinct 1 (Commissioner Brooks)
 - a) Approval of Interlocal Agreement with the City of Fort Worth for the Reconstruction of Approximately 122,760 Feet of Roadway Known as Carter Park Road South
 - b) Approval to Begin Interlocal Agreement with the City of Fort
 Worth for the Reconstruction of Approximately 122,760 Feet of
 Roadway Known as Carter Park Road South
- 2. Interlocal Agreement, Precinct 2 (Commissioner Nguyen)
 - a) Approval of Interlocal Agreement with the Town of Pantego for the Two Inch Mill and Overlay of Approximately 1,100 Feet on Smith Berry Road from Pioneer Parkway to Gittiban Place
 - b) Approval to Begin Interlocal Agreement with the Town of Pantego for the Two Inch Mill and Overlay of Approximately
 1,100 Feet on Smith Berry Road from Pioneer Parkway to Gittiban Place
 - c) <u>Approval of Interlocal Agreement with the City of Kennedale for the Reconstruction of Approximately 430 Feet of Everman-Kennedale-Burleson Road</u>
 - d) Approval to Begin Interlocal Agreement with the City of Kennedale for the Reconstruction of Approximately 430 Feet of Everman-Kennedale-Burleson Road

N. Appointments to Various Boards

- 1. Child Protective Services Board
- 2. Tarrant County Hospital District Board of Managers
- 3. Tax Increment Finance District Boards
- 4. Historical Commission
- 5. Various Board Appointments

IX. APPROVAL OF BONDS AND CERTIFICATES OF SELF-INSURANCE

Setting of the official bond or self-insurance amounts and/or approval of bond or certificate of self-insurance for person elected or appointed in the past 60 days.

X. VARIOUS CLAIMS AND ADDENDUM

A. Approval of Claims and Addendum

XI. BRIEFING

A. State Highway 199 Corridor Master Plan

The Commissioners Court will be briefed by a representative from North Central Texas Council of Governments concerning State Highway 199.

B. <u>Presentation Regarding Participation in the City of Azle Tax Increment Financing Reinvestment Zone No. 1</u>

The Commissioners Court will be briefed regarding participation in the City of Azle Tax Increment Financing Reinvestment Zone No. 1.

C. <u>Legislative Issues</u>

The Commissioners Court will receive a weekly update concerning legislative activities of the Texas Legislature, along with Federal Government initiatives. Staff will provide materials that summarize the previous week's activities, county legislative initiatives and other issues relating to legislative activities. If needed, the Commissioners Court may take action regarding pending legislative issues.

XII. ANNOUNCEMENTS AND COMMENTS

XIII. PUBLIC COMMENTS

XIV. CLOSED MEETING - TUESDAY, MAY 23, 2017

A. Pending or Contemplated Litigation and Attorney-Client Information

1. <u>Tarrant County v. Josey Dunagan, Cause No. 2016-006156-3 (Katie Carr Rae, Assistant Criminal District Attorney)</u>

B. Real Estate Matters

1. 1312 Carson Street, Fort Worth (G.K. Maenius, County Administrator)

C. Personnel Matters

- 1. Elections Administrator (G.K. Maenius, County Administrator)
- D. Advice of Counsel
- **E.** Security Related Issues

F. Contract Deliberations

G. Economic Development Prospects

Closed Meeting upon completion of Open Meeting or at 10:00 a.m., whichever is later:

- (A) to discuss advice about pending or contemplated litigation, a settlement offer, or on a matter in which the duty of the attorney to the County under the Texas Disciplinary Rules of Professional Conduct of the State Bar of Texas conflict with the Texas Open Meeting Act, pursuant to Section 551.071, Texas Government Code;
- (B) to deliberate the purchase, exchange, lease, or value of real property, pursuant to Section 551.072, Texas Government Code;
- (C) to deliberate the appointment, employment, evaluation, reassignment, duties, discipline, or dismissal of a public officer or employee, or to hear complaint or charge against an officer or employee pursuant to Section 551.074, Texas Government Code;
- (D) to deliberate the deployment, or specific occasions for implementation, of security personnel or devices, pursuant to Section 551.076, Texas Government Code; and
- (E) to deliberate the business and financial issues related to a possible contract pursuant to Section 551.0725, Texas Government Code.
- (F) to deliberate the offer of a financial or other incentive to a business prospect as described in and pursuant to Section 551.087(1), Texas Government Code.

XV. COMMISSIONERS COURT RECONVENED

XVI. ADJOURNMENT



PAGE 1 OF 11

DATE: 05/23/2017

SUBJECT: STATE HIGHWAY 199 CORRIDOR MASTER PLAN

*** BRIEFING AGENDA ***

COMMISSIONERS COURT ACTION REQUESTED:

The Commissioners Court will be briefed on the State Highway (SH) 199 Corridor Master Plan.

BACKGROUND:

In December 2016, the Regional Transportation Council (RTC) approved \$100 million for SH 199 corridor improvements from 1-820 to downtown as part of the region's ten (10) year funding plan (in accordance with HB 20) and incorporated in the Texas Department of Transportation's (TxDOT) Unified Transportation Program in February 2017.

FISCAL IMPACT:

CC1	•	~ 1	• .		• . 1	. 1	1
Thora	10 10	ticonl	impoot	nggonintod	7771th	thia	hriating itam
111616	15 110	HSCAL	HIIDAGE	assuciaicu	willi	11112	briefing item.
			111111111111111111111111111111111111111		,,,,,,,,,,,,,,,,,,,,,,,,,,,,,,,,,,,,,,,	*****	0110111115 1001111

SUBMITTED BY: Administrator's Office	PREPARED BY: APPROVED BY:	
--------------------------------------	------------------------------	--

This Page Intentionally Left Blank.

Attachment B

Minutes of Commissioners Court



MINUTES

TARRANT COUNTY COMMISSIONERS COURT

Minutes of Commissioners Court, Special Term, REGULAR Meeting Tuesday, May 23, 2017

On Tuesday, May 23, 2017 at 10:00 A.M., the Honorable Commissioners Court of Tarrant County, Texas met for Special Term – Regular Meeting in the Commissioners' Courtroom at the Courthouse in the City of Fort Worth.

I. CALL TO ORDER AND ROLL CALL

The Commissioners' Court Clerk having called roll and a quorum being present, B. Glen Whitley, County Judge, called the meeting to order with members present:

County Judge - B. Glen Whitley	Presiding
Commissioner - Precinct 1 Roy Charles Brooks	Present
Commissioner - Precinct 2 Andy H. Nguyen	Present
Commissioner - Precinct 3 Gary Fickes	Present
Commissioner - Precinct 4 J.D. Johnson	Present

and County Clerk Mary Louise Garcia, represented by her duly appointed Deputy Chasey Winchester, when the following orders were made:

II. <u>INVOCATION</u>

The invocation was given by Reverend Geana Stuart, Lake Country Church in Fort Worth.

III. PLEDGES OF ALLEGIANCE TO THE UNITED STATES AND THE STATE OF TEXAS

IV. AGENDA ANNOUNCEMENTS

Item VIII I 4 - hold for two (2) weeks.

Item VIII 6, & 14 - held.

Item VIII L 1 - held.

There will be no Commissioners Court on Tuesday, May 30, 2017.

V. APPROVAL OF THE MINUTES

A. Minutes for Regular Meeting of May 16, 2017

Motion made by Commissioner - Precinct 4 J.D. Johnson and seconded by Commissioner - Precinct 2 Andy H. Nguyen to Approve Minutes for Regular Meeting of May 16, 2017

Passed 5-0 (None); Abstain: (None); Absent: (None)

Court Order Number: 125223

It is so ordered.

Official documents on file with County Clerk.

VI. PROCLAMATIONS, RESOLUTIONS AND PRESENTATIONS

A. Resolution of Commendation - Texas Christian University Horned Frogs: 2017

National Invitation Tournament Men's Basketball National Champions

(Commissioner Brooks)

Motion made by Commissioner - Precinct 1 Roy Charles Brooks and seconded by Commissioner - Precinct 4 J.D. Johnson to Approve Resolution of Commendation - Texas Christian University Horned Frogs: 2017 National Invitation Tournament Men's Basketball National Champions (Commissioner Brooks)

Passed 5-0 (None); Abstain: (None); Absent: (None)

Court Order Number: 125224

It is so ordered.

Official documents on file with County Clerk.

B. Proclamation - Mount Olivet Memorial Day Service (Judge Whitley)

Motion made by County Judge - B. Glen Whitley and seconded by Commissioner - Precinct 4 J.D. Johnson to Ratify Proclamation - Mount Olivet Memorial Day Service (Judge Whitley)

Passed 5-0 (None); Abstain: (None); Absent: (None)

Court Order Number: 125225

It is so ordered.

Official documents on file with County Clerk.

C. <u>Certificates of Recognition - Arlington Independent School District Valedictorian, Salutatorian, and Top Scholar Athletes (Commissioner Nguyen)</u>

Motion made by Commissioner - Precinct 2 Andy H. Nguyen and seconded by Commissioner - Precinct 1 Roy Charles Brooks to Receive and File Certificates of Recognition - Arlington Independent School District Valedictorian, Salutatorian, and Top Scholar Athletes (Commissioner Nguyen)

Passed 5-0 (None); Abstain: (None); Absent: (None)

Court Order Number: 125226

It is so ordered.

VII. CONSENT AGENDA

Motion made by Commissioner - Precinct 2 Andy H. Nguyen and seconded by Commissioner - Precinct 1 Roy Charles

Brooks to Approve Consent Agenda

Passed 5-0 (None); Abstain: (None); Absent: (None)

Court Order Number: 125227

It is so ordered.

Official documents on file with County Clerk.

VIII. REPORTS AND BUSINESS

A. Administrator (G.K. Maenius)

1. Action Concerning the Tarrant County Elections Administrator

Motion made by Commissioner - Precinct 4 J.D. Johnson and seconded by Commissioner - Precinct 1 Roy Charles Brooks to Approve Action Concerning Stephen Vickers, Tarrant County Elections Administrator

Passed 5-0 (None); Abstain: (None); Absent: (None)

Court Order Number: 125228

It is so ordered.

Official documents on file with County Clerk.

Item addressed after Closed Session

2. Approval of the Nomination of Alcon Research, Ltd. as a Texas Enterprise
Project and Approval of an Interlocal Agreement with the City of Fort Worth
Relating to the Nomination

Motion made by Commissioner - Precinct 1 Roy Charles Brooks and seconded by Commissioner - Precinct 4 J.D. Johnson to Approve Nomination of Alcon Research, Ltd. as a Texas Enterprise Project and Approval of an Interlocal Agreement with the City of Fort Worth Relating to the Nomination

Passed 5-0 (None); Abstain: (None); Absent: (None)

Court Order Number: 125229

It is so ordered.

Official documents on file with County Clerk.

3. Approval of the Nomination of Higginbotham Insurance Agency, Inc. as a Texas Enterprise Project and Approval of an Interlocal Agreement with the City of Fort Worth Relating to the Nomination

Motion made by Commissioner - Precinct 1 Roy Charles Brooks and seconded by Commissioner - Precinct 4 J.D. Johnson to Approve Nomination of Higginbotham Insurance Agency, Inc. as a Texas Enterprise Project and Approval of an Interlocal Agreement with the City of Fort Worth Relating to the Nomination

Passed 5-0 (None); Abstain: (None); Absent: (None)

Court Order Number: 125230

It is so ordered.

Official documents on file with County Clerk.

4. Approval of a Resolution Relating to Arlington Higher Education Finance
Corporation's Use of Tax Exempt Financing on Behalf of Uplift Education
Charter Schools for Certain Facilities Located in Tarrant County, Texas

Motion made by Commissioner - Precinct 1 Roy Charles Brooks and seconded by Commissioner - Precinct 2 Andy H. Nguyen to Approve Resolution Relating to Arlington Higher Education Finance Corporation's Use of Tax Exempt Financing on Behalf of Uplift Education Charter Schools for Certain Facilities Located in Tarrant County, Texas

Passed 5-0 (None); Abstain: (None); Absent: (None)

Court Order Number: 125231

It is so ordered.

Official documents on file with County Clerk.

5. ** Approval of Sale of Foreclosure Properties Located at 5005 Yeary Street, 5017 Yeary Street and 5004 Cowden Street, Held in Trust by the Castleberry Independent School District, at Below Market Value, Judgment or Taxes Due

Court Order Number: 125232

It is so ordered.

Official documents on file with County Clerk.

6. ** Receive and File the Texas Floodplain Management Association 2017 John Ivey Higher Standards Award from the North Central Texas Council of Governments

Court Order Number: 125233

It is so ordered.

Official documents on file with County Clerk.

7. ** Receive and File the Administrative Order Formalizing the Reappointment of the Tarrant County Auditor by the District Judges of Tarrant County, Texas and Approval of the Certificate of Self-Insurance by Tarrant County in Lieu of Bond

Court Order Number: 125234

It is so ordered.

Official documents on file with County Clerk.

8. ** Approval of Amendment No. 9 to the Lease Agreement with Guinn Healthcare Technologies, LLC for Space at the Resource Connection

It is so ordered.

Official documents on file with County Clerk.

9. ** Approval of the 2017 Tarrant County Housing Assistance Office Annual Agency Plan and the Housing and Urban Development Certification Form - Housing Assistance

Court Order Number: 125236

It is so ordered.

Official documents on file with County Clerk.

10. ** Approval of HAP Subsidy Payments between Landlords and Tarrant County, d/b/a Tarrant County Housing Assistance Office

Court Order Number: 125237

It is so ordered.

Official documents on file with County Clerk.

11. ** Approval of HAP Contracts and/or Contract Amendments between Landlords and Tarrant County, d/b/a Tarrant County Housing Assistance Office

Court Order Number: 125238

It is so ordered.

Official documents on file with County Clerk.

12. ** Approval of Amendment No. 1 to the Fiscal Year 2016-2017 HIV Health and Social Services Subrecipient Contract with AIDS Outreach Center – HIV Administrative Agency

Court Order Number: 125239

It is so ordered.

Official documents on file with County Clerk.

13. ** Receive and File Briefing Agenda

Court Order Number: 125240

It is so ordered.

Official documents on file with County Clerk.

14. ** Approval of Out-of-State Travel Requests

Court Order Number: 125241

It is so ordered.

Official documents on file with County Clerk.

B. Auditor (Renee Tidwell)

1. Approval of Release of Depository Collateral

Motion made by Commissioner - Precinct 2 Andy H. Nguyen and seconded by Commissioner - Precinct 3 Gary Fickes to Approve Release of Depository Collateral

Passed 5-0 (None); Abstain: (None); Absent: (None)

Court Order Number: 125242

It is so ordered.

Official documents on file with County Clerk.

C. Budget and Risk Management (Debbie Schneider)

1. ** Approval of Fiscal Year 2017 Appropriation Adjustments

Court Order Number: 125243

It is so ordered.

Official documents on file with County Clerk.

2. ** Approval of Exceptions to Fee Schedule for Court Interpreters

Court Order Number: 125244

It is so ordered.

Official documents on file with County Clerk.

3. ** Receive and File Risk Management Board Minutes - April 26, 2017

Court Order Number: 125245

It is so ordered.

Official documents on file with County Clerk.

D. Criminal District Attorney (Sharen Wilson)

1. ** Approval Of Professional Service Contract between Tarrant County and Registered Nurse Sherri Lynn Montoya for Phlebotomist Services During the No Refusal Program Holidays

Court Order Number: 125246

It is so ordered.

Official documents on file with County Clerk.

E. District Clerk (Tom Wilder)

1. ** Authorization to Remove Uncollectible Court Costs from the Taxing Units Accounts Receivable Balances

Court Order Number: 125247

It is so ordered.

Official documents on file with County Clerk.

F. Facilities Management (David Phillips)

1. ** Approval of Contract with Mas-Tek Engineering and Associates, Inc. for Construction Materials Engineering Testing Services for the Dionne Phillips Bagsby Southwest Subcourthouse Expansion and Renovation Project, 6551 Granbury Road, Fort Worth

Court Order Number: 125248

It is so ordered.

Official documents on file with County Clerk.

2. ** Approval of Amendment No. 1 to the Professional Architectural Services Contract with Hahnfeld Hoffer Stanford for Additional Project Administration and Security Consulting Services to Design Security Surveillance Systems

Court Order Number: 125249

It is so ordered.

Official documents on file with County Clerk.

3. ** Approval of Building Alterations in the Information Technology Department on the 4th Floor of the Tarrant County Plaza Building, 200 Taylor Street, Fort Worth

Court Order Number: 125250

It is so ordered.

Official documents on file with County Clerk.

4. ** Approval of a Building Alteration to Tarrant County's Credit Union 2nd Floor Lobby Area in the Plaza Building, 200 Taylor Street, Fort Worth

Court Order Number: 125251

It is so ordered.

Official documents on file with County Clerk.

5. ** Receive and File Special Warranty Deed, Owner's Title Policy and Lease Agreement for Real Property Located at 350 West Belknap Street, Fort Worth

It is so ordered.

Official documents on file with County Clerk.

G. Human Resources (Tina Glenn)

1. Receive and File the Personnel Agenda

Motion made by Commissioner - Precinct 2 Andy H. Nguyen and seconded by Commissioner - Precinct 1 Roy Charles Brooks to Receive and File the Personnel Agenda

Passed 5-0 (None); Abstain: (None); Absent: (None)

Court Order Number: 125253

It is so ordered.

Official documents on file with County Clerk.

2. ** Approval of Changes to the Table of Organization – Information Technology

Court Order Number: 125254

It is so ordered.

Official documents on file with County Clerk.

3. ** Approval of Change to the Table of Organization – Domestic Relations Office

Court Order Number: 125255

It is so ordered.

Official documents on file with County Clerk.

4. ** Approval of Change to the Table of Organization – Criminal District Attorney's Office

Court Order Number: 125256

It is so ordered.

Official documents on file with County Clerk.

5. ** Rescind Court Order No. 125148 and Approve Changes to the Table of Organization – Public Health

Court Order Number: 125257

It is so ordered.

Official documents on file with County Clerk.

6. ** Receive and File Tarrant County Civil Service Meeting Report of May 10, 2017

It is so ordered.

Official documents on file with County Clerk.

H. Public Health (Vinny Taneja)

1. Approval of Contract with The Center for Transforming Lives to Provide Childcare Services in a Family Assistance Center to Support the Medical Examiner in the Event of a Mass Disaster

Motion made by Commissioner - Precinct 1 Roy Charles Brooks and seconded by Commissioner - Precinct 2 Andy H. Nguyen to Approve Contract with The Center for Transforming Lives to Provide Childcare Services in a Family Assistance Center to Support the Medical Examiner in the Event of a Mass Disaster

Passed 5-0 (None); Abstain: (None); Absent: (None)

Court Order Number: 125259

It is so ordered.

Official documents on file with County Clerk.

2. ** Approval of Amendment No. 2 to Fiscal Year 2015-2016 Texas Department of State Health Services Community Preparedness Section/Bioterrorism Ebola Fund Grant Contract

Court Order Number: 125260

It is so ordered.

Official documents on file with County Clerk.

3. ** Approval of Six Fiscal Year 2017-2018 Community Youth Development Service Provider Contract Renewals with Big Brothers Big Sisters Lone Star, Boys and Girls Clubs of Greater Fort Worth, Camp Fire First Texas, Girls Inc. of Tarrant County, Headline Mentors and Performing Arts, and Northside Inter-Community Agency, Inc.

Court Order Number: 125261

It is so ordered.

Official documents on file with County Clerk.

I. Purchasing (Jack Beacham)

1. <u>Bid No. 2017-061 - Annual Contract for Janitorial Supplies - Countywide - Various Vendors - Per Unit Price</u>

Motion made by Commissioner - Precinct 4 J.D. Johnson and seconded by Commissioner - Precinct 3 Gary Fickes to Approve Bid No. 2017-061 - Annual Contract for Janitorial Supplies - Countywide - Various Vendors - Per Unit Price

Passed 5-0 (None); Abstain: (None); Absent: (None)

It is so ordered.

Official documents on file with County Clerk.

2. RFP No. 2017-068 - Enterprise Disease Surveillance and Management System - Public Health - Commonwealth Informatics - \$778,100.00

Motion made by Commissioner - Precinct 1 Roy Charles Brooks and seconded by Commissioner - Precinct 2 Andy H. Nguyen to Approve RFP No. 2017-068 - Enterprise Disease Surveillance and Management System - Public Health - Commonwealth Informatics - \$778,100.00

Passed 5-0 (None); Abstain: (None); Absent: (None)

Court Order Number: 125263

It is so ordered.

Official documents on file with County Clerk.

3. <u>Bid No. 2017-072 - Annual Contract for Purchase of Equipment Trailers - Transportation Services and All Precincts - Various Vendors - Per Unit Price</u>

Motion made by Commissioner - Precinct 4 J.D. Johnson and seconded by Commissioner - Precinct 2 Andy H. Nguyen to Approve Bid No. 2017-072 - Annual Contract for Purchase of Equipment Trailers - Transportation Services and All Precincts - Various Vendors - Per Unit Price

Passed 5-0 (None); Abstain: (None); Absent: (None)

Court Order Number: 125264

It is so ordered.

Official documents on file with County Clerk.

4. RFP No. 2017-081 - Highly Specialized Transition and Aftercare Program - Juvenile Services - Brighter Possibilities Family Counseling - \$141,875.00

Item held for two (2) weeks.

5. <u>Bid No. 2017-083 - Annual Contract for Custom File Folders - District Clerk's Office - Various Vendors - Per Unit Price</u>

Motion made by Commissioner - Precinct 2 Andy H. Nguyen and seconded by Commissioner - Precinct 1 Roy Charles Brooks to Approve Bid No. 2017-083 - Annual Contract for Custom File Folders - District Clerk's Office - Various Vendors - Per Unit Price

Passed 5-0 (None); Abstain: (None); Absent: (None)

Court Order Number: 125265

It is so ordered.

Official documents on file with County Clerk.

6. RFP No. 2017-086 - Out-Patient Treatment Services for Juveniles with Sexual Behavior Problems - Juvenile Services - Various Vendors - \$120,000.00

Item held.

7. RFQ No. 2017-103 - Suppliers of Vaccines Manufactured by Merck & Co., Inc. - Public Health - Various Vendors

Motion made by Commissioner - Precinct 2 Andy H. Nguyen and seconded by Commissioner - Precinct 4 J.D. Johnson to Approve RFQ No. 2017-103 - Suppliers of Vaccines Manufactured by Merck & Co., Inc. - Public Health - Various Vendors

Passed 5-0 (None); Abstain: (None); Absent: (None)

Court Order Number: 125266

It is so ordered.

Official documents on file with County Clerk.

8. <u>Bid No. 2015-103 - Annual Contract for Pharmacy Services for Prescription</u>
<u>Drug Dispensing - Public Health</u>

Motion made by Commissioner - Precinct 1 Roy Charles Brooks and seconded by Commissioner - Precinct 2 Andy H. Nguyen to Approve Bid No. 2015-103 - Annual Contract for Pharmacy Services for Prescription Drug Dispensing - Public Health

Passed 5-0 (None); Abstain: (None); Absent: (None)

Court Order Number: 125267

It is so ordered.

Official documents on file with County Clerk.

9. ** Bid No. 2015-106 - Annual Contract for 340B Prescription Drug Wholesaler/Distributors - Public Health - Dixon Shane, d/b/a R&S Northeast - Exercise Second Option for Renewal - Same Firm Fixed Prices

Court Order Number: 125268

It is so ordered.

Official documents on file with County Clerk.

10. ** Bid No. 2016-114 - Annual Contract for U.S., Texas, and Tarrant County Flags - Facilities Management - Various Vendors - Exercise First Option for Renewal - Same Firm Fixed Prices

Court Order Number: 125269

It is so ordered.

Official documents on file with County Clerk.

11. ** RFQ No. 2016-160 - Mammography Services - Public Health - Various Vendors - Exercise First Option for Renewal - Same Contract Terms

Court Order Number: 125270

It is so ordered.

Official documents on file with County Clerk.

12. ** RFP No. 2016-020 - Operation of the Tarrant County Reentry First Stop Center - Administrator's Office - Cornerstone Assistance Network

Court Order Number: 125271

It is so ordered.

Official documents on file with County Clerk.

13. ** Approval of Subscriber Agreement for WGL Payroll Compliance on Checkpoint with Thomson Reuters

Court Order Number: 125272

It is so ordered.

Official documents on file with County Clerk.

14. RFQ No. 2017-724 - Tarrant County Plaza Building Parking Garage Fire Alarm Replacement - Facilities Management - Guy Brown Fire & Safety, Inc., d/b/a Great Southwestern Fire and Safety - \$28,414.00

Item held.

15. ** Hyland Software, Inc. - SIRE Software - Information Technology

Court Order Number: 125273

It is so ordered.

Official documents on file with County Clerk.

16. ** Life Technologies/Thermo Fisher Scientific - Maintenance Support Services for Life Technologies Equipment - Public Health and Medical Examiner's Office

Court Order Number: 125274

It is so ordered.

Official documents on file with County Clerk.

17. ** Mortech Manufacturing, Inc. - Hydraulic Autopsy Carriers - Medical Examiner's Office

Court Order Number: 125275

It is so ordered.

Official documents on file with County Clerk.

18. ** Approval of Interlocal Agreement between Travis County and Tarrant County for Cooperative Purchasing of Goods and Services

It is so ordered.

Official documents on file with County Clerk.

19. ** Permission to Take Bids/RFPs

Court Order Number: 125277

It is so ordered.

Official documents on file with County Clerk.

J. Sheriff's Department (Bill Waybourn)

1. ** Approval of Fiscal Year 2018 Grant Application to the Texas Automobile Burglary and Theft Prevention Authority - Auto Crimes Task Foce

Court Order Number: 125278

It is so ordered.

Official documents on file with County Clerk.

K. Tax Assessor-Collector (Ron Wright)

1. ** Approval of Property Tax Refunds

Court Order Number: 125279

It is so ordered.

Official documents on file with County Clerk.

2. ** Approval of Property Tax Waivers of Penalty and Interest

Court Order Number: 125280

It is so ordered.

Official documents on file with County Clerk.

L. Transportation Services (Bill Riley)

1. Approval of the Renewal of an Interlocal Agreement with the City of Fort Worth Related to the 2006 Transportation Bond Program

Item held.

2. ** Plat Approval – Allred Addition – Precinct 1

Court Order Number: 125281

It is so ordered.

M. County Judge and Commissioners

- 1. <u>Interlocal Agreement, Precinct 1 (Commissioner Brooks)</u>
- a) Approval of Interlocal Agreement with the City of Fort Worth for the Reconstruction of Approximately 122,760 Feet of Roadway Known as Carter Park Road South

Motion made by Commissioner - Precinct 1 Roy Charles Brooks and seconded by Commissioner - Precinct 4 J.D.

Johnson to Approve Interlocal Agreement with the City of Fort Worth for the Reconstruction of Approximately 122,760

Feet of Roadway Known as Carter Park Road South

Passed 5-0 (None); Abstain: (None); Absent: (None)

Court Order Number: 125282

It is so ordered.

Official documents on file with County Clerk.

b) Approval to Begin Interlocal Agreement with the City of Fort Worth for the Reconstruction of Approximately 122,760 Feet of Roadway Known as Carter Park Road South

Motion made by Commissioner - Precinct 2 Andy H. Nguyen and seconded by Commissioner - Precinct 4 J.D. Johnson to Approve Beginning Interlocal Agreement with the City of Fort Worth for the Reconstruction of Approximately 122,760 Feet of Roadway Known as Carter Park Road South

Passed 5-0 (None); Abstain: (None); Absent: (None)

Court Order Number: 125283

It is so ordered.

Official documents on file with County Clerk.

- 2. Interlocal Agreement, Precinct 2 (Commissioner Nguyen)
- a) Approval of Interlocal Agreement with the Town of Pantego for the Two Inch Mill and Overlay of Approximately 1,100 Feet on Smith Berry Road from Pioneer Parkway to Gittiban Place

Motion made by Commissioner - Precinct 2 Andy H. Nguyen and seconded by Commissioner - Precinct 4 J.D. Johnson to Approve Interlocal Agreement with the Town of Pantego for the Two Inch Mill and Overlay of Approximately 1,100 Feet on Smith Berry Road from Pioneer Parkway to Gittiban Place

Passed 5-0 (None); Abstain: (None); Absent: (None)

Court Order Number: 125284

It is so ordered.

Official documents on file with County Clerk.

b) Approval to Begin Interlocal Agreement with the Town of Pantego for the Two Inch Mill and Overlay of Approximately 1,100 Feet on Smith Berry Road from Pioneer Parkway to Gittiban Place

Motion made by Commissioner - Precinct 2 Andy H. Nguyen and seconded by Commissioner - Precinct 4 J.D. Johnson to Approve Beginning Interlocal Agreement with the Town of Pantego for the Two Inch Mill and Overlay of Approximately 1,100 Feet on Smith Berry Road from Pioneer Parkway to Gittiban Place

Passed 5-0 (None); Abstain: (None); Absent: (None)

Court Order Number: 125285

It is so ordered.

Official documents on file with County Clerk.

c) Approval of Interlocal Agreement with the City of Kennedale for the Reconstruction of Approximately 430 Feet of Everman-Kennedale-Burleson Road

Motion made by Commissioner - Precinct 2 Andy H. Nguyen and seconded by Commissioner - Precinct 4 J.D. Johnson to Approve Interlocal Agreement with the City of Kennedale for the Reconstruction of Approximately 430 Feet of Everman-Kennedale-Burleson Road

Passed 5-0 (None); Abstain: (None); Absent: (None)

Court Order Number: 125286

It is so ordered.

Official documents on file with County Clerk.

d) Approval to Begin Interlocal Agreement with the City of Kennedale for the Reconstruction of Approximately 430 Feet of Everman-Kennedale-Burleson Road

Motion made by Commissioner - Precinct 2 Andy H. Nguyen and seconded by Commissioner - Precinct 4 J.D. Johnson to Approve Beginning Interlocal Agreement with the City of Kennedale for the Reconstruction of Approximately 430 Feet of Everman-Kennedale-Burleson Road

Passed 5-0 (None); Abstain: (None); Absent: (None)

Court Order Number: 125287

It is so ordered.

Official documents on file with County Clerk.

N. Appointments to Various Boards

- 1. Child Protective Services Board
- 2. Tarrant County Hospital District Board of Managers
- 3. Tax Increment Finance District Boards
- 4. Historical Commission

5. Various Board Appointments

IX. APPROVAL OF BONDS AND CERTIFICATES OF SELF-INSURANCE

X. VARIOUS CLAIMS AND ADDENDUM

A. Approval of Claims and Addendum

Motion made by Commissioner - Precinct 1 Roy Charles Brooks and seconded by Commissioner - Precinct 2 Andy H. Nguyen to Approve Various Claims and Addendum

Passed 5-0 (None); Abstain: (None); Absent: (None)

Court Order Number: 125288

It is so ordered.

Official documents on file with County Clerk.

XI. BRIEFING

A. <u>State Highway 199 Corridor Master Plan The Commissioners Court will be briefed by a representative from North Central Texas Council of Governments concerning State Highway 199.</u>

Bill Jones, Mayor Pro Tem of Azle, spoke regarding State Highway 199.

B. <u>Presentation Regarding Participation in the City of Azle Tax Increment Financing</u>
Reinvestment Zone No. 1

The Commissioners Court will be briefed regarding participation in the City of Azle Tax Increment Financing Reinvestment Zone No. 1.

C. <u>Legislative Issues</u>

The Commissioners Court will receive a weekly update concerning legislative activities of the Texas Legislature, along with Federal Government initiatives. Staff will provide materials that summarize the previous week's activities, county legislative initiatives and other issues relating to legislative activities. If needed, the Commissioners Court may take action regarding pending legislative issues.

XII. ANNOUNCEMENTS AND COMMENTS

XIII. PUBLIC COMMENTS

Anthony W. Abbs of Fort Worth spoke regarding the City of North Richland Hills Police Department and the Tarrant County Criminal District Attorney's office.

Commissioners Court recessed into Closed Session at 11:49 a.m.

XIV. CLOSED MEETING - TUESDAY, MAY 23, 2017

A. Pending or Contemplated Litigation and Attorney-Client Information

1. Tarrant County v. Josey Dunagan, Cause No. 2016-006156-3 (Katie Carr Rae,

Assistant Criminal District Attorney)

В.	Real	Estate	Matters
17.	IX CAL	Estate	TYTALLUS S

1. 1312 Carson Street, Fort Worth (G.K. Maenius, County Administrator)

C. Personnel Matters

- 1. Elections Administrator (G.K. Maenius, County Administrator)
- D. Advice of Counsel
- **E.** Security Related Issues
- F. Contract Deliberations
- **G.** Economic Development Prospects

XV. COMMISSIONERS COURT RECONVENED

Commissioners Court Reconvened at 12:42 p.m. Honorable B. Glen Whitley, County Judge, Presiding Roy Charles Brooks, Commissioner Precinct #1, Present Andy H. Nguyen, Commissioner Precinct #2, Present Gary Fickes, Commissioner Precinct #3, Present J. D. Johnson, Commissioner Precinct #4, Present

XVI. ADJOURNMENT

Commissioners Court was adjourned a	at 12:43 p.m.	
	APPROVED BY:	
	ATTROVED DT	D. Class Whiteless Country Indian
		B. Glen Whitley, County Judge
	SUBMITTED BY:	Mary Louise Garcia, County Clerk
	BY:	
	рт:_	Characteristic Day 4
		Chasey Winchester, Deputy

Attachment C

PowerPoint Presentation



Early Clarification on Policy Questions

- Balance mobility and land use access?
- Keep on-system status?
- Maximize TxDOT revenues?
- Balance lanes and design to "context"

In December 2016, RTC approved \$100 million for SH 199 south of IH 820 as part of the 10-year UTP



Study Overview

Limits: IH 820 to Belknap

Length: 6 Miles

Scope

- Existing Conditions Analysis
- Traffic Assessment
- Economic Market Analysis
- Stakeholder and Public Involvement
- Corridor Design and Operation
 - o Drainage Assessment
 - o Urban Design/Streetscape Alternatives
 - o Multi-Modal Safety





SH 199 Corridor Master Plan

Study Purpose and Goals

Provide a basis for the future design of the roadway and develop a phased approach for making improvements to SH 199

Goals:

- Evaluate alternatives to maintain the flow of traffic through the corridor
- Provide transportation options for all modes
- Improve drainage
- Provide economic development opportunities



Challenges and Opportunities

What is Great?

- Historical Context of the Corridor
- Parks in the Area
- Adjacent Neighborhoods
- Vistas and Views
- Redevelopment Opportunities

What are the Challenges?

- Traffic Volumes
- Drainage
- Topography
- Number and Size of Driveways
- Speed
- Safety
- Pedestrian Access
- Making the Corridor Attractive to Businesses
- Adjacency to Parkland and a Historic Neighborhood

What are the Opportunities?

- Right-of-Way Width
- Increase Pedestrian/Bike Connectivity to Parks and Trails
- Park and Ride near IH 820
- More Mixed-Use Development
- Enhanced Urban Design



SH 199 Corridor Master Plan

Traffic Data

2016 Average Daily Traffic ¹ 30,050 to 35,800 vpd

2040 Projections² 50,200 to 55,700 vpd

Crash Data (2010-2014)

- 1,191 vehicle crashes with 9 fatalities
- 18 pedestrian related crashes with 3 fatalities
- 3 bicycle related crashes with 0 fatalities

VPD = vehicles per day

- $^{\rm 1}$ Based on Traffic Counts Taken in April 2016
- ² Projected Traffic Volumes Based on NCTCOG *Mobility 2040*

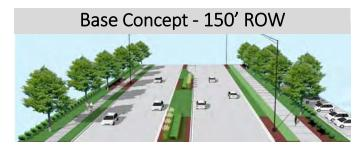


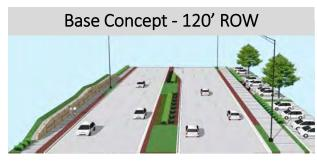


Proposed Improvements

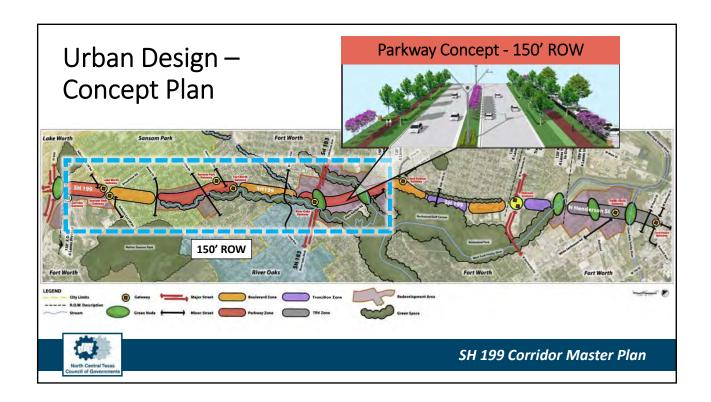
- Reconstruct and widen the existing roadway
 - 6 lanes from IH 820 to University Drive/Northside Drive
 - 4 lanes from University Drive/ Northside Drive to Belknap Street
- Convert rural cross section (open drainage ditches) to urban (curb & gutter with wide sidewalks)

No significant purchases of land (right-of-way) are anticipated









Stakeholder and Public Involvement

- Stakeholder Steering Committee
 Meetings 6 held to date
- Stakeholder meetings
- Community Meeting #1 –
 October 2016
- Presentations to community groups





SH 199 Corridor Master Plan

Next Steps

- SH 199 Community Meeting #2 at River Oaks Community Center on Wednesday, May 31st from 6 pm to 8 pm
- Finalize recommendations and cost estimates
- Prepare final report
- Work with TxDOT to initiate preliminary engineering and environmental process for the project



Appendix III-E Comments

This Page Intentionally Left Blank.

Table III-3. Comments Sorted by Date

Date Received	Commenter Affiliation	Type of Meeting	Comment	Category
6/4/2015	Various	Stakeholder Coordination	Excited for the opportunity for redevelopment.	
6/4/2015	Various	Stakeholder Coordination	Concerned about the loss of revenue during construction.	Construction
6/4/2015	Fort Worth	Stakeholder Coordination	TxDOT should begin the schematic and environmental process as soon as possible.	General
3/23/2016	TxDOT	Stakeholder Coordination	TxDOT has had inquiries about driveway access and know there are issues in the corridor related to drainage, parking in the state right-of-way, and the poor condition of the pavement.	General
3/23/2016	TxDOT	Stakeholder Coordination	Would like to see a six-lane section built to current standards.	Design/Traffic
3/23/2016	TxDOT	Stakeholder Coordination	Access management will be a challenge.	Access
3/23/2016	TxDOT	Stakeholder Coordination	Inlets should meet 10-year design criteria and cross drainage should meet 25-year.	Drainage
3/23/2016	TxDOT	Stakeholder Coordination	On the concept of low-impact drainage design, this seems to be better suited for a more urban/downtown area; the life-cycle and maintenance costs need to be addressed.	Drainage
7/28/2016	Various	Stakeholder Steering Committee Meeting	What is great (about the current SH 199 corridor)? Adjacent neighborhood.	Urban Design
7/28/2016	Various	Stakeholder Steering Committee Meeting	What is great (about the current SH 199 corridor)? Redevelopment opportunities.	Economic/ Development
7/28/2016	Various	Stakeholder Steering Committee Meeting	What is great (about the current SH 199 corridor)? Vistas and views.	Urban Design
7/28/2016	Various	Stakeholder Steering Committee Meeting	What is great (about the current SH 199 corridor)? Efficiency and presence of mass transit.	Transit
7/28/2016	Various	Stakeholder Steering Committee Meeting	What is great (about the current SH 199 corridor)? Trinity River Vision/Panther Island development.	Economic/ Development

Table III-3. Comments Sorted by Date

Date Received	Commenter Affiliation	Type of Meeting	Comment	Category
7/28/2016	Various	Stakeholder Steering Committee Meeting	What is great (about the current SH 199 corridor)? Walmart investment.	Economic/ Development
7/28/2016	Various	Stakeholder Steering Committee Meeting	What are challenges? Number of driveways.	Design/Traffic
7/28/2016	Various	Stakeholder Steering Committee Meeting	What are challenges? Drainage infrastructure.	Drainage
7/28/2016	Various	Stakeholder Steering Committee Meeting	What are challenges? Pedestrian accessibility.	Bicycle/ Pedestrian
7/28/2016	Various	Stakeholder Steering Committee Meeting	What are challenges? Number of auto-related developments.	Economic/ Development
7/28/2016	Various	Stakeholder Steering Committee Meeting	What are challenges? Development on natural edge.	Economic/ Development
7/28/2016	Various	Stakeholder Steering Committee Meeting	What are challenges? Vehicular speed.	Design/Traffic
7/28/2016	Various	Stakeholder Steering Committee Meeting	What are opportunities (in the current SH 199 corridor)? Existing right-of-way width.	Design/Traffic
7/28/2016	Various	Stakeholder Steering Committee Meeting	What are opportunities (in the current SH 199 corridor)? Linear form based code.	Economic/ Development

Table III-3. Comments Sorted by Date

Date Received	Commenter Affiliation	Type of Meeting	Comment	Category
7/28/2016	Various	Stakeholder Steering Committee Meeting	What are opportunities (in the current SH 199 corridor)? Pedestrian and bicycle accommodations with park connectivity.	Bicycle/ Pedestrian
7/28/2016	Various	Stakeholder Steering Committee Meeting	What are opportunities (in the current SH 199 corridor)? FWTA Park and Ride at IH 820 and SH 199.	Transit
7/28/2016	Various	Stakeholder Steering Committee Meeting	What are opportunities (in the current SH 199 corridor)? Anchor sites for development that bring customers to corridor.	Economic/ Development
7/28/2016	Various	Stakeholder Steering Committee Meeting	What are opportunities (in the current SH 199 corridor)? Better defined site access.	Access
7/28/2016	FWTA	Stakeholder Steering Committee Meeting	It is important to making access to bus transit safer.	Transit
7/28/2016	FWTA	Stakeholder Steering Committee Meeting	Preserving existing topography. The current retaining walls near the University Drive intersection could be used as a public art opportunity.	Urban Design
8/15/2016	Sansom Park	Stakeholder Coordination	What is great (about the current SH 199 corridor)? The roadway itself and its historical background. It would be good to retain the road's heritage through Samson Park as "Thunder Road", a historical name for this section of SH 199.	Urban Design
8/15/2016	Sansom Park	Stakeholder Coordination	What are challenges (in the current SH 199 corridor)? The absence of a raised median and curbs to direct traffic flow may contribute to crashes.	Safety
8/15/2016	Sansom Park	Stakeholder Coordination	What are challenges (in the current SH 199 corridor)? Crossover issues at the non-signalized intersections of Norfleet Street and Cheyenne Street. The turn lanes seem to be too short.	Design/Traffic
8/15/2016	Sansom Park	Stakeholder Coordination	What are challenges (in the current SH 199 corridor)? Creating a thoroughfare to move traffic but that people can still easily exit the roadway and shop.	Design/Traffic
8/15/2016	Sansom Park	Stakeholder Coordination	What are challenges (in the current SH 199 corridor)? Some businesses are not meeting the parking criteria because of parcel size.	Economic/ Development
8/15/2016	Sansom Park	Stakeholder Coordination	What are challenges (in the current SH 199 corridor)? Drainage and flooding is a significant problem.	Drainage

September 2017

Table III-3. Comments Sorted by Date

Date Received	Commenter Affiliation	Type of Meeting	Comment	Category
8/15/2016	Sansom Park	Stakeholder Coordination	What are opportunities (in the current SH 199 corridor)? Opportunities exist for mixed-use development. Growth of small businesses versus large "box-style" commercial development. Creation of an urban village feel with businesses sited closer to the roadway with parking in back. The area surrounding the roadway is primed for redevelopment. Focus on a retail-friendly corridor.	Economic/ Development
8/15/2016	Sansom Park	Stakeholder Coordination	What does success look like? A vibrant mixed-use retail corridor with pedestrians and cyclists.	General
8/18/2016	Lake Worth	Stakeholder Coordination	What is great (about the current SH 199 corridor)? The current roadway through Lake Worth is great with no major drainage or traffic issues.	Design/Traffic
8/18/2016	Lake Worth	Stakeholder Coordination	What are challenges (in the current SH 199 corridor)? The increased traffic volumes and future volumes. High peak-hour traffic volumes.	Design/Traffic
8/18/2016	Lake Worth	Stakeholder Coordination	What are challenges (in the current SH 199 corridor)? Drainage, property access, and lot size in the southern portion of the corridor.	Economic/ Development
8/18/2016	Lake Worth	Stakeholder Coordination	What are opportunities (in the current SH 199 corridor)? Slow down traffic.	Design/Traffic
8/18/2016	Lake Worth	Stakeholder Coordination	What are opportunities (in the current SH 199 corridor)? Fix drainage in other parts of the corridor.	Drainage
8/18/2016	Lake Worth	Stakeholder Coordination	What are opportunities (in the current SH 199 corridor)? Improve access.	Access
8/18/2016	Lake Worth	Stakeholder Coordination	What does success look like? A commercial corridor that people utilize and provides good access to businesses.	General
8/22/2016	River Oaks	Stakeholder Coordination	What is great (about the current SH 199 corridor)? The plethora of areas for redevelopment.	Economic/ Development
8/22/2016	River Oaks	Stakeholder Coordination	What is great (about the current SH 199 corridor)? The traffic flow is good.	Design/Traffic
8/22/2016	River Oaks	Stakeholder Coordination	What are challenges (in the current SH 199 corridor)? Traffic flow through intersections needs improvement; Roberts Cut Off Road and SH 199 are particularly bad.	Design/Traffic
8/22/2016	River Oaks	Stakeholder Coordination	What are challenges (in the current SH 199 corridor)? Some drainage easements and channels around SH 199 are of unknown ownership; improvements to these systems in the past have been difficult because of the unknown ownership. Most of the drainage areas in River Oaks are privately owned.	Drainage
8/22/2016	River Oaks	Stakeholder Coordination	What are challenges (in the current SH 199 corridor)? Economic development is a challenge. Most of the infrastructure for the corridor still needs improvements to make it attractive to businesses; it is currently not attractive.	Economic/ Development

September 2017

Table III-3. Comments Sorted by Date

Date Received	Commenter Affiliation	Type of Meeting	Comment	Category
8/22/2016	River Oaks	Stakeholder Coordination	What are opportunities (in the current SH 199 corridor)? Economic development when the infrastructure is improved and connectivity to downtown Fort Worth is maintained.	Economic/ Development
8/22/2016	River Oaks	Stakeholder Coordination	What does success look like? A corridor that supports both economic development and creates a modern infrastructure corridor.	General
9/1/2016	Fort Worth	Stakeholder Steering Committee Meeting	SH 199 improvements should include linkages from schools, trails, and community centers to proposed development nodes.	Bicycle/ Pedestrian
9/1/2016	Fort Worth	Stakeholder Steering Committee Meeting	Need for a strong private partner to assist in the redevelopment process and importance of prioritizing development to obtain the highest and best use of property.	Economic/ Development
9/29/2016	TxDOT Fort Worth	Stakeholder Steering Committee Meeting	Dynamic lane assignments .be used to vary the use of lanes during morning peak, evening peak, and unique traffic situations.	Design/Traffic
10/24/2016	Public	Community Meeting	Public transportation, pedestrian, and bicycle improvements are recommended	Bicycle/ Pedestrian
10/24/2016	Public	Community Meeting	Include landscaping, shade trees, and well-lit roadway.	Urban Design
10/24/2016	Public	Community Meeting	Prefer family-friendly and local shops.	Economic/ Development
10/24/2016	Public	Community Meeting	Provide crosswalks for north and south access.	Bicycle/ Pedestrian
10/24/2016	Public	Community Meeting	Include public art.	Urban Design
10/24/2016	Public	Community Meeting	Connect bike paths on SH 199 to the Trinity River Trails.	Bicycle/ Pedestrian
10/24/2016	Public	Community Meeting	Provide curb, sidewalk, and access management.	Bicycle/ Pedestrian
10/24/2016	Public	Community Meeting	Noise with future improvements and construction impacts are a concern.	Noise
10/24/2016	Public	Community Meeting	Do not prefer pawn shops and car lots, and prefer locally owned business.	Economic/ Development
10/24/2016	Public	Community Meeting	SH 199 is a great transportation linkage.	General

Table III-3. Comments Sorted by Date

Date Received	Commenter Affiliation	Type of Meeting	Comment	Category
10/24/2016	Public	Community Meeting	Regional developments will help support economic improvements along SH 199.	Economic/ Development
10/24/2016	Public	Community Meeting	While driving along SH 199, view of city skyline is great.	Urban Design
10/24/2016	Public	Community Meeting	Improvements should embrace historic character of the area.	Urban Design
10/24/2016	Public	Community Meeting	Signal timing at peak hours and intersection safety needs to be improved.	Safety
10/24/2016	Public	Community Meeting	Strongly support this plan. As a cyclist and representative for CFBC I want to express our gratitude for what you're doing with this plan and making a viable plan that will enhance cycling and pedestrian pathway in the greater FW area. I also want to say as a transportation manager for a local warehouse in Fort Worth, I feel it is a great plan. Anytime we improve the safe flow of traffic thru an area we are much better off. I support the multifaceted project that will improve this area tremendously.	Bicycle/ Pedestrian
10/24/2016	Public	Community Meeting	Strongly support this plan. Appreciate significant public outreach.	General
10/24/2016	Public	Community Meeting	Protection of property values.	Economic/ Development
10/24/2016	Public	Community Meeting	NW 21st Street Intersection: Saint Demetrius Church entrance could be affected by moving intersection up to 21st Street. We are concerned about accessibility.	Access
10/24/2016	Public	Community Meeting	Samson Park Area - need drainage problem fixed. Will project have curb and gutter along 199?	Drainage
10/24/2016	Public	Community Meeting	No bicycle lanes.	Bicycle/ Pedestrian
10/24/2016	Public	Community Meeting	Explore ways to improve ingress/egress out of retail centers at SH 199 and SH 183.	Access
10/25/2016	Sansom Park	Stakeholder Coordination	Parking in rear of development should be relocated with minimal parking along SH 199 with a preference of store fronts along right-of-way and sidewalks.	Economic/ Development
10/25/2016	Sansom Park	Stakeholder Coordination	Separated bike lane, shared-use path, or enhanced sidewalk is preferred within the SH 199 right-of-way.	Bicycle/ Pedestrian
10/25/2016	Sansom Park	Stakeholder Coordination	A walkable corridor to attract businesses and customers is preferred.	Economic/ Development
10/25/2016	Sansom Park	Stakeholder Coordination	The development of multi-family, urban dwelling opportunities is a priority.	Economic/ Development
10/25/2016	Sansom Park	Stakeholder Coordination	The consolidation of driveways for property access and corridor safety is favored.	Access

Table III-3. Comments Sorted by Date

Date Received	Commenter Affiliation	Type of Meeting	Comment	Category
10/25/2016	Sansom Park	Stakeholder Coordination	A raised median with appropriately sized turn lanes to assist with access management and safety should be considered. Limit the number of cross overs.	Access
10/25/2016	Sansom Park	Stakeholder Coordination	Because of maintenance cost, prefer drought tolerant plants in the median.	Urban Design
10/25/2016	Sansom Park	Stakeholder Coordination	Roadway and pedestrian lighting should be implemented to encourage safety for all users.	Lighting
10/25/2016	Sansom Park	Stakeholder Coordination	The SH 199 development should be considered the "downtown" or city center for the city of Sansom Park. Biway Street is the city's center and needs to be a focus point for the city.	Economic/ Development
10/25/2016	Sansom Park	Stakeholder Coordination	The city has established a tax increment financing district and is working on an overlay district.	Economic/ Development
10/25/2016	Sansom Park	Stakeholder Coordination	The city wants to attract "mom and pop" types of businesses.	Economic/ Development
10/25/2016	Sansom Park	Stakeholder Coordination	Vehicular speeds are a challenge to making this an attractive corridor for all users.	Design/Traffic
10/25/2016	Sansom Park	Stakeholder Coordination	Roberts Cut Off Road, Biway Street, and Skyline Drive are the major north and south corridors for the city of Sansom Park along SH 199.	Design/Traffic
10/25/2016	Sansom Park	Stakeholder Coordination	There is a lot of history with the SH 199 corridor (Thunder Road) and the city has tried a rebranding effort with breweries and restaurants.	Economic/ Development
10/25/2016	FWTA	Stakeholder Coordination	SH 199 is planned as an express bus corridor, a premium type service with real time arrival kiosks and enhanced bus stops. Premium service would have a higher level-of-service (15-minute headways or better) and may have limited stops.	Transit
10/25/2016	FWTA	Stakeholder Coordination	An opportunity for a park-and-ride at the IH 820 and SH 199 intersection has been identified.	Transit
10/25/2016	FWTA	Stakeholder Coordination	SH 199 corridor is Route 46 within the FWTA system.	Transit
10/25/2016	FWTA	Stakeholder Coordination	Service changes to bus routes are planned to be implemented in March/April 2017.	Transit
10/25/2016	FWTA	Stakeholder Coordination	No bus pullouts are expected along SH 199, except at the transfer stations at the intersection of SH 183 and at commercial developments (e.g., Walmart) where transit riders may need to load larger quantities of goods.	Transit
10/25/2016	FWTA	Stakeholder Coordination	FWTA has received complaints regarding the lack of pedestrian accommodations along SH 199. There needs to be a focus on pedestrian elements in the corridor.	Bicycle/ Pedestrian
10/25/2016	FWTA	Stakeholder Coordination	The SH 199 improvements could be planned to have TxDOT build the concrete bus shelter pad and FWTA could provide the shelter infrastructure.	Transit

Table III-3. Comments Sorted by Date

Date Received	Commenter Affiliation	Type of Meeting	Comment	Category
10/25/2016	FWTA	Stakeholder Coordination	Far-side bus stop locations are preferred, but the context of the bus stop should be considered.	Transit
10/25/2016	FWTA	Stakeholder Coordination	Currently, bikes can be mounted on the front of the buses, but no bike parking is available at the bus stops.	Bicycle/ Pedestrian
10/25/2016	FWTA	Stakeholder Coordination	FWTA will work with the project team during the schematic phase to finalize the locations of the bus stops.	Transit
10/25/2016	Tarrant County	Stakeholder Coordination	Six vehicular travel lanes from University Drive to Belknap Street should be considered in the plan.	Design/Traffic
10/25/2016	Tarrant County	Stakeholder Coordination	Off-street bicycle accommodations are preferred due to the speed and volume of the motor vehicles traveling this corridor.	Bicycle/ Pedestrian
10/25/2016	Tarrant County	Stakeholder Coordination	The number and width of driveways within the corridor is a concern.	Access
10/25/2016	Tarrant County	Stakeholder Coordination	Tarrant County is working with multiple cities to update the low density, multi-family housing in the area.	Economic/ Development
10/25/2016	Tarrant County	Stakeholder Coordination	Reduction of the driveways and the inclusion of bike lanes may impact businesses along the corridor.	Economic/ Development
10/25/2016	Tarrant County	Stakeholder Coordination	Project team should explore the layout of Rockwood Golf Course because it is understood that a tee box and green may have been aligned such that players would be hitting toward the SH 199 roadway.	Design/Traffic
10/25/2016	Tarrant County	Stakeholder Coordination	Multiple businesses currently encroach on the SH 199 right-of-way.	Economic/ Development
10/25/2016	Tarrant County	Stakeholder Coordination	The development of Panther Island and the associated increased traffic along SH 199 because of the development is a concern.	Economic/ Development
10/25/2016	Tarrant County	Stakeholder Coordination	Roundabouts are not preferred along SH 199.	Design/Traffic
10/25/2016	Tarrant County	Stakeholder Coordination	The project team should not lose focus on the need to move people towards northwest Tarrant County.	Design/Traffic
10/26/2016	Fort Worth	Stakeholder Coordination	The city is trying to move away from on-street bicycle facilities.	Bicycle/ Pedestrian
10/26/2016	Fort Worth	Stakeholder Coordination	Bicycle and pedestrian connections to the Trinity Trails were requested.	Bicycle/ Pedestrian
10/26/2016	Fort Worth	Stakeholder Coordination	The Fort Worth Pedestrian and Bicycle Advisory Commission should be briefed.	Coordination
10/26/2016	Fort Worth	Stakeholder Coordination	Grade-separated intersection at SH 183 and SH 199 is not preferred.	Design/Traffic

Table III-3. Comments Sorted by Date

Date Received	Commenter Affiliation	Type of Meeting	Comment	Category
10/26/2016	Fort Worth	Stakeholder Coordination	Project team should explore traffic signal synchronization, especially during peak-hour periods.	Design/Traffic
10/26/2016	Fort Worth	Stakeholder Coordination	Drainage issues exist in Sansom Park, River Oaks, and Fort Worth where multiple cross culverts are only sized to convey two-year to five-year storm events.	Drainage
10/26/2016	Fort Worth	Stakeholder Coordination	Xeriscape for the median landscaping is recommended.	Urban Design
10/26/2016	Fort Worth	Stakeholder Coordination	A historical survey is recommended to avoid conflicts and to assist in the conceptual design.	Urban Design
10/26/2016	Fort Worth	Stakeholder Coordination	There is an interest in weaving the local history into urban design elements.	Urban Design
10/26/2016	Fort Worth	Stakeholder Coordination	Need to coordinate with the Tarrant Regional Water District and US Army Corps of Engineers on bridge over the West Fork of the Trinity River.	Design/Traffic
10/26/2016	Fort Worth	Stakeholder Coordination	Low impact development drainage alternatives should be explored.	Drainage
10/26/2016	Lake Worth	Stakeholder Coordination	Roberts Cut Off Road sees a high volume of eastbound to southbound vehicular movements during the morning peak hour.	Design/Traffic
10/26/2016	Lake Worth	Stakeholder Coordination	Roberts Cut Off Road sees a high volume of northbound to westbound vehicular movements during the evening peak hour.	Design/Traffic
10/26/2016	Lake Worth	Stakeholder Coordination	Pedestrian and bicycle accommodations outside of the six vehicular travel lanes are recommended and a connection to Marion Sansom Park would be beneficial to users.	Bicycle/ Pedestrian
10/26/2016	Lake Worth	Stakeholder Coordination	The lack of pedestrian and bicycle accommodations at the IH 820 intersection of SH 199 is a concern. Not supportive of bike lanes or on-street bicycle accommodations.	Bicycle/ Pedestrian
10/26/2016	Lake Worth	Stakeholder Coordination	Intersection of SH 199 and Roberts Cut Off Road has many crashes (pedestrian, bicycle, and motor vehicles) with multiple fatalities.	Safety
10/26/2016	Lake Worth	Stakeholder Coordination	Low maintenance landscape improvements should be made.	Urban Design
10/26/2016	Lake Worth	Stakeholder Coordination	Sight distance should be considered by the project team when preparing landscape plans.	Urban Design
10/26/2016	Lake Worth	Stakeholder Coordination	Adjacent businesses have not shown an interest in redevelopment of sites. A large existing building at Roberts Cut Off Road is being redeveloped.	Economic/ Development
10/26/2016	Lake Worth	Stakeholder Coordination	No known flooding issues have been reported.	Drainage
10/26/2016	River Oaks	Stakeholder Coordination	There is concern with queuing of motor vehicles on side streets that intersect SH 199.	Design/Traffic

Table III-3. Comments Sorted by Date

Date Received	Commenter Affiliation	Type of Meeting	Comment	Category
10/26/2016	River Oaks	Stakeholder Coordination	Roadway users travel along Long Avenue to bypass the SH 183 and SH 199 intersection.	Design/Traffic
10/26/2016	River Oaks	Stakeholder Coordination	Roadway light fixtures for safety should be installed.	Lighting
10/26/2016	River Oaks	Stakeholder Coordination	Overhead utilities should be placed underground.	Urban Design
10/26/2016	River Oaks	Stakeholder Coordination	Low maintenance median treatments, including concrete/brick pavers, are favored.	Urban Design
10/26/2016	River Oaks	Stakeholder Coordination	Drainage is a problem in the vicinity of the SH 183 and SH 199 intersection and the city of River Oaks is downstream.	Drainage
10/26/2016	River Oaks	Stakeholder Coordination	City of River Oaks has installed branding at the SH 183 and SH 199 intersection to denote the entrance into the city.	Urban Design
10/26/2016	River Oaks	Stakeholder Coordination	Crashes occur along SH 199 adjacent to the city of River Oaks and many are fatal.	Safety
10/26/2016	River Oaks	Stakeholder Coordination	Turn bays in the median need to be added for safety.	Safety
10/26/2016	River Oaks	Stakeholder Coordination	City of River Oaks is interested in transit and has talked to FWTA about extending service into their city.	Transit
10/26/2016	River Oaks	Stakeholder Coordination	Current development trends are dense house and multi-family housing. The city is built out and focused on redevelopment.	Economic/ Development
10/26/2016	River Oaks	Stakeholder Coordination	Due to development interest, traffic is expected to increase. The two main SH 199 intersections in River Oaks are Long Avenue and SH 183.	Design/Traffic
10/26/2016	River Oaks	Stakeholder Coordination	If the drainage along SH 199 is improved, that may make land more developable for the city of River Oaks.	Drainage
10/26/2016	River Oaks	Stakeholder Coordination	Requested that Castleberry Independent School District be included in future project meetings as a stakeholder.	Coordination
10/27/2016	NAS Fort Worth JRB	Stakeholder Steering Committee Meeting	Recommended the installation of a FWTA transit stop and a bike share station near the base entrance. This would help reduce the number of local vehicle miles traveled and encourage multimodal transportation.	Transit
10/27/2016	Fort Worth, Tarrant County	Stakeholder Steering Committee Meeting	Recommended investigating the possibility of a pedestrian and bicycle connection from SH 199 to the Trinity Trails through Rockwood Golf Course.	Bicycle/ Pedestrian

Table III-3. Comments Sorted by Date

Date Received	Commenter Affiliation	Type of Meeting	Comment	Category
1/24/2017	TxDOT	Stakeholder Coordination	Constructing a separated bike facility with HMAC pavement will aid in delineating the surface from the walkable and drivable surface and will allow for a smoother riding surface. During the summer time, HMAC surface for separated bike facility maybe warmer than concrete.	Bicycle/ Pedestrian
1/24/2017	TxDOT	Stakeholder Coordination	Explore option for 10-foot shared sidepath on either side of SH 199. Ten-foot sidewalks, with on-street shared lanes, are being installed with the TRV bridge project	Bicycle/ Pedestrian
1/24/2017	TxDOT	Stakeholder Coordination	In typical sections, provide dimensions to face-of-curb, 8-inch wide curb, 1-foot horizontal offset from curb, median width.	Design/Traffic
1/24/2017	TxDOT	Stakeholder Coordination	Drivers may confuse the proposed sidewalk with a 10-foot wide bike path next to it as an additional driving lane. To aid in driver understanding of the separated bike facility, add truncated domes/detectable surface and review the need for.	Bicycle/ Pedestrian
1/24/2017	TxDOT	Stakeholder Coordination	As necessary, design exceptions will be reviewed/approved by TxDOT Fort Worth District.	Design/Traffic
1/24/2017	TxDOT	Stakeholder Coordination	Review border width and offset from curb to edge of sidewalk at locations of FWTA bus stops.	Design/Traffic
1/24/2017	TxDOT	Stakeholder Coordination	Consider a median width of 20-feet for a single left turn lane where possible, this will provide a large pedestrian refuge at intersections.	Design/Traffic
1/24/2017	TxDOT	Stakeholder Coordination	Driveway modifications and access management is typically completed with TxDOT right-of-way agent during the development of construction plans. However, it would be better to handle access during public involvement process.	Access
1/24/2017	TxDOT	Stakeholder Coordination	TxDOT is beginning a study area of the IH 820 and SH 199 interchange. NCTCOG needs to work with TxDOT to provide a proper interface between the two projects.	Coordination
1/24/2017	TxDOT	Stakeholder Coordination	Drainage behind the retaining wall will need to be addressed during the schematic process so the full row impact can be determined. Minimum access easement width of 10 feet is required next to the retaining wall. A pedestrian rail may be needed at the top of retaining wall for safety concerns.	Drainage
1/24/2017	TxDOT	Stakeholder Coordination	In areas where right-of-way or easement acquisition is challenging, median width can be reduced to 4-foot face-to-face.	Design/Traffic
1/24/2017	TxDOT	Stakeholder Coordination	The roadway should not be superelevated to keep vehicles from traveling at a higher rate speed.	Design/Traffic
1/24/2017	TxDOT	Stakeholder Coordination	Keep drainage structures at the outside edge of roadway.	Drainage
1/24/2017	TxDOT	Stakeholder Coordination	Use desirable widths (12-foot lanes and 2-foot offsets) where right-of-way is wider.	Design/Traffic

Table III-3. Comments Sorted by Date

Date Received	Commenter Affiliation	Type of Meeting	Comment	Category
1/26/2017	Fort Worth	Stakeholder Steering Committee Meeting	If the retaining wall between the SH 199 roadway and the Grand Avenue Historic District needed to be removed that it should be replaced with a decorative retaining wall that would include a mural, public art, or a color and pattern theme similar to themes in the area.	Urban Design
1/26/2017	TxDOT	Stakeholder Steering Committee Meeting	In addition, review the option to reduce the median width within the 120-foot right-of-way section of SH 199. By reducing the median, there would potentially be less impacts to the Grand Avenue Historic District and the Rockwood Golf Course.	Design/Traffic
2/23/2017	Fort Worth Pedestrian and Bicycle Advisory Commission	Stakeholder Coordination	Need to protect vulnerable users within the right-of-way.	Bicycle/ Pedestrian
2/23/2017	Fort Worth Pedestrian and Bicycle Advisory Commission	Stakeholder Coordination	FWTA bus stops be emphasized and available to the traveling public, traffic signal technologies be implemented for pedestrians and cyclists, and access management strategies be considered to better define the space between the edge of the road and the right-of-way.	Bicycle/ Pedestrian
3/29/2017	Fort Worth Pedestrian and Bicycle Advisory Commission	Stakeholder Coordination	Review opportunity to connect SH 199 pedestrian and bicycle improvements to the Trinity River Trail along Ohio Garden Road to the Isbell Road intersection and the bridge across the West Fork of the Trinity River.	Bicycle/ Pedestrian
3/29/2017	Fort Worth Pedestrian and Bicycle Advisory Commission	Stakeholder Coordination	Preference for pedestrian and bicycle accommodations to be attractive for all user types.	Bicycle/ Pedestrian
3/29/2017	Fort Worth Pedestrian and Bicycle Advisory Commission	Stakeholder Coordination	Include a center yellow stripe on the 10-foot enhanced sidewalk.	Bicycle/ Pedestrian
3/29/2017	Fort Worth Pedestrian and Bicycle Advisory Commission	Stakeholder Coordination	Include signage and/or enhanced pavements at driveway or street crossings.	Bicycle/ Pedestrian

Table III-3. Comments Sorted by Date

Date Received	Commenter Affiliation	Type of Meeting	Comment	Category
3/29/2017	Fort Worth Pedestrian and Bicycle Advisory Commission	Stakeholder Coordination	Provide 10-foot enhanced sidewalks on both sides of the roadway, reduce the outside lane width from 15 feet to 12 feet, and introduce speed reduction measures.	Bicycle/ Pedestrian
3/29/2017	Fort Worth Pedestrian and Bicycle Advisory Commission	Stakeholder Coordination	For safety and comfort purposes, provide lighting for both the roadway and the sidewalk.	Lighting
3/29/2017	Fort Worth Pedestrian and Bicycle Advisory Commission	Stakeholder Coordination	Where appropriate, provide trees on both sides of the roadway.	Urban Design
4/20/2017	Various	Stakeholder Steering Committee Meeting	Support for the locations and approaches to the potential development nodes.	Economic/ Development
4/20/2017	Various	Stakeholder Steering Committee Meeting	Support for the urban design concepts.	Urban Design
4/20/2017	Various	Stakeholder Steering Committee Meeting	There are three city limit lines at SH 199 and Roberts Cut Off Road, this makes development a challenge.	Economic/ Development
4/20/2017	Fort Worth	Stakeholder Steering Committee Meeting	The development node at SH 199 and SH 183 should be updated so that it does not show large retail to the east of the existing Walmart building. Prefer a depiction of a mixed-use development in its place.	Economic/ Development
4/20/2017	Fort Worth	Stakeholder Steering Committee Meeting	The outside lane widths should be reduced from 15 feet to 12 feet since the proposed project consists of a 10-foot sidewalk that would serve as a facility for cyclists and pedestrians.	Bicycle/ Pedestrian
4/27/2017	Public	Briefing	Concerned about changes to property access and parking.	Access
4/27/2017	Public	Briefing	Concerned about the locations of median openings.	Access

Table III-3. Comments Sorted by Date

Date Received	Commenter Affiliation	Type of Meeting	Comment	Category
4/27/2017	Public	Briefing	Concerned about impacts to businesses during construction.	Construction
4/27/2017	Public	Briefing	Supportive of improvements to SH 199, especially drainage improvements.	General
5/9/2017	Fort Worth City Council	Briefing	Appreciate NCTCOG's leadership in developing a plan that coordinated input from four different cities.	Coordination
5/9/2017	Fort Worth City Council	Briefing	Reiterated the potential for business development and connectivity to parks, neighborhoods, and schools that exist along the corridor.	Economic/ Development
5/23/2017	Tarrant County Commissioners Court	Briefing	Concerns about number of driveways and need for access management.	Access
5/23/2017	Tarrant County Commissioners Court	Briefing	What is the timeline for design and construction?	Construction
5/23/2017	Tarrant County Commissioners Court	Briefing	Explore traffic signal synchronization along SH 199; there has been recent success along other corridors within Tarrant County.	Design/Traffic
5/31/2017	Public	Community Meeting	Support for improvements to SH 199.	General
5/31/2017	Public	Community Meeting	Prefer to maintain residential and commercial driveway access to SH 199.	Access
5/31/2017	Public	Community Meeting	Improvements should be made to pedestrian accommodations along SH 199.	Bicycle/ Pedestrian
5/31/2017	Public	Community Meeting	Improvements to median and parkway, as shown in urban design concepts, are preferred to the existing conditions of SH 199.	Urban Design
5/31/2017	Public	Community Meeting	Prefer local restaurants and public meeting spaces.	Economic/ Development
5/31/2017	Public	Community Meeting	Concerned about residential and commercial foundation integrity during construction phase.	Construction
5/31/2017	Public	Community Meeting	Concerned about noise abatement and vehicular speeds during and after the construction phase.	Noise
5/31/2017	Public	Community Meeting	Concerned about the impacts that the reconstruction of the right-of-way may have due to the proximity of some of the existing buildings and development to the right-of-way.	Construction
5/31/2017	Public	Community Meeting	Have current driveway access from SH 199 (from property facing on Grand Avenue) and would like to keep it. Several homes in this area also do.	Access

Table III-3. Comments Sorted by Date

Date Received	Commenter Affiliation	Type of Meeting	Comment	Category
5/31/2017	Public	Community Meeting	Support the parkway concept for urban design.	Urban Design
6/29/2017	TRWD and USACE	Stakeholder Coordination	A third bridge alternative should be considered and should include a clearance of seven and a half feet above the top of the flood-control levee.	Design/Traffic
6/29/2017	TWRD and USACE	Stakeholder Coordination	A flood wall will be required with the construction of a bridge at-grade with the top of the levee on the east side of the West Fork of the Trinity River.	Design/Traffic
6/29/2017	TWRD and USACE	Stakeholder Coordination	Cable matting and articulated concrete should be planned within the banks of the Trinity River.	Design/Traffic
6/29/2017	TWRD and USACE	Stakeholder Coordination	Demolition of existing bridge should be planned to occur in pieces to allow as much continued vehicular traffic across the bridge as possible.	Design/Traffic
6/29/2017	TWRD and USACE	Stakeholder Coordination	Water quality in vicinity to the Trinity River is important to TRWD and USACE. The design and construction of the SH 199 project will need to follow the regional water quality criteria.	Design/Traffic
6/29/2017	TWRD and USACE	Stakeholder Coordination	Closure of the Trinity Trails, which are along the southern levee of the West Fork of the Trinity River, will not be allowed between 5:00 a.m. and 10:00 p.m. The existing Trinity Trail below the West Fork of the Trinity River bridge is 11 feet wide.	Design/Traffic
6/29/2017	TWRD and USACE	Stakeholder Coordination	Environmental and hydraulic coordination will be required with the design and the construction of the bridge at the West Fork of the Trinity River.	Design/Traffic
6/29/2017	TWRD and USACE	Stakeholder Coordination	Meeting attendees requested that future design project coordination meetings occur as the project progresses.	Design/Traffic
8/24/2017	Fort Worth	Stakeholder Steering Committee Meeting	Urban design and economic development opportunities should be considered when evaluating alternatives for the TxDOT design projects.	Economic/ Development

Table III-4. Comments Sorted by Category

Date Received	Commenter Affiliation	Type of Meeting	Comment	Category
3/23/2016	TxDOT	Stakeholder Coordination	Access management will be a challenge.	Access
7/28/2016	Various	Stakeholder Steering Committee Meeting	What are opportunities (in the current SH 199 corridor)? Better defined site access.	Access
8/18/2016	Lake Worth	Stakeholder Coordination	What are opportunities (in the current SH 199 corridor)? Improve access.	Access
10/24/2016	Public	Community Meeting	NW 21st Street Intersection: Saint Demetrius Church entrance could be affected by moving intersection up to 21st Street. We are concerned about accessibility.	Access
10/24/2016	Public	Community Meeting	Explore ways to improve ingress/egress out of retail centers at SH 199 and SH 183.	Access
10/25/2016	Sansom Park	Stakeholder Coordination	The consolidation of driveways for property access and corridor safety is favored.	Access
10/25/2016	Sansom Park	Stakeholder Coordination	A raised median with appropriately sized turn lanes to assist with access management and safety should be considered. Limit the number of cross overs.	Access
10/25/2016	Tarrant County	Stakeholder Coordination	The number and width of driveways within the corridor is a concern.	Access
1/24/2017	TxDOT	Stakeholder Coordination	Driveway modifications and access management is typically completed with TxDOT right-of-way agent during the development of construction plans. However, it would be better to handle access during public involvement process.	Access
4/27/2017	Public	Briefing	Concerned about changes to property access and parking.	Access
4/27/2017	Public	Briefing	Concerned about the locations of median openings.	Access
5/23/2017	Tarrant County Commissioners Court	Briefing	Concerns about number of driveways and need for access management.	Access
5/31/2017	Public	Community Meeting	Prefer to maintain residential and commercial driveway access to SH 199.	Access
5/31/2017	Public	Community Meeting	Have current driveway access from SH 199 (from property facing on Grand Avenue) and would like to keep it. Several homes in this area also do.	Access
7/28/2016	Various	Stakeholder Steering Committee Meeting	What are challenges? Pedestrian accessibility.	Bicycle/ Pedestrian

Table III-4. Comments Sorted by Category

Date Received	Commenter Affiliation	Type of Meeting	Comment	Category
7/28/2016	Various	Stakeholder Steering Committee Meeting	What are opportunities (in the current SH 199 corridor)? Pedestrian and bicycle accommodations with park connectivity.	Bicycle/ Pedestrian
9/1/2016	Fort Worth	Stakeholder Steering Committee Meeting	SH 199 improvements should include linkages from schools, trails, and community centers to proposed development nodes.	Bicycle/ Pedestrian
10/24/2016	Public	Community Meeting	Public transportation, pedestrian, and bicycle improvements are recommended.	Bicycle/ Pedestrian
10/24/2016	Public	Community Meeting	Provide crosswalks for north and south access.	Bicycle/ Pedestrian
10/24/2016	Public	Community Meeting	Connect bike paths on SH 199 to the Trinity River Trails.	Bicycle/ Pedestrian
10/24/2016	Public	Community Meeting	Provide curb, sidewalk, and access management.	Bicycle/ Pedestrian
10/24/2016	Public	Community Meeting	Strongly support this plan. As a cyclist and representative for CFBC I want to express our gratitude for what you're doing with this plan and making a viable plan that will enhance cycling and pedestrian pathway in the greater FW area. I also want to say as a transportation manager for a local warehouse in Fort Worth, I feel it is a great plan. Anytime we improve the safe flow of traffic thru an area we are much better off. I support the multifaceted project that will improve this area tremendously.	Bicycle/ Pedestrian
10/24/2016	Public	Community Meeting	No bicycle lanes.	Bicycle/ Pedestrian
10/25/2016	Sansom Park	Stakeholder Coordination	Separated bike lane, shared-use path, or enhanced sidewalk is preferred within the SH 199 right-of-way.	Bicycle/ Pedestrian
10/25/2016	FWTA	Stakeholder Coordination	FWTA has received complaints regarding the lack of pedestrian accommodations along SH 199. There needs to be a focus on pedestrian elements in the corridor.	Bicycle/ Pedestrian
10/25/2016	FWTA	Stakeholder Coordination	Currently, bikes can be mounted on the front of the buses, but no bike parking is available at the bus stops.	Bicycle/ Pedestrian
10/25/2016	Tarrant County	Stakeholder Coordination	Off-street bicycle accommodations are preferred due to the speed and volume of the motor vehicles traveling this corridor.	Bicycle/ Pedestrian
10/26/2016	Fort Worth	Stakeholder Coordination	The city is trying to move away from on-street bicycle facilities.	Bicycle/ Pedestrian
10/26/2016	Fort Worth	Stakeholder Coordination	Bicycle and pedestrian connections to the Trinity Trails were requested.	Bicycle/ Pedestrian

Table III-4. Comments Sorted by Category

Date Received	Commenter Affiliation	Type of Meeting	Comment	Category
10/26/2016	Lake Worth	Stakeholder Coordination	Pedestrian and bicycle accommodations outside of the six vehicular travel lanes are recommended and a connection to Marion Sansom Park would be beneficial to users.	Bicycle/ Pedestrian
10/26/2016	Lake Worth	Stakeholder Coordination	The lack of pedestrian and bicycle accommodations at the IH 820 intersection of SH 199 is a concern. Not supportive of bike lanes or on-street bicycle accommodations.	Bicycle/ Pedestrian
10/27/2016	Fort Worth, Tarrant County	Stakeholder Steering Committee Meeting	Recommended investigating the possibility of a pedestrian and bicycle connection from SH 199 to the Trinity Trails through Rockwood Golf Course.	Bicycle/ Pedestrian
1/24/2017	TxDOT	Stakeholder Coordination	Constructing a separated bike facility with HMAC pavement will aid in delineating the surface from the walkable and drivable surface and will allow for a smoother riding surface. During the summer time, HMAC surface for separated bike facility maybe warmer than concrete.	Bicycle/ Pedestrian
1/24/2017	TxDOT	Stakeholder Coordination	Explore option for 10-foot shared sidepath on either side of SH 199. Ten-foot sidewalks, with on-street shared lanes, are being installed with the TRV bridge project	Bicycle/ Pedestrian
1/24/2017	TxDOT	Stakeholder Coordination	Drivers may confuse the proposed sidewalk with a 10-foot wide bike path next to it as an additional driving lane. To aid in driver understanding of the separated bike facility, add truncated domes/detectable surface and review the need for.	Bicycle/ Pedestrian
2/23/2017	Fort Worth Pedestrian and Bicycle Advisory Commission	Stakeholder Coordination	Need to protect vulnerable users within the right-of-way	Bicycle/ Pedestrian
2/23/2017	Fort Worth Pedestrian and Bicycle Advisory Commission	Stakeholder Coordination	FWTA bus stops be emphasized and available to the traveling public, traffic signal technologies be implemented for pedestrians and cyclists, and access management strategies be considered to better define the space between the edge of the road and the right-of-way.	Bicycle/ Pedestrian
3/29/2017	Fort Worth Pedestrian and Bicycle Advisory Commission	Stakeholder Coordination	Review opportunity to connect SH 199 pedestrian and bicycle improvements to the Trinity River Trail along Ohio Garden Road to the Isbell Road intersection and the bridge across the West Fork of the Trinity River.	Bicycle/ Pedestrian
3/29/2017	Fort Worth Pedestrian and Bicycle Advisory Commission	Stakeholder Coordination	Preference for pedestrian and bicycle accommodations to be attractive for all user types.	Bicycle/ Pedestrian

Table III-4. Comments Sorted by Category

Date Received	Commenter Affiliation	Type of Meeting	Comment	Category
3/29/2017	Fort Worth Pedestrian and Bicycle Advisory Commission	Stakeholder Coordination	Include a center yellow stripe on the 10-foot enhanced sidewalk.	Bicycle/ Pedestrian
3/29/2017	Fort Worth Pedestrian and Bicycle Advisory Commission	Stakeholder Coordination	Include signage and/or enhanced pavements at driveway or street crossings.	Bicycle/ Pedestrian
3/29/2017	Fort Worth Pedestrian and Bicycle Advisory Commission	Stakeholder Coordination	Provide 10-foot enhanced sidewalks on both sides of the roadway, reduce the outside lane width from 15 feet to 12 feet, and introduce speed reduction measures.	Bicycle/ Pedestrian
4/20/2017	Fort Worth	Stakeholder Steering Committee Meeting	The outside lane widths should be reduced from 15 feet to 12 feet since the proposed project consists of a 10-foot sidewalk that would serve as a facility for cyclists and pedestrians.	Bicycle/ Pedestrian
5/31/2017	Public	Community Meeting	Improvements should be made to pedestrian accommodations along SH 199.	Bicycle/ Pedestrian
6/4/2015	Various	Stakeholder Coordination	Concerned about the loss of revenue during construction.	Construction
4/27/2017	Public	Briefing	Concerned about impacts to businesses during construction.	Construction
5/23/2017	Tarrant County Commissioners Court	Briefing	What is the timeline for design and construction?	Construction
5/31/2017	Public	Community Meeting	Concerned about residential and commercial foundation integrity during construction phase.	Construction
5/31/2017	Public	Community Meeting	Concerned about the impacts that the reconstruction of the right-of-way may have due to the proximity of some of the existing buildings and development to the right-of-way.	Construction
10/26/2016	Fort Worth	Stakeholder Coordination	The Fort Worth Pedestrian and Bicycle Advisory Commission should be briefed.	Coordination
10/26/2016	River Oaks	Stakeholder Coordination	Requested that Castleberry Independent School District be included in future project meetings as a stakeholder.	Coordination

Table III-4. Comments Sorted by Category

Date Received	Commenter Affiliation	Type of Meeting	Comment	Category
1/24/2017	TxDOT	Stakeholder Coordination	TxDOT is beginning a study area of the IH 820 and SH 199 interchange. NCTCOG needs to work with TxDOT to provide a proper interface between the two projects.	Coordination
5/9/2017	Fort Worth City Council	Briefing	Appreciate NCTCOG's leadership in developing a plan that coordinated input from four different cities.	Coordination
3/23/2016	TxDOT	Stakeholder Coordination	Would like to see a six-lane section built to current standards.	Design/Traffic
7/28/2016	Various	Stakeholder Steering Committee Meeting	What are challenges? Number of driveways.	Design/Traffic
7/28/2016	Various	Stakeholder Steering Committee Meeting	What are challenges? Vehicular speed.	Design/Traffic
7/28/2016	Various	Stakeholder Steering Committee Meeting	What are opportunities (in the current SH 199 corridor)? Existing right-of-way width.	Design/Traffic
8/15/2016	Sansom Park	Stakeholder Coordination	What are challenges (in the current SH 199 corridor)? Crossover issues at the non-signalized intersections of Norfleet Street and Cheyenne Street. The turn lanes seem to be too short.	Design/Traffic
8/15/2016	Sansom Park	Stakeholder Coordination	What are challenges (in the current SH 199 corridor)? Creating a thoroughfare to move traffic but that people can still easily exit the roadway and shop.	Design/Traffic
8/18/2016	Lake Worth	Stakeholder Coordination	What is great (about the current SH 199 corridor)? The current roadway through Lake Worth is great with no major drainage or traffic issues	Design/Traffic
8/18/2016	Lake Worth	Stakeholder Coordination	What are challenges (in the current SH 199 corridor)? The increased traffic volumes and future volumes. High peak hour traffic volumes.	Design/Traffic
8/18/2016	Lake Worth	Stakeholder Coordination	What are opportunities (in the current SH 199 corridor)? Slow down traffic.	Design/Traffic
8/22/2016	River Oaks	Stakeholder Coordination	What is great (about the current SH 199 corridor)? The traffic flow is good.	Design/Traffic
8/22/2016	River Oaks	Stakeholder Coordination	What are challenges (in the current SH 199 corridor)? Traffic flow through intersections needs improvement; Roberts Cut Off Road and SH 199 are particularly bad.	Design/Traffic
9/29/2016	TxDOT Fort Worth	Stakeholder Steering Committee Meeting	Dynamic lane assignments be used to vary the use of lanes during morning peak, evening peak, and unique traffic situations.	Design/Traffic

Table III-4. Comments Sorted by Category

Date Received	Commenter Affiliation	Type of Meeting	Comment	Category
10/25/2016	Sansom Park	Stakeholder Coordination	Vehicular speeds are a challenge to making this an attractive corridor for all users.	Design/Traffic
10/25/2016	Sansom Park	Stakeholder Coordination	Roberts Cut Off Road, Biway Street, and Skyline Drive are the major north and south corridors for the city of Sansom Park along SH 199.	Design/Traffic
10/25/2016	Tarrant County	Stakeholder Coordination	Six vehicular travel lanes from University Drive to Belknap Street should be considered in the plan.	Design/Traffic
10/25/2016	Tarrant County	Stakeholder Coordination	Project team should explore the layout of Rockwood Golf Course because it is understood that a tee box and green may have been aligned such that players would be hitting toward the SH 199 roadway.	Design/Traffic
10/25/2016	Tarrant County	Stakeholder Coordination	Roundabouts are not preferred along SH 199.	Design/Traffic
10/25/2016	Tarrant County	Stakeholder Coordination	The project team should not lose focus on the need to move people towards northwest Tarrant County.	Design/Traffic
10/26/2016	Fort Worth	Stakeholder Coordination	Grade-separated intersection at SH 183 and SH 199 is not preferred.	Design/Traffic
10/26/2016	Fort Worth	Stakeholder Coordination	Project team should explore traffic signal synchronization, especially during peak-hour periods.	Design/Traffic
10/26/2016	Fort Worth	Stakeholder Coordination	Need to coordinate with the Tarrant Regional Water District and US Army Corps of Engineers on bridge over the West Fork of the Trinity River.	Design/Traffic
10/26/2016	Lake Worth	Stakeholder Coordination	Roberts Cut Off Road sees a high volume of eastbound to southbound vehicular movements during the morning peak hour.	Design/Traffic
10/26/2016	Lake Worth	Stakeholder Coordination	Roberts Cut Off Road sees a high volume of northbound to westbound vehicular movements during the evening peak hour.	Design/Traffic
10/26/2016	River Oaks	Stakeholder Coordination	There is concern with queuing of motor vehicles on side streets that intersect SH 199.	Design/Traffic
10/26/2016	River Oaks	Stakeholder Coordination	Roadway users travel along Long Avenue to bypass the SH 183 and SH 199 intersection.	Design/Traffic
10/26/2016	River Oaks	Stakeholder Coordination	Due to development interest, traffic is expected to increase. The two main SH 199 intersections in River Oaks are Long Avenue and SH 183.	Design/Traffic
1/24/2017	TxDOT	Stakeholder Coordination	In typical sections, provide dimensions to face-of-curb, 8-inch wide curb, 1-foot horizontal offset from curb, median width.	Design/Traffic
1/24/2017	TxDOT	Stakeholder Coordination	As necessary, design exceptions will be reviewed/approved by TxDOT Fort Worth District.	Design/Traffic
1/24/2017	TxDOT	Stakeholder Coordination	Review border width and offset from curb to edge of sidewalk at locations of FWTA bus stops.	Design/Traffic

Table III-4. Comments Sorted by Category

Date Received	Commenter Affiliation	Type of Meeting	Comment	Category
1/24/2017	TxDOT	Stakeholder Coordination	Consider a median width of 20-feet for a single left turn lane where possible, this will provide a large pedestrian refuge at intersections.	Design/Traffic
1/24/2017	TxDOT	Stakeholder Coordination	In areas where right-of-way or easement acquisition is challenging, median width can be reduced to 4-foot face-to-face.	Design/Traffic
1/24/2017	TxDOT	Stakeholder Coordination	The roadway should not be superelevated to keep vehicles from traveling at a higher rate speed.	Design/Traffic
1/24/2017	TxDOT	Stakeholder Coordination	Use desirable widths (12-foot lanes and 2-foot offsets) where right-of-way is wider.	Design/Traffic
1/26/2017	TxDOT	Stakeholder Steering Committee Meeting	In addition, review the option to reduce the median width within the 120-foot right-of-way section of SH 199. By reducing the median, there would potentially be less impacts to the Grand Avenue Historic District and the Rockwood Golf Course.	Design/Traffic
5/23/2017	Tarrant County Commissioners Court	Briefing	Explore traffic signal synchronization along SH 199; there has been recent success along other corridors within Tarrant County.	Design/Traffic
6/29/2017	TRWD and USACE	Stakeholder Coordination	A third bridge alternative should be considered and should include a clearance of seven and a half feet above the top of the flood-control levee.	Design/Traffic
6/29/2017	TWRD and USACE	Stakeholder Coordination	A flood wall will be required with the construction of a bridge at-grade with the top of the levee on the east side of the West Fork of the Trinity River.	Design/Traffic
6/29/2017	TWRD and USACE	Stakeholder Coordination	Cable matting and articulated concrete should be planned within the banks of the Trinity River.	Design/Traffic
6/29/2017	TWRD and USACE	Stakeholder Coordination	Demolition of existing bridge should be planned to occur in pieces to allow as much continued vehicular traffic across the bridge as possible.	Design/Traffic
6/29/2017	TWRD and USACE	Stakeholder Coordination	Water quality in vicinity to the Trinity River is important to TRWD and USACE. The design and construction of the SH 199 project will need to follow the regional water quality criteria.	Design/Traffic
6/29/2017	TWRD and USACE	Stakeholder Coordination	Closure of the Trinity Trails, which are along the southern levee of the West Fork of the Trinity River, will not be allowed between 5:00 a.m. and 10:00 p.m. The existing Trinity Trail below the West Fork of the Trinity River bridge is 11 feet wide.	Design/Traffic
6/29/2017	TWRD and USACE	Stakeholder Coordination	Environmental and hydraulic coordination will be required with the design and the construction of the bridge at the West Fork of the Trinity River.	Design/Traffic
6/29/2017	TWRD and USACE	Stakeholder Coordination	Meeting attendees requested that future design project coordination meetings occur as the project progresses	Design/Traffic
3/23/2016	TxDOT	Stakeholder Coordination	Inlets should meet 10-year design criteria and cross drainage should meet 25-year.	Drainage

Table III-4. Comments Sorted by Category

Date Received	Commenter Affiliation	Type of Meeting	Comment	Category
3/23/2016	TxDOT	Stakeholder Coordination	On the concept of low-impact drainage design, this seems to be better suited for a more urban/downtown area; the life-cycle and maintenance costs need to be addressed.	Drainage
7/28/2016	Various	Stakeholder Steering Committee Meeting	What are challenges? Drainage infrastructure.	Drainage
8/15/2016	Sansom Park	Stakeholder Coordination	What are challenges (in the current SH 199 corridor)? Drainage and flooding is a significant problem.	Drainage
8/18/2016	Lake Worth	Stakeholder Coordination	What are opportunities (in the current SH 199 corridor)? Fix drainage in other parts of the corridor.	Drainage
8/22/2016	River Oaks	Stakeholder Coordination	What are challenges (in the current SH 199 corridor)? Some drainage easements and channels around SH 199 are of unknown ownership; improvements to these systems in the past have been difficult because of the unknown ownership. Most of the drainage areas in River Oaks are privately owned.	Drainage
10/24/2016	Public	Community Meeting	Samson Park Area - need drainage problem fixed. Will project have curb and gutter along 199?	Drainage
10/26/2016	Fort Worth	Stakeholder Coordination	Drainage issues exist in Sansom Park, River Oaks, and Fort Worth where multiple cross culverts are only sized to convey two-year to five-year storm events.	Drainage
10/26/2016	Fort Worth	Stakeholder Coordination	Low impact development drainage alternatives should be explored.	Drainage
10/26/2016	Lake Worth	Stakeholder Coordination	No known flooding issues have been reported.	Drainage
10/26/2016	River Oaks	Stakeholder Coordination	Drainage is a problem in the vicinity of the SH 183 and SH 199 intersection and the city of River Oaks is downstream.	Drainage
10/26/2016	River Oaks	Stakeholder Coordination	If the drainage along SH 199 is improved, that may make land more developable for the city of River Oaks.	Drainage
1/24/2017	TxDOT	Stakeholder Coordination	Drainage behind the retaining wall will need to be addressed during the schematic process so the full row impact can be determined. Minimum access easement width of 10 feet is required next to the retaining wall. A pedestrian rail may be needed at the top of retaining wall for safety concerns.	Drainage
1/24/2017	TxDOT	Stakeholder Coordination	Keep drainage structures at the outside edge of roadway.	Drainage
6/4/2015	Various	Stakeholder Coordination	Excited for the opportunity for redevelopment.	Economic/ Development

Table III-4. Comments Sorted by Category

Date Received	Commenter Affiliation	Type of Meeting	Comment	Category
7/28/2016	Various	Stakeholder Steering Committee Meeting	What is great (about the current SH 199 corridor)? Redevelopment opportunities.	Economic/ Development
7/28/2016	Various	Stakeholder Steering Committee Meeting	What is great (about the current SH 199 corridor)? Trinity River Vision/Panther Island development.	Economic/ Development
7/28/2016	Various	Stakeholder Steering Committee Meeting	What is great (about the current SH 199 corridor)? Walmart investment.	Economic/ Development
7/28/2016	Various	Stakeholder Steering Committee Meeting	What are challenges? Number of auto-related developments.	Economic/ Development
7/28/2016	Various	Stakeholder Steering Committee Meeting	What are challenges? Development on natural edge.	Economic/ Development
7/28/2016	Various	Stakeholder Steering Committee Meeting	What are opportunities (in the current SH 199 corridor)? Linear form based code.	Economic/ Development
7/28/2016	Various	Stakeholder Steering Committee Meeting	What are opportunities (in the current SH 199 corridor)? Anchor sites for development that bring customers to corridor.	Economic/ Development
8/15/2016	Sansom Park	Stakeholder Coordination	What are challenges (in the current SH 199 corridor)? Some businesses are not meeting the parking criteria because of parcel size.	Economic/ Development
8/15/2016	Sansom Park	Stakeholder Coordination	What are opportunities (in the current SH 199 corridor)? Opportunities exist for mixed-use development. Growth of small businesses versus large "box-style" commercial development. Creation of an urban village feel with businesses sited closer to the roadway with parking in back. The area surrounding the roadway is primed for redevelopment. Focus on a retail-friendly corridor.	Economic/ Development
8/18/2016	Lake Worth	Stakeholder Coordination	What are challenges (in the current SH 199 corridor)? Drainage, property access, and lot size in the southern portion of the corridor.	Economic/ Development

Table III-4. Comments Sorted by Category

Date Received	Commenter Affiliation	Type of Meeting	Comment	Category
8/22/2016	River Oaks	Stakeholder Coordination	What is great (about the current SH 199 corridor)? The plethora of areas for redevelopment.	Economic/ Development
8/22/2016	River Oaks	Stakeholder Coordination	What are challenges (in the current SH 199 corridor)? Economic development is a challenge. Most of the infrastructure for the corridor still needs improvements to make it attractive to businesses; it is currently not attractive.	Economic/ Development
8/22/2016	River Oaks	Stakeholder Coordination	What are opportunities (in the current SH 199 corridor)? Economic development when the infrastructure is improved and connectivity to downtown Fort Worth is maintained.	Economic/ Development
9/1/2016	Fort Worth	Stakeholder Steering Committee Meeting	Need for a strong private partner to assist in the redevelopment process and importance of prioritizing development to obtain the highest and best use of property.	Economic/ Development
10/24/2016	Public	Community Meeting	Prefer family-friendly and local shops.	Economic/ Development
10/24/2016	Public	Community Meeting	Do not prefer pawn shops and car lots, and prefer locally owned business.	Economic/ Development
10/24/2016	Public	Community Meeting	Regional developments will help support economic improvements along SH 199.	Economic/ Development
10/24/2016	Public	Community Meeting	Protection of property values.	Economic/ Development
10/25/2016	Sansom Park	Stakeholder Coordination	Parking in rear of development should be relocated with minimal parking along SH 199 with a preference of store fronts along right-of-way and sidewalks.	Economic/ Development
10/25/2016	Sansom Park	Stakeholder Coordination	A walkable corridor to attract businesses and customers is preferred.	Economic/ Development
10/25/2016	Sansom Park	Stakeholder Coordination	The development of multi-family, urban dwelling opportunities is a priority.	Economic/ Development
10/25/2016	Sansom Park	Stakeholder Coordination	The SH 199 development should be considered the "downtown" or city center for the city of Sansom Park. Biway Street is the city's center and needs to be a focus point for the city.	Economic/ Development
10/25/2016	Sansom Park	Stakeholder Coordination	The city has established a tax increment financing district and is working on an overlay district.	Economic/ Development
10/25/2016	Sansom Park	Stakeholder Coordination	The city wants to attract "mom and pop" types of businesses.	Economic/ Development
10/25/2016	Sansom Park	Stakeholder Coordination	There is a lot of history with the SH 199 corridor (Thunder Road) and the city has tried a rebranding effort with breweries and restaurants.	Economic/ Development
10/25/2016	Tarrant County	Stakeholder Coordination	Tarrant County is working with multiple cities to update the low density, multi-family housing in the area.	Economic/ Development

Table III-4. Comments Sorted by Category

Date Received	Commenter Affiliation	Type of Meeting	Comment	Category
10/25/2016	Tarrant County	Stakeholder Coordination	Reduction of the driveways and the inclusion of bike lanes may impact businesses along the corridor.	Economic/ Development
10/25/2016	Tarrant County	Stakeholder Coordination	Multiple businesses currently encroach on the SH 199 right-of-way.	Economic/ Development
10/25/2016	Tarrant County	Stakeholder Coordination	The development of Panther Island and the associated increased traffic along SH 199 because of the development is a concern.	Economic/ Development
10/26/2016	Lake Worth	Stakeholder Coordination	Adjacent businesses have not shown an interest in redevelopment of sites. A large existing building at Roberts Cut Off Road is being redeveloped.	Economic/ Development
10/26/2016	River Oaks	Stakeholder Coordination	Current development trends are dense house and multi-family housing. The city is built out and focused on redevelopment.	Economic/ Development
4/20/2017	Various	Stakeholder Steering Committee Meeting	Support for the locations and approaches to the potential development nodes.	Economic/ Development
4/20/2017	Various	Stakeholder Steering Committee Meeting	There are three city limit lines at SH 199 and Roberts Cut Off Road, this makes development a challenge.	Economic/ Development
4/20/2017	Fort Worth	Stakeholder Steering Committee Meeting	The development node at SH 199 and SH 183 should be updated so that it does not show large retail to the east of the existing Walmart building. Prefer a depiction of a mixed-use development in its place.	Economic/ Development
5/9/2017	Fort Worth City Council	Briefing	Reiterated the potential for business development and connectivity to parks, neighborhoods, and schools that exist along the corridor.	Economic/ Development
5/31/2017	Public	Community Meeting	Prefer local restaurants and public meeting spaces.	Economic/ Development
8/24/2017	Fort Worth	Stakeholder Steering Committee Meeting	Urban design and economic development opportunities should be considered when evaluating alternatives for the TxDOT design projects.	Economic/ Development
6/4/2015	Fort Worth	Stakeholder Coordination	TxDOT should begin the schematic and environmental process as soon as possible.	General
3/23/2016	TxDOT	Stakeholder Coordination	TxDOT has had inquiries about driveway access and know there are issues in the corridor related to drainage, parking in the state right-of-way, and the poor condition of the pavement.	General
8/15/2016	Sansom Park	Stakeholder Coordination	What does success look like? A vibrant mixed-use retail corridor with pedestrians and cyclists.	General

Table III-4. Comments Sorted by Category

Date Received	Commenter Affiliation	Type of Meeting	Comment	Category
8/18/2016	Lake Worth	Stakeholder Coordination	What does success look like? A commercial corridor that people utilize and provides good access to businesses.	General
8/22/2016	River Oaks	Stakeholder Coordination	What does success look like? A corridor that supports both economic development and creates a modern infrastructure corridor.	General
10/24/2016	Public	Community Meeting	SH 199 is a great transportation linkage.	General
10/24/2016	Public	Community Meeting	Strongly support this plan. Appreciate significant public outreach.	General
4/27/2017	Public	Briefing	Supportive of improvements to SH 199, especially drainage improvements.	General
5/31/2017	Public	Community Meeting	Support for improvements to SH 199.	General
10/25/2016	Sansom Park	Stakeholder Coordination	Roadway and pedestrian lighting should be implemented to encourage safety for all users.	Lighting
10/26/2016	River Oaks	Stakeholder Coordination	Roadway light fixtures for safety should be installed.	Lighting
3/29/2017	Fort Worth Pedestrian and Bicycle Advisory Commission	Stakeholder Coordination	For safety and comfort purposes, provide lighting for both the roadway and the sidewalk.	Lighting
10/24/2016	Public	Community Meeting	Noise with future improvements and construction impacts are a concern.	Noise
5/31/2017	Public	Community Meeting	Concerned about noise abatement and vehicular speeds during and after the construction phase.	Noise
8/15/2016	Sansom Park	Stakeholder Coordination	What are challenges (in the current SH 199 corridor)? The absence of a raised median and curbs to direct traffic flow may contribute to crashes.	Safety
10/24/2016	Public	Community Meeting	Signal timing at peak hours and intersection safety needs to be improved.	Safety
10/26/2016	Lake Worth	Stakeholder Coordination	Intersection of SH 199 and Roberts Cut Off Road has many crashes (pedestrian, bicycle, and motor vehicles) with multiple fatalities.	Safety
10/26/2016	River Oaks	Stakeholder Coordination	Crashes occur along SH 199 adjacent to the city of River Oaks and many are fatal.	Safety
10/26/2016	River Oaks	Stakeholder Coordination	Turn bays in the median need to be added for safety.	Safety

Table III-4. Comments Sorted by Category

Date Received	Commenter Affiliation	Type of Meeting	Comment	Category
7/28/2016	Various	Stakeholder Steering Committee Meeting	What is great (about the current SH 199 corridor)? Efficiency and presence of mass transit.	Transit
7/28/2016	Various	Stakeholder Steering Committee Meeting	What are opportunities (in the current SH 199 corridor)? FWTA Park and Ride at IH 820 and SH 199.	Transit
7/28/2016	FWTA	Stakeholder Steering Committee Meeting	It is important to making access to bus transit safer.	Transit
10/25/2016	FWTA	Stakeholder Coordination	SH 199 is planned as an express bus corridor, a premium type service with real time arrival kiosks and enhanced bus stops. Premium service would have a higher level-of-service (15-minute headways or better) and may have limited stops.	Transit
10/25/2016	FWTA	Stakeholder Coordination	An opportunity for a park-and-ride at the IH 820 and SH 199 intersection has been identified.	Transit
10/25/2016	FWTA	Stakeholder Coordination	SH 199 corridor is Route 46 within the FWTA system.	Transit
10/25/2016	FWTA	Stakeholder Coordination	Service changes to bus routes are planned to be implemented in March/April 2017.	Transit
10/25/2016	FWTA	Stakeholder Coordination	No bus pullouts are expected along SH 199, except at the transfer stations at the intersection of SH 183 and at commercial developments (e.g., Walmart) where transit riders may need to load larger quantities of goods.	Transit
10/25/2016	FWTA	Stakeholder Coordination	The SH 199 improvements could be planned to have TxDOT build the concrete bus shelter pad and FWTA could provide the shelter infrastructure.	Transit
10/25/2016	FWTA	Stakeholder Coordination	Far-side bus stop locations are preferred, but the context of the bus stop should be considered.	Transit
10/25/2016	FWTA	Stakeholder Coordination	FWTA will work with the project team during the schematic phase to finalize the locations of the bus stops.	Transit
10/26/2016	River Oaks	Stakeholder Coordination	City of River Oaks is interested in transit and has talked to FWTA about extending service into their city.	Transit
10/27/2016	NAS Fort Worth JRB	Stakeholder Steering Committee Meeting	Recommended the installation of a FWTA transit stop and a bike share station near the base entrance. This would help reduce the number of local vehicle miles traveled and encourage multimodal transportation.	Transit

Table III-4. Comments Sorted by Category

Date Received	Commenter Affiliation	Type of Meeting	Comment	Category
7/28/2016	Various	Stakeholder Steering Committee Meeting	What is great (about the current SH 199 corridor)? Adjacent neighborhood.	Urban Design
7/28/2016	Various	Stakeholder Steering Committee Meeting	What is great (about the current SH 199 corridor)? Vistas and views.	Urban Design
7/28/2016	FWTA	Stakeholder Steering Committee Meeting	Preserving existing topography. The current retaining walls near the University Drive intersection could be used as a public art opportunity.	Urban Design
8/15/2016	Sansom Park	Stakeholder Coordination	What is great (about the current SH 199 corridor)? The roadway itself and its historical background. It would be good to retain the road's heritage through Samson Park as "Thunder Road", a historical name for this section of SH 199.	Urban Design
10/24/2016	Public	Community Meeting	Include landscaping, shade trees, and well-lit roadway.	Urban Design
10/24/2016	Public	Community Meeting	Include public art.	Urban Design
10/24/2016	Public	Community Meeting	While driving along SH 199, view of city skyline is great.	Urban Design
10/24/2016	Public	Community Meeting	Improvements should embrace historic character of the area.	Urban Design
10/25/2016	Sansom Park	Stakeholder Coordination	Because of maintenance cost, prefer drought tolerant plants in the median.	Urban Design
10/26/2016	Fort Worth	Stakeholder Coordination	Xeriscape for the median landscaping is recommended.	Urban Design
10/26/2016	Fort Worth	Stakeholder Coordination	A historical survey is recommended to avoid conflicts and to assist in the conceptual design.	Urban Design
10/26/2016	Fort Worth	Stakeholder Coordination	There is an interest in weaving the local history into urban design elements.	Urban Design
10/26/2016	Lake Worth	Stakeholder Coordination	Low maintenance landscape improvements should be made.	Urban Design
10/26/2016	Lake Worth	Stakeholder Coordination	Sight distance should be considered by the project team when preparing landscape plans.	Urban Design
10/26/2016	River Oaks	Stakeholder Coordination	Overhead utilities should be placed underground.	Urban Design

Table III-4. Comments Sorted by Category

Date Received	Commenter Affiliation	Type of Meeting	Comment	Category
10/26/2016	River Oaks	Stakeholder Coordination	Low maintenance median treatments, including concrete/brick pavers, are favored.	Urban Design
10/26/2016	River Oaks	Stakeholder Coordination	City of River Oaks has installed branding at the SH 183 and SH 199 intersection to denote the entrance into the city.	Urban Design
1/26/2017	Fort Worth	Stakeholder Steering Committee Meeting	If the retaining wall between the SH 199 roadway and the Grand Avenue Historic District needed to be removed that it should be replaced with a decorative retaining wall that would include a mural, public art, or a color and pattern theme similar to themes in the area	Urban Design
3/29/2017	Fort Worth Pedestrian and Bicycle Advisory Commission	Stakeholder Coordination	Where appropriate, provide trees on both sides of the roadway.	Urban Design
4/20/2017	Various	Stakeholder Steering Committee Meeting	Support for the urban design concepts.	Urban Design
5/31/2017	Public	Community Meeting	Improvements to median and parkway, as shown in urban design concepts, are preferred to the existing conditions of SH 199.	Urban Design
5/31/2017	Public	Community Meeting	Support the parkway concept for urban design.	Urban Design