Chapter IV Project Implementation/Progress from Previous Years

Section 450.324(I)(2) of Metropolitan Planning Rules requires that the Transportation Improvement Program (TIP) contain a list of major projects from the previous TIP that were implemented and projects that experienced significant delays in their planned implementation. The Moving Ahead for Progress in the 21st Century Act (MAP-21) and the most recent transportation bill, Fixing America's Surface Transportation (FAST) Act emphasizes the TIP as a management tool for monitoring progress in implementation of the Metropolitan Transportation Plan. This chapter highlights projects implemented over the last three years, as well as projects delayed or cancelled during that same timeframe. Projects were generally delayed due to funding constraints or project specific issues such as right-of-way availability, utility relocation delays, environmental concerns, financial limitations, local government priorities, or design changes.

PROJECT IMPLEMENTATION

During the development of the 2017-2020 TIP, the Regional Transportation Council (RTC) made a strong commitment to implement projects that are listed in the TIP and the State Implementation Plan (SIP). NCTCOG staff is monitoring implementation progress to ensure that the Congestion Mitigation and Air Quality Improvement Program (CMAQ) and the Surface Transportation Program -- Metropolitan Mobility (STP-MM) projects, are being implemented in a timely fashion. A few projects in the STP-MM and CMAQ programs were previously identified as transportation control measures (TCMs) in the SIP. The region's leadership believes that the timely implementation of TCMs in the SIP is necessary to meet the requirements in the Clean Air Act Amendments of 1990 and to help the Dallas-Fort Worth region attain the federal Clean Air Act standards. Additional information regarding SIP commitments is contained in Chapter V.

The tables included in this chapter summarize the major projects for which construction or implementation has begun, is in the process, or has been completed in the Dallas and Paris districts (Eastern Subregion) and Fort Worth district (Western Subregion) of the Texas Department of Transportation (TxDOT) from Fiscal Year 2014 to Fiscal Year 2016, as well as any delays from original project scheduling. It is important to note that the Federal Highway Administration (FHWA) implements federal projects through TxDOT, while the Federal Transit Administration (FTA) implements projects directly through designated recipients or grantees noted in the following tables as "implementing agencies."



Dynamic Message Signs provide travel-time estimates and other information to improve commutes. Source: NCTCOG Photo Archives



Roadway Projects

Exhibit IV-1 includes a list of roadway projects delayed, let, and/or completed in the TxDOT Fort Worth District; Exhibit IV-2 includes a list of roadway projects delayed, let, and/or completed in the TxDOT Dallas District; Exhibit IV-3 includes a list of roadway projects delayed, let, and/or completed in the TxDOT Paris District. The information provided for each project in these three exhibits includes: original CSJ number (e.g., TxDOT project number), revised CSJ number (as appropriate), agency implementing the project, TIP code (e.g., MPO project number), project location, including project limits (e.g., from and to), project type, original let date (e.g., date originally estimated for construction or implementation to be initiated), and revised let date, and whether the project was let, completed, delayed, or cancelled since the last TIP was submitted, as applicable.

Transit Projects


Transit projects are summarized differently than roadway projects, as FTA implements projects in a different manner. Instead of "letting" like roadway projects, once a transit project is included in an approved FTA grant for a particular fiscal year, it is incorporated into the relevant agency's operating budget and proceeds toward implementation. A list of projects included in FY 2014 through FY 2016 grant applications to date is provided in Exhibit IV-4 for the Fort Worth District and in Exhibit IV-5 for the Dallas District. As transit projects in the Paris District are administered by TxDOT, therefore, information on projects included in FY 2014 through FY 2016 grant applications in that District can be found in the Statewide Transportation Improvement Program.



SH 161 Project Source: NCTCOG photo archives

Chapter IV PROJECT IMPLEMENTATION/ PROGRESS FROM PREVIOUS YEARS

Roadway - Fort Worth District



ORIGINAL CSJ	REVISED CSJ	AGENCY	TIP CODE	PROJECT LOCATION	PROJECT TYPE	ORIGINAL LET DATE		LET	COMPLETED	DELAYED	CANCELLED
0902-48-904	0902-48-904	ARLINGTON	11853.1	ABRAM STREET HIKE AND BIKE TRAIL; FIELDER ON THE WEST, ABRAM ON THE SOUTH, STADIUM ON THE EAST AND RIGHT UP TO, BUT NOT INCLUDING DIVISION ON THE NORTH	BIKE/PEDESTRIAN, INTERSECTION IMPROVEMENT	09/2015	10/2017			✓	
0902-48-759	0902-48-759	ARLINGTON	20041	ARLINGTON ENTERTAINMENT DISTRICT FROM COLLINS & LAMAR BLVD SH 360 & DIVISION ST	ITS	03/2013	03/2013	✓			
0902-48-467	0902-48-467	ARLINGTON	11144	BIKEWAYS CITYWIDE	BIKE/PEDESTRIAN	03/2014	03/2016			✓	
0902-48-758	0902-48-758	ARLINGTON	11786	CENTER TO CENTER COMMUNICATION SYSTEM	ITS	03/2012	03/2012	✓			
N/A	N/A	ARLINGTON	83291	LAMAR FROM COLLINS TO BALLPARK	ADDITION OF LANES	08/2013	08/2013	✓			
0902-48-835	0902-48-835	ARLINGTON	11150.1	SIGNAL TIMING PLANS	TRAFFIC SIGNAL IMPROVEMENT	06/2012	06/2012	✓			
0902-48-836	0902-48-836	ARLINGTON	11150.2	SIGNAL TIMING PLANS	TRAFFIC SIGNAL IMPROVEMENT	06/2012	06/2012	✓			
0000-02-002	0000-02-002	ARLINGTON	83178	STADIUM DRIVE FROM DIVISION TO ABRAMS	ADDITION OF LANES	07/2014	08/2015	✓		✓	
0902-50-104	0902-50-104	BURLESON	53079	CS ON ALSBURY FROM HULEN ST TO CR 1020 (APPROXIMATELY 0.2 MILES)	NEW ROADWAY	07/2014	06/2018			✓	
0902-00-141	0902-00-141	BURLESON	11936	SUMMERCREST BLVD TO MCALISTER RD; PED AND BIKE IMPROVEMENTS FROM SUMMERCREST BLVD AT CEDAR RIDGE TO MCALISTER RD	BIKE/PEDESTRIAN	07/2014	08/2015	✓		✓	
0902-50-113	0902-50-113	CLEBURNE	11942	NOLAN RIVER ROAD SCHOOL ACCESS CORRIDOR FROM HARLIN DR TO COUNTRY CLUB RD	BIKE/PEDESTRIAN	12/2014	08/2016			✓	
0902-48-866	0902-48-866	COLLEYVILLE	11762.1	ON CHEEKSPARGER AT JACKSON ROAD IN COLLEYVILLE	INTERSECTION IMPROVEMENT	01/2014	01/2014	✓			
0902-48-865	0902-48-865	COLLEYVILLE	11397	PLEASANT RUN PATHWAY CONNECTION; ON PLEASANT RUN RD FROM BOGART DRIVE ON THE NORTH TO MAIN STREET ON THE SOUTH	BIKE/PEDESTRIAN	02/2014	02/2014	✓			

ORIGINAL CSJ	REVISED CSJ	AGENCY	TIP CODE	PROJECT LOCATION	PROJECT TYPE	ORIGINAL LET DATE	REVISED LET DATE	LET	COMPLETED	DELAYED	CANCELLED
0902-48-756	0902-48-756	COLLEYVILLE	20043	PLEASANT RUN RD, JOHN MCCAIN & LD LOCKETT AT SH 26	RAIL TRANSIT	05/2013	05/2014	✓	✓	✓	
0902-48-712	0902-48-034	DFW AIRPORT	11734	EAST-WEST CONNECTOR FROM SH 360 TO RENTAL CAR DRIVE	NEW ROADWAY	05/2018	05/2018				
N/A	N/A	FORT WORTH	11816	CAMP BOWIE WEST (SPUR 580)/CAMP BOWIE BLVD (US 377) FROM IH 820 TO ARCH ADAMS	TRAFFIC SIGNAL IMPROVEMENT	09/2010	09/2010				
N/A	N/A	FORT WORTH	11252.1	CS - ON EAST ROSEDALE FROM US 287 TO WEST OF MILLER	ADDITION OF LANES	04/2013	04/2013	>			
0902-48-845	0902-48-845	FORT WORTH	20046	EAST ROSEDALE FROM IH 35W TO US 287	BIKE/PEDESTRIAN	09/2014	09/2014	>			
N/A	N/A	FORT WORTH	11818	GRANBURY RD FROM GORMAN TO BILGLADE	TRAFFIC SIGNAL IMPROVEMENT	01/2011	01/2011	>			
0902-48-829	0902-48-829	FORT WORTH	52478	HEMPHILL / BERRY - URBAN VILLAGE STREETSCAPE PROJECT (BOWIE/BIDDISON)	BIKE/PEDESTRIAN	01/2015	08/2015	>		✓	
0902-48-558	0902-48-558	FORT WORTH	53088	HISTORIC HANDLEY VILLAGE STREETSCAPE; ON LANCASTER FROM FOREST TO HANDLEY	BIKE/PEDESTRIAN	02/2013	02/2013	>	✓		
0902-48-536	0902-48-536	FORT WORTH	11327	MAGNOLIA VILLAGE PEDESTRIAN DISTRICT PENNSYLVANIA AVENUE TO THE NORTH, JENNINGS STREET TO THE EAST; ALLEN STREET TO THE SOUTH, AND ALSTON STREET TO THE WEST	BIKE/PEDESTRIAN	12/2012	12/2012	>	✓		
0902-48-775	0902-48-775	FORT WORTH	11165.1	ON DIRKS ROAD AT AT FW & W	INTERSECTION IMPROVEMENT	10/2013	10/2013	►			
0000-02-003	0000-02-003	FORT WORTH	11262.2	ON HEMPHILL ST FROM TAYLOR/LAMAR CONNECTION TO VICKERY BLVD	NEW ROADWAY	12/2014	12/2014			✓	
0902-48-688	0902-48-688	FORT WORTH	11263.7	PEACH STREET AREA FROM PEACH STREET TO LIVE OAK CONNECTOR	SAFETY	08/2013	02/2017			✓	
0902-48-832	0902-48-832	FORT WORTH	11381	POLYTECHNIC/TWU STREETSCAPE ENHANCEMENTS; ON EAST ROSEDALE FROM NASHVILLE TO COLLARD, ON WESLEYAN ST FROM AVE G TO AVE E, ON VAUGHN BLVD FROM AVE G TO ROSEDALE, AND ON COLLARD FROM AVE G TO E. ROSEDALE	BIKE/PEDESTRIAN	12/2012	06/2013	►		✓	

ORIGINAL CSJ	REVISED CSJ	AGENCY	TIP CODE	PROJECT LOCATION	PROJECT TYPE	ORIGINAL LET DATE	REVISED LET DATE	LET	COMPLETED	DELAYED	CANCELLED
0902-48-847	0902-48-847	FORT WORTH	20153	RIVERSIDE DRIVE FROM STONE CREEK TO REDWOOD CREEK	NEW ROADWAY	04/2013	04/2013	✓	✓		
0902-48-929	0902-48-929	FORT WORTH	11785	ROSEDALE ST FROM IH 30 TO MILLER ROAD	ITS	05/2014	05/2014				
0902-48-587	0902-48-587	FORT WORTH	11170	SIGNAL SYSTEM EXPANSION	TRAFFIC SIGNAL IMPROVEMENT	08/2009	08/2009	✓			
0902-48-883	0902-48-883	FORT WORTH	11379	SOUTH MAIN URBAN VILLAGE; ON SOUTH MAIN STREET FROM VICKERY TO MAGNOLIA	BIKE/PEDESTRIAN	05/2014	05/2014	✓			
0902-48-833	0902-48-833	FORT WORTH	11380	SUMMER CREEK STATION TOD; BOUNDED ON THE EAST BY SUMMER CREEK BLVD, ON THE WEST BY THE FWW RAILROAD/TRANSIT CORRIDOR, ON THE SOUTH BY THE COLUMBUS TRAIL/SUMMER CREEK RD, ON THE NORTH BY SUMMERS MEADOWS DRIVE	BIKE/PEDESTRIAN	05/2014	11/2016				
0000-02-004	0000-02-004	FORT WORTH	11387	TCU/BERRY STATION AREA TOD PLAN FROM HALF MILE AROUND FUTURE BERRY/CLEBURNE TRANSIT STOP/STATION PLUS AREA WEST OF STATION BOUNDED BY BOWIE ON THE NORTH, STADIUM ON THE WEST, AND DEVITT ON THE SOUTH	SPECIAL STUDIES	05/2014	05/2014	✓			
0902-48-508	0902-48-508	FORT WORTH	11162	WAYFINDING PROGRAM FOR DOWNTOWN FORT WORTH	ITS	05/2014	05/2014	✓			
0902-48-792	0902-48-792	FORT WORTH	20171	WEST ROSEDALE FROM FOREST PARK TO SOUTH MAIN STREET	BIKE/PEDESTRIAN	09/2012	09/2012	✓			
0902-48-791	0902-48-791	FORT WORTH	54098	WESTCREEK BLVD TRAIL/RIVER PARK TRAILHEAD/MISTLETOE HEIGHTS/QUANAH PARKER PARK-HANDLEY TRE/OAKLAND BIKE LANES AND SIDEWALKS	BIKE/PEDESTRIAN	05/2014	05/2014				
0902-48-582	0902-48-582	FORT WORTH	11325	WESTRIDGE VILLAGE PEDESTRIAN DISTRICT; INCLUDING CAMP BOWIE FROM BERNIE ANDERSON TO BRYANT-IRVIN, BERNIE ANDERSON/RIDGLEA FROM CAMP BOWIE TO WESTRIDGE, WESTRIDGE FROM RIDGLEA TO SUNSET, & SUNSET FROM WESTRIDGE TO BRYANT-IRVIN	BIKE/PEDESTRIAN	05/2014	07/2015	✓			
0902-48-885	0902-48-885	FWTA	11956	DFW INTERNATIONAL AIRPORT INTERMODAL CONNECTION TO COTTONBELT	RAIL TRANSIT	09/2014	03/2016				
0902-48-714	0902-48-714	FWTA	11543.1	EIS/ENGINEERING FOR SOUTHWEST TO NORTHEAST CORRIDOR	RAIL TRANSIT	03/2010	03/2010	✓			
0902-48-713	0902-48-713	FWTA	11557	ENHANCED BUS CORRIDOR - E LANCASTER FROM IH 35W TO HANDLEY	BUS TRANSIT	09/2007	09/2007	✓			

ORIGINAL CSJ	REVISED CSJ	AGENCY	TIP CODE	PROJECT LOCATION	PROJECT TYPE	ORIGINAL LET DATE		LET	COMPLETED	DELAYED	CANCELLED
0902-48-868	0902-48-868	FWTA	11937	FORT WORTH BIKE SHARING SYSTEM EXPANSION	BIKE/PEDESTRIAN	07/2014	03/2014	✓			
0902-48-766	0902-48-766	FWTA	11555	N FORT WORTH PARK-AND-RIDE LOT; IH 35W AT HERITAGE TRACE INTERSECTION	PARK & RIDE/RAIL STATION	04/2010	04/2010	✓			
0902-48-902	0902-90-902	FWTA	11921	PURCHASE OF REGIONAL RAIL VEHICLES	RAIL TRANSIT	11/2013	07/2015	✓			
0902-48-800	0902-48-944	FWTA	11176.6	REGIONAL VANPOOL PROGRAM WESTERN SUBREGION	TRAVEL DEMAND MANAGEMENT	08/2011	08/2011	✓			
0902-48-998	0902-48-884	FWTA	11515	SEAMLESS AVIATION CONNECTIONS; DFW INTERNATIONAL AIRPORT TO COTTONBELT RAILWAY	RAIL TRANSIT	08/2020	04/2016	✓			
0902-48-819	0902-48-816	FWTA	20170	TEXRAIL	RAIL TRANSIT	08/2011	08/2011	✓			
0902-90-007	0902-48-963	FWTA	11514	TEXRAIL COMMUTER RAIL INITIATIVES IN TARRANT AND JOHNSON COUNTIES	RAIL TRANSIT	09/2014	09/2014	✓			
0902-90-005	0902-48-997	FWTA	11543.2	TEXRAIL CORRIDOR RAIL LINE PROJECT	RAIL TRANSIT	08/2016	08/2016	✓			
0902-90-006	0902-90-006	FWTA	11543.3	TEXRAIL CORRIDOR RAIL LINE PROJECT	RAIL TRANSIT	09/2015	09/2015	✓			
0902-48-808	0902-48-808	FWTA	11546	TRE CROSSING AT BEACH STREET	SAFETY	08/2011	01/2016	✓		✓	
0902-48-810	0902-48-810	FWTA	11558	TRE CROSSING AT BELL SPUR	SAFETY	01/2018	08/2011			✓	
0902-48-799	0902-48-807	FWTA	11559	TRE CROSSING AT CALLOWAY CEMETERY	SAFETY	10/2014	01/2016			✓	
0902-48-811	0902-48-811	FWTA	11560	TRE CROSSING AT CARSON STREET	SAFETY	08/2011	07/2014	✓		✓	

ORIGINAL CSJ	REVISED CSJ	AGENCY	TIP CODE	PROJECT LOCATION	PROJECT TYPE	ORIGINAL LET DATE		LET	COMPLETED	DELAYED	CANCELLED
0902-48-805	0902-48-805	FWTA	11544	TRE CROSSING AT HALTOM RD	SAFETY	08/2011	08/2017	✓			
0902-48-809	0902-48-809	FWTA	11548	TRE CROSSING AT JUDKINS STREET (SOUTH)	SAFETY	08/2011	06/2018	✓		✓	
0902-48-801	0902-48-801	FWTA	11562	TRE CROSSING AT MOSIER VALLEY ROAD	SAFETY	08/2011	01/2017				
0902-48-842	0902-48-842	FWTA	11547	TRE CROSSING AT PRECINCT LINE	SAFETY	05/2014	06/2015	✓			
0902-48-806	0902-48-806	FWTA	11549	TRE CROSSING AT RIVERSIDE DRIVE	SAFETY	10/2016	08/2011	✓			
0902-90-004	0902-90-004	FWTA	12694	VA - ADA BUS PASSENGER AUTOMATIC ANNUNCIATOR UPGRADES	ITS	08/2014	03/2016	✓			
N/A	N/A	GRAND PRAIRIE	11823.2	SH 360 FROM CAMP WISDOM ROAD TO POST AND PADDOCK	ITS	09/2011	09/2011	✓			
0000-02-007	0000-02-007	GRAPEVINE	83145	BASS PRO DR FROM SH 26 TO SH 121	ADDITION OF LANES	09/2014	12/2018				
0902-48-719	0902-48-719	GRAPEVINE	11834.2	CITYWIDE OFF-SYSTEM	TRAFFIC SIGNAL IMPROVEMENT	05/2010	05/2010	✓			
0902-48-741	0902-48-741	GRAPEVINE	11834.1	GRAPEVINE CITYWIDE (ALL MAJOR ON-SYSTEM ARTERIALS) SIGNAL RETIMING AND DETECTOR REPLACEMENT ON-SYSTEM	TRAFFIC SIGNAL IMPROVEMENT	05/2010	05/2010	✓			
0000-02-005	0000-02-005	GRAPEVINE	11382	HUDGINS ST FROM MAIN TO CABERNET CT AND MUNICIPAL WAY FROM NASH ST TO VINE ST	BIKE/PEDESTRIAN	01/2014	01/2014	✓			
0902-48-663	0902-48-663	GRAPEVINE	52502	SH 26 FROM GAYLORD TEXAN TO NORTH OF GRAPEVINE MILLS MALL	BIKE/PEDESTRIAN	08/2013	08/2013	✓			
0364-06-011	0364-06-011	GRAPEVINE	54099	SH 26 FROM GAYLORD TRAIL DRIVE TO GRAPEVINE MILLS BOULEVARD SOUTH	BIKE/PEDESTRIAN	08/2013	08/2013	✓			

ORIGINAL CSJ	REVISED CSJ	AGENCY	TIP CODE	PROJECT LOCATION	PROJECT TYPE	ORIGINAL LET DATE	REVISED LET DATE	LET	COMPLETED	DELAYED	CANCELLED
0000-02-006	0000-02-006	GRAPEVINE	11757	VA - MUSTANG DR AT WILLIAM D TATE AVE	INTERSECTION IMPROVEMENT	01/2015	09/2017			✓	
0902-48-645	0902-48-645	HALTOM CITY	11263.2	HALTOM CITY RR CROSSINGS HALTOM RD & MCLEAN ST AT UPRR AND GLENVIEW DR, JANADA, & HALTOM RD AT DART LINE	SAFETY	08/2016	11/2014	✓			
0902-48-999	0902-90-020	HASLET	11898.1	ON AVONDALE-HASLET FROM WESTPORT PARKWAY CONNECTOR TO WEST OF HASLET COUNTRY LINE RD	NEW ROADWAY	08/2015	08/2015	✓			
0902-48-999	0902-90-021	HASLET	11898.2	VA-HASLET PARKWAY/INTERMODAL PARKWAY CONNECTOR FROM IH 35W/SH 170 TO TRANSPORT DRIVE	NEW ROADWAY	09/2016	08/2015	✓			
0902-48-860	0902-48-860	HURST	11385	HURST BELLAIRE SD PROJECT; BOUNDED BY PIPELINE ON THE NORTH; BROWN TRAIL ON THE WEST; PECAN ST ON THE SOUTH; BELLAIRE ON THE EAST	BIKE/PEDESTRIAN	01/2014	01/2018				
0902-48-186	0902-48-186	HURST	1646	ON PIPELINE RD AT HARRISON LANE	INTERSECTION IMPROVEMENT	12/2013	12/2013	✓			
0902-50-114	0902-50-114	JOSHUA	11386	JOSHUA STATION T.O.D. INFRASTRUCTURE PROJECT; BOUND BY HWY 174 ON THE EAST CLEBURNE RAIL CORRIDOR ON THE WEST	BIKE/PEDESTRIAN	10/2014	05/2017				
0902-50-079	0902-50-079	JOSHUA	11189.4	ON PLUM ST AT BNSF RR	TRAVEL DEMAND MANAGEMENT	06/2013	08/2014	✓		>	
0000-02-008	0000-02-008	KELLER	83269	FM 1709 AT KELLER SMITHFIELD RD	INTERSECTION IMPROVEMENT	01/2015	09/2016				
0000-02-010	0000-02-010	KELLER	83286	FM 1709 AT RUFE SNOW	INTERSECTION IMPROVEMENT	01/2015	09/2016				
1603-03-033	1603-03-033	KELLER	20155	FM 1709 FROM UP RAILROAD AT US 377 TO ELM STREET	INTERSECTION IMPROVEMENT	05/2014	05/2014	✓			
0000-02-009	0081-02-903	KELLER	83270	US 377 AT FM 1709	INTERSECTION IMPROVEMENT	01/2015	01/2015				
0902-48-867	0902-48-867	KELLER	11945	VA- SHADY GROVE BICYCLE AND PEDESTRIAN TRAIL CONNECTION FROM SHADY GROVE ROAD/RAPP RD TO MUIRFIELD ROAD/RAPP RD	BIKE/PEDESTRIAN	08/2014	08/2014	✓			

ORIGINAL CSJ	REVISED CSJ	AGENCY	TIP CODE	PROJECT LOCATION	PROJECT TYPE	ORIGINAL LET DATE	REVISED LET DATE	LET	COMPLETED	DELAYED	CANCELLED
0172-01-052	0172-02-072	KENNEDALE	11384	CONNECTING KENNEDALE: REVITALIZING THE CENTER CITY PROJECT; ON KENNEDALE PKWY FROM IH 20 FRONTAGE ROAD TO EDEN ROAD	BIKE/PEDESTRIAN	08/2014	11/2014	✓		✓	
0172-09-033	0172-09-033	MANSFIELD	83263	US 287 FROM DEBBIE LANE TO WALNUT CREEK DRIVE	BOTTLENECK REMOVAL	10/2014	08/2016				
0000-18-006	0902-00-902	NCTCOG	11979.3	ADMIN OF VARIOUS AQ PROJECTS INCL. CLEAN FLEET TECHNOLOGIES, IDLE-FREE SCHOOL ZONES, ALT FUEL DEPLOYMENT INITIATIVES, HDDV WEIGH-IN-MOTION, ETC.	SPECIAL STUDIES	02/2016	02/2018			✓	
0902-00-140	0902-00-140	NCTCOG	11953	BIKE/WALK NORTH TEXAS SAFETY AND EDUCATION CAMPAIGN	BIKE/PEDESTRIAN	10/2014	10/2014	✓			
N/A	N/A	NCTCOG	11333	FORT WORTH DISTRICT REGIONAL TOD IMPLEMENTATION GROUP	SPECIAL STUDIES	12/2006	12/2006	✓			
0196-02-119	0196-02-119	NCTCOG	20220	IH 35E STREAMLINE PROJECT DELIVERY	SPECIAL STUDIES	06/2011	06/2011	✓			
N/A	N/A	NCTCOG	11889.1	M&O - ADMINISTRATION OF LOCAL AIR QUALITY AND SUSTAINABLE DEVELOPMENT PROGRAMS/OTHER RTC ACTIVITIES (WESTERN SUBREGION)	SPECIAL STUDIES	08/2014	08/2014	✓			
N/A	N/A	NCTCOG	11837	M&O - CLEAN VEHICLE REGULATED FLEET PROGRAM (WESTERN SUBREGION)	SPECIAL STUDIES	09/2008	09/2008	✓			
N/A	N/A	NCTCOG	11886.2	M&O - LOCAL MATCH FOR RTC AIR QUALITY PROGRAMS (WESTERN SUBREGION)	SPECIAL STUDIES	08/2014	08/2014	✓			
N/A	N/A	NCTCOG	11617.2	MOBILITY ASSISTANCE PATROL ASSESSMENT	SPECIAL STUDIES	08/2014	08/2014	✓			
N/A	N/A	NCTCOG	11892	NASJRB	SPECIAL STUDIES	08/2015	10/2017				
0902-48-981	0902-90-008	NCTCOG	11554	PEOPLE MOVER TEST TRACK PROJECT	RAIL TRANSIT	10/2015	10/2015	✓			
0902-48-887	0902-48-887	NCTCOG	11621	PLANNING STUDIES AND STREAMLINED PROJECT DELIVERY (REGIONAL)	SPECIAL STUDIES	02/2016	02/2016	✓			

ORIGINAL CSJ	REVISED CSJ	AGENCY	TIP CODE	PROJECT LOCATION	PROJECT TYPE	ORIGINAL LET DATE		LET	COMPLETED	DELAYED	CANCELLED
0902-48-859	0902-48-788	NCTCOG	11617.1	PLANNING/OVERSIGHT/ADMINISTRATION OF IMPL INITIATIVES/REGIONAL PROJECT TRACKING, MONITORING, ASSESSMENT & SOFTWARE DEVP PROJ/REGIONAL EMISSIONS REDUCTION PRGM; AIR QUALITY INITIATIVES/SPECIAL EVENTS ITS	SPECIAL STUDIES	08/2013	08/2010	✓			
0902-48-858	0902-48-858	NCTCOG	11613	REGIONAL GOODS MOVEMENT/CORRIDOR STUDIES	SPECIAL STUDIES	08/2013	08/2013	✓			
0902-48-952	0902-48-803	NCTCOG	11616	REGIONAL TRAFFIC SIGNAL RETIMING	TRAFFIC SIGNAL IMPROVEMENT	04/2014	08/2012	✓			
0171-05-907	0171-05-095	NCTCOG	11984	SH 199 FROM IH 820 TO W. BELKNAP ST	SPECIAL STUDIES	08/2014	09/2014	✓		>	
N/A	N/A	NCTCOG	11961	SPONSORSHIP OF NTTA TOLL TAGS	OTHER	03/2014	03/2014	✓			
0091-80-097	0918-00-246	NCTCOG	20269	TXDOT MANAGEMENT SYSTEM OPERATIONS PROGRAM	ITS	08/2014	08/2014	✓			
0902-00-905	0902-00-153	NCTCOG	11977	VA - FRONTAGE ROAD SIGNAL IMPROVEMENTS FOR INCIDENT RESPONSE AND RELIABILITY AND TRAFFIC SIGNAL PROGRESSION AND MINOR EQUIPMENT UPGRADES (WESTERN SUBREGION); OFF-SYSTEM	SIGNALS	11/2014	11/2014	✓			
0902-00-900	0902-00-152	NCTCOG	11975	VA - FRONTAGE ROAD SIGNAL IMPROVEMENTS FOR INCIDENT RESPONSE AND RELIABILITY AND TRAFFIC SIGNAL PROGRESSION AND MINOR EQUIPMENT UPGRADES (WESTERN SUBREGION); ON-SYSTEM	SIGNALS	11/2014	11/2014	✓			
0000-18-005	0000-18-005	NCTCOG	11979.2	VARIOUS AQ PROJECTS INCL. SCHOOL BUS REPLACEMENTS/REPOWERS, CLEAN TECHNOLOGY REVOLVING LOAN PROGRAM, BARNETT SHALE ACTIVITIES, SIP STRATEGIES, & DEMO PROJECTS/FEASIBILITY STUDIES (INCL, HEAVY DUTY DIESEL I&M, EMISSIONS & WEIGH-IN-MOTION STUDIES, ETC.)	SPECIAL STUDIES	09/2016	09/2016				
0902-48-577	0902-48-577	NORTH RICHLAND HILLS	11197	CS ON RUFE SNOW DRIVE FROM MID-CITIES BLVD TO 0.02 MILE SOUTH OF RIDGETOP ROAD	ADDITION OF LANES	01/2015	03/2016	✓			
0902-48-576	0902-48-576	NORTH RICHLAND HILLS	11419	FM 1938 (DAVIS BLVD) AT MID-CITIES BLVD	INTERSECTION IMPROVEMENT	07/2008	07/2016				
0000-02-011	0000-02-011	NORTH RICHLAND HILLS	81423	HOLIDAY LN FROM IH 820 TO LEWIS DR	RECONSTRUCTION	01/2016	09/2017				
0902-48-545	0902-48-545	NORTH RICHLAND HILLS	11189.5	IH 820 AT SH 26 INTERCHANGE IN NORTH RICHLAND HILLS	PARK & RIDE/RAIL STATION	03/2015	09/2017				

ORIGINAL CSJ	REVISED CSJ	AGENCY	TIP CODE	PROJECT LOCATION	PROJECT TYPE	ORIGINAL LET DATE	REVISED LET DATE	LET	COMPLETED	DELAYED	CANCELLED
0902-48-288	0902-48-288	NORTH RICHLAND HILLS	4180	JOHN BANFIELD TRAIL FROM COTTON BELT TRAIL TO CALLOWAY BRANCH TRAIL (NEAR PRECINCT LINE RD)	BIKE/PEDESTRIAN	04/2013	04/2013	✓			
N/A	N/A	NORTH RICHLAND HILLS	4173	RUFE SNOW DR FROM KAREN DR TO IH 820	ADDITION OF LANES	12/2013	01/2016	✓		✓	
0902-48-864	0902-48-864	NORTH RICHLAND HILLS	11383	SNIDER STREET EXTENSION PROJECT; ON MAIN STREET, SNIDER STREET, AND NORTHEAST PARKWAY BOUNDED BY MAIN STREET TO THE SOUTH; NORTHEAST PARKWAY ON THE NORTH; DAVIS BOULEVARD ON THE EAST; AND SMITHFIELD RD ON THE WEST	BIKE/PEDESTRIAN	10/2015	11/2016			✓	
0902-48-239	0902-48-239	NORTH RICHLAND HILLS	51307	VA FROM CALLOWAY BRANCH TRAIL FROM HOLIDAY LN TO JOHN BARFIELD TRAIL	BIKE/PEDESTRIAN	04/2013	07/2013	✓		✓	
0504-02-013	0504-02-013	NTTA	51342	SH 121 FROM ALTA MESA BLVD TO FM 1187	NEW ROADWAY	07/2011	07/2011	✓			
0504-02-008	0504-02-008	NTTA	11250.1	SH 121 FROM ALTA MESA TO IH 30	INTERCHANGE, NEW ROADWAY	01/2011	01/2011	✓			
0504-04-001	0504-04-001	NTTA	52473	SH 121 FROM FM 1187, SOUTH TO TARRANT/JOHNSON COUNTY LINE	NEW ROADWAY	10/2011	10/2011	✓			
0504-05-001	0504-05-001	NTTA	52474	SH 121 FROM JOHNSON/TARRANT COUNTY LINE TO US 67	NEW ROADWAY	10/2011	10/2011	✓			
3559-02-007	3559-02-007	NTTA	54088	SH 170 FROM IH 35W TO DENTON C/L	NEW ROADWAY	09/2016	09/2016				
2266-02-936	2266-02-936	NTTA	55028	SH 360 FROM SUBLETT/CAMP WISDOM ROAD TO TARRANT/ELLIS COUNTY LINE	ADDITION OF LANES	01/2023	01/2031				
2266-03-946	2266-03-946	NTTA	55030	SH 360 FROM TARRANT/ELLIS COUNTY LINE TO US 287	ADDITION OF LANES	01/2023	01/2031				
0000-02-001	0000-02-001	PARKER CO	83250	EASTERN LOOP AT US 180	INTERSECTION IMPROVEMENT	01/2016	01/2018				
0000-02-016	0000-02-016	PARKER CO	83253	EASTERN LOOP FROM FM 51 TO FM 730	NEW ROADWAY	01/2016	01/2019				

ORIGINAL CSJ	REVISED CSJ	AGENCY	TIP CODE	PROJECT LOCATION	PROJECT TYPE	ORIGINAL LET DATE		LET	COMPLETED	DELAYED	CANCELLED
0000-02-015	0000-02-015	PARKER CO	83252	EASTERN LOOP FROM FM 730 TO US 180	NEW ROADWAY	01/2016	06/2018			✓	
0000-02-014	0000-02-014	PARKER CO	83251	EASTERN LOOP FROM US 180 TO IH 20	ADDITION OF LANES	01/2016	01/2018			✓	
0314-07-051	0314-07-051	PARKER CO	11934	IH 20 FROM WEST OF BANKHEAD HIGHWAY TO EAST OF BANKHEAD HIGHWAY	ADDITION OF LANES	08/2020	01/2015	✓			
0314-07-052	0314-07-052	PARKER CO	11932	IH 20 FROM WEST OF BANKHEAD HIGHWAY TO EAST OF CENTERPOINT ROAD	ADDITION OF LANES	03/2014	08/2016			✓	
0314-07-053	0314-07-053	PARKER CO	11933	IH 20 FROM WEST OF BANKHEAD HIGHWAY TO EAST OF CENTERPOINT ROAD	ADDITION OF LANES	03/2020	06/2016				
0314-07-046	0314-07-046	PARKER CO	11754.2	IH 20 ON IH 20 FRONTAGE ROADS FROM CENTERPOINT ROAD TO LAKESHORE DRIVE	NEW ROADWAY	04/2015	06/2016			✓	
N/A	0013-10-082	SAGINAW	83244	BAILEY-BOSWELL AT US 287	INTERSECTION IMPROVEMENT	07/2014	10/2017			✓	
1603-03-034	1603-03-034	SOUTHLAKE	54100	FM 1709 FROM WESTERN CITY LIMITS TO EASTERN CITY LIMITS	BIKE/PEDESTRIAN	01/2013	01/2013	✓			
7202-01-002	7202-01-002	TXDOT-FORT WORTH	52500	BNSF/UP RR CROSSING AT TOWER 55 FROM MEACHEM BLVD AT COTTON BELT TO PAGE STREET AT THE BNSF RAILWAY FORT WORTH SUBDIVISION LINE	SPECIAL STUDIES	08/2012	08/2012	✓			
0014-01-022	0014-01-022	TXDOT-FORT WORTH	52499	BU 287P AT BYPASS CHANNEL (ON MAIN STREET) NEAR TRINITY RIVER	NEW ROADWAY	05/2014	05/2014	✓			
0902-48-689	0902-48-689	TXDOT-FORT WORTH	52492	CS - PEACH ST AREA ACCESS IMPROVEMENTS AT RAILROAD CROSSINGS	SAFETY	02/2013	02/2013	✓			
0902-48-506	0902-90-017	TXDOT-FORT WORTH	52335	CS - S. STEWART STREET AT ASH CREEK IN AZLE	REHABILITATION	01/2012	01/2012	✓			
0902-48-838	0902-48-838	TXDOT-FORT WORTH	53084	CS ON CENTER ST; FROM ARBROOK BLVD TO BARDIN RD	NEW ROADWAY	04/2014	04/2014	✓			

ORIGINAL CSJ	REVISED CSJ	AGENCY	TIP CODE	PROJECT LOCATION	PROJECT TYPE	ORIGINAL LET DATE	REVISED LET DATE	LET	COMPLETED	DELAYED	CANCELLED
0902-48-622	0902-48-622	TXDOT-FORT WORTH	11408	CS ON EAST 1ST STREET BRIDGE FROM BEACH STREET TO OAKLAND BLVD	ADDITION OF LANES	09/2015	11/2014	✓			
0902-48-453	0902-48-453	TXDOT-FORT WORTH	11252.2	CS ON EAST ROSEDALE STREET FROM WEST OF MILLER TO STALCUP WEST OF IH 820	INTERSECTION IMPROVEMENT	11/2014	08/2015	✓		✓	
0014-02-049	0014-02-049	TXDOT-FORT WORTH	83264	CS ON MCPHERSON AT IH 35W	NEW ROADWAY	05/2012	08/2016			✓	
0008-07-904	0008-07-034	TXDOT-FORT WORTH	11853.2	DIVISION BICYCLE AND PEDESTRIAN PROJECT ON SH 180/DIVISION FROM COOPER TO COLLINS	BIKE/PEDESTRIAN, INTERSECTION IMPROVEMENT	06/2014	08/2017				
0902-51-015	0902-51-015	TXDOT-FORT WORTH	54073	DOWNTOWN GRANBURY TO EXISTING TRAIL	BIKE/PEDESTRIAN	03/2015	10/2014	✓			
0902-48-502	0902-48-502	TXDOT-FORT WORTH	52333	EAST FIRST ST AT W FORK OF TRINITY TO FORT WORTH	RECONSTRUCTION	09/2014	11/2014	✓		✓	
0008-09-033	0008-09-033	TXDOT-FORT WORTH	11896	FM 1187 FROM IH 20 TO OAK STREET	ADDITION OF LANES	05/2012	05/2012	✓			
1330-02-034	1330-02-034	TXDOT-FORT WORTH	52380	FM 1187 FROM NEWT PATTERSON TO BU 287P	ADDITION OF LANES	03/2010	03/2010	✓			
0718-02-045	0718-02-045	TXDOT-FORT WORTH	11244.1	FM 156 FROM US 81/287 TO WATAUGA ROAD (MCELROY)	ADDITION OF LANES	09/2013	08/2017			✓	
0747-05-035	0747-05-035	TXDOT-FORT WORTH	54053	FM 157 FROM BU 287P TO US 67	SPECIAL STUDIES	12/2025	07/2014	✓			
2418-01-901	2418-01-012	TXDOT-FORT WORTH	11906	FM 1810 AT US 287	SPECIAL STUDIES	10/2023	10/2023				
1601-02-028	1601-02-028	TXDOT-FORT WORTH	54004	FM 1884 FROM SH 171 TO SOUTH OF B.B. FIELDER ROAD	ADDITION OF LANES	01/2016	08/2020			✓	
1978-01-050	1978-01-050	TXDOT-FORT WORTH	11735	FM 1938 FROM FM 1709 TO RANDOL MILL RD/WESTLAKE C/L	ADDITION OF LANES	07/2014	09/2014	✓		✓	

ORIGINAL CSJ	REVISED CSJ	AGENCY	TIP CODE	PROJECT LOCATION	PROJECT TYPE	ORIGINAL LET DATE	REVISED LET DATE	LET	COMPLETED	DELAYED	CANCELLED
2681-02-007	2681-02-007	TXDOT-FORT WORTH	11920	FM 2499 FROM SOUTH OF SH 121 TO DENTON CREEK	ENHANCEMENT	07/2013	07/2013	✓			
3372-01-010	3372-01-010	TXDOT-FORT WORTH	52501	FM 3391 FROM IH 35W TO EAST OF CR 602	ADDITION OF LANES	10/2015	03/2007	✓			
0312-04-022	0312-04-022	TXDOT-FORT WORTH	53141	FM 730 FROM COUNTY ROAD AT MILE POINT TO NORTH OF SH 114	REHABILITATION	08/2035	08/2035				
1181-02-033	1181-02-033	TXDOT-FORT WORTH	11955	FM 917 FROM BNSF RR TO SH 174	GRADE SEPARATION	09/2013	09/2013				
8300-01-000	8300-01-000	TXDOT-FORT WORTH	54105	HIGH SPEED RAIL CORRIDOR FEASIBILITY STUDY SERVICE DEVELOPMENT PLAN, AND SERVICE NEPA FROM OKLAHOMA CITY TO SOUTH TEXAS	SPECIAL STUDIES	08/2011	08/2011		✓		
0008-03-103	0008-03-103	TXDOT-FORT WORTH	54006	IH 20 AT FM 1187	ADDITION OF LANES	09/2014	08/2014				
0314-07-040	0314-07-040	TXDOT-FORT WORTH	11895	IH 20 AT WESTERN WEATHERFORD LOOP	INTERCHANGE	05/2013	05/2013				
0008-03-105	0008-03-105	TXDOT-FORT WORTH	54124	IH 20 FROM 1.5 MILE EAST OF FM 1187 TO TARRANT COUNTY LINE	BOTTLENECK REMOVAL	04/2013	04/2013				
0314-07-038	0314-07-038	TXDOT-FORT WORTH	53176	IH 20 FROM BOWIE DRIVE TO FM 1884	NEW ROADWAY	01/2014	08/2013				
0314-07-037	0314-07-037	TXDOT-FORT WORTH	53175	IH 20 FROM BOWIE DRIVE TO FM 1884 EASTBOUND	BOTTLENECK REMOVAL	01/2014	08/2013				
2374-05-066	2374-05-066	TXDOT-FORT WORTH	55043	IH 20 FROM IH 820 INTERCHANGE TO PARK SPRINGS	HOV	02/2022	02/2022				
0008-03-092	0008-03-092	TXDOT-FORT WORTH	53165	IH 20 FROM RANCH HOUSE RD TO FM 1187	REHABILITATION	01/2020	01/2020				
1068-05-009	1068-05-009	TXDOT-FORT WORTH	83210	IH 30 AT PROPOSED WALSH RANCH PARKWAY	INTERCHANGE	04/2013	04/2013	✓			

ORIGINAL CSJ	REVISED CSJ	AGENCY	TIP CODE	PROJECT LOCATION	PROJECT TYPE	ORIGINAL LET DATE		LET	COMPLETED	DELAYED	CANCELLED
1068-02-076	1068-02-076	TXDOT-FORT WORTH	11253.2	IH 30 FROM 1.0 MI W OF SH 360 TO GREAT SOUTHWEST PKWY	INTERCHANGE	09/2017	11/2015	✓			
0014-16-194	0014-16-194	TXDOT-FORT WORTH	53033	IH 35W AT IH 820 INTCHG	INTERCHANGE	08/2009	08/2009	✓			
0081-13-904	0081-13-060	TXDOT-FORT WORTH	54104.2	IH 35W FROM DENTON COUNTY LINE TO EAGLE PARKWAY	ADDITION OF LANES	01/2023	01/2023				
0014-16-268	0014-16-268	TXDOT-FORT WORTH	54109	IH 35W FROM IH 820 TO IH 30	ADDITION OF LANES	11/2012	11/2019			✓	
0014-16-179	0014-16-179	TXDOT-FORT WORTH	54102	IH 35W FROM IH 820 TO IH 30 (SEGMENT 3 A)	ADDITION OF LANES	08/2015	10/2013	✓			
0014-16-252	0014-16-252	TXDOT-FORT WORTH	11578	IH 35W FROM IH 820 TO US 81/287	ADDITION OF LANES	01/2018	01/2017				
0014-16-255	0014-16-255	TXDOT-FORT WORTH	54106	IH 35W FROM IH 820 TO US 81/287	ADDITION OF LANES	11/2012	11/2012	✓			
0081-12-041	0081-12-041	TXDOT-FORT WORTH	54104.1	IH 35W FROM US 81/287 TO DENTON COUNTY LINE	ADDITION OF LANES	09/2013	03/2018			✓	
0081-12-045	0081-12-045	TXDOT-FORT WORTH	54116	IH 35W FROM US 81/287 TO NORTH TARRANT PARKWAY	ADDITION OF LANES	09/2012	09/2012	✓			
0008-14-111	0008-14-111	TXDOT-FORT WORTH	53112	IH 820 AT NE MALL INTERCHANGE TO SH 121/183/26	HOV	08/2009	08/2009	✓			
0008-13-125	0008-13-125	TXDOT-FORT WORTH	55041	IH 820 FROM IH 20 TO MEADOWBROOK	ADDITION OF LANES	02/2020	02/2020				
0008-14-059	0008-14-059	TXDOT-FORT WORTH	11251.2	IH 820 FROM IH 35W TO SOUTHWESTERN RAILROAD (DART)	ADDITION OF LANES	08/2009	08/2009	✓			
0008-13-124	0008-13-124	TXDOT-FORT WORTH	55009	IH 820 FROM NORTH INTERCHANGE AT SH 121 TO RANDOL MILL ROAD	INTERCHANGE	08/2014	09/2018			✓	

ORIGINAL CSJ	REVISED CSJ	AGENCY	TIP CODE	PROJECT LOCATION	PROJECT TYPE	ORIGINAL LET DATE	REVISED LET DATE	LET	COMPLETED	DELAYED	CANCELLED
0008-13-221	0008-13-221	TXDOT-FORT WORTH	54062	IH 820 FROM SOUTH OF TRINITY BLVD. TO SH 121	ADDITION OF LANES	09/2019	09/2019				
0008-14-093	0008-14-058	TXDOT-FORT WORTH	11251.1	IH 820 FROM SOUTHWESTERN RAILROAD (DART) TO SH 121/SH 183/SH 26	ADDITION OF LANES	08/2009	08/2009	✓			
0008-15-049	0008-15-049	TXDOT-FORT WORTH	11985	IH 820 WEST LOOP FROM IH 30 TO MARK IV PKWY	ITS	09/2014	08/2015	✓			
0008-13-210	0008-13-210	TXDOT-FORT WORTH	53101	IH 820; IH 820 NB/SB OVER W FORK OF TRINITY AND WEST FORK OF TRINITY RELIEF	INTERCHANGE	09/2016	02/2017				
0902-48-891	0902-48-891	TXDOT-FORT WORTH	20294	NORTH TARRANT EXPRESS (NTE) HOV 2/3+ SUBSIDY	HOV	12/2014	03/2015	✓			
0008-16-036	0008-16-036	TXDOT-FORT WORTH	11701	ON BRYANT IRVIN RD AT IH 20	INTERSECTION IMPROVEMENT	07/2015	05/2015	✓			
0902-48-722	0902-48-722	TXDOT-FORT WORTH	11763	ON CHAPEL CREEK BLVD AT IH 30	NEW ROADWAY	11/2015	09/2016				
0902-38-075	0902-38-075	TXDOT-FORT WORTH	11754.1	ON LAKESHORE DRIVE AT US 180/IH 20	INTERSECTION IMPROVEMENT	04/2014	07/2015	✓			
0902-48-907	0902-48-907	TXDOT-FORT WORTH	11986	ON US 287 (NB NW OF IH 35W PASS THE NTE LIMITS, SB AT E MORPHY ST, NB AT CASTLEMAN, NB SOUTH OF HERITAGE PKWY) AND ON IH 20 WB AT WEST SCENIC TRAIL AND INSTALL CCTV CAMERA AT FM 51 AND IH 20	ITS	09/2014	08/2015	✓			
0902-48-697	0902-48-697	TXDOT-FORT WORTH	53125	ON WHITE SETTLEMENT ROAD AT BYPASS CHANNEL	NEW ROADWAY	05/2014	05/2014	✓			
0902-48-539	0902-48-539	TXDOT-FORT WORTH	52336	PRECINCT LINE RD AT WALKER BRANCH	BRIDGE	08/2013	08/2013	✓			
0902-48-978	0902-48-784	TXDOT-FORT WORTH	11619	REGIONAL MOBILITY ASSISTANCE PATROL (FORT WORTH DISTRICT)	TSM	09/2015	09/2017				
0353-03-091	0353-03-091	TXDOT-FORT WORTH	11915	SH 114 AT NORTH CARROLL AVENUE	NEW ROADWAY	07/2013	07/2013	✓	✓		

ORIGINAL CSJ	REVISED CSJ	AGENCY	TIP CODE	PROJECT LOCATION	PROJECT TYPE	ORIGINAL LET DATE	REVISED LET DATE	LET	COMPLETED	DELAYED	CANCELLED
0353-03-059	0353-03-059	TXDOT-FORT WORTH	52544	SH 114 FROM BS 114L TO DALLAS COUNTY LINE	ADDITION OF LANES	06/2009	06/2009	✓			
0364-01-054	0364-01-054	TXDOT-FORT WORTH	53104	SH 121 FROM IH 820 IN HURST, E. TO SH 183 IN BEDFORD	ADDITION OF LANES	11/2010	11/2010	✓			
0363-03-051	0363-03-051	TXDOT-FORT WORTH	54133	SH 121 FROM IH 820 TO HANDLEY-EDERVILLE	ADDITION OF LANES	08/2011	08/2011	✓			
0094-01-030	0094-01-030	TXDOT-FORT WORTH	51363	SH 183 AT BNSF, FWW & UPRR (COMMERCE ST)	BRIDGE	08/2011	08/2011	✓			
0094-02-121	0094-02-121	TXDOT-FORT WORTH	20159	SH 183 FROM HANDLEY-EDERVILLE TO RUFE SNOW DRIVE	BIKE/PEDESTRIAN	05/2013	02/2017			✓	
0094-02-077	0094-02-077	TXDOT-FORT WORTH	55033	SH 183 FROM SH 10 TO WEST OF SH 161	HOV	08/2014	02/2015	✓			
0094-02-977	0094-02-977	TXDOT-FORT WORTH	55035	SH 183 FROM SH 10 TO WEST OF SH 161	ADDITION OF LANES	01/2022	01/2022				
0364-05-025	0364-05-025	TXDOT-FORT WORTH	11517	SH 183 FROM SH 121 TO SH 10	ADDITION OF LANES	08/2014	01/2015	✓		✓	
0364-05-925	0364-05-925	TXDOT-FORT WORTH	55034	SH 183 FROM SH 121 TO SH 10	ADDITION OF LANES	01/2022	01/2022				
0171-05-081	0171-05-081	TXDOT-FORT WORTH	52553	SH 199/HENDERSON AT BYPASS CHANNEL NEAR FORT WORTH CBD AND TRINITY RIVER	NEW ROADWAY	08/2013	05/2014	✓		✓	
0363-01-136	0363-01-136	TXDOT-FORT WORTH	11153.1	SH 26 FROM BRUMLOW/POOL TO JOHN MCCAIN	ADDITION OF LANES	08/2011	08/2011	✓			
0363-01-139	0363-01-139	TXDOT-FORT WORTH	11153.2	SH 26 FROM HALL-JOHNSON ROAD TO BROWN TRAIL	INTERSECTION IMPROVEMENT	09/2014	02/2016	✓		✓	
0363-01-110	0363-01-110	TXDOT-FORT WORTH	54065	SH 26 FROM IH 820 TO BROWN TRAIL (HURST SECTION)	ADDITION OF LANES	09/2016	09/2016				


ORIGINAL CSJ	REVISED CSJ	AGENCY	TIP CODE	PROJECT LOCATION	PROJECT TYPE	ORIGINAL LET DATE	REVISED LET DATE	LET	COMPLETED	DELAYED	CANCELLED
0363-01-114	0363-01-114	TXDOT-FORT WORTH	11153.3	SH 26 FROM JOHN MCCAIN TO HALL-JOHNSON ROAD	INTERSECTION IMPROVEMENT	03/2015	02/2016	✓			
2266-02-086	2266-02-086	TXDOT-FORT WORTH	51346	SH 360 FROM ABRAM STREET TO IH 20	ADDITION OF LANES	01/2018	01/2015	✓			
2266-03-004	2266-03-004	TXDOT-FORT WORTH	54089.2	SH 360 FROM ELLIS C/L TO US 287	NEW ROADWAY	12/2014	05/2015	✓			
2266-02-054	2266-02-054	TXDOT-FORT WORTH	51345	SH 360 FROM IH 30 TO ABRAM STREET	ADDITION OF LANES	01/2017	01/2017				
2266-02-136	2266-02-136	TXDOT-FORT WORTH	54089.1	SH 360 FROM SUBLETT/CAMP WISDOM TO ELLIS C/L	NEW ROADWAY	12/2014	05/2015	✓			
1068-02-104	1068-02-104	TXDOT-FORT WORTH	55063	SIX FLAGS DRIVE AT SH 360	INTERCHANGE	09/2017	11/2015	✓			
2208-01-061	2208-01-061	TXDOT-FORT WORTH	51328	SP 303 ON ROSEDALE; FROM STALCUP TO IH 820	ADDITION OF LANES	09/2015	08/2015	✓			
0902-48-793	0902-48-793	TXDOT-FORT WORTH	20048	TRINITY BOULEVARD AT PRECINCT LINE RD	INTERSECTION IMPROVEMENT	08/2013	08/2013	✓			
0902-00-138	0902-00-138	TXDOT-FORT WORTH	20289	TXDOT MANAGEMENT SYSTEM OPERATIONS PROGRAM	TSM	08/2015	03/2016				
0172-09-028	0172-09-028	TXDOT-FORT WORTH	55042	US 287 FROM IH 20 INTERCHANGE TO KENNEDALE/SUBLETT ROAD	HOV	02/2020	02/2020				
0172-06-080	0172-06-080	TXDOT-FORT WORTH	55044	US 287 FROM IH 820/IH 20 INTERCHANGE TO VILLAGE CREEK DR	HOV	02/2022	02/2022				
0081-01-046	0081-01-046	TXDOT-FORT WORTH	20154	US 377 AT EAST BELKNAP STREET	TRAFFIC SIGNAL IMPROVEMENT, INTERSECTION IMPROVEMENT	05/2014	04/2014	✓			
0080-04-081	0080-04-081	TXDOT-FORT WORTH	54019	US 377 FROM EAST OF OLD ACTON HIGHWAY TO END OF BRAZOS RIVER BRIDGE	ADDITION OF LANES	09/2001	09/2019				

ORIGINAL CSJ	REVISED CSJ	AGENCY	TIP CODE	PROJECT LOCATION	PROJECT TYPE	ORIGINAL LET DATE	REVISED LET DATE	LET	COMPLETED	DELAYED	CANCELLED
0080-03-049	0080-03-049	TXDOT-FORT WORTH	54018	US 377 FROM END OF BRAZOS RIVER BRIDGE TO 0.615 SOUTH OF BRAZOS RIVER BRIDGE	ADDITION OF LANES	09/2017	09/2017				
0080-04-094	0080-04-094	TXDOT-FORT WORTH	54071	US 377 FROM FM 167 NORTH TO EAST OF OLD ACTON HIGHWAY	ADDITION OF LANES	09/2017	09/2017				
0080-11-001	0080-11-001	TXDOT-FORT WORTH	54114	US 377 FROM JOHNSON/HOOD COUNTY LINE TO SOUTH OF SH 171	NEW ROADWAY	12/2014	04/2018			✓	
0080-12-001	0080-12-001	TXDOT-FORT WORTH	54125	US 377 FROM NORTH OF SH 171 TO JOHNSON/HOOD COUNTY LINE	GRADE SEPARATION	12/2014	04/2018				
0080-07-094	0080-07-094	TXDOT-FORT WORTH	11790	US 377 FROM WINSCOTT/LAKEWAY (ON US 377/BENBROOK BLVD) TO IH 20	ADDITION OF LANES	05/2014	05/2014				
0259-06-001	0259-06-001	TXDOT-FORT WORTH	11919	US 67 (CLEBURNE BYPASS) FROM US 174 TO BU 67M/SPUR 102	ADDITION OF LANES	09/2013	09/2013	>			
0013-08-127	0013-08-127	TXDOT-FORT WORTH	11904	US 81 AT BUSINESS 81 SOUTH OF DECATUR	GRADE SEPARATION	08/2013	08/2013	>			
0013-08-111	0013-08-111	TXDOT-FORT WORTH	55026	US 81/287 FROM SH 114 TO WISE/TARRANT COUNTY LINE	NEW ROADWAY	02/2007	02/2007	✓			
0014-15-037	0014-15-037	TXDOT-FORT WORTH	55027	US 81/287 FROM TARRANT/WISE COUNTY LINE TO IH 35W	ADDITION OF LANES	02/2007	02/2007	►			
0902-48-579	0902-48-579	TXDOT-FORT WORTH	11572	US 81/US 287 AT FM 3479/HARMON ROAD/NORTH TARRANT PARKWAY	NEW ROADWAY	04/2020	04/2020				
0014-15-033	0014-15-033	TXDOT-FORT WORTH	53029	US 81/US 287 FROM FM 3479 (HARMON ROAD) TO SOUTH OF NORTH TARRANT PARKWAY CROSSOVER	REHABILITATION	09/2016	09/2016				
0014-15-034	0014-15-034	TXDOT-FORT WORTH	53030	US 81/US 287 FROM FM 3479 (HARMON ROAD) TO SOUTHBOUND ENTRANCE RAMP	REHABILITATION	09/2016	09/2016				
0014-15-035	0014-15-035	TXDOT-FORT WORTH	53031	US 81/US 287 FROM NORTH ENTRANCE/EXIT RAMP NORTH TO FM 3479 (HARMON ROAD)	REHABILITATION	09/2016	09/2016				

ORIGINAL CSJ	REVISED CSJ	AGENCY	TIP CODE	PROJECT LOCATION	PROJECT TYPE	ORIGINAL LET DATE	REVISED LET DATE	LET	COMPLETED	DELAYED	CANCELLED
0014-15-036	0014-15-036	TXDOT-FORT WORTH	53032	US 81/US 287 FROM NORTH OF FM 3479 TO NORTH OF IH 35W INTERCHANGE	NEW ROADWAY	09/2016	09/2016				
0902-48-680	0902-48-680	TXDOT-FORT WORTH	52528	VA - ON PRECINCT LINE ROAD FROM SH 10 TO NORTH OF TRAMMEL DAVIS	ADDITION OF LANES	08/2013	08/2013	✓			
0902-48-452	0902-48-452	TXDOT-FORT WORTH	51320	VARIOUS LOCATIONS IN FORT WORTH METROPOLITAN AREA	ITS	04/2012	04/2012	✓			

Chapter IV PROJECT IMPLEMENTATION/ PROGRESS FROM PREVIOUS YEARS

Roadway – Dallas District



ORIGINAL CSJ	REVISED CSJ	AGENCY	TIP CODE	PROJECT LOCATION	PROJECT TYPE	ORIGINAL LET DATE	REVISED LET DATE	LET	COMPLETED	DELAYED	CANCELLED
0000-18-017	0000-18-017	ADDISON	82048	KELLER SPRINGS RD AT ADDISON RD	INTERSECTION IMPROVEMENT	06/2017	06/2017				
0918-45-896	0918-45-896	ADDISON	11424.1	VARIOUS LOCATIONS	ITS	06/2009	06/2009	✓			
0918-47-030	0918-47-030	ADDISON	20244	VITRUVIAN PARK TRAIL INFRASTRUCTURE PROJECT; ONE MILE NORTH OF SPRING VALLEY ROAD ON THE NORTH, MARSH LANE ON THE WEST, ADDISON CITY LIMIT ON THE EAST, & BROOKHAVEN COLLEGE ON THE SOUTH	BIKE/PEDESTRIAN	08/2013	08/2013	✓			
0918-24-197	0918-24-197	ALLEN	20270	EXCHANGE PARKWAY FROM ALMA TO US 75 (SECTION 1) FROM GREENVILLE TO ALLEN HEIGHTS (SECTION 2)	ADDITION OF LANES	10/2013	10/2013	✓			
N/A	N/A	ALLEN	83215	RIDGEVIEW DR FROM ALMA TO US 75	ADDITION OF LANES	10/2013	10/2013	✓			
0918-45-817	0918-45-817	CARROLLTON	11428.1	VARIOUS LOCATIONS IN CITY OF CARROLLTON - OFF-SYSTEM	TRAFFIC SIGNAL IMPROVEMENT	02/2015	02/2017			✓	
0918-45-818	0918-45-818	CARROLLTON	11428.2	VARIOUS LOCATIONS IN CITY OF CARROLLTON ON-SYSTEM	TRAFFIC SIGNAL IMPROVEMENT	01/2014	01/2017			✓	
0000-18-016	0000-18-016	CEDAR HILL	81198	CEDAR HILL RD SOUTH FROM US 67 TO MT LEBANON RD	ADDITION OF LANES	01/2016	01/2016				
0918-45-897	0918-45-897	CEDAR HILL	54091	CS ON LAKERIDGE PARKWAY FROM MANSFIELD ROAD TO US 67 FRONTAGE ROAD	BIKE/PEDESTRIAN	10/2012	10/2012	✓			
0918-47-097	0918-47-097	CEDAR HILL	11948	HIKE AND BIKE TRAIL; FM 1382 HIKE AND BIKE TRAIL FROM CEDAR HILL STATE PARK ENTRANCE TO NEW CLARK RD	BIKE/PEDESTRIAN	04/2015	04/2016			✓	
0000-18-025	0000-18-025	CEDAR HILL	83015	JOE WILSON RD FROM PARKERVILLE RD TO BEAR CREEK	ADDITION OF LANES	03/2016	03/2016				
0000-18-044	0000-18-044	CEDAR HILL	83276	MANSFIELD RD FROM WESTERN CITY LIMITS TO WEST OF BELT LINE RD	ADDITION OF LANES	01/2015	09/2015	✓		✓	
N/A	N/A	CEDAR HILL	83017	OLD STRAUS FROM FM 1382 TO WOLFE STREET	ADDITION OF LANES	03/2016	03/2016				

ORIGINAL CSJ	REVISED CSJ	AGENCY	TIP CODE	PROJECT LOCATION	PROJECT TYPE	ORIGINAL LET DATE		LET	COMPLETED	DELAYED	CANCELLED
1392-01-032	1392-01-032	COLLIN CO	20081	FM 1378 FROM ROCKRIDGE ROAD TO STACY ROAD	ADDITION OF LANES	12/2014	12/2014				
2845-01-014	2845-01-014	COLLIN CO	52559	FM 455 FROM SH 5 TO WEST OF WILD ROSE LN	ADDITION OF LANES	01/2015	01/2027			✓	
2845-01-015	2845-01-015	COLLIN CO	54063	FM 455 FROM WEST OF WILD ROSE LANE TO SH 121	NEW ROADWAY	01/2017	01/2017				
0918-24-196	0918-24-196	COLLIN CO	20280	FRONTIER PARKWAY (CR 5) FROM SH 289 (PRESTON ROAD) TO DNT	NEW ROADWAY	01/2014	08/2018			✓	
N/A	N/A	COPPELL	83139	CS ON SANDY LAKE ROAD; FROM NORTH COPPELL ROAD TO SOUTH COPPELL ROAD	ADDITION OF LANES	08/2013	08/2013	✓			
0918-45-868	0918-45-868	COPPELL	11533	FREEPORT PARKWAY FROM SANDY LAKE ROAD TO RUBY ROAD	ADDITION OF LANES	11/2011	06/2014	✓			
0918-45-867	0918-45-867	COPPELL	11532	FREEPORT PARKWAY FROM SH 121 TO SANDY LAKE ROAD	NEW ROADWAY	01/2015	08/2015	✓		✓	
2374-07-058	2374-07-058	COPPELL	53054	IH 635 FROM BELT LINE ROAD TO 0.55 MILES WEST OF BELT LINE ROAD	NEW ROADWAY	06/2011	06/2014	✓		✓	
0918-47-072	0918-47-072	DALLAS	11258.9	8 INTERSECTIONS AT KSC RR IN DALLAS AT E DALLAS/KCS RR CROSSINGS - PEAVY RD, GUS THOMASSON RD, BARNES BRIDGE RD, CENTERVILLE RD, LAKELAND DR, HIGHLAND DR, SANTA ANNA AVE, & ST FRANCIS AVE AT KCS RR	SAFETY	04/2021	01/2018				
0918-45-888	0918-45-888	DALLAS	20135	ATMS COMMUNICATIONS NETWORK AT VARIOUS CITYWIDE LOCATIONS	ITS	10/2013	02/2016			✓	
0918-47-026	0918-47-026	DALLAS	20239	BECKLEY AND COLORADO SIDEWALK ENHANCEMENT PROJECT; BOUNDED BY COLORADO BLVD, GREENBRIAR ST AND OAKENWALD STREET TO THE NORTH, ZANG BLVD TO THE SOUTHEAST, BALLARD AVE AND BECKLEY AVE TO THE WEST	BIKE/PEDESTRIAN	08/2014	07/2016			✓	
0918-47-093	0918-47-093	DALLAS	11435.3	CBD SIGNAGE & WAYFINDING	SPECIAL STUDIES	06/2015	08/2015	✓		✓	
0918-47-092	0918-47-092	DALLAS	11435.4	CBD SIGNAGE & WAYFINDING	SPECIAL STUDIES	06/2015	08/2015	✓		✓	

ORIGINAL CSJ	REVISED CSJ	AGENCY	TIP CODE	PROJECT LOCATION	PROJECT TYPE	ORIGINAL LET DATE		LET	COMPLETED	DELAYED	CANCELLED
0918-45-820	0918-45-820	DALLAS	11746	CITY OF DALLAS SAFETY PROGRAM	INTERSECTION IMPROVEMENT	12/2014	11/2015	✓			
0918-47-025	0918-47-025	DALLAS	20238	CONTINENTAL MIXED USE DEVELOPMENT; BOUNDED BY COMMERCE STREET ON THE NORTH, ST PAUL STREET ON THE EAST, JACKSON STREET ON THE SOUTH, AND ERVAY STREET ON THE WEST	BIKE/PEDESTRIAN	08/2013	08/2012	✓			
0918-45-372	0918-45-372	DALLAS	633	CS ON DOLPHIN RD FROM SPRING AVE TO NORTH OF HASKELL AVE/MILITARY PKWY	INTERSECTION IMPROVEMENT	04/1997	10/2017				
0918-45-887	0918-45-887	DALLAS	20134	DALLAS CBD STREETCAR CIRCULATOR EXPANSION FROM DOWNTOWN DALLAS TO OAK CLIFF	RAIL TRANSIT	01/2013	07/2013	✓	✓		
0918-47-086	0918-47-086	DALLAS	11916	DALLAS CBD STREETCAR CIRCULATOR EXPANSION FROM OAK CLIFF TO BISHOP ARTS DISTRICT (PHASE II) COLORADO/BECKLEY TO ZANG/DAVIS	RAIL TRANSIT	09/2014	11/2015	✓			
0918-47-087	0918-47-087	DALLAS	11917	DALLAS CBD STREETCAR CIRCULATOR EXPANSION FROM UNION STATION/HOUSTON STREET TO YOUNG/WOOD AT THE CONVENTION CENTER HOTEL	RAIL TRANSIT	09/2014	09/2016				
N/A	N/A	DALLAS	11808.2	DALLAS CITYWIDE SIGNAL RETIMING AND LOOP DETECTOR REPLACEMENT	ITS	12/2009	12/2009	✓			
1068-04-161	1068-04-161	DALLAS	83258	IH 30 PEDESTRIAN AND BICYCLE CONNECTIONS FROM RIVERFRONT BLVD TO BECKLEY AVE	BIKE/PEDESTRIAN	01/2014	01/2014	✓			
0918-45-808	0918-45-808	DALLAS	11018.2	KATY TRAIL FROM ELLSWORTH AVE TO WORCOLA STREET IN CITY OF DALLAS	BIKE/PEDESTRIAN	08/2014	11/2015	✓		✓	
0918-45-639	0918-45-639	DALLAS	52367	KATY TRAIL FROM JUST W. OF SKILLMAN AVE EASTWARD TO WHITE ROCK STATION AT NW HIGHWAY	BIKE/PEDESTRIAN	03/2011	08/2011	✓			
0918-45-587	0918-45-587	DALLAS	11018.1	KATY TRAIL FROM MCCOMMAS TO SKILLMAN AT SANDHURST	BIKE/PEDESTRIAN	02/2010	07/2010	✓		✓	
0918-47-055	0918-47-055	DALLAS	20257	KESSLER THEATER PEDESTRIAN AMENITIES ALONG WEST DAVIS STREET FROM CLINTON AVENUE TO NORTH WINNETKA AVE AND NORTH CLINTON AVE FROM WEST DAVIS STREET TO WEST SEVENTH STREET	BIKE/PEDESTRIAN	02/2014	12/2014	✓		✓	
0918-47-028	0918-47-028	DALLAS	20241	LAKE HIGHLANDS TOD MULTIMODAL CONNECTIVITY PROJECT; BOUNDED BY WHITE ROCK TRAIL TO EAST, SKILLMAN TO WEST; CHURCH RD TO NORTH, AND WHITE ROCK TRAIL TO SOUTH	BIKE/PEDESTRIAN	10/2014	08/2016				

ORIGINAL CSJ	REVISED CSJ	AGENCY	TIP CODE	PROJECT LOCATION	PROJECT TYPE	ORIGINAL LET DATE	REVISED LET DATE	LET	COMPLETED	DELAYED	CANCELLED
N/A	N/A	DALLAS	11365	MOCKINGBIRD PLAZA AND MIDTOWN/CENTRAL/UNIVERSITY SD DISTRICT; YALE BLVD TO NORTH, TWIN SIXTIES DR/DART RAIL TO SOUTH; GREENVILLE AVE TO EAST, AND US 75 TO WEST; INCLUDES NEW CENTER MEDIAN ON YALE BLVD FROM US 75 TO GREENVILLE AVE	BIKE/PEDESTRIAN	04/2014	09/2014	✓		✓	
0918-47-023	0918-47-023	DALLAS	20236	OMNI CONVENTION HOTEL AND CONVENTION CENTER DART STATION PEDESTRIAN IMPROVEMENT PROJECT ON LAMAR STREET FROM ROSS ST TO YOUNG ST	BIKE/PEDESTRIAN	04/2014	12/2015	✓		✓	
0918-47-088	0918-47-088	DALLAS	11922	RAIL VEHICLE PURCHASE FOR DALLAS STREETCAR	RAIL TRANSIT	09/2014	08/2015	✓		✓	
0918-45-885	0918-45-885	DALLAS	11726	RIVERFRONT BOULEVARD FROM CADIZ STREET TO NORTH OF CONTINENTAL AVENUE	ADDITION OF LANES	04/2014	04/2014				
0918-47-031	0918-47-031	DALLAS	20245	ROUTH STREET UNDERPASS SD PROJECT AT ROUTH STREET AND THE WOODALL RODGERS FREEWAY FROM CLARK ST TO FLORA ST	BIKE/PEDESTRIAN	08/2013	08/2013				
0918-47-027	0918-47-027	DALLAS	20240	THE COLLECTIVE MIXED USE DEVELOPMENT PROJECT; BOUNDED BY COLORADO BLVD TO THE EAST, WALTER DR AND 2500 FORT WORTH AVE TO THE WEST; AN ALLEYWAY TO THE NORTH OF FORT WORTH AVE ON THE NORTH, AND ANNIELS DR ON THE SOUTH	BIKE/PEDESTRIAN	08/2014	06/2016			✓	
0918-45-898	0918-45-898	DALLAS	54092	TRAFFIC CONTROL AND SAFETY TREATMENTS FOR TRAIL-ROAD CROSSINGS	SAFETY	10/2013	05/2015	✓		✓	
0918-45-886	0918-45-886	DALLAS	20067	TRINITY STRAND TRAIL FROM WEST OF IH 35E (IN BETWEEN OAK LAWN AND MOTOR) TO MOTOR STREET	BIKE/PEDESTRIAN	11/2009	06/2013	✓	✓	✓	
0918-45-843	0918-45-843	DALLAS	11258.12	UP RR IN DALLAS FROM SCYENE RD TO MUNICIPAL ST	SAFETY	03/2013	01/2015	✓			
0918-47-095	0918-47-095	DALLAS	11910.2	VA - ATMS UPGRADE	ITS	09/2014	02/2016			✓	
0918-47-094	0918-47-094	DALLAS	11910.1	VA - ATMS UPGRADE	ITS	09/2014	02/2016			✓	
0000-18-003	0918-47-145	DALLAS	11978	VA - SIDEWALKS AND LANDSCAPING IN DALLAS CENTRAL URBAN CORE	BIKE/PEDESTRIAN	05/2017	05/2017				
0918-47-017	0918-47-017	DALLAS	11808.1	VA CITYWIDE SIGNAL RETIMING AND INSTALL ADVANCED VEHICULAR DETECTION EQUIPMENT	TRAFFIC SIGNAL IMPROVEMENT	01/2014	12/2015	✓		✓	

ORIGINAL CSJ	REVISED CSJ	AGENCY	TIP CODE	PROJECT LOCATION	PROJECT TYPE	ORIGINAL LET DATE		LET	COMPLETED	DELAYED	CANCELLED
0918-47-006	0918-47-006	DALLAS CO	11536	CAMP WISDOM ROAD FROM WEST OF CARRIER PARKWAY TO FM 1382	ADDITION OF LANES	12/2016	12/2016				
0918-47-081	0918-47-081	DALLAS CO	83220	CENTRAL TRAIL FROM BUCKINGHAM RD TO FOREST LANE STATION	BIKE/PEDESTRIAN	06/2016	12/2018			✓	
0918-45-884	0918-45-884	DALLAS CO	11727	CS ON MEDICAL DISTRICT DR, FROM IH 35E TO HARRY HINES BLVD	ADDITION OF LANES	10/2014	10/2016			✓	
0918-47-065	0918-47-065	DALLAS CO	20262	DALLAS COUNTY SHERIFF HIGHWAY TRAFFIC/MANAGEMENT OPERATIONS PROGRAM	SPECIAL STUDIES	08/2013	01/2013	✓			
0918-47-057	0918-47-057	DALLAS CO	2310.1	DENTON DRIVE FROM SOUTH OF WALNUT HILL LANE TO NORTH OF ROYAL LN	BIKE/PEDESTRIAN	11/2013	04/2017			✓	
0196-03-263	0196-03-263	DALLAS CO	83259	IH 35E FROM MANANA DRIVE TO ROYAL LANE	NEW ROADWAY	01/2020	01/2012	✓			
0000-18-023	0000-18-023	DALLAS CO	82464	LEDBETTER / GRADY NIBLO EXT FROM MERRIFIELD ST TO MT CREEK PKWY	NEW ROADWAY	10/2015	11/2014	✓			
0918-47-004	0918-47-004	DALLAS CO	20132	MILLER ROAD FROM GARLAND EAST CITY LIMITS TO ROWLETT WEST CITY LIMITS	ADDITION OF LANES	10/2013	10/2013	✓			
0918-47-035	0918-47-035	DALLAS CO	11745	ON COCKRELL HILL RD FROM NORTH OF MOLER STREET TO DAVIS STREET	INTERSECTION IMPROVEMENT	04/2015	08/2016				
0000-18-014	0918-47-134	DALLAS CO	11981	PLEASANT RUN ROAD FROM LANCASTER-HUTCHINS TO MILLERS FERRY ROAD	ADDITION OF LANES	02/2015	08/2016				✓
0000-18-024	0000-18-024	DALLAS CO	82469	SHILOH RD FROM IH 635 TO KINGSLEY RD	ADDITION OF LANES	07/2014	09/2016				
0918-47-902	N/A	DALLAS CO	11957	VA - DALLAS COUNTY EMISSIONS ENFORCEMENT PROGRAM	SPECIAL STUDIES	10/2013	10/2013	✓			✓
0918-47-098	0918-47-098	DALLAS CO	11946	VELOWAY/SOPAC TRAIL FROM SOUTH OF NORTHWEST HWY TO NORTH OF GREENVILLE AVE ON DART RIGHT-OF-WAY	BIKE/PEDESTRIAN	10/2013	08/2016				

ORIGINAL CSJ	REVISED CSJ	AGENCY	TIP CODE	PROJECT LOCATION	PROJECT TYPE	ORIGINAL LET DATE	REVISED LET DATE	LET	COMPLETED	DELAYED	CANCELLED
0918-47-082	0918-47-082	DALLAS CO	81332	WEST SPRING VALLEY ROAD FROM WEATHERRED DR TO COIT RD	INTERSECTION IMPROVEMENT	04/2014	06/2016			✓	
0918-47-051	0918-47-051	DALLAS CO	20213	WILDLIFE PARKWAY FROM SH 161 TO BELT LINE RD	ADDITION OF LANES	04/2012	06/2018			✓	
0918-47-015	0918-47-015	DALLAS CO	11747	WINTERGREEN ROAD FROM DUNCANVILLE ROAD EAST OF STEWART BRANCH CREEK AND DUNCANVILLE ROAD FROM WINTERGREEN TO SOUTH OF STEWART BRANCH CREEK	INTERSECTION IMPROVEMENT	08/2015	10/2017				
0918-00-236	0918-00-236	DART	11893.2	511 TRAVELER INFORMATION SYSTEM (ITS)	ITS	08/2014	10/2013	>			
0918-00-235	0918-00-235	DART	11893.1	511 TRAVELER INFORMATION SYSTEM (ITS)	ITS	10/2013	10/2013	>			
0918-00-237	0918-00-237	DART	11893.3	511 TRAVELER INFORMATION SYSTEM (ITS)	ITS	08/2015	10/2014	>			
0918-45-647	0918-45-647	DART	11315	CEDARS STATION/SOUTH SIDE PEDESTRIAN PROJECT; LAMAR FROM MCKEE TO THE CONVENTION CENTER AND BELLEVIEW FROM AKARD TO AUSTIN	BIKE/PEDESTRIAN	07/2007	07/2007	>			
N/A	N/A	DART	83245	COTTON BELT RAIL CORRIDOR FROM RED LINE TO DFW AIRPORT (ENGINEERING & ENVIRONMENTAL)	RAIL TRANSIT	09/2010	09/2010	>			
0000-18-008	0000-18-008	DART	2785	CS ON LEMMON AVENUE FROM BLUFFVIEW TO AIRDROME	ADDITION OF LANES	09/2014	09/2014				
N/A	N/A	DART	3089	CS ON PLANO RD; BUCKINGHAM TO FOREST LN	TRAFFIC SIGNAL IMPROVEMENT, INTERSECTION IMPROVEMENT	01/2014	01/2014	>			
0918-45-804	0918-45-804	DART	11767	DALLAS COUNTY TRE STATION MESSAGE SIGNS	ITS	11/2011	11/2011	>			
0918-45-855	0918-45-855	DART	11779	DART ITS SYSTEM INTEGRATION	ITS	11/2013	11/2013	✓			
N/A	N/A	DART	3083	FOREST LN FROM PLANO RD TO GARLAND RD	TRAFFIC SIGNAL IMPROVEMENT, INTERSECTION IMPROVEMENT	01/2014	01/2014	✓			

ORIGINAL CSJ	REVISED CSJ	AGENCY	TIP CODE	PROJECT LOCATION	PROJECT TYPE	ORIGINAL LET DATE		LET	COMPLETED	DELAYED	CANCELLED
0918-47-053	0918-47-053	DART	53066	MCKINNEY AVENUE TROLLEY EXTENSION FROM MCKINNEY AVENUE AND OLIVE STREET TO EAST OF OLIVE STREET ON BRYAN STREET	RAIL TRANSIT	08/2013	08/2013	✓			
0000-18-007	0000-18-007	DART	533	MH; LEMMON AVENUE AT BLUFFVIEW	INTERSECTION IMPROVEMENT	09/2014	12/2017			✓	
0918-24-170	0918-24-170	DART	20069	NORTHWEST PLANO PARK AND RIDE LOT FROM WEST SIDE OF THE DALLAS NORTH TOLLWAY TO BETWEEN TENNYSON PARKWAY AND SPRING CREEK PARKWAY	PARK & RIDE/RAIL STATION	01/2014	01/2014	✓			
0000-18-009	0000-18-009	DART	2795	ON HARRY HINES BLVD AT MOCKINGBIRD LANE	INTERSECTION IMPROVEMENT	03/2016	03/2016				
0918-48-995	0918-48-995	DART	11433	SEAMLESS AVIATION CONNECTIONS; DALLAS LOVE FIELD AIRPORT LIGHT RAIL TRANSIT CONNECTION	RAIL TRANSIT	01/2019	01/2019				
0000-18-039	0000-18-039	DART	83247	SOUTH OAK CLIFF 3 BLUE LINE EXTENTION FROM LEDBETTER TO UNT CAMPUS	RAIL TRANSIT	11/2013	10/2014	✓			
0918-45-857	0918-45-857	DART	11581	TRE GRADE CROSSINGS AT IRVING YARD WAY AND VALLEY VIEW LANE	RAIL TRANSIT	06/2014	07/2016			✓	
N/A	N/A	DART	12424.1	US 75 FROM DALLAS CBD TO SH 121	ITS	10/2013	10/2013	✓			
0918-47-112	0918-00-247	DART	11960	VA - POSITIVE TRAIN CONTROL IMPLEMENTATION ON THE TRE	SPECIAL STUDIES	03/2014	08/2014	✓		✓	
0918-47-111	0918-47-111	DART	11962	VA - TRE LOCOMOTIVE	RAIL TRANSIT	11/2016	08/2014	✓			
0918-47-075	0918-47-075	DART	11584	VA; TRE DOUBLE TRACKING AT VALLEY VIEW (TAR/DAL CL) AND WEST IRVING	RAIL TRANSIT	06/2014	07/2016			<	
0918-46-258	0918-46-258	DCTA	54093	CS - DENTON A-TRAIN COMMUNITY ENHANCEMENTS	BIKE/PEDESTRIAN	06/2014	06/2014	✓			
0918-46-259	N/A	DCTA	54094	DCTA BICYCLE/PEDESTRIAN FACILITY FROM GARDEN RIDGE TO SOUTH OF HEBRON	BIKE/PEDESTRIAN	07/2014	07/2014				✓

ORIGINAL CSJ	REVISED CSJ	AGENCY	TIP CODE	PROJECT LOCATION	PROJECT TYPE	ORIGINAL LET DATE	REVISED LET DATE	LET	COMPLETED	DELAYED	CANCELLED
0918-46-272	0918-46-272	DCTA	11947.1	PHASE THREE A-TRAIN RAIL TRAIL FROM HEBRON STATION TO OLD TOWN STATION	BIKE/PEDESTRIAN	01/2013	12/2016			✓	
0918-46-276	0918-46-276	DCTA	11959	VA - POSITIVE TRAIN CONTROL IMPLEMENTATION	SPECIAL STUDIES	08/2014	11/2015			✓	
0918-46-245	0918-46-245	DENTON	20146.1	BONNIE BRAE ROAD FROM IH 35E TO US 377	ADDITION OF LANES	06/2014	07/2016			✓	
0918-46-244	0918-46-244	DENTON	20137	FIBER OPTIC TRUNK LINES AT VARIOUS LOCATIONS IN THE CITY OF DENTON	ITS	01/2015	06/2015			✓	
0081-11-012	0081-11-012	DENTON	11217	FM 426 FROM 1.4 MILES WEST OF LOOP 288 TO 1.1 MILES EAST OF LOOP 288	ADDITION OF LANES	01/2014	04/2020			✓	
0000-18-018	0000-18-018	DENTON	82130	HICKORY CREEK RD FROM FM 2181 TO RIVER PASS	ADDITION OF LANES	04/2016	04/2016			✓	
0918-46-246	0918-46-246	DENTON	20144	MAYHILL ROAD FROM IH 35E TO US 380	ADDITION OF LANES	04/2014	04/2016			✓	
0918-46-267	0918-46-267	DENTON	11614.5	VA - CITY OF DENTON SCHOOL CONNECTION SIDEWALKS	BIKE/PEDESTRIAN	08/2016	08/2017			✓	
0918-46-273	0918-46-273	DENTON	11938	VA EVERS PARK BRIDGE AND TRAIL PROJECT, BOUNDED BY EVERS PKWY (EAST), HERCULES LANE (NORTH), NICOSIA STREET AND UNT (WEST) AND ATHLETIC COMPLEX AND RINEY RD (SOUTH)	BIKE/PEDESTRIAN	06/2015	08/2016			✓	
2054-02-016	2054-02-016	DENTON CO	11432	FM 2181 FROM WEST OF FM 2499 (BARREL STRAP RD) TO WEST FRONTAGE ROAD OF IH 35E	ADDITION OF LANES	05/2013	05/2013	✓			
2250-02-013	2250-02-013	DENTON CO	20175	SL 288 FROM IH 35 AT LOOP 288 TO US 380 WEST OF DENTON	NEW ROADWAY, INTERCHANGE	08/2024	11/2016			✓	
2250-02-014	2250-02-014	DENTON CO	53075	SL 288 FROM US 380 WEST OF DENTON TO IH 35W SOUTH OF DENTON	NEW ROADWAY	01/2025	01/2020				
0081-03-054	0081-03-054	DENTON CO	55002	US 377 FROM CRAWFORD RD TO NORTH OF HICKORY CREEK	ADDITION OF LANES	08/2035	08/2035				

ORIGINAL CSJ	REVISED CSJ	AGENCY	TIP CODE	PROJECT LOCATION	PROJECT TYPE	ORIGINAL LET DATE	REVISED LET DATE	LET	COMPLETED	DELAYED	CANCELLED
0081-04-038	0081-04-038	DENTON CO	55004	US 377 FROM NORTH OF HICKORY CREEK TO FM 1830	ADDITION OF LANES	08/2035	08/2035				
0081-06-035	0081-06-029	DENTON CO	20116	US 377 FROM SOUTH OF BUS 377E TO BUS 377E NORTH OF PILOT POINT	INTERSECTION IMPROVEMENT	06/2013	01/2014			✓	
0081-03-047	0081-03-047	DENTON CO	20115	US 377 FROM SOUTH OF FM 1171 TO CRAWFORD ROAD	ADDITION OF LANES	01/2015	01/2022			✓	
0000-18-032	0000-18-032	FARMERS BRANCH	83142	MERCER PKWY FROM LUNA RD TO IH 35E	NEW ROADWAY	10/2014	11/2016			✓	
0918-47-021	0918-47-021	FARMERS BRANCH	20234	STATION AREA SIDEWALKS; BILL MOSES ON SOUTH, CHARLIE BIRD PARKWAY AND BEE STREET ON THE EAST, DENTON DRIVE ON THE WEST, VALLEY VIEW AND PIKE STREET ON THE NORTH	BIKE/PEDESTRIAN	04/2014	03/2017			✓	
0918-45-866	0918-45-866	FARMERS BRANCH	20133	STATION AREA TRAILS ALONG DENTON DRIVE AT VALLEY VIEW LANE (NEAR DART RAIL STATION)	BIKE/PEDESTRIAN	10/2014	10/2013				
0918-22-152	0918-22-152	FERRIS	11940	YELLOWJACKET MULTIUSE TRAIL FROM IH 45 TO BEAR CREEK DR	BIKE/PEDESTRIAN	06/2015	06/2015				
0000-18-041	0000-18-041	FLOWER MOUND	83267	CHINN CHAPEL FROM FM 407 TO WAKETON	ADDITION OF LANES	01/2013	01/2013		✓		
0000-18-022	0000-18-022	FLOWER MOUND	82399	COLLEGE PKWY AT TIMBER CREEK	TRAFFIC SIGNAL IMPROVEMENT	02/2018	02/2020			✓	
0000-18-030	0000-18-030	FLOWER MOUND	83129.1	DENTON CREEK BLVD AT GRAHAM BRANCH	NEW ROADWAY	11/2015	11/2017				
0000-18-031	0000-18-031	FLOWER MOUND	83129.2	DENTON CREEK BLVD AT IH 35W	NEW ROADWAY	01/2035	01/2040			✓	
N/A	N/A	FLOWER MOUND	83268	FM 1171 AT AUBURN	INTERSECTION IMPROVEMENT	04/2014	02/2015				
0000-18-054	0000-18-054	FLOWER MOUND	83287	FM 2499 AT LAKESIDE	INTERSECTION IMPROVEMENT	05/2015	03/2015	>			

ORIGINAL CSJ	REVISED CSJ	AGENCY	TIP CODE	PROJECT LOCATION	PROJECT TYPE	ORIGINAL LET DATE		LET	COMPLETED	DELAYED	CANCELLED
0918-46-230	0918-46-230	FLOWER MOUND	20141.1	GERAULT/MORRISS FROM FM 2499 TO FM 407	ADDITION OF LANES	01/2019	01/2019			✓	
0000-18-019	0000-18-019	FLOWER MOUND	82384	KIRKPATRICK LN (PHASE III) FROM FM 1171 TO BELLAIRE BLVD	NEW ROADWAY	06/2016	06/2020			✓	
0000-18-021	0000-18-021	FLOWER MOUND	82389	SILVERON BLVD AT FM 2499	TRAFFIC SIGNAL IMPROVEMENT	11/2014	11/2016			✓	
0000-18-040	0000-18-040	FLOWER MOUND	83266	SKILLERN RD FROM FLOWER MOUND RD TO RIVER HILL DR	INTERSECTION IMPROVEMENT	05/2015	05/2017			✓	
0000-18-020	0000-18-020	FLOWER MOUND	82386	WAKETON RD FROM FM 2499 TO CHINN CHAPEL RD	INTERSECTION IMPROVEMENT	11/2017	11/2017				
1091-01-015	1091-01-015	FORNEY	53065	FM 740 FROM RANCH ROAD TO US 80	ADDITION OF LANES	01/2013	01/2013	►			
0918-46-251	0918-46-251	FORT WORTH	20139	LITSEY ROAD FROM INDEPENDENCE PARKWAY TO WEST OF HENRIETTA CREEK (CLEVELAND GIBBS ROAD)	ADDITION OF LANES	08/2011	05/2011	►			
0918-46-250	0918-46-250	FORT WORTH	20138	MULTIMODAL TRANSPORTATION IMPROVEMENTS	OTHER	09/2009	09/2009	✓			
N/A	N/A	FRISCO	83234	COIT RD FROM NORTH OF ELDORADO PKWY TO PANTHER CREEK PKWY	ADDITION OF LANES	02/2014	02/2014	►			
0918-24-207	0918-24-207	FRISCO	20277.1	DALLAS PARKWAY FROM LEBANON RD TO ELDORADO PKWY	ADDITION OF LANES	01/2015	08/2017			✓	
0918-24-206	0918-24-206	FRISCO	20277.2	DALLAS PARKWAY FROM SH 121 TO LEBANON ROAD	ADDITION OF LANES	01/2014	02/2016			✓	
0918-24-184	0918-24-184	FRISCO	11723	DALLAS PKWY FROM SH 121 TO WARREN PARKWAY	ADDITION OF LANES	12/2013	02/2016			✓	
2351-01-020	2351-01-020	FRISCO	20274	FM 2478 FROM SH 121 TO STONEBRIDGE DRIVE	ADDITION OF LANES	01/2012	01/2016			✓	

ORIGINAL CSJ	REVISED CSJ	AGENCY	TIP CODE	PROJECT LOCATION	PROJECT TYPE	ORIGINAL LET DATE	REVISED LET DATE	LET	COMPLETED	DELAYED	CANCELLED
0918-24-182	0918-24-182	FRISCO	11775	FRISCO/NTTA FIBER OPTIC CONNECTION FRISCO TMC TO NTTA - DNT	ITS	06/2017	02/2017				
0000-18-027	0000-18-027	FRISCO	83112	LEBANON RD FROM COIT RD TO INDEPENDENCE PKWY	ADDITION OF LANES	10/2018	10/2018				
0000-18-028	0000-18-028	FRISCO	83120	MAIN ST FROM FM 423 TO DNT	ADDITION OF LANES	10/2014	01/2017			✓	
0918-24-202	0918-24-202	FRISCO	11749	ON MAIN ST WEST OF DNT	INTERSECTION IMPROVEMENT	11/2014	01/2017			✓	
0000-18-038	0000-18-038	FRISCO	83233	ROCKHILL RD FROM DNT TO PRESTON	NEW ROADWAY	01/2015	02/2013	✓			
0918-24-195	0918-24-195	FRISCO	20279	ROCKHILL ROAD FROM CR 26 TO PRESTON ROAD	NEW ROADWAY	08/2014	02/2013				
0364-04-048	0364-04-048	FRISCO	20086	SH 121 FRONTAGE ROAD AT OHIO DRIVE	INTERSECTION IMPROVEMENT	12/2014	04/2016			✓	
0091-05-060	0091-05-060	FRISCO	20087	SH 289 FROM FM 3537 TO WARREN PARKWAY	INTERSECTION IMPROVEMENT	12/2014	04/2016			✓	
0918-24-176	0918-24-176	FRISCO	20207	STONEBROOK PARKWAY FROM LEGACY DRIVE TO LONGHORN TRAIL	NEW ROADWAY	08/2010	08/2010	✓			
0918-24-204	0918-24-204	FRISCO	11944	THREE CITIES TRAIL FROM LIMESTONE QUARRY PARK TO CUSTER ROAD	BIKE/PEDESTRIAN	03/2014	08/2016				
0918-48-076	0918-47-076	FWTA	11505	DFW INTERNATIONAL AIRPORT LIGHT RAIL TRANSIT CONNECTION; SEAMLESS AVIATION CONNECTION	RAIL TRANSIT	08/2015	03/2016				
0918-47-005	0918-47-005	GARLAND	20124	PLEASANT VALLEY ROAD FROM RICHFIELD DRIVE AT CREEK MEADOW LANE TO MILES ROAD	NEW ROADWAY	09/2014	02/2016			✓	
0918-47-064	0918-47-064	GARLAND	20261	VA MGR BIKEWAY FROM JUPITER & APOLLO TO CAMPBELL RD	BIKE/PEDESTRIAN	09/2014	04/2016			✓	

ORIGINAL CSJ	REVISED CSJ	AGENCY	TIP CODE	PROJECT LOCATION	PROJECT TYPE	ORIGINAL LET DATE	REVISED LET DATE	LET	COMPLETED	DELAYED	CANCELLED
0918-45-714	0918-45-714	GARLAND	11065	VA ON WINTERS PARK/SPRING CREEK GREENBELT TRAIL; BRAND ROAD TO RANGER DRIVE	BIKE/PEDESTRIAN	10/2014	05/2016			✓	
0918-45-793	0918-45-793	GRAND PRAIRIE	11528.2	MACARTHUR BOULEVARD FROM IH 30 TO HUNTER-FERRELL	ADDITION OF LANES	08/2014	01/2016	✓		✓	
0918-47-069	0918-47-069	GRAND PRAIRIE	11258.6	RR CROSSING RELIABILITY PARTNERSHIP PROGRAM; 19TH STREET SW, BAGDAD RD, SE 14TH STREET, CENTER STREET, SW 2ND STREET, AND SW 23RD STREET AT UPRR	SPECIAL STUDIES	05/2014	11/2017			✓	
2964-01-045	2964-01-045	GRAND PRAIRIE	11823.3	SH 161 FROM IH 20 TO ROCK ISLAND	TRAFFIC SIGNAL IMPROVEMENT	09/2011	05/2014	✓		✓	
0918-45-812	0918-45-812	IRVING	11237.2	CS ON CONFLANS RD FROM W OF SH 161 TO VALLEY VIEW LANE	NEW ROADWAY	10/2013	10/2013			✓	
0918-47-073	0918-47-073	IRVING	83219	IRVING BOULEVARD CORRIDOR ENHANCEMENT PROJECT FROM IRBY LANE EAST TO N. O'CONNOR BOULEVARD AND N. SOWERS ROAD FROM ROCK ISLAND TO SOUTH OF 2ND STREET	SPECIAL STUDIES	08/2014	06/2017			✓	
0918-45-819	0918-45-819	IRVING	11778	ITS COMMUNICATIONS UPGRADE	ITS	11/2007	11/2007				
0918-47-099	0918-47-099	IRVING	11939	ROCK ISLAND BICYCLE AND PEDESTRIAN FACILITY FROM IRBY LANE TO WEST IRVING TRE STATION	BIKE/PEDESTRIAN	04/2015	04/2016			✓	
0918-11-086	0918-11-086	KAUFMAN	11954	KAUFMAN DOWNTOWN TRANSPORTATION IMPROVEMENT PROJECT; KAUFMAN DOWNTOWN SQUARE FROM W. GROVE STREET ON THE NORTH, N. JACKSON ON THE WEST, W. MULBERRY ON THE SOUTH, AND N. WASHINGTON ON THE EAST	BIKE/PEDESTRIAN	03/2015	03/2016			✓	
0173-03-038	0173-03-038	KAUFMAN	54029	SH 34 FROM 1.375 MILES S. OF FM 1388 TO SOUTH OF US 175	NEW ROADWAY	05/2015	08/2014	✓			
0000-18-049	0000-18-069	KAUFMAN CO	83281	FM 148 AT SH 205/US 80 INTERSECTION/ONCOR FACILITY ON SH 205	INTERSECTION IMPROVEMENT	01/2015	12/2015	✓		✓	
0000-18-052	0000-18-052	KAUFMAN CO	83284	FM 148 BYPASS FROM FM 148 TO US 175	NEW ROADWAY	01/2015	07/2015	✓		✓	
0000-18-053	0000-18-053	KAUFMAN CO	83285	FM 148 FROM FM 1390 TO FM 3094	NEW ROADWAY	01/2015	05/2016			✓	

ORIGINAL CSJ	REVISED CSJ	AGENCY	TIP CODE	PROJECT LOCATION	PROJECT TYPE	ORIGINAL LET DATE		LET	COMPLETED	DELAYED	CANCELLED
0000-18-048	0000-18-048	KAUFMAN CO	83280	FM 548 FROM N OF US 80 AT WALMART TO REEDER RD	ADDITION OF LANES	01/2015	12/2015	✓		✓	
0000-18-046	0000-18-046	KAUFMAN CO	83278	SH 243 AT FM 2727	INTERSECTION IMPROVEMENT	01/2015	03/2017			✓	
0000-18-050	0000-18-050	KAUFMAN CO	83282	US 175 AT FM 1895	INTERSECTION IMPROVEMENT	01/2015	09/2016			✓	
0000-18-051	0000-18-051	KAUFMAN CO	83283	US 175 FROM FM 148 TO FM 4106	NEW ROADWAY	01/2015	02/2016	✓		✓	
0918-45-853	0918-45-853	LANCASTER	11450	ON DANIELDALE RD FROM IH 35E TO HOUSTON SCHOOL RD	INTERSECTION IMPROVEMENT	04/2015	05/2016			✓	
0000-18-035	0000-18-035	LANCASTER	83150	WINTERGREEN RD FROM HOUSTON SCHOOL RD TO SH 342	ADDITION OF LANES	06/2016	06/2016				
0918-46-237	0918-46-237	LEWISVILLE	20152	CORPORATE DRIVE AT ELM FORK TRINITY RIVER BRIDGE	NEW ROADWAY	09/2015	09/2015				
0918-46-236	0918-46-236	LEWISVILLE	20131	CORPORATE DRIVE FROM ELM FORK TRINITY RIVER BRIDGE TO DGNO RR	NEW ROADWAY	09/2015	09/2015				
0918-46-240	0918-46-240	LEWISVILLE	20113	CORPORATE DRIVE FROM FM 544 TO JOSEY LANE	NEW ROADWAY	09/2015	02/2017			✓	
0918-46-238	0918-46-238	LEWISVILLE	20108	CORPORATE DRIVE FROM HOLFORD'S PRAIRIE ROAD TO ELM FORK TRINITY RIVER BRIDGE	NEW ROADWAY	07/2014	09/2015			✓	
0918-46-239	0918-46-239	LEWISVILLE	20111	CORPORATE DRIVE FROM HOLFORD'S PRAIRIE ROAD TO FM 2281	NEW ROADWAY	09/2015	09/2015				
0918-46-241	0918-46-241	LEWISVILLE	20110	CORPORATE DRIVE FROM JOSEY LANE TO TRINITY DRIVE	NEW ROADWAY	04/2010	04/2010	✓			
0918-46-209	0918-46-209	LEWISVILLE	11317	OLD TOWN PLAZA AT DOWNTOWN PEDESTRIAN DISTRICT	BIKE/PEDESTRIAN	02/2011	07/2013	✓		✓	

ORIGINAL CSJ	REVISED CSJ	AGENCY	TIP CODE	PROJECT LOCATION	PROJECT TYPE	ORIGINAL LET DATE	REVISED LET DATE	LET	COMPLETED	DELAYED	CANCELLED
0918-46-261	0918-46-261	LEWISVILLE	20231	OLD TOWN TRANSIT ORIENTED DEVELOPMENT BOUNDED BY 100 N. CHARLES ST, 200 N. CHARLES ST; 100 W. TO 500 E. BLOCKS ON MAIN STREET AND 100N. TO 500 S. BLOCKS OF MILL STREET	BIKE/PEDESTRIAN	01/2015	12/2014	✓			
0918-46-271	0918-46-271	LITTLE ELM	11935	TOWN CENTER/BEARD PARK TO WITT ROAD TRAIL FROM BEARD PARK AT FM 720 AND MAIN STREET TO WITT ROAD	BIKE/PEDESTRIAN	04/2015	03/2016				
N/A	N/A	LUCAS	83271	FM 2170 FROM ANGEL PKWY TO 1500 FT EAST OF ANGEL PKWY	INTERSECTION IMPROVEMENT	01/2015	07/2016				
1392-01-039	1392-01-039	LUCAS	20284	WEST LUCAS ROAD AT FM 1378 (COUNTRY CLUB)	INTERSECTION IMPROVEMENT	07/2013	08/2013	✓			
0918-24-194	0918-24-194	LUCAS	20278	WEST LUCAS ROAD FROM FM 2551 TO FM 1378	ADDITION OF LANES	08/2014	07/2016			✓	
2351-01-017	2351-01-017	MCKINNEY	54005	FM 2478 FROM US 380 TO NORTH OF FM 1461	ADDITION OF LANES	06/2015	08/2018			✓	
0918-24-181	0918-24-181	MCKINNEY	20230	HISTORIC FLOUR MILL CATALYST TOD PROJECT, ON LOUISIANA ST FROM SH 5 (MCDONALD ST) TO APPROXIMATELY 520 FT EAST OF MURRAY STREET, ON THROCKMORTON STREET FROM LOUISIANA STREET TO VIRGINIA STREET, ON VIRGINIA STREET FROM THROCKMORTON STREET TO MAIN STREET &	BIKE/PEDESTRIAN	01/2014	07/2016			✓	
0918-24-203	0918-24-203	MCKINNEY	11943	ON-STREET BICYCLE TREATMENTS	BIKE/PEDESTRIAN	03/2014	05/2016			✓	
0918-24-199	0918-24-199	MCKINNEY	20273	STACY ROAD FROM RIDGE ROAD TO SH 121	ADDITION OF LANES	01/2014	01/2013	✓			
N/A	N/A	MCKINNEY	11388	STATE HIGHWAY 5 CORRIDOR PLANNING STUDY; STATE HIGHWAY 5 BEGINNING AT THE NORTHERN CITY LIMITS AND EXTENDING SOUTH TO THE SOUTHERN CITY LIMITS	SPECIAL STUDIES	01/2013	01/2013	✓			
0918-24-191	0918-24-191	MCKINNEY	20285	VIRGINIA PARKWAY (FM 3038) FROM BELLGROVE DRIVE TO US 75	ADDITION OF LANES	06/2014	11/2013	✓			
0000-18-026	0000-18-026	MESQUITE	83052	LAWSON RD FROM MILAM RD TO CLAY-MATHIS RD	ADDITION OF LANES	10/2016	10/2018				
0918-45-883	0918-45-883	MESQUITE	20136	MESQUITE HIKE & BIKE TRAIL - PHASE 1: NORTHEAST MESQUITE CITY LIMIT TO IH 30 TO NORTHWEST DRIVE TO TXU/ONCOR EASEMENT TO TOWNE CENTER DRIVE TO IH 635	BIKE/PEDESTRIAN	06/2013	06/2013	✓			

ORIGINAL CSJ	REVISED CSJ	AGENCY	TIP CODE	PROJECT LOCATION	PROJECT TYPE	ORIGINAL LET DATE	REVISED LET DATE	LET	COMPLETED	DELAYED	CANCELLED
0918-47-020	0918-47-020	MESQUITE	20233	THOMASSON SQUARE BOUNDED BY KARLA DRIVE ON THE NORTH, MOON DRIVE AND WHITSON WAY ON THE SOUTH; FORREST DRIVE ON THE EAST AND THE CITY DRAINAGE CHANNEL ON THE WEST	BIKE/PEDESTRIAN	01/2014	06/2016			<	
N/A	N/A	MIDLOTHIAN	83254	FM 1387 FROM WEST OF KENSINGTON DR TO EAST OF WALNUT GROVE RD	BOTTLENECK REMOVAL	09/2013	09/2013	✓			
0815-08-027	0815-08-027	MIDLOTHIAN	54090	FM 663 FROM SOUTH OF US 287 TO NORTH OF US 287	ADDITION OF LANES	03/2014	03/2014	✓			
0918-24-200	0918-24-200	MURPHY	20286	BETSY LANE FROM NORTH MURPHY ROAD TO MCCREARY ROAD	ADDITION OF LANES	08/2014	07/2015	✓		✓	
N/A	N/A	NCTCOG	11627	AIR QUALITY INITIATIVES ADMINISTRATION AND IMPLEMENTATION	SPECIAL STUDIES	09/2009	09/2009	✓			
0918-24-160	0918-24-160	NCTCOG	20070	BNSF PASSENGER RAIL (COLLIN COUNTY SECTION) FROM DENTON/COLLIN COUNTY LINE TO NORTH FRISCO	RAIL TRANSIT	12/2010	08/2009	✓	✓		
0918-45-875	0918-45-875	NCTCOG	20128	BNSF PASSENGER RAIL (DALLAS COUNTY SECTION) FROM JOSEY LANE/KELLER SPRINGS TO DENTON COUNTY LINE	RAIL TRANSIT	08/2009	06/2009	✓	✓		
0918-46-233	0918-46-233	NCTCOG	20107	BNSF PASSENGER RAIL (DENTON COUNTY SECTION) FROM DALLAS/DENTON CO LINE TO COLLIN/DENTON COUNTY LINE	RAIL TRANSIT	08/2009	08/2009	✓			
N/A	N/A	NCTCOG	11395	BUILDING BLOCKS SUSTAINABLE DEVELOPMENT DISTRICT YOUNG STREET ON THE NORTH, IH 30 ON THE SOUTH; FARMERS' MARKET ON THE EAST; TRINITY RIVER ON THE WEST	SPECIAL STUDIES	06/2014	10/2015	✓		✓	
0918-00-216	0918-00-216	NCTCOG	11633	CANCELLED- M&O - PROGRAM OVERSIGHT COORDINATION	ALTERNATIVE FUELS	07/2016	07/2016				
0918-24-186	0918-24-205	NCTCOG	20268.2	CORRIDOR FEASIBILITY AND PRELIMINARY ENGINEERING FOR NETEX & SH 78 BETWEEN DALLAS COUNTY AND GREENVILLE (BLACKLANDS CORRIDOR)	SPECIAL STUDIES	08/2013	07/2013	✓			
0918-24-161	0918-24-161	NCTCOG	20054	COTTONBELT PASSENGER RAIL CORRIDOR (COLLIN COUNTY SECTION) FROM DFWIA TO NORTH CENTRAL/RED LINE	RAIL TRANSIT	12/2010	08/2009	✓	✓		
N/A	N/A	NCTCOG	11332	DALLAS DISTRICT REGIONAL TOD IMPLEMENTATION GROUP	SPECIAL STUDIES	12/2006	12/2006	✓	✓		

ORIGINAL CSJ	REVISED CSJ	AGENCY	TIP CODE	PROJECT LOCATION	PROJECT TYPE	ORIGINAL LET DATE	REVISED LET DATE	LET	COMPLETED	DELAYED	CANCELLED
0918-24-162	0918-24-162	NCTCOG	20053	DART LIGHT RAIL (RED LINE) FROM PARKER ROAD STATION TO MCKINNEY	RAIL TRANSIT	08/2009	08/2009	✓			
0918-45-877	0918-45-877	NCTCOG	20168	EAST COTTONBELT PASSENGER RAIL CORRIDOR (DALLAS COUNTY SECTION) FROM DFWIA TO NORTH CENTRAL/RED LINE	RAIL TRANSIT	08/2009	08/2009	>			
0918-00-198	0918-00-198	NCTCOG	20256	EXPEDITE 404 AND 408 PERMITS AND DEVELOP REGIONAL MITIGATION BANK	SPECIAL STUDIES	04/2012	12/2011	◄			
0000-18-012	0918-00-252	NCTCOG	11974	FRONTAGE ROAD SIGNAL IMPROVEMENTS FOR INCIDENT RESPONSE AND RELIABILITY	ITS	01/2015	12/2014	>			
0918-00-191	0918-00-191	NCTCOG	20254.2	HOV OPERATIONS OUTSIDE DART SERVICE AREA	HOV	08/2014	10/2010	▶			
0918-00-242	0918-00-242	NCTCOG	11492	INCIDENT MANAGEMENT/SAFETY PATROL PILOT PROGRAM	SPECIAL STUDIES	08/2013	08/2013	◄			
N/A	N/A	NCTCOG	11394	LBJ/SKILLMAN URBAN PLANNING INITIATIVE THE PROJECT IS BOUND BY FOREST LANE ON THE NORTH; ROYAL LANE ON THE SOUTH	SPECIAL STUDIES	08/2010	06/2012				
N/A	N/A	NCTCOG	11888.3	M&O - AVIATION OUTREACH AND EDUCATION INCLUDING SIMULAT	SPECIAL STUDIES	05/2009	10/2017				
N/A	N/A	NCTCOG	11888.4	M&O - AVIATION SIMULATOR PROJECT	SPECIAL STUDIES	08/2013	08/2013				✓
0918-00-238	0918-00-238	NCTCOG	11635	M&O - IMPLEMENTATION/ADMINISTRATION OF AIR QUALITY AND TRANSPORTATION PROJECTS FUNDED WITH RTR	ALTERNATIVE FUELS	05/2013	02/2013				
N/A	N/A	NCTCOG	11888.2	M&O - LOCAL MATCH FOR REGIONAL FAA GRANT	SPECIAL STUDIES	08/2008	10/2022				
N/A	N/A	NCTCOG	11886.1	M&O - LOCAL MATCH FOR RTC AIR QUALITY PROGRAMS	SPECIAL STUDIES	10/2007	10/2007				
N/A	N/A	NCTCOG	11634	M&O - MANAGED LANE TECHNOLOGY ASSESSMENT	SPECIAL STUDIES	10/2012	10/2012				

ORIGINAL CSJ	REVISED CSJ	AGENCY	TIP CODE	PROJECT LOCATION	PROJECT TYPE	ORIGINAL LET DATE	REVISED LET DATE	LET	COMPLETED	DELAYED	CANCELLED
N/A	N/A	NCTCOG	11889.2	M&O - PARTNERSHIP PROGRAM 3 IMPLEMENTATION ADMINISTRATION OF LOCAL AIR QUALITY AND SUSTAINABLE DEVELOPMENT PROGRAMS/OTHER RTC ACTIVITIES (EASTERN SUBREGION)	SPECIAL STUDIES	10/2016	10/2016				
0918-00-178	0918-00-178	NCTCOG	11615	M&O - REGIONAL AERIAL PHOTOGRAPHY DATA COLLECTION/PLANNING	SPECIAL STUDIES	06/2011	05/2011	✓			
0918-00-218	0918-00-218	NCTCOG	11614.2	M&O - REGIONAL BICYCLE AND PEDESTRIAN/SUSTAINABLE DEVELOPMENT INITIATIVES/SAFETY AUDIT AND IMPLEMENTATION	BIKE/PEDESTRIAN	04/2016	04/2012	✓			
0918-00-175	0918-00-258	NCTCOG	11186.3	M&O - REGIONAL COMMUNICATION SYSTEM/INTERAGENCY COMMUNICATION NETWORK & SOFTWARE (EASTERN SUBREGION) PHASE III	ITS	03/2011	01/2018				
0918-00-913	0918-00-233	NCTCOG	11629	M&O - REGIONAL CONGESTION MANAGEMENT PLANNING AND DATA COLLECTION	ITS	04/2016	04/2016				
0918-00-199	0918-00-199	NCTCOG	11186.5	M&O - REGIONAL DATA ARCHIVING	ITS	08/2012	08/2012	✓			
0918-00-207	0918-00-190	NCTCOG	11611	M&O - REGIONAL EMISSIONS REDUCTION PROGRAM	TRAVEL DEMAND MANAGEMENT	05/2014	04/2014	✓			
N/A	N/A	NCTCOG	11636	M&O - RTC SUSTAINABLE DEVELOPMENT PROGRAM	SPECIAL STUDIES	10/2011	10/2015	✓			
0918-00-229	0918-00-229	NCTCOG	20267	M&O - SAFETY ASSURANCE REVIEWS (SAR) AT VARIOUS LOCATIONS	SAFETY	08/2012	05/2012	✓			
0918-00-208	0918-00-208	NCTCOG	11631	M&O - TOLLROADS USER SURVEY	ALTERNATIVE FUELS	09/2014	06/2016			>	
N/A	N/A	NCTCOG	11890	M&O - TRANSPORTATION DEPT VEHICLE	SPECIAL STUDIES	09/2007	10/2016				
0918-00-197	0918-00-197	NCTCOG	20255	METROPOLITAN PLANNING ORGANIZATION (MPO) PLANNING SUPPORT AND ASSISTANCE FOR SURFACE TRANSPORTATION PROJECTS	SPECIAL STUDIES	08/2016	08/2015	✓			
0918-24-174	0918-24-174	NCTCOG	20088	OUTER LOOP FROM DENTON COUNTY LINE TO ROCKWALL COUNTY LINE	SPECIAL STUDIES	08/2009	08/2009	✓			

ORIGINAL CSJ	REVISED CSJ	AGENCY	TIP CODE	PROJECT LOCATION	PROJECT TYPE	ORIGINAL LET DATE	REVISED LET DATE	LET	COMPLETED	DELAYED	CANCELLED
0918-47-084	0918-47-084	NCTCOG	11918	REGIONAL JOB OPPORTUNITY PILOT PROGRAM	SPECIAL STUDIES	08/2014	05/2014	✓			
0918-00-214	0918-00-177	NCTCOG	11612	REGIONAL TRIP REDUCTION PROGRAM, VANPOOL PROGRAM, BIKE/PEDESTRIAN, AND SUSTAINABLE DEVELOPMENT INITIATIVES	TRAVEL DEMAND MANAGEMENT	07/2015	07/2016			✓	
0918-47-091	0918-47-091	NCTCOG	11926	SIDEWALK/LANDSCAPING CONSTRUCTION PILOT PROJECT	SPECIAL STUDIES	08/2014	12/2016			✓	
0918-00-174	0918-00-193	NCTCOG	20200	SUSTAINABILITY FOR TRANSIT	SPECIAL STUDIES	04/2011	08/2015	✓		✓	
0918-00-159	0918-00-239	NCTCOG	11622	TRAVEL SURVEY	SPECIAL STUDIES	09/2011	09/2014	✓		<	✓
0000-18-004	0000-18-004	NCTCOG	11979.1	VA - REGIONAL AIR QUALITY INITIATIVES (EASTERN SUBREGION)	SPECIAL STUDIES	09/2014	N/A				✓
0000-18-013	0918-00-253	NCTCOG	11976	VA - TRAFFIC SIGNAL PROGRESSION AND MINOR EQUIPMENT UPGRADES; OFF- SYSTEM (EASTERN SUBREGION)	ITS	01/2015	12/2014	✓			
N/A	N/A	NTTA	84135	DALLAS NORTH TOLLWAY FROM PRESIDENT GEORGE BUSH TURNPIKE TO SAM RAYBURN TOLLWAY	ADDITION OF LANES	03/2015	07/2015	✓		✓	
0000-18-037	0000-18-037	NTTA	83212	DNT FROM US 380 TO FM 428	NEW ROADWAY	03/2017	03/2017				✓
0000-18-036	0000-18-036	NTTA	83197	PGBT FROM DNT TO US 75	ADDITION OF LANES	09/2016	09/2016				
3559-01-004	3559-01-004	NTTA	54068	SH 170 FROM TARRANT COUNTY LINE TO SH 114 INTERCHANGE	NEW ROADWAY	09/2016	01/2020			✓	
0918-45-862	0918-45-862	NTTA	11538	TRINITY PARKWAY FROM IH 35/SH 183 SPLIT TO SH 310/US 175	NEW ROADWAY	01/2009	01/2009	✓			
0918-24-144	0918-24-144	PLANO	11850	15TH STREET FROM AVENUE G TO CHISHOLM TRAIL AT 15TH STREET	BIKE/PEDESTRIAN, INTERSECTION IMPROVEMENT	06/2014	09/2014	✓		✓	

ORIGINAL CSJ	REVISED CSJ	AGENCY	TIP CODE	PROJECT LOCATION	PROJECT TYPE	ORIGINAL LET DATE	REVISED LET DATE	LET	COMPLETED	DELAYED	CANCELLED
0918-24-127	0918-24-127	PLANO	11110	CS ON SPRING CREEK PARKWAY AT COIT ROAD	INTERSECTION IMPROVEMENT	04/2016	07/2017			✓	
0918-24-143	0918-24-143	PLANO	11796	CS ON WINDHAVEN PKWY FROM 220 FEET WEST OF GENTLE WAY TO SPRING CREEK PARKWAY	ADDITION OF LANES	07/2014	04/2015	\		✓	
0918-24-153	0918-24-153	PLANO	20061	INDEPENDENCE PARKWAY FROM 15TH STREET TO PARKER ROAD	INTERSECTION IMPROVEMENT	04/2014	10/2014	•	✓	✓	
0918-24-154	0918-24-154	PLANO	20060	LEGACY DRIVE FROM INDEPENDENCE PARKWAY TO K AVENUE	INTERSECTION IMPROVEMENT	09/2014	03/2016			✓	
0918-24-155	0918-24-155	PLANO	20059	PARK BOULEVARD FROM COIT ROAD TO JUPITER ROAD	INTERSECTION IMPROVEMENT	11/2012	10/2016			✓	
0918-24-156	0918-24-156	PLANO	20058	PARKER ROAD AT COIT ROAD AND ALMA ROAD	INTERSECTION IMPROVEMENT	05/2012	07/2016			✓	
0918-24-099	0918-24-099	PLANO	11318.1	PLANO TRANSIT VILLAGE; FROM 12TH TO SH 190/BUSH TURNPIKE	BIKE/PEDESTRIAN	08/2013	01/2017			✓	
0091-05-057	0091-05-057	PLANO	20057	SH 289 AT HEADQUARTERS ROAD, HEDGCOXE ROAD, SPRING CREEK PARKWAY, PARKER RD AND TENNYSON PKWY	INTERSECTION IMPROVEMENT	08/2013	11/2013	\		✓	
0091-05-053	0091-05-053	PLANO	11461	SH 289 AT INTERSECTION OF PLANO PARKWAY	INTERSECTION IMPROVEMENT	09/2015	09/2016			✓	
0918-24-157	0918-24-157	PLANO	20050	SPRING CREEK PARKWAY AT INDEPENDENCE PARKWAY AND CUSTER ROAD	INTERSECTION IMPROVEMENT	03/2013	03/2013	•	✓		
0918-24-190	0918-24-190	PRINCETON	20281	US 380 AT SECOND STREET	INTERSECTION IMPROVEMENT	09/2013	09/2013				
N/A	N/A	RICHARDSON	11120	BELT LINE RD FROM US 75 TO TEXAS AVENUE/INTERURBAN	INTERSECTION IMPROVEMENT	06/2013	06/2013		✓		
0000-18-034	0000-18-034	RICHARDSON	83148	CAMPBELL RD AT JUPITER RD	INTERSECTION IMPROVEMENT	06/2017					✓

ORIGINAL CSJ	REVISED CSJ	AGENCY	TIP CODE	PROJECT LOCATION	PROJECT TYPE	ORIGINAL LET DATE		LET	COMPLETED	DELAYED	CANCELLED
0918-47-056	0918-47-056	RICHARDSON	20258	CENTRAL TRAIL ARAPAHO FROM DART ARAPAHO LRT STATION PLATFORM TO BUCKINGHAM ROAD	BIKE/PEDESTRIAN	08/2013	08/2013	✓			
0918-47-074	0918-47-074	RICHARDSON	11794.2	CS ON CAMPBELL RD FROM COLLINS TO US 75	INTERSECTION IMPROVEMENT	06/2014	10/2017			✓	
0918-47-077	0918-48-077	RICHARDSON	11116	CS ON DUCK CREEK TRAIL, FROM PLANO RD TO CAMPBELL/US 75 IN RICHARDSON	BIKE/PEDESTRIAN	04/2017	10/2017			✓	
0918-24-187	0918-24-187	RICHARDSON	20283	EAST INFOCOM FROM PLANO ROAD TO WYNDHAM	NEW ROADWAY	08/2013	08/2013	✓			
0918-24-193	0918-24-193	RICHARDSON	20272	INFOCOM FROM US 75 TO PLANO ROAD/DART RAIL LINE	NEW ROADWAY	08/2013	08/2013	✓			
0918-24-168	0918-24-168	RICHARDSON	20068	RENNER ROAD AT ALMA DRIVE, SH 190, & JUPITER, AND JUPITER AT SH 190	INTERSECTION IMPROVEMENT	12/2013	08/2013	✓			
0918-24-189	0918-24-189	RICHARDSON	20276	ROUTH CREEK PARKWAY FROM RENNER TO INFOCOM	NEW ROADWAY	08/2014	08/2013	✓			
0000-18-011	0000-18-011	RICHARDSON	11847	SIDEWALKS TO DART RAIL STATIONS - W/IN 1/2 MILE RADIUS OF DART SPRING VALLEY STATION, ARAPAHO STATION, & GALATYN PARK STATION	BIKE/PEDESTRIAN	10/2015	01/2016	✓		✓	
0918-24-167	0918-24-167	RICHARDSON	20051	US 75 AT RENNER ROAD FROM US 75 ALONG PRAIRIE CREEK TO DART BUSH TURNPIKE STATION	BIKE/PEDESTRIAN	02/2010	02/2010	✓			
0000-18-042	0000-18-042	ROCKWALL	83274	IH 30 AT SH 205	INTERSECTION IMPROVEMENT	01/2015	04/2016			✓	
0000-18-043	0000-18-043	ROCKWALL	83275	IH 30 FROM HORIZON TO FM 740	INTERSECTION IMPROVEMENT	01/2016	01/2017			✓	
1015-01-024	1015-01-024	ROCKWALL CO	83221	FM 549 FROM SH 205 TO SH 276	ADDITION OF LANES	09/2010	09/2010	✓			
1016-01-023	1016-01-023	ROCKWALL CO	53051	FM 551 FROM IH 30 TO SH 66	INTERSECTION IMPROVEMENT	08/2035	08/2035				

ORIGINAL CSJ	REVISED CSJ	AGENCY	TIP CODE	PROJECT LOCATION	PROJECT TYPE	ORIGINAL LET DATE	REVISED LET DATE	LET	COMPLETED	DELAYED	CANCELLED
1017-01-015	1017-01-015	ROCKWALL CO	55006	FM 552 FROM SH 205 TO SH 66	ADDITION OF LANES	09/2010	06/2016			✓	
0009-12-074	0009-12-074	ROCKWALL CO	11714	IH 30 AT ERBY CAMPBELL BLVD	INTERCHANGE	01/2012	05/2013	✓		✓	
0000-18-033	0000-18-033	ROWLETT	83144	CHAHA RD FROM ROWLETT RD TO KIRBY RD	ADDITION OF LANES	09/2017	09/2017				
N/A	N/A	ROWLETT	11353	DOWNTOWN MIXED-USE DEVELOPMENT BOUNDED BY SH 66 ON THE NORTH, PRESIDENT GEORGE BUSH TURNPIKE TO THE EAST, MAIN STREET TO THE SOUTH, AND ROWLETT ROAD TO THE WEST	BIKE/PEDESTRIAN	03/2013	03/2013	✓			
N/A	N/A	ROWLETT	83030	HICKOX RD FROM TOLER RD TO MERRITT RD	ADDITION OF LANES	01/2018	01/2018				
0751-01-046	0751-01-046	TERRELL	83257	FM 148 FROM SOUTH OF US 80 TO SP 557	ADDITION OF LANES	04/2016	11/2016				
0751-01-044	0751-01-044	TERRELL	53134	FM 148 FROM SP 557 TO IH 20	ADDITION OF LANES	11/2013	11/2013	✓			
0095-14-020	0095-14-020	TERRELL	53185	IH 20 FROM FM 148 TO SP 557	NEW ROADWAY	05/2012	05/2014	✓			
0495-01-056	0495-01-056	TERRELL	53138.1	SP 557 AT CR 305	INTERCHANGE, NEW ROADWAY	01/2013	01/2013	✓			
0495-01-064	0495-01-064	TERRELL	53138.2	SP 557 AT LAS LOMAS PARKWAY (CR 305)	INTERCHANGE	01/2015	01/2020				
0495-01-065	0495-01-065	TERRELL	83262	SP 557 AT LAS LOMAS PARKWAY (CR 305)	ADDITION OF LANES	01/2016	01/2020				
0495-01-066	0495-01-066	TERRELL	83224	SP 557 FROM FM 148 TO IH 20	NEW ROADWAY	05/2015	01/2020				
0495-01-060	0495-01-060	TERRELL	83256	SP 557 FROM LAS LOMAS PARKWAY (CR 305) TO FM 148	NEW ROADWAY	09/2014	03/2015	✓		✓	

ORIGINAL CSJ	REVISED CSJ	AGENCY	TIP CODE	PROJECT LOCATION	PROJECT TYPE	ORIGINAL LET DATE		LET	COMPLETED	DELAYED	CANCELLED
0918-11-085	0918-11-085	TERRELL	11941.2	TERRELL PEDESTRIAN IMPROVEMENTS ALONG SH 34 FROM COLLEGE ST TO ROSE ST AND TO ALONG W. GROVE ST FROM BOWSER ST TO ROCKWALL STREET	BIKE/PEDESTRIAN	06/2015	02/2016			✓	
0918-46-249	0918-46-249	THE COLONY	20119	MEMORIAL DRIVE FROM MORNING STAR TO STANDRIDGE DRIVE	TRAFFIC SIGNAL IMPROVEMENT	09/2010	07/2011	✓		✓	
0918-46-257	0918-46-257	THE COLONY	11725	MEMORIAL DRIVE FROM NAVAHO LANE TO SPRING CREEK PARKWAY AT SH 121	NEW ROADWAY, GRADE SEPARATION	01/2013	09/2012	►			
0918-46-247	0918-46-247	THE COLONY	20102	NORTH COLONY BOULEVARD FROM CURRY DRIVE (0.1 MILE WEST OF MAIN STREET) TO PAIGE ROAD	ADDITION OF LANES	12/2010	10/2010	>			
0918-46-248	0918-46-248	THE COLONY	20101	PLANO PARKWAY FROM SH 121 TO 0.4 MILES SOUTH OF WINDHAVEN PARKWAY	ADDITION OF LANES	12/2010	04/2012	►			
0364-03-095	0364-03-095	THE COLONY	55007	SH 121 AT SOUTH COLONY BLVD	GRADE SEPARATION	05/2013	06/2013	►		✓	
0918-22-151	0918-22-151	TXDOT-DALLAS	11914	CS - HAMPTON ROAD AT RED OAK CREEK	NEW ROADWAY	08/2015	06/2016				
0918-45-368	0918-45-368	TXDOT-DALLAS	660	CS ON MONTFORT DRIVE, PETERSON LANE TO ALPHA ROAD	ADDITION OF LANES	04/2010	04/2010	>			
0918-45-381	0918-45-381	TXDOT-DALLAS	665.2	CS ON PARK LANE FROM US 75 TO GREENVILLE AVE	ADDITION OF LANES	04/2016	07/2018			✓	
0918-45-374	0918-45-374	TXDOT-DALLAS	684	CS ON VALLEY VIEW/WALNUT FROM WEST OF GREENVILLE AVE TO EAST OF AUDELIA RD	INTERSECTION IMPROVEMENT	04/2017	07/2018				
0918-45-864	0918-45-864	TXDOT-DALLAS	11005	CS ON WHITLOCK RD, FROM IH 35E TO OLD DENTON RD	INTERSECTION IMPROVEMENT	07/2014	07/2015	►			
1311-01-035	1311-01-035	TXDOT-DALLAS	20017	FM 1171 FROM IH 35W TO US 377 (SECTION 3)	ADDITION OF LANES	02/2012	03/2013			✓	
1311-01-034	1311-01-034	TXDOT-DALLAS	20016	FM 1171 FROM WEST OF US 377 TO WEST OF SHILOH ROAD (SECTION 2)	ADDITION OF LANES	03/2013		►			

ORIGINAL CSJ	REVISED CSJ	AGENCY	TIP CODE	PROJECT LOCATION	PROJECT TYPE	ORIGINAL LET DATE	REVISED LET DATE	LET	COMPLETED	DELAYED	CANCELLED
1311-01-906	1311-01-053	TXDOT-DALLAS	20293	FM 1171 ON CORPS OF ENGINEERS PROPERTY NEAR WHITE'S BRANCH	SPECIAL STUDIES	01/2015	05/2015	✓			
1047-03-063	1047-03-063	TXDOT-DALLAS	20037	FM 1382 FROM NEW CLARK TO WEST OF STRAUS ROAD	ADDITION OF LANES	11/2013	11/2013				
0718-01-065	0718-01-064	TXDOT-DALLAS	20121	FM 156 FROM SH 114 TO 12TH STREET	ADDITION OF LANES	08/2015	11/2015				
2054-02-017	2054-02-015	TXDOT-DALLAS	20216	FM 2181 FROM LILLIAN MILLER IN DENTON TO WEST OF FM 2499 (BARREL STRAP RD)	ADDITION OF LANES	03/2017	03/2017				
2681-01-012	2681-01-012	TXDOT-DALLAS	20025	FM 2499 FROM FM 2181 NORTH TO IH 35E	NEW ROADWAY	01/2006	07/2014	✓			
2679-03-015	2679-03-015	TXDOT-DALLAS	55038	FM 2514 FROM EAST OF LAVON PARKWAY TO NORTH OF DRAIN DRIVE	ADDITION OF LANES	01/2019	05/2014				
2679-03-011	2679-03-010	TXDOT-DALLAS	53073	FM 2514 FROM FM 1378 TO EAST OF LAVON PKWY	NEW ROADWAY	09/2014	03/2015				
2679-02-009	2679-02-008	TXDOT-DALLAS	20083	FM 2514 FROM FM 2551 TO WEST OF FM 1378	ADDITION OF LANES	08/2013	08/2013	•			
2679-03-016	2679-03-016	TXDOT-DALLAS	55037	FM 2514 FROM NORTH OF DRAIN DRIVE TO BROWN STREET	ADDITION OF LANES	01/2019	09/2016				
2679-02-011	2679-02-011	TXDOT-DALLAS	55039	FM 2514 FROM WEST OF FM 1378 TO FM 1378	ADDITION OF LANES	08/2013	05/2015				
2056-01-042	2056-01-042	TXDOT-DALLAS	83209	FM 2551 FROM FM 2514 TO FM 2170 SOUTH	ADDITION OF LANES	04/2013	01/2017				
2056-01-045	2056-01-045	TXDOT-DALLAS	20035	FM 2551/MURPHY ROAD FROM FM 544 TO FM 2514	ADDITION OF LANES	06/2011	06/2011	✓			
3392-01-008	3392-01-008	TXDOT-DALLAS	11719	FM 2786/STACY ROAD FROM SH 5 TO EAST OF ANGEL PARKWAY	ADDITION OF LANES	12/2014	12/2014	✓			

ORIGINAL CSJ	REVISED CSJ	AGENCY	TIP CODE	PROJECT LOCATION	PROJECT TYPE	ORIGINAL LET DATE	REVISED LET DATE	LET	COMPLETED	DELAYED	CANCELLED
3148-01-006	3148-01-006	TXDOT-DALLAS	11724	FM 3097 FROM FM 740 TO EAST OF TUBBS ROAD	ADDITION OF LANES	07/2014	07/2014	✓			
1494-03-001	1494-03-001	TXDOT-DALLAS	54036	FM 3486 FROM FM 986 TO SH 34	NEW ROADWAY	08/2035	04/2016				
0135-12-025	0135-12-025	TXDOT-DALLAS	20008	FM 3537 FROM SH 289 TO FM 2478	ADDITION OF LANES	06/2011	06/2011	✓			
1015-01-023	1015-01-023	TXDOT-DALLAS	83222	FM 3549 FROM IH 30 TO NORTH OF SH 66	ADDITION OF LANES	09/2010	07/2017			✓	
1785-01-028	1785-01-028	TXDOT-DALLAS	20023	FM 407 FROM FM 1830 TO WEST OF LANTANA TRAIL	ADDITION OF LANES	07/2011	07/2011	✓			
1950-01-026	1950-01-026	TXDOT-DALLAS	20005	FM 407 FROM WEST OF CHINN CHAPEL TO WEST OF BRIARHILL BOULEVARD	ADDITION OF LANES	01/2010	01/2010	✓			
1950-01-032	1950-01-032	TXDOT-DALLAS	20024	FM 407 FROM WEST OF LANTANA TRAIL TO WEST OF CHINN CHAPEL ROAD	ADDITION OF LANES	07/2011	07/2011	✓			
1567-02-027	1567-02-027	TXDOT-DALLAS	20001	FM 423 FROM 0.8 MILES SOUTH OF FM 2934 TO STEWARTS CREEK ROAD	ADDITION OF LANES	08/2009	08/2009	✓			
1567-02-032	1567-02-032	TXDOT-DALLAS	20004.2	FM 423 FROM SH 121 TO STEWARTS CREEK	ADDITION OF LANES	09/2011	05/2014	✓		✓	
1567-02-020	1567-02-020	TXDOT-DALLAS	20004.1	FM 423 FROM SH 121 TO STEWARTS CREEK ROAD	ADDITION OF LANES	08/2009	09/2011	✓		✓	
1315-02-010	1315-02-009	TXDOT-DALLAS	28003	FM 423 FROM US 380 TO 0.8 MILES SOUTH OF FM 2934	ADDITION OF LANES	09/2013	09/2013	✓			
0816-04-044	0816-04-044	TXDOT-DALLAS	20032	FM 455 FROM US 75 NB FRONTAGE ROAD TO SH 5	ADDITION OF LANES	03/2013	03/2013	✓			
0816-02-072	0816-02-072	TXDOT-DALLAS	83255	FM 455 FROM WEST OF FM 2540 TO EAST OF MARION RD	ADDITION OF LANES	06/2020	06/2020				

ORIGINAL CSJ	REVISED CSJ	AGENCY	TIP CODE	PROJECT LOCATION	PROJECT TYPE	ORIGINAL LET DATE		LET	COMPLETED	DELAYED	CANCELLED
0619-05-037	0619-05-037	TXDOT-DALLAS	11720.2	FM 544 FROM 0.17 MILES WEST OF JOSEY LANE TO PARKER/DOZIER ROAD	ADDITION OF LANES	06/2014	09/2014	✓		✓	
0619-05-034	0619-05-034	TXDOT-DALLAS	20109	FM 544 FROM FM 2281 (DENTON DRIVE) TO 0.17 MILES WEST OF JOSEY LANE	ADDITION OF LANES	06/2014	09/2014	✓		✓	
1013-01-031	1013-01-026	TXDOT-DALLAS	20275	FM 546 FROM SH 5 TO EAST OF COUNTRY LANE/AIRPORT ROAD	NEW ROADWAY	05/2016	05/2016				
0009-12-078	0009-12-078	TXDOT-DALLAS	52538	FM 551 AT IH 30	ADDITION OF LANES	07/2013	07/2013	✓			
1051-01-038	1051-01-038	TXDOT-DALLAS	83223	FM 664 FROM US 287 IN WAXAHACHIE TO IH 45 IN FERRIS	SPECIAL STUDIES	08/2035	06/2013	✓			
1051-01-037	1051-01-037	TXDOT-DALLAS	11751	FM 664 ON OVILLA RD/FM 664 FROM WESTMORELAND RD TO IH 35E	ADDITION OF LANES	06/2016	02/2017			<	
1567-01-021	1567-01-021	TXDOT-DALLAS	51192	FM 720 AT HARTS BRANCH	BRIDGE	07/2010	07/2010	✓			
1567-01-022	1567-01-022	TXDOT-DALLAS	52540	FM 720 AT LITTLE ELM CREEK BRANCH OF LAKE	REHABILITATION	07/2010	07/2010	✓			
1567-01-029	1567-01-029	TXDOT-DALLAS	11531	FM 720 FROM 0.2 MILES WEST OF GARZA LANE (WEST OF LEWISVILLE) TO 0.1 MILES WEST OF FM 423	ADDITION OF LANES	01/2012	01/2012	✓			
1567-01-025	1567-01-025	TXDOT-DALLAS	20178.1	FM 720 FROM ELDORADO PARKWAY (FM 720) TO SOUTH OF MARTOP STREET	ADDITION OF LANES	01/2014	01/2014	✓			
1567-01-037	1567-01-037	TXDOT-DALLAS	20178.2	FM 720 FROM SOUTH OF MARTOP STREET TO US 380	ADDITION OF LANES	01/2016	09/2017			✓	
1014-03-049	1014-03-049	TXDOT-DALLAS	54032	FM 740 FROM FM 1140 NORTH TO FM 549/FM 550	ADDITION OF LANES	08/2013	08/2013	✓			
1091-04-023	1091-04-023	TXDOT-DALLAS	55003	FM 740 FROM FM 1140 SOUTH IN HEATH TO FM 549/FM 550 INTERSECTION	ADDITION OF LANES	08/2013	01/2013	✓			

ORIGINAL CSJ	REVISED CSJ	AGENCY	TIP CODE	PROJECT LOCATION	PROJECT TYPE	ORIGINAL LET DATE	REVISED LET DATE	LET	COMPLETED	DELAYED	CANCELLED
0918-45-821	0918-45-821	TXDOT-DALLAS	11792	GALATYN PKWY EXTENSION FROM US 75 TO PALISADES BLVD	INTERSECTION IMPROVEMENT	09/2011	09/2011	✓			
0196-02-123	0196-02-123	TXDOT-DALLAS	11798.9	HIKE AND BIKE TRAILS AT LEWISVILLE LAKE FROM GARDEN RIDGE TO HIGHLAND VILLAGE ROAD	BIKE/PEDESTRIAN	04/2012	05/2016			✓	
0918-47-939	2374-01-175	TXDOT-DALLAS	20263	HOV 2 AND 3+ SUBSIDY FOR IH 635 (LBJ)	HOV	08/2019	08/2019				
2374-03-074	2374-03-074	TXDOT-DALLAS	20066	IH 20 AT BONNIE VIEW RD	INTERSECTION IMPROVEMENT	09/2016	05/2018			✓	
2374-03-057	2374-03-057	TXDOT-DALLAS	51268	IH 20 AT IH 45 RAMP FROM EB IH 20 NB IH 45	BOTTLENECK REMOVAL	08/2011	08/2011	✓			
2374-04-049	2374-04-049	TXDOT-DALLAS	20212	IH 20 FROM CARRIER PARKWAY TO FM 1382 (BELT LINE ROAD)	NEW ROADWAY	08/2016	07/2016				
2374-03-076	2374-03-076	TXDOT-DALLAS	11766.2	IH 20 FROM IH 35E TO IH 45	ITS	09/2013	09/2013	✓			
2374-03-080	2374-03-080	TXDOT-DALLAS	11971	IH 20 FROM IH 45 TO IH 635	ITS	04/2015	08/2014	✓			
2374-04-060	2374-04-060	TXDOT-DALLAS	11265	IH 20 FROM NORTH MAIN STREET TO CAMP WISDOM ROAD	NEW ROADWAY	05/2004	08/2018			✓	
2374-04-076	2374-04-076	TXDOT-DALLAS	55031	IH 20 FROM SH 161/LAKERIDGE PARKWAY TO EAST OF CARRIER PARKWAY	NEW ROADWAY	01/2021	12/2016				
2374-03-077	2374-03-077	TXDOT-DALLAS	54041	IH 20 FROM WEST OF HAYMARKET RD TO WEST OF US 175	NEW ROADWAY	12/2014	06/2015	✓		✓	
1068-04-099	1068-04-099	TXDOT-DALLAS	54127	IH 30 AT BECKLEY AVE, TRINITY RIVER, AND AT RIVERFRONT BOULEVARD	ADDITION OF LANES	03/2013	03/2013	✓			
0009-12-072	0009-12-072	TXDOT-DALLAS	52229	IH 30 AT FM 3549	INTERCHANGE	01/1990	02/2016	✓		✓	

ORIGINAL CSJ	REVISED CSJ	AGENCY	TIP CODE	PROJECT LOCATION	PROJECT TYPE	ORIGINAL LET DATE	REVISED LET DATE	LET	COMPLETED	DELAYED	CANCELLED
1068-02-135	1068-02-135	TXDOT-DALLAS	53127	IH 30 FROM 0.5 MILES WEST OF FIELDER RD TO DALLAS/TARRANT COUNTY LINE	HOV	12/2012	12/2012	✓			
1068-04-122	1068-04-122	TXDOT-DALLAS	52520	IH 30 FROM BELT LINE RD TO MACARTHUR BLVD	NEW ROADWAY	01/2025	12/2015	✓			
1068-04-142	1068-04-142	TXDOT-DALLAS	11529	IH 30 FROM BELT LINE RD TO N.E. 15TH STREET	PARK & RIDE/RAIL STATION	12/2010	12/2010	✓	✓		
1068-04-142	1068-04-142	TXDOT-DALLAS	11577	IH 30 FROM BELT LINE RD TO NE 15TH ST	ADDITION OF LANES	12/2010	12/2010	✓			
0009-11-234	0009-11-234	TXDOT-DALLAS	55049	IH 30 FROM BELT LINE RD TO ROCKWALL COUNTY LINE	SPECIAL STUDIES	08/2014	08/2014	✓			
1068-04-163	1068-04-156	TXDOT-DALLAS	83211	IH 30 FROM COCKRELL HILL RD TO WESTMORELAND	NEW ROADWAY	10/2010	07/2014	✓		✓	
1068-04-154	1068-04-154	TXDOT-DALLAS	20259	IH 30 FROM COCKRELL HILL ROAD TO WESTMORELAND	NEW ROADWAY	07/2014	07/2014	✓			
0009-12-210	0009-12-210	TXDOT-DALLAS	55048	IH 30 FROM DALLAS COUNTY LINE TO SH 205	SPECIAL STUDIES	08/2014	08/2014	✓			
1068-04-116	1068-04-116	TXDOT-DALLAS	52564	IH 30 FROM EAST OF SYLVAN AVE TO IH 35E	ADDITION OF LANES	03/2013	03/2013	✓			
0009-11-226	0009-11-226	TXDOT-DALLAS	20265	IH 30 FROM IH 35E INTERCHANGE TO WEST OF IH 45 INTERCHANGE	INTERCHANGE	03/2013	03/2013	✓			
0009-11-227	0009-11-227	TXDOT-DALLAS	11968	IH 30 FROM IH 635 TO CHAHA RD	ITS	08/2014	08/2014	✓			
1068-04-149	1068-04-149	TXDOT-DALLAS	54033	IH 30 FROM NW 7TH STREET TO BELT LINE ROAD	NEW ROADWAY	08/2035	08/2019				
1068-04-148	1068-04-148	TXDOT-DALLAS	20227	IH 30 FROM NW 7TH TO BELT LINE ROAD	NEW ROADWAY	09/2014	01/2016	✓		✓	

ORIGINAL CSJ	REVISED CSJ	AGENCY	TIP CODE	PROJECT LOCATION	PROJECT TYPE	ORIGINAL LET DATE		LET	COMPLETED	DELAYED	CANCELLED
1068-04-162	1068-04-162	TXDOT-DALLAS	83260	IH 30 FROM RIVERFRONT BOULEVARD TO BECKLEY AVE	BIKE/PEDESTRIAN	01/2014	01/2014	✓			
1068-04-119	1068-04-119	TXDOT-DALLAS	52527	IH 30 FROM SH 161 TO NW 7TH STREET	NEW ROADWAY	08/2035	08/2019				
1068-04-147	1068-04-147	TXDOT-DALLAS	20195	IH 30 FROM TARRANT/DALLAS C/L TO SYLVAN AVE	HOV	12/2012	12/2012	✓			
1068-04-145	1068-04-145	TXDOT-DALLAS	20211	IH 30 FRONTAGE ROADS FROM BELT LINE ROAD TO MACARTHUR BLVD	NEW ROADWAY	12/2010	12/2010	✓			
0092-14-080	0092-14-080	TXDOT-DALLAS	20266	IH 345 FROM IH 30 NORTHBOUND AND SOUTHBOUND TO SP 366 OVER IH 30, US 75, AND DART RR	REHABILITATION	01/2011	09/2015	✓		✓	
0195-03-085	0195-03-085	TXDOT-DALLAS	11966	IH 35 FROM IH 35E TO US 77 NORTH OF DENTON	ITS	08/2014	08/2014	✓			
0195-03-071	0195-03-071	TXDOT-DALLAS	11798.5	IH 35 FROM IH 35W TO US 380	ADDITION OF LANES	08/2013	08/2013	✓			
0195-02-070	0195-02-070	TXDOT-DALLAS	11967	IH 35 FROM US 77 TO COOKE COUNTY LINE	ITS	08/2014	08/2014	✓			
0196-03-240	0196-03-240	TXDOT-DALLAS	20006	IH 35E AT BELT LINE ROAD	GRADE SEPARATION	05/2013	08/2013	✓		✓	
0196-02-120	0196-02-120	TXDOT-DALLAS	54103	IH 35E AT FM 407 INTERCHANGE	ADDITION OF LANES, INTERCHANGE	08/2013	08/2013	✓			
0196-03-205	0196-03-205	TXDOT-DALLAS	55000	IH 35E AT IH 30	INTERCHANGE	03/2013	03/2013	✓			
0442-02-118	0442-02-118	TXDOT-DALLAS	54126	IH 35E AT TRINITY RIVER NORTHBOUND AND SOUTHBOUND APPROACHES REPLACE BRIDGE OVER TRINITY RIVER	ADDITION OF LANES	03/2013	03/2013	✓			
0196-02-109	0196-02-068	TXDOT-DALLAS	11798	IH 35E FROM DALLAS COUNTY LINE TO NORTH OF CORPORATE DRIVE	ADDITION OF LANES	08/2013	08/2013	✓			

ORIGINAL CSJ	REVISED CSJ	AGENCY	TIP CODE	PROJECT LOCATION	PROJECT TYPE	ORIGINAL LET DATE	REVISED LET DATE	LET	COMPLETED	DELAYED	CANCELLED
0196-01-056	0196-01-056	TXDOT-DALLAS	11798.7	IH 35E FROM FM 2181 SOUTH OF CORINTH TO SL 288	ADDITION OF LANES	08/2013	08/2013	✓			
0442-02-132	0442-02-132	TXDOT-DALLAS	54024	IH 35E FROM FROM NORTH AND SOUTH OF TRINITY RIVER TO EIGHT STREET	ADDITION OF LANES	03/2013	03/2013	✓			
0196-03-199	0196-03-199	TXDOT-DALLAS	55061	IH 35E FROM IH 30 TO NORTH OF OAK LAWN AVE	ADDITION OF LANES	02/2025	01/2035			✓	
0196-03-138	0196-03-138	TXDOT-DALLAS	53123	IH 35E FROM IH 635 TO PGBT	ADDITION OF LANES	08/2013	08/2013	✓			
0196-03-223	0196-03-223	TXDOT-DALLAS	52201	IH 35E FROM LOMBARDY LANE TO SPUR 482 (STOREY RD)	NEW ROADWAY, BOTTLENECK REMOVAL	02/2020	02/2020				
0196-01-099	0196-01-074	TXDOT-DALLAS	11798.8	IH 35E FROM LOOP 288 (SOUTH OF DENTON) TO US 77	ADDITION OF LANES	08/2013	08/2013	✓			
0196-01-097	0196-01-097	TXDOT-DALLAS	11798.4	IH 35E FROM NORTH END OF LAKE LEWISVILLE BRIDGE TO FM 2181 SOUTH IN CORINTH	ADDITION OF LANES	08/2013	08/2013	✓			
0196-02-114	0196-02-114	TXDOT-DALLAS	11798.1	IH 35E FROM NORTH OF CORPORATE DRIVE TO SOUTH OF GARDEN RIDGE BLVD	ADDITION OF LANES	08/2013	08/2013	✓			
0196-03-266	0196-03-266	TXDOT-DALLAS	55062	IH 35E FROM NORTH OF OAK LAWN AVE TO SH 183	ADDITION OF LANES	02/2025	01/2035			<	
0196-03-245	0196-03-245	TXDOT-DALLAS	11798.2	IH 35E FROM NORTH OF PGBT TO DENTON/DALLAS COUNTY LINE	ADDITION OF LANES	08/2013	08/2013	✓			
0196-03-137	0196-03-137	TXDOT-DALLAS	52565	IH 35E FROM SL 12 TO IH 635	ноу	08/2009	08/2009	✓			
0196-02-073	0196-02-073	TXDOT-DALLAS	11798.3	IH 35E FROM SOUTH OF GARDEN RIDGE BLVD TO NORTH END OF THE LAKE LEWISVILLE BRIDGE	ADDITION OF LANES	08/2013	08/2013	✓			
0442-02-088	0442-02-088	TXDOT-DALLAS	54008	IH 35E FROM US 67 TO IH 30	ADDITION OF LANES	08/2035	07/2017				

ORIGINAL CSJ	REVISED CSJ	AGENCY	TIP CODE	PROJECT LOCATION	PROJECT TYPE	ORIGINAL LET DATE	REVISED LET DATE	LET	COMPLETED	DELAYED	CANCELLED
0195-03-050	0195-03-050	TXDOT-DALLAS	11798.6	IH 35E FROM US 77 SOUTH OF DENTON TO IH 35W	ADDITION OF LANES	08/2013	08/2013	✓			
0048-04-079	0048-04-079	TXDOT-DALLAS	51422	IH 35E FROM US 77 SOUTH OF WAXAHACHIE TO US 77 NORTH OF WAXAHACHIE	ADDITION OF LANES	08/2035	08/2015	✓			
0196-03-180	0196-03-180	TXDOT-DALLAS	20208	IH 35E/DICKERSON PARKWAY FROM SANDY LAKE ROAD/WHITLOCK LANE TO PGBT (SH 190)	ADDITION OF LANES	08/2013	08/2013	✓			
0081-13-041	0081-13-041	TXDOT-DALLAS	55036	IH 35W FROM EAGLE PARKWAY TO SH 114	NEW ROADWAY	01/2017	09/2015	✓			
0092-14-081	0092-14-081	TXDOT-DALLAS	11266	IH 45 FROM PROPOSED US 175 TO PROPOSED SM WRIGHT PARKWAY	ADDITION OF LANES	08/2014	08/2014	✓			✓
2374-01-171	2374-01-171	TXDOT-DALLAS	54111	IH 635 AT SKILLMAN/AUDELIA INTERCHANGE	INTERCHANGE	08/2035	02/2018				
2374-02-124	2374-02-124	TXDOT-DALLAS	11067	IH 635 FROM EAST OF CENTERVILLE TO NORTHWEST HIGHWAY	NEW ROADWAY	09/2009	09/2009	✓			
2374-01-052	2374-01-032	TXDOT-DALLAS	11508.2	IH 635 FROM EAST OF LUNA ROAD (BNSF RR) TO WEBB CHAPEL ROAD	INTERCHANGE	08/2009	08/2009	✓			
2374-07-066	2374-07-066	TXDOT-DALLAS	55046	IH 635 FROM EAST OF SH 121 (TARRANT COUNTY LINE) TO WEST OF IH 35E	ITS	04/2015	04/2015	✓			
2374-02-136	2374-02-136	TXDOT-DALLAS	11972	IH 635 FROM IH 20 TO IH 30	ITS	04/2015	08/2014	✓			
2374-02-140	2374-02-140	TXDOT-DALLAS	55051	IH 635 FROM KCS RR TO IH 20	SPECIAL STUDIES	08/2014	08/2014	✓			
2374-02-142	2374-02-142	TXDOT-DALLAS	55059	IH 635 FROM KCS RR TO WEST OF IH 30	SAFETY	10/2014	02/2015	✓		✓	
2374-01-137	2374-01-137	TXDOT-DALLAS	55060	IH 635 FROM MILLER ROAD TO WEST OF KCS RR (WEST OF SH 78)	ADDITION OF LANES	01/2021	01/2017				

ORIGINAL CSJ	REVISED CSJ	AGENCY	TIP CODE	PROJECT LOCATION	PROJECT TYPE	ORIGINAL LET DATE	REVISED LET DATE	LET	COMPLETED	DELAYED	CANCELLED
2374-07-063	2374-07-063	TXDOT-DALLAS	54047	IH 635 FROM ROYAL LANE TO WEST OF BELT LINE RD	NEW ROADWAY	01/2017	01/2018			✓	
2374-02-126	2374-02-126	TXDOT-DALLAS	53053	IH 635 FROM SOUTH OF GROSS RD TO US 80	NEW ROADWAY	05/2014	07/2016			✓	
2374-01-174	2374-01-174	TXDOT-DALLAS	55050	IH 635 FROM US 75 TO KCS RR	SPECIAL STUDIES	08/2014	08/2014	✓	✓		
2374-01-172	2374-01-172	TXDOT-DALLAS	55047	IH 635 FROM W. OF IH 35E TO IH 35E	ITS	04/2015	04/2015	✓			
2374-01-150	2374-01-068	TXDOT-DALLAS	11508.1	IH 635 FROM WEBB CHAPEL TO WEST OF US 75 (MERIT DRIVE)	HOV	04/2013	08/2009	✓	✓		
2374-01-176	2374-01-176	TXDOT-DALLAS	55058	IH 635 FROM WEST OF US 75 TO KCS RR	SAFETY	10/2014	02/2015	✓		✓	
0918-47-018	0918-47-018	TXDOT-DALLAS	20214	JEFFERSON VIADUCT FROM 8TH ST/IH 35E TO YOUNG ST	SPECIAL STUDIES	06/2013	08/2015			✓	
0918-45-747	0918-45-747	TXDOT-DALLAS	11074.1	LAKERIDGE PKWY, S OF GREAT SW PKWY TO IH 20 EB FRTG ROAD	ADDITION OF LANES	11/2010	11/2010	✓			
0353-05-084	0353-05-084	TXDOT-DALLAS	51242	LP 12 FROM LAWTHER TO EAST OF GOFORTH DR	ADDITION OF LANES	08/2008	08/2008	✓			
0092-05-049	0092-05-049	TXDOT-DALLAS	11632	M&O - IH 45 TRUCK LANE RESTRICTIONS EXPANSION	ALTERNATIVE FUELS	04/2013	04/2013	✓	✓		
0918-47-071	0918-47-071	TXDOT-DALLAS	11585	ON BROADWAY/MAIN FROM BELTLINE/BROADWAY TO BROADWAY NORTH OF CROSBY	BIKE/PEDESTRIAN	01/2014	08/2016			✓	
0918-45-844	0918-45-844	TXDOT-DALLAS	11887	ON PLEASANT RUN RD FROM EAST OF SUNRISE RD TO WEST OF IH 45	ADDITION OF LANES	12/2012	12/2012	✓			
0091-05-059	0091-05-059	TXDOT-DALLAS	20055	PRESTON ROAD/SH 289 AT PGBT	INTERSECTION IMPROVEMENT	06/2016	07/2018			✓	

ORIGINAL CSJ	REVISED CSJ	AGENCY	TIP CODE	PROJECT LOCATION	PROJECT TYPE	ORIGINAL LET DATE	REVISED LET DATE	LET	COMPLETED	DELAYED	CANCELLED
0918-00-223	0918-00-223	TXDOT-DALLAS	11618	REGIONAL MOBILITY ASSISTANCE PATROL (DALLAS DISTRICT)	ITS	12/2012	03/2017	✓		✓	
0918-00-234	0918-00-234	TXDOT-DALLAS	20260	REGIONAL SAFETY WRONG WAY DRIVING PROGRAM	SPECIAL STUDIES	01/2014	01/2014				
0353-02-063	0353-02-063	TXDOT-DALLAS	20015	SH 114 AT FM 156	INTERCHANGE	01/2001	02/2015			✓	
0353-02-053	0353-02-053	TXDOT-DALLAS	51060	SH 114 AT UP RAILROAD UNDERPASS IN ROANOKE DOT NO 795 342V	GRADE SEPARATION	05/2015	01/2018			✓	
0353-02-072	0353-02-072	TXDOT-DALLAS	53195	SH 114 FROM EAST OF FM 156 TO WEST OF IH 35W	NEW ROADWAY	08/2035	08/2035				
0353-02-062	0353-02-062	TXDOT-DALLAS	20222	SH 114 FROM EAST OF FM 156 TO WEST OF IH 35W	ADDITION OF LANES	10/2010	10/2010		✓		
0353-04-907	0353-04-907	TXDOT-DALLAS	11951	SH 114 FROM EAST OF INTERNATIONAL PARKWAY TO SP 348	ADDITION OF LANES	02/2030	02/2030				
0353-04-056	0353-04-056	TXDOT-DALLAS	53105	SH 114 FROM EAST OF INTERNATIONAL PARKWAY TO SP 348	HOV	08/2014	01/2015			✓	
0353-06-054	0353-06-054	TXDOT-DALLAS	52562	SH 114 FROM EAST OF ROCHELLE BLVD TO SH 183	HOV	08/2014	01/2015			✓	
0353-06-906	0353-06-906	TXDOT-DALLAS	52569	SH 114 FROM EAST OF ROCHELLE BLVD TO SH 183	HOV	02/2030	08/2035			✓	
0353-06-025	0353-06-025	TXDOT-DALLAS	11928	SH 114 FROM SP 348 TO EAST OF ROCHELLE	HOV	08/2014	01/2015				
0353-06-905	0353-06-905	TXDOT-DALLAS	11950	SH 114 FROM SP 348 TO EAST OF ROCHELLE BLVD	ADDITION OF LANES	02/2030	02/2030				
0353-02-029	0353-02-029	TXDOT-DALLAS	20221	SH 114 FROM WEST OF COUNTY LINE ROAD TO WEST OF FM 156	ADDITION OF LANES	06/2012	06/2012				

ORIGINAL CSJ	REVISED CSJ	AGENCY	TIP CODE	PROJECT LOCATION	PROJECT TYPE	ORIGINAL LET DATE		LET	COMPLETED	DELAYED	CANCELLED
0353-04-097	0353-04-097	TXDOT-DALLAS	55055	SH 114 FROM WEST OF FREEPORT (TARRANT COUNTY LINE) TO SH 183	SPECIAL STUDIES	08/2014	08/2014	✓			
3547-04-001	3547-04-001	TXDOT-DALLAS	54059	SH 121 FROM BUSINESS 121H TO DENTON COUNTY LINE	ADDITION OF LANES	07/2013	07/2013	✓			
3547-03-004	3547-03-004	TXDOT-DALLAS	54051	SH 121 FROM DALLAS COUNTY LINE TO NORTH OF 121 BYPASS	ADDITION OF LANES	07/2013	07/2013	✓			
0549-03-021	0549-03-021	TXDOT-DALLAS	20076	SH 121 FROM NORTH OF FM 455 TO CR 635 (FANNIN COUNTY LINE)	ADDITION OF LANES	07/2009	07/2009	✓			
0549-03-018	0549-03-018	TXDOT-DALLAS	20176.1	SH 121 FROM SH 5 TO COLLIN COUNTY OUTER LOOP (1.65 MILES WEST OF FM 455)	ADDITION OF LANES	11/2013	11/2013	✓			
0364-01-137	0364-01-137	TXDOT-DALLAS	52310	SH 121 FROM SOUTH OF FM 2499 TO TARRANT/DALLAS COUNTY LINE	ADDITION OF LANES	07/2013	07/2013	✓			
0549-03-024	0549-03-024	TXDOT-DALLAS	54134	SH 121 FROM SOUTH OF FM 455 TO NORTH OF FM 455	ADDITION OF LANES	02/2024	01/2035			✓	
0364-02-017	0364-02-017	TXDOT-DALLAS	11239	SH 121 FROM TARRANT COUNTY LINE TO BUSINESS 121H	ADDITION OF LANES	07/2013	07/2013	✓			
2964-01-022	2964-01-022	TXDOT-DALLAS	54064	SH 161 FROM SOUTH OF CONFLANS RD TO NORTH OF SH 114	BOTTLENECK REMOVAL	01/2014	01/2014	✓			
2964-01-048	2964-01-048	TXDOT-DALLAS	54069	SH 161 FROM SOUTH OF SH 183 TO NORTH OF BELT LINE ROAD	ADDITION OF LANES	01/2035	01/2025				
0094-03-116	0094-03-116	TXDOT-DALLAS	54118	SH 183 FROM 0.66 MILES WEST OF LP 12 TO 1.0 MILE EAST OF LOOP 12	ADDITION OF LANES	06/2014	01/2015	✓			
0094-03-976	0094-03-976	TXDOT-DALLAS	54129	SH 183 FROM 0.66 MILES WEST OF SL 12 TO 1 MILE EAST OF SL 12	ADDITION OF LANES, HOV	08/2030	01/2035			✓	
0094-07-015	0094-07-015	TXDOT-DALLAS	53193	SH 183 FROM 1.0 MILE EAST OF LOOP 12 TO WEST END OF ELM FORK TRINITY RIVER BRIDGE	ADDITION OF LANES	08/2014	01/2015	✓			

ORIGINAL CSJ	REVISED CSJ	AGENCY	TIP CODE	PROJECT LOCATION	PROJECT TYPE	ORIGINAL LET DATE	REVISED LET DATE	LET	COMPLETED	DELAYED	CANCELLED
0094-07-938	0094-07-938	TXDOT-DALLAS	53198	SH 183 FROM 1.0 MILE EAST OF SL 12 TO WEST END OF ELM FORK TRINITY RIVER BRIDGE	ADDITION OF LANES	08/2030	08/2035			✓	
0094-07-020	0094-07-020	TXDOT-DALLAS	54066	SH 183 FROM WEST END OF ELM FORK TRINITY RIVER BRIDGE TO EMPIRE CENTRAL DR	ADDITION OF LANES	08/2014	01/2015			>	
0094-07-939	0094-07-939	TXDOT-DALLAS	54072	SH 183 FROM WEST END OF ELM FORK TRINITY RIVER BRIDGE TO IH 35E WITH A 1600' OPERATIONAL TRANSITION	ADDITION OF LANES	08/2030	01/2035			>	
0094-03-975	0094-03-975	TXDOT-DALLAS	55032	SH 183 FROM WEST OF SH 161 TO 0.66 MILES WEST OF SL 12	ADDITION OF LANES	08/2030	01/2035			>	
0094-03-065	0094-03-065	TXDOT-DALLAS	20210	SH 183 FROM WEST OF SH 161 TO 0.66 MILES WEST OF SL 12	ADDITION OF LANES	08/2014	01/2015			>	
2964-06-011	2964-06-011	TXDOT-DALLAS	54015	SH 190 FROM IH 30 TO US 80	NEW ROADWAY	01/2035	01/2035				
2964-06-012	2964-06-012	TXDOT-DALLAS	54070	SH 190 FROM US 80 TO IH 20	NEW ROADWAY	01/2035	01/2035				
0000-18-045	0522-01-023	TXDOT-DALLAS	83277	SH 243 AT FM 2515 AND FM 2727	INTERSECTION IMPROVEMENT	01/2015	09/2016			✓	
1290-04-011	1290-04-011	TXDOT-DALLAS	54035	SH 276 FROM FM 548 TO 0.5 MILES WEST OF COUNTY ROAD 2472	ADDITION OF LANES	09/2014	08/2016				
1290-03-016	1290-03-016	TXDOT-DALLAS	51255	SH 276 FROM FM 549 TO FM 551	ADDITION OF LANES	08/2023	08/2035				
1290-03-020	1290-03-020	TXDOT-DALLAS	52524	SH 276 FROM FM 551 TO FM 548	ADDITION OF LANES	08/2023	08/2035				
1290-02-017	1290-02-017	TXDOT-DALLAS	2998	SH 276 FROM SH 205 TO FM 549	ADDITION OF LANES	06/2014	05/2018			✓	
0091-03-021	0091-03-021	TXDOT-DALLAS	20179	SH 289 FROM FM 455 TO NORTH BUSINESS 289C, NORTH OF CELINA	ADDITION OF LANES	06/2012	06/2012				

ORIGINAL CSJ	REVISED CSJ	AGENCY	TIP CODE	PROJECT LOCATION	PROJECT TYPE	ORIGINAL LET DATE	REVISED LET DATE	LET	COMPLETED	DELAYED	CANCELLED
0091-03-022	0091-03-022	TXDOT-DALLAS	54023	SH 289 FROM N BUS 289C, NORTH OF CELINA TO N CR 60/CR 107 (GRAYSON C/L)	ADDITION OF LANES	02/2035	08/2035				
0091-04-055	0091-04-055	TXDOT-DALLAS	20203	SH 289 FROM NORTH OF FM 1461/BS 289D TO FM 455 IN CELINA	ADDITION OF LANES	07/2011	07/2011		✓		
0091-04-050	0091-04-050	TXDOT-DALLAS	20202	SH 289 FROM US 380 INTERCHANGE TO NORTH OF FM 1641/BS 289D	ADDITION OF LANES	07/2011	07/2011				
0091-06-049	0091-06-049	TXDOT-DALLAS	11033	SH 289 ON SH 289 (PRESTON) AT ROYAL	INTERSECTION IMPROVEMENT	05/2013	05/2013				
0173-04-025	0173-04-025	TXDOT-DALLAS	53137	SH 34 FROM HIGH STREET TO AIRPORT ROAD	NEW ROADWAY	03/2011	03/2011		✓		
0173-04-026	0173-04-026	TXDOT-DALLAS	54058	SH 34 FROM SH 243 (MULBERRY ST) IN KAUFMAN TO FM 2578/SH 34 INTERS. IN TERRELL	NEW ROADWAY	01/2035	01/2035				
0173-03-015	0173-03-015	TXDOT-DALLAS	54016	SH 34 FROM US 175 TO SH 243 (MULBERRY ST)	NEW ROADWAY	03/2014	03/2014				
0430-01-057	0430-01-057	TXDOT-DALLAS	35000	SH 352 FROM NORTH OF KEARNEY STREET TO US 80 EB FRONTAGE ROAD	INTERSECTION IMPROVEMENT	08/2014	01/2017				
0047-09-027	0047-09-027	TXDOT-DALLAS	51017	SH 5 AT DGNO RAILROAD UNDERPASS RAILROAD DOT NO. 763 390W	REHABILITATION	07/2012	07/2012		✓		
0047-04-022	0047-04-022	TXDOT-DALLAS	20085	SH 5 FROM SH 121 TO CR 375	ADDITION OF LANES	07/2009	07/2009				
0009-05-012	0009-05-012	TXDOT-DALLAS	54132	SH 66 FROM EAST OF ERBY CAMPBELL TO FM 1777	ADDITION OF LANES	02/2025	09/2012	✓			
0009-04-064	0009-04-064	TXDOT-DALLAS	54131	SH 66 FROM FM 3549 TO EAST OF ERBY CAMPBELL	ADDITION OF LANES	02/2025	09/2012	✓			
0009-04-060	0009-04-060	TXDOT-DALLAS	53081	SH 66 FROM SH 205 (ROCKWALL SQUARE) TO FM 3549	ADDITION OF LANES	09/2012	09/2012	✓			

ORIGINAL CSJ	REVISED CSJ	AGENCY	TIP CODE	PROJECT LOCATION	PROJECT TYPE	ORIGINAL LET DATE	REVISED LET DATE	LET	COMPLETED	DELAYED	CANCELLED
0281-01-030	0281-01-030	TXDOT-DALLAS	20014	SH 78 FROM BUS 78 TO FM 6	ADDITION OF LANES	04/2012	04/2012	✓			
0009-02-040	0009-02-040	TXDOT-DALLAS	2810	SH 78 FROM IH 635 TO FOREST LANE	TRAFFIC SIGNAL IMPROVEMENT	09/2016	11/2017				
0281-02-063	0281-02-063	TXDOT-DALLAS	20022	SH 78 FROM SH 205 TO BUS 78	ADDITION OF LANES	04/2012	04/2012	►			
0281-02-064	0281-02-039	TXDOT-DALLAS	20036	SH 78 FROM SPRING CREEK PARKWAY TO SH 205	ADDITION OF LANES	04/2012	06/2012	►			
0009-02-045	0009-02-045	TXDOT-DALLAS	2814	SH 78 ON GARLAND RD FROM SOUTH OF TRANQUILLA TO SP 244 (NORTHWEST HIGHWAY)	INTERSECTION IMPROVEMENT	02/2015	02/2015	✓			
0581-02-124	0581-02-124	TXDOT-DALLAS	11527	SL 12 AT SH 183	INTERCHANGE	05/2020	05/2035			✓	
0581-02-137	0581-02-137	TXDOT-DALLAS	11965	SL 12 FROM SH 183 TO SL 12	ITS	08/2014	08/2014	✓			
0581-02-911	0581-02-911	TXDOT-DALLAS	54128	SL 12 FROM SOUTH OF SH 183 TO IH 35E	ADDITION OF LANES	02/2030	01/2035				
0581-02-128	0581-02-128	TXDOT-DALLAS	53048	SL 12 FROM SOUTH OF SH 183 TO IH 35E	HOV	08/2014	01/2015	>			
0581-02-077	0581-02-077	TXDOT-DALLAS	11930	SL 12 FROM SP 408 TO SOUTH OF SH 183	ADDITION OF LANES	08/2030	08/2030				
0353-05-082	0353-05-082	TXDOT-DALLAS	53018	SL 12 FROM WEST OF HARRY HINES TO WEST OF MIDWAY	INTERSECTION IMPROVEMENT	09/2015	05/2015	►			
0353-05-088	0353-05-088	TXDOT-DALLAS	53019	SL 12 FROM WEST OF MIDWAY TO US 75	INTERSECTION IMPROVEMENT	08/2015	08/2014	►			
0196-06-028	0196-06-028	TXDOT-DALLAS	2310.2	SL 354 ON HARRY HINES/SL 354; MANANA DRIVE TO NORTH OF ROYAL LANE	BIKE/PEDESTRIAN	07/2014	07/2014				

ORIGINAL CSJ	REVISED CSJ	AGENCY	TIP CODE	PROJECT LOCATION	PROJECT TYPE	ORIGINAL LET DATE	LET DATE	LET	COMPLETED	DELAYED	CANCELLED
2964-10-005	2964-10-005	TXDOT-DALLAS	54119	SL 9 (SOUTHEAST CORRIDOR) FROM IH 35E TO IH 45	NEW ROADWAY	09/2013	11/2020			✓	
2964-10-002	2964-10-002	TXDOT-DALLAS	53087	SL 9 FROM IH 20 TO US 67 (WEST OF MIDLOTHIAN)	NEW ROADWAY	02/2027	02/2027				
0353-05-090	0353-05-090	TXDOT-DALLAS	535	SP 244 ON NORTHWEST HIGHWAY (SPUR 244) AT JUPITER	INTERSECTION IMPROVEMENT	05/2017	05/2017				
0353-05-089	0353-05-089	TXDOT-DALLAS	537	SP 244 ON NORTHWEST HIGHWAY (SPUR 244) AT PLANO RD	INTERSECTION IMPROVEMENT	05/2017	05/2017				
0353-04-069	0353-04-069	TXDOT-DALLAS	51240	SP 348 - ON LUNA RD AT NORTHWEST HWY IN DALLAS	GRADE SEPARATION	08/2035	08/2035				
0353-04-068	0353-04-068	TXDOT-DALLAS	54054	SP 348 FROM SH 114 TO W OF LUNA RD (NEAR ELM FORK TRIN R)	ADDITION OF LANES	08/2035	08/2035				
0581-02-138	0581-02-138	TXDOT-DALLAS	11964	SP 348 FROM SL 12 TO IH 35E	ITS	08/2014	08/2014	✓			
0094-03-060	0094-03-060	TXDOT-DALLAS	53003	SS 482 AT SH 114 & SH 183	INTERCHANGE	05/2020	08/2035			✓	
3392-01-009	3392-01-009	TXDOT-DALLAS	20082	STACY ROAD/FM 2786 FROM EAST OF ANGEL PARKWAY TO FM 1378	ADDITION OF LANES	12/2014	12/2014	✓			
0918-45-669	0918-45-669	TXDOT-DALLAS	20190	SYLVAN AVENUE AT TRINITY RIVER	INTERCHANGE	07/2011	07/2011	✓	✓		
0918-45-121	0918-45-121	TXDOT-DALLAS	20180	TRINITY PARKWAY FROM IH 35E/SH 183 SPLIT TO SH 310/US 175	NEW ROADWAY	01/2020	01/2020				
0197-02-108	0197-02-108	TXDOT-DALLAS	20209.1	US 175 CONNECTOR (ON SM WRIGHT PKWY PHASE 1/FORMERLY TRINITY PKWY PHASE 1/US 175) FROM IH 45 TO EAST OF BEXAR ST	INTERCHANGE, NEW ROADWAY	08/2014	09/2014	✓		✓	
0197-02-105	0197-02-105	TXDOT-DALLAS	11963	US 175 FROM BEXAR STREET TO IH 20	ITS	08/2014	08/2014	✓			

ORIGINAL CSJ	REVISED CSJ	AGENCY	TIP CODE	PROJECT LOCATION	PROJECT TYPE	ORIGINAL LET DATE	REVISED LET DATE	LET	COMPLETED	DELAYED	CANCELLED
0197-03-054	0197-03-054	TXDOT-DALLAS	51460	US 175 FROM FM 148 TO CR 4106 IN CRANDALL	NEW ROADWAY	01/2035	07/2009	✓			
0197-02-107	0197-02-107	TXDOT-DALLAS	11900	US 175 FROM SH 310 AND SM WRIGHT TO IH 20	ADDITION OF LANES	08/2035	08/2035				
0197-02-117	0197-02-117	TXDOT-DALLAS	55052	US 175 FROM SH 310 TO IH 20	SPECIAL STUDIES	08/2014	08/2014	✓			
0092-01-052	0092-01-052	TXDOT-DALLAS	20062	US 175 ON SM WRIGHT PHASE 2 (EXISTING SM WRIGHT RECONSTRUCTION) FROM US 175/ SH 310 TO IH 45	RECONSTRUCTION	01/2015	01/2018			✓	
0172-08-050	0172-08-050	TXDOT-DALLAS	11721	US 287 FROM BUS US 287 TO SH 34	ADDITION OF LANES	07/2009	10/2009	✓		<	
0172-08-053	0172-08-053	TXDOT-DALLAS	53082	US 287 FROM SH 34 TO IH 45	ADDITION OF LANES	09/2014	08/2016			✓	
0081-04-035	0081-04-035	TXDOT-DALLAS	20215	US 377 AT UNION PACIFIC RAILROAD OVERPASS (0.4 MILES SOUTH OF IH 35E)	GRADE SEPARATION	07/2005	02/2017			✓	
0081-03-048	0081-03-048	TXDOT-DALLAS	20120	US 377 FROM HENRIETTA CREEK ROAD TO SH 114 (SECTION 5)	ADDITION OF LANES	04/2014	12/2017			✓	
0081-04-036	0081-04-025	TXDOT-DALLAS	20118	US 377 FROM IH 35E TO SOUTH OF FM 1830	ADDITION OF LANES	02/2017	02/2017				
0081-03-049	0081-03-049	TXDOT-DALLAS	20123	US 377 FROM SH 114 TO SOUTH OF FM 1171	ADDITION OF LANES	01/2019	01/2021			✓	
0135-02-050	0135-02-050	TXDOT-DALLAS	20264	US 380 FROM CR 72 (COIT ROAD) TO FM 2478 (CUSTER ROAD)	ADDITION OF LANES	09/2011	06/2014	✓		✓	
0135-02-047	0135-02-044	TXDOT-DALLAS	20012	US 380 FROM CR 73 (LOVERS LANE) TO COIT ROAD (CR 72/CR 74)	ADDITION OF LANES	04/2014	06/2014	✓			
0135-02-051	0135-02-049	TXDOT-DALLAS	54113	US 380 FROM EAST OF SH 289 TO CR 73 (LOVERS LANE)	ADDITION OF LANES	05/2013	11/2014	✓		✓	


ORIGINAL CSJ	REVISED CSJ	AGENCY	TIP CODE	PROJECT LOCATION	PROJECT TYPE	ORIGINAL LET DATE		LET	COMPLETED	DELAYED	CANCELLED
0134-09-063	0134-09-063	TXDOT-DALLAS	51227	US 380 FROM IH 35 TO WEST OF FM 156	ADDITION OF LANES	07/2012	07/2012	✓			
0135-10-050	0135-10-050	TXDOT-DALLAS	20096	US 380 FROM US 377 TO CR 26 (COLLIN COUNTY LINE)	INTERSECTION IMPROVEMENT	08/2035	03/2018				
0134-09-034	0134-09-053	TXDOT-DALLAS	11225	US 380 FROM WEST OF BONNIE BRAE TO US 377/US 77	ADDITION OF LANES	09/2011	11/2012	✓			
0135-11-018	0135-11-018	TXDOT-DALLAS	20013	US 380 FROM WEST OF CR 26 (DENTON COUNTY LINE) TO EAST OF SH 289	ADDITION OF LANES	06/2007	11/2014	✓		✓	
0135-05-025	0135-05-025	TXDOT-DALLAS	20206	US 380 FROM WEST OF CR 608 TO EAST OF FLOYD ROAD	ADDITION OF LANES	07/2011	07/2011	✓			
0261-01-041	0261-01-041	TXDOT-DALLAS	55014	US 67 AT LAKE RIDGE PARKWAY	GRADE SEPARATION	02/2009	02/2009	✓			
0260-02-038	0260-02-041	TXDOT-DALLAS	52455	US 67 AT RAILPORT PARKWAY	INTERCHANGE	02/2011	02/2011	✓			
0261-02-074	0261-02-074	TXDOT-DALLAS	54086.1	US 67 FROM BELT LINE ROAD TO NEAR WHEATLAND RD	ADDITION OF LANES	09/2015	12/2016			✓	
0261-02-044	0261-02-044	TXDOT-DALLAS	55040	US 67 FROM FM 1382 TO SOUTH OF IH 20	ADDITION OF LANES	12/2016	06/2016				
0261-03-064	0261-03-064	TXDOT-DALLAS	54086.2	US 67 FROM NEAR WHEATLAND ROAD TO IH 20	ADDITION OF LANES	09/2015	12/2016				
0261-01-037	0261-01-037	TXDOT-DALLAS	53111	US 67 FROM OVERLOOK DRIVE TO EIGHTH ST	NEW ROADWAY	06/2012	06/2012	✓			
0261-03-030	0261-03-030	TXDOT-DALLAS	54085	US 67 FROM SOUTH OF IH 20 TO IH 35E	ADDITION OF LANES	08/2035	07/2017				
0047-14-075	0047-14-074	TXDOT-DALLAS	20288	US 75 AT FM 455 INTERCHANGE	INTERCHANGE	09/2014	12/2015	✓		✓	

ORIGINAL CSJ	REVISED CSJ	AGENCY	TIP CODE	PROJECT LOCATION	PROJECT TYPE	ORIGINAL LET DATE	REVISED LET DATE	LET	COMPLETED	DELAYED	CANCELLED
0047-06-155	0047-06-155	TXDOT-DALLAS	55054	US 75 FROM DALLAS COUNTY LINE TO SAM RAYBURN TOLLWAY	SPECIAL STUDIES	08/2014	08/2014	✓			
0047-06-145	0047-06-145	TXDOT-DALLAS	20201	US 75 FROM DALLAS COUNTY LINE TO SH 121/SPUR 399	SPECIAL STUDIES	08/2021	08/2021				
0047-06-945	0047-06-156	TXDOT-DALLAS	55056	US 75 FROM DALLAS COUNTY LINE TO SOUTH OF MCDERMOTT DRIVE	SAFETY	10/2014	10/2014				✓
0047-07-224	0047-07-224	TXDOT-DALLAS	55053	US 75 FROM IH 635 TO COLLIN COUNTY LINE	SPECIAL STUDIES	08/2014	08/2014	✓			
0047-07-923	0047-07-225	TXDOT-DALLAS	55057	US 75 FROM IH 635 TO COLLIN COUNTY LINE	SAFETY	10/2014	10/2014				✓
0047-14-053	0047-14-053	TXDOT-DALLAS	20084	US 75 FROM NORTH OF FM 455 INTERCHANGE TO CR 375 (GRAYSON COUNTY LINE)	ADDITION OF LANES	09/2017	09/2017				
0047-14-069	0047-14-069	TXDOT-DALLAS	20198	US 75 FROM NORTH OF MELISSA ROAD TO SOUTH OF FM 455 INTERCHANGE	ADDITION OF LANES	05/2015	12/2015	✓		✓	
0047-06-133	0047-06-133	TXDOT-DALLAS	11716	US 75 FROM PRESIDENT GEORGE BUSH TURNPIKE (PGBT) TO PARK BOULEVARD EXIT RAMP	INTERCHANGE	05/2015	11/2015	►		✓	
0047-14-067	0047-14-067	TXDOT-DALLAS	53114	US 75 FROM SOUTH OF BLOOMDALE TO TELEPHONE ROAD (CR 275)	ADDITION OF LANES	12/2011	12/2011	>			
0047-06-139	0047-06-139	TXDOT-DALLAS	20019	US 75 FROM SPRING CREEK PARKWAY TO SH 121 SOUTH (SAM RAYBURN TOLLWAY)	ADDITION OF LANES	12/2013	12/2013	►			
0047-06-108	0047-06-108	TXDOT-DALLAS	20020	US 75 FROM SPUR 399 (SH 121 SOUTH) TO WILSON CREEK	ADDITION OF LANES	03/2011	03/2011	►			
0047-14-068	0047-14-068	TXDOT-DALLAS	20197	US 75 FROM TELEPHONE ROAD (CR 275) TO NORTH OF MELISSA ROAD	ADDITION OF LANES	08/2012	08/2012				
0047-14-046	0047-14-046	TXDOT-DALLAS	20031	US 75 FROM WILSON CREEK TO SOUTH OF US 380	ADDITION OF LANES	03/2011	03/2011				

ORIGINAL CSJ	REVISED CSJ	AGENCY	TIP CODE		PROJECT TYPE	ORIGINAL LET DATE	REVISED LET DATE	LET	COMPLETED	DELAYED	CANCELLED
0047-06-147	0047-06-147	TXDOT-DALLAS	11465.2	US 75 FRONTAGE RDS IN RICHARDSON FROM DALLAS CO LINE TO PGBT	INTERSECTION IMPROVEMENT	06/2014	06/2014	✓			
0047-07-206	0047-07-206	TXDOT-DALLAS	11465.1	US 75 FRONTAGE RDS IN RICHARDSON FROM NORTH OF MIDPARK TO COLLIN CO LINE	INTERSECTION IMPROVEMENT	06/2014	06/2014	✓			
0047-07-219	0047-07-219	TXDOT-DALLAS	20217	US 75 HOV ACCESS RAMPS STUDY FROM IH 635 TO DALLAS/COLLIN COUNTY LINE	SPECIAL STUDIES	01/2035	08/2021				
0048-03-055	0048-03-055	TXDOT-DALLAS	51220	US 77 FROM SOUTH OF FM 66 TO NORTH OF MCMILLAN STREET	ADDITION OF LANES	06/2035	01/2018				
0095-04-064	0095-04-064	TXDOT-DALLAS	53168	US 80 AT PROPOSED FORNEY PARKWAY	NEW ROADWAY	01/2012	01/2012	✓	✓		
0000-18-047	0095-03-087	TXDOT-DALLAS	83279	US 80 FROM FM 460 TO FM 740	BOTTLENECK REMOVAL	01/2015	07/2016			✓	
0095-10-052	0095-10-052	TXDOT-DALLAS	11969	US 80 FROM IH 30 TO TOWN EAST BLVD	ITS	08/2014	08/2015	✓		✓	
0095-02-102	0095-02-102	TXDOT-DALLAS	54130	US 80 FROM IH 635 TO NORTH GALLOWAY AVENUE	BOTTLENECK REMOVAL	05/2015	07/2016			✓	
0095-02-113	0095-02-113	TXDOT-DALLAS	11970	US 80 FROM TOWN EAST BLVD TO IH 635	ITS	08/2014	08/2015	✓		✓	
0918-47-070	0918-47-070	TXDOT-DALLAS	11580	VA - BICYCLE CONNECTION LINK FOR CARROLLTON TRANSIT DISTRICT	BIKE/PEDESTRIAN	01/2014	08/2017			✓	
0918-45-534	0918-45-534	TXDOT-DALLAS	51464	VA - VARIOUS LOCATIONS - DEVELOPMENT AND INTEGRATION OF SOFTWARE FOR DALTRANS SYSTEM	ITS	02/2003	02/2003	✓			
0918-24-198	0918-24-198	WYLIE	20271	COUNTRY CLUB ROAD (FM 1378) FROM NORTH PARKER ROAD TO SOUTH PARKER ROAD	ADDITION OF LANES	08/2014	03/2015	✓		✓	

Chapter IV PROJECT IMPLEMENTATION/ PROGRESS FROM PREVIOUS YEARS


Roadway – Paris District



ORIGINAL CSJ	REVISED CSJ		TIP CODE	PROJECT LOCATION	PROJECT TYPE	ORIGINAL LET DATE	REVISED LET DATE	LET	COMPLETED	DELAYED	CANCELLED
0173-06-042	0173-06-042	TXDOT-PARIS	11923.2	SH 34 FROM 3.1 MILES NORTH OF FM 2101 TO CR 2312	ADDITION OF LANES	08/2016	08/2016				
0173-07-054	0173-07-054	TXDOT-PARIS	11923.1	SH 34 FROM IH 30 TO 3.1 MILES NORTH OF FM 2101	ADDITION OF LANES	08/2016	08/2016				
0901-22-103	2659-02-001	TXDOT-PARIS	54112	SS 1570 FROM SH 66 TO US 380	NEW ROADWAY	09/2015	08/2016			✓	
0203-02-041	0203-02-041	TXDOT-PARIS	54020	US 69 FROM 1.64 MI SOUTH OF BU 69D TO FM 513	NEW ROADWAY	08/2012	08/2011	✓	✓		

Chapter IV PROJECT IMPLEMENTATION/ PROGRESS FROM PREVIOUS YEARS

Transit – Fort Worth District



AGENCY	TIP CODE	PROJECT DESCRIPTION	WORK TYPE	GRANT FISCAL YEAR	FUNDING CATEGORY*
CITY OF ARLINGTON	12079.15	CAPITAL COST OF CONTRACTING	CAPITAL	2015	Section 5307
CITY OF ARLINGTON	12037.15	OPERATING ASSISTANCE - JARC	OPERATING	2015	Section 5307
CITY OF ARLINGTON	12036.15	BUS PREVENTIVE MAINTENANCE	CAPITAL	2015	Section 5307
CITY OF ARLINGTON	12153.15	PURCHASE REPLACEMENT VEHICLES	CAPITAL	2015	Section 5307
CITY OF ARLINGTON	12651.15	OPERATING ASSISTANCE	OPERATING	2015	Section 5310
CITY OF ARLINGTON	12079.16	CAPITAL COST OF CONTRACTING	CAPITAL	2016	Section 5307
CITY OF ARLINGTON	12037.16	OPERATING ASSISTANCE - JARC	OPERATING	2016	Section 5307
CITY OF ARLINGTON	12036.16	BUS PREVENTIVE MAINTENANCE	CAPITAL	2016	Section 5307
CITY OF ARLINGTON	12651.16	OPERATING ASSISTANCE	OPERATING	2016	Section 5310
CITY/COUNTY TRANSPORTATION	12628.14	PURCHASE REPLACEMENT VEHICLES	CAPITAL	2014	Section 5307
CITY/COUNTY TRANSPORTATION	12154.14	OPERATING ASSISTANCE	OPERATING	2014	Section 5307
CITY/COUNTY TRANSPORTATION	12722.14	ACQUISITION OF VEHICLE SIGNAGE	CAPITAL	2014	Section 5307
CITY/COUNTY TRANSPORTATION	12154.15	OPERATING ASSISTANCE	OPERATING	2015	Section 5307
CITY/COUNTY TRANSPORTATION	12750.15	PROJECT ADMINISTRATION	CAPITAL	2015	Section 5307
CITY/COUNTY TRANSPORTATION	12628.15	PURCHASE REPLACEMENT VEHICLES	CAPITAL	2015	Section 5307
CITY/COUNTY TRANSPORTATION	12748.15	ACQUISITION OF SOFTWARE	CAPITAL	2015	Section 5307
CITY/COUNTY TRANSPORTATION	12747.15	ACQUISITION OF HARDWARE	CAPITAL	2015	Section 5307
CITY/COUNTY TRANSPORTATION	12749.15	BUS PREVENTIVE MAINTENANCE	CAPITAL	2015	Section 5307
CITY/COUNTY TRANSPORTATION	12797.15	OPERATING ASSISTANCE	OPERATING	2015	Section 5310
CITY/COUNTY TRANSPORTATION	12782.16	PREVENTIVE MAINTENANCE	CAPITAL	2016	Section 5307
CITY/COUNTY TRANSPORTATION	12781.16	ACQUISITION OF SIGNAGE	CAPITAL	2016	Section 5307
CITY/COUNTY TRANSPORTATION	12750.16	PROJECT ADMINISTRATION	CAPITAL	2016	Section 5307

* Funding Categories are referenced by Section Number in listing, but are defined as:

5307 - Urbanized Area Formula Program

5309 - Fixed Guideway Capital Investment Grant Program

5310 - Enhanced Mobility of Seniors & Indviduals with Disabilities Program

5316 - Job Access and Reverse Commute Program

5317 - New Freedom Program

5337 - State of Good Repair Program

AGENCY	TIP CODE	PROJECT DESCRIPTION	WORK TYPE	GRANT FISCAL YEAR	FUNDING CATEGORY*
EASTER SEALS OF NORTH TEXAS	12794.15	MOBILITY MANAGEMENT	CAPITAL	2015	Section 5310
FORT WORTH TRANSPORTATION AUTHORITY	12731.14	OPERATING ASSISTANCE (JARC PROJECT)	OPERATING	2014	Section 5307
FORT WORTH TRANSPORTATION AUTHORITY	12034.14	BUS TRANSIT ENHANCEMENTS	CAPITAL	2014	Section 5307
FORT WORTH TRANSPORTATION AUTHORITY	12649.14	PURCHASE OF SERVICE	CAPITAL	2014	Section 5310
FORT WORTH TRANSPORTATION AUTHORITY	12728.14	PURCHASE REPLACEMENT VEHICLES	CAPITAL	2014	Section 5339
FORT WORTH TRANSPORTATION AUTHORITY	12732.15	ACQUISITION OF SURVEILLANCE/SECURITY EQUIPMENT	CAPITAL	2015	Section 5307
FORT WORTH TRANSPORTATION AUTHORITY	12390.15	PURCHASE REPLACEMENT VEHICLES	CAPITAL	2015	Section 5307
FORT WORTH TRANSPORTATION AUTHORITY	12549.15	ADA PARATRANSIT SERVICE	CAPITAL	2015	Section 5307
FORT WORTH TRANSPORTATION AUTHORITY	12731.15	OPERATING ASSISTANCE - JARC	OPERATING	2015	Section 5307
FORT WORTH TRANSPORTATION AUTHORITY	12033.15	SYSTEM PREVENTIVE MAINTENANCE	CAPITAL	2015	Section 5307
FORT WORTH TRANSPORTATION AUTHORITY	12034.15	ASSOCIATED TRANSIT IMPROVEMENTS	CAPITAL	2015	Section 5307
FORT WORTH TRANSPORTATION AUTHORITY	12649.15	PURCHASE OF SERVICE	CAPITAL	2015	Section 5310
FORT WORTH TRANSPORTATION AUTHORITY	12462.15	RAIL PREVENTIVE MAINTENANCE	CAPITAL	2015	Section 5337
FORT WORTH TRANSPORTATION AUTHORITY	12728.15	PURCHASE REPLACEMENT VEHICLES	CAPITAL	2015	Section 5339
FORT WORTH TRANSPORTATION AUTHORITY	12033.16	BUS PREVENTIVE MAINTENANCE	CAPITAL	2016	Section 5307
FORT WORTH TRANSPORTATION AUTHORITY	12034.16	ASSOCIATE TRANSIT IMPROVEMENTS	CAPITAL	2016	Section 5307
FORT WORTH TRANSPORTATION AUTHORITY	12033.16	SYSTEM PREVENTIVE MAINTENANCE	CAPITAL	2016	Section 5307
FORT WORTH TRANSPORTATION AUTHORITY	12549.16	ADA PARATRANSIT SERVICE	CAPITAL	2016	Section 5307
FORT WORTH TRANSPORTATION AUTHORITY	12731.16	OPERATING ASSISTANCE - JARC	OPERATING	2016	Section 5307
FORT WORTH TRANSPORTATION AUTHORITY	12390.16	PURCHASE REPLACEMENT VEHICLES	CAPITAL	2016	Section 5307
FORT WORTH TRANSPORTATION AUTHORITY	12732.16	ACQUISITION OF SURVEILLANCE/SECURITY EQUIPMENT	CAPITAL	2016	Section 5307
FORT WORTH TRANSPORTATION AUTHORITY	12649.16	PURCHASE OF SERVICE	CAPITAL	2016	Section 5310

* Funding Categories are referenced by Section Number in listing, but are defined as:

5307 - Urbanized Area Formula Program

5309 - Fixed Guideway Capital Investment Grant Program

5310 - Enhanced Mobility of Seniors & Indviduals with Disabilities Program

5316 - Job Access and Reverse Commute Program

5317 - New Freedom Program

5337 - State of Good Repair Program

AGENCY	TIP CODE	PROJECT DESCRIPTION	WORK TYPE	GRANT FISCAL YEAR	FUNDING CATEGORY*
FORT WORTH TRANSPORTATION AUTHORITY	12462.16	RAIL PREVENTIVE MAINTENANCE	CAPITAL	2016	Section 5337
FORT WORTH TRANSPORTATION AUTHORITY	12728.16	PURCHASE REPLACEMENT VEHICLES	CAPITAL	2016	Section 5339
HANDITRAN	12651.14	OPERATING ASSISTANCE	OPERATING	2014	Section 5310
NORTH CENTRAL TEXAS COUNCIL OF GOVERNMENTS	12206.14	PROJECT ADMINISTRATION (WESTERN SUBREGION)	CAPITAL	2014	Section 5307
NORTH CENTRAL TEXAS COUNCIL OF GOVERNMENTS	12678.14	PROGRAM ADMINISTRATION (WESTERN SUBREGION)	CAPITAL	2014	Section 5310
NORTH CENTRAL TEXAS COUNCIL OF GOVERNMENTS	12736.14	PURCHASE REPLACEMENT VEHICLES	CAPITAL	2014	Section 5339
NORTH CENTRAL TEXAS COUNCIL OF GOVERNMENTS	12705.14	PROJECT ADMINISTRATION (WESTERN SUBREGION)	CAPITAL	2014	Section 5339
NORTH CENTRAL TEXAS COUNCIL OF GOVERNMENTS	11982	VA - PURCHASE OF TRANSIT VEHICLES (BUSES) TO EXPAND SERVICE	BUS TRANSIT	2015	Cat 5, 3TDC (MPO)
NORTH CENTRAL TEXAS COUNCIL OF GOVERNMENTS	12206.15	PROJECT ADMINISTRATION	CAPITAL	2015	Section 5307
NORTH CENTRAL TEXAS COUNCIL OF GOVERNMENTS	12575.15	OPERATING ASSISTANCE	OPERATING	2015	Section 5307
NORTH CENTRAL TEXAS COUNCIL OF GOVERNMENTS	12678.15	PROGRAM ADMINISTRATION	CAPITAL	2015	Section 5310
NORTH CENTRAL TEXAS COUNCIL OF GOVERNMENTS	12736.15	PURCHASE REPLACEMENT VEHICLES	CAPITAL	2015	Section 5339
NORTH CENTRAL TEXAS COUNCIL OF GOVERNMENTS	12735.15	PROJECT ADMINISTRATION	CAPITAL	2015	Section 5339
NORTH CENTRAL TEXAS COUNCIL OF GOVERNMENTS	12575.16	OPERATING ASSISTANCE	OPERATING	2016	Section 5307
NORTH CENTRAL TEXAS COUNCIL OF GOVERNMENTS	12206.16	PROJECT ADMINISTRATION	CAPITAL	2016	Section 5307
NORTH CENTRAL TEXAS COUNCIL OF GOVERNMENTS	12783.16	PURCHASE EXPANSION VEHICLES	CAPITAL	2016	Section 5307
NORTH CENTRAL TEXAS COUNCIL OF GOVERNMENTS	12576.16	PURCHASE REPLACEMENT VEHICLES	CAPITAL	2016	Section 5307
NORTH CENTRAL TEXAS COUNCIL OF GOVERNMENTS	12678.16	PROGRAM ADMINISTRATION	CAPITAL	2016	Section 5310
NORTH CENTRAL TEXAS COUNCIL OF GOVERNMENTS	12796.16	PURCHASE EXPANSION VEHICLES	CAPITAL	2016	Section 5339
NORTH CENTRAL TEXAS COUNCIL OF GOVERNMENTS	12793.16	PROJECT ADMINISTRATION	CAPITAL	2016	Section 5339
NORTHEAST TRANSPORTATION SERVICES	12600.15	CAPITAL COST OF CONTRACTING	CAPITAL	2015	Section 5307
NORTHEAST TRANSPORTATION SERVICES	12600.16	CAPITAL COST OF CONTRACTING	CAPITAL	2016	Section 5307

* Funding Categories are referenced by Section Number in listing, but are defined as:

5307 - Urbanized Area Formula Program

5309 - Fixed Guideway Capital Investment Grant Program

5310 - Enhanced Mobility of Seniors & Indviduals with Disabilities Program

5316 - Job Access and Reverse Commute Program

5317 - New Freedom Program

5337 - State of Good Repair Program


AGENCY	CODE	PROJECT DESCRIPTION	WORK TYPE	GRANT FISCAL YEAR	FUNDING CATEGORY
NORTHEAST TRANSPORTATION SERVICES	12653.16	PURCHASE OF SERVICE	CAPITAL	2016	Section 5310
PUBLIC TRANSIT SERVICES	12246.14	OPERATING ASSISTANCE	OPERATING	2014	Section 5307
PUBLIC TRANSIT SERVICES	12244.14	PURCHASE EXPANSION VEHICLES	CAPITAL	2014	Section 5307
PUBLIC TRANSIT SERVICES	12710.14	ACQUISITION OF SIGNAGE	CAPITAL	2014	Section 530
PUBLIC TRANSIT SERVICES	12122.14	BUS PREVENTIVE MAINTENANCE	CAPITAL	2014	Section 530
PUBLIC TRANSIT SERVICES	12567.15	ACQUISITION OF SOFTWARE	CAPITAL	2015	Section 530
PUBLIC TRANSIT SERVICES	12247.15	PROJECT ADMINISTRATION	CAPITAL	2015	Section 530
PUBLIC TRANSIT SERVICES	12246.15	OPERATING ASSISTANCE	OPERATING	2015	Section 530
PUBLIC TRANSIT SERVICES	12664.15	ACQUISITION OF HARDWARE	CAPITAL	2015	Section 530
PUBLIC TRANSIT SERVICES	12244.15	PURCHASE REPLACEMENT VEHICLES	CAPITAL	2015	Section 530
PUBLIC TRANSIT SERVICES	12766.15	ACQUISITION OF MISCELLANEOUS EQUIPMENT	CAPITAL	2015	Section 530
PUBLIC TRANSIT SERVICES	12567.16	ACQUISITION OF SOFTWARE	CAPITAL	2016	Section 530
PUBLIC TRANSIT SERVICES	12247.16	PROJECT ADMINISTRATION	CAPITAL	2016	Section 530
PUBLIC TRANSIT SERVICES	12666.16	MOBILITY MANAGEMENT	CAPITAL	2016	Section 530
PUBLIC TRANSIT SERVICES	12696.16	PREVENTIVE MAINTENANCE	CAPITAL	2016	Section 530
PUBLIC TRANSIT SERVICES	12789.16	ACQUISITION OF FARE COLLECTION EQUIPMENT	CAPITAL	2016	Section 530
PUBLIC TRANSIT SERVICES	12710.16	ACQUISITION OF SIGNAGE	CAPITAL	2016	Section 530

* Funding Categories are referenced by Section Number in listing, but are defined as:

- 5307 Urbanized Area Formula Program
- 5309 Fixed Guideway Capital Investment Grant Program
- 5310 Enhanced Mobility of Seniors & Indviduals with Disabilities Program
- 5316 Job Access and Reverse Commute Program
- 5317 New Freedom Program
- 5337 State of Good Repair Program
- 5339 Bus & Bus Facilities Program

Chapter IV PROJECT IMPLEMENTATION/ PROGRESS FROM PREVIOUS YEARS

Transit – Dallas District



AGENCY	TIP CODE	PROJECT DESCRIPTION	WORK TYPE	GRANT FISCAL YEAR	FUNDING CATEGORY*
CITY OF GRAND PRAIRIE	12742.15	ACQUISITION OF SURVEILLANCE/SECURITY EQUIPMENT	CAPITAL	2015	Section 5307
CITY OF GRAND PRAIRIE	12003.15	PURCHASE REPLACEMENT VEHICLES	CAPITAL	2015	Section 5307
CITY OF GRAND PRAIRIE	12006.15	BUS PREVENTIVE MAINTENANCE	CAPITAL	2015	Section 5307
CITY OF GRAND PRAIRIE	12650.15	OPERATING ASSISTANCE	OPERATING	2015	Section 5310
CITY OF GRAND PRAIRIE	12785.16	GENERAL PLANNING	PLANNING	2016	Section 5307
CITY OF GRAND PRAIRIE	12003.16	PURCHASE REPLACEMENT VEHICLES	CAPITAL	2016	Section 5307
CITY OF GRAND PRAIRIE	12006.16	BUS PREVENTIVE MAINTENANCE	CAPITAL	2016	Section 5307
CITY OF GRAND PRAIRIE	12650.16	OPERATING ASSISTANCE	OPERATING	2016	Section 5310
CITY OF MESQUITE	12702.15	PROJECT ADMINISTRATION	CAPITAL	2015	Section 5307
CITY OF MESQUITE	12701.15	ACQUISITION OF SOFTWARE	CAPITAL	2015	Section 5307
CITY OF MESQUITE	12743.15	CONSTRUCTION OF BUS SHELTER	CAPITAL	2015	Section 5307
CITY OF MESQUITE	12013.15	OPERATING ASSISTANCE - JARC	OPERATING	2015	Section 5307
CITY OF MESQUITE	12701.16	ACQUISITION OF SOFTWARE	CAPITAL	2016	Section 5307
CITY OF MESQUITE	12702.16	PROJECT ADMINISTRATION	CAPITAL	2016	Section 5307
CITY OF MESQUITE	12013.16	OPERATING ASSISTANCE - JARC	OPERATING	2016	Section 5307
CITY OF MESQUITE	12704.16	PURCHASE OF SERVICE	CAPITAL	2016	Section 5310
COMMUNITY TRANSIT SERVICES	12091.14	PURCHASE REPLACEMENT VEHICLES	CAPITAL	2014	Section 5307
COMMUNITY TRANSIT SERVICES	12090.14	BUS PREVENTIVE MAINTENANCE	CAPITAL	2014	Section 5307
COMMUNITY TRANSIT SERVICES	12786.16	PREVENTIVE MAINTENANCE	CAPITAL	2016	Section 5307
DALLAS AREA RAPID TRANSIT	12028.14	SYSTEM PREVENTIVE MAINTENANCE	CAPITAL	2014	Section 5307
DALLAS AREA RAPID TRANSIT	12699.14	SYSTEM TRANSIT ENHANCEMENTS	CAPITAL	2014	Section 5307
DALLAS AREA RAPID TRANSIT	12515.14	ACQUISITION OF SURVEILLANCE/SECURITY EQUIPMENT	CAPITAL	2014	Section 5307

* Funding Categories are referenced by Section Number in listing, but are defined as:

5307 - Urbanized Area Formula Program

5309 - Fixed Guideway Capital Investment Grant Program

5310 - Enhanced Mobility of Seniors & Indviduals with Disabilities Program

5316 - Job Access and Reverse Commute Program

5317 - New Freedom Program

AGENCY	TIP CODE	PROJECT DESCRIPTION	WORK TYPE	GRANT FISCAL YEAR	FUNDING CATEGORY*
DALLAS AREA RAPID TRANSIT	12528.14	VARIOUS PROJECTS (NEW START)	CAPITAL	2014	Section 5309
DALLAS AREA RAPID TRANSIT	12730.14	PURCHASE REPLACEMENT VEHICLES	CAPITAL	2014	Section 5339
DALLAS AREA RAPID TRANSIT	12415.15	ASSOCIATED TRANSIT IMPROVEMENTS	CAPITAL	2015	Section 5307
DALLAS AREA RAPID TRANSIT	12515.15	ACQUISITION OF SURVEILLANCE/SECURITY EQUIPMENT	CAPITAL	2015	Section 5307
DALLAS AREA RAPID TRANSIT	12028.15	SYSTEM PREVENTIVE MAINTENANCE	CAPITAL	2015	Section 5307
DALLAS AREA RAPID TRANSIT	12471.15	RAIL PREVENTIVE MAINTENANCE	CAPITAL	2015	Section 5337
DALLAS AREA RAPID TRANSIT	12730.15	PURCHASE REPLACEMENT VEHICLES	CAPITAL	2015	Section 5339
DALLAS AREA RAPID TRANSIT	12415.16	ASSOCIATED TRANSIT IMPROVEMENTS	CAPITAL	2016	Section 5307
DALLAS AREA RAPID TRANSIT	12415.16	SYSTEM TRANSIT ENHANCEMENTS	CAPITAL	2016	Section 5307
DALLAS AREA RAPID TRANSIT	12028.16	SYSTEM PREVENTIVE MAINTENANCE	CAPITAL	2016	Section 5307
DALLAS AREA RAPID TRANSIT	12515.16	ACQUISITION OF SURVEILLANCE/SECURITY EQUIPMENT	CAPITAL	2016	Section 5307
DALLAS AREA RAPID TRANSIT	12252.16	SYSTEM PREVENTIVE MAINTENANCE (RAIL)	CAPITAL	2016	Section 5309
DALLAS AREA RAPID TRANSIT	12471.16	RAIL PREVENTIVE MAINTENANCE	CAPITAL	2016	Section 5337
DALLAS AREA RAPID TRANSIT	12730.16	PURCHASE REPLACEMENT VEHICLES	CAPITAL	2016	Section 5339
DENTON COUNTY TRANSPORTATION AUTHORITY	12724.14	PLANNING	PLANNING	2014	Section 5307
DENTON COUNTY TRANSPORTATION AUTHORITY	12535.14	SYSTEM PREVENTIVE MAINTENANCE	CAPITAL	2014	Section 5307
DENTON COUNTY TRANSPORTATION AUTHORITY	12723.14	ACQUISITION OF SOFTWARE	CAPITAL	2014	Section 5307
DENTON COUNTY TRANSPORTATION AUTHORITY	12104.14	BUS TRANSIT ENHANCEMENTS	CAPITAL	2014	Section 5307
DENTON COUNTY TRANSPORTATION AUTHORITY	12725.14	RENOVATION OF STATION	CAPITAL	2014	Section 5307
DENTON COUNTY TRANSPORTATION AUTHORITY	12356.14	ADA PARATRANSIT SERVICE	CAPITAL	2014	Section 5307
DENTON COUNTY TRANSPORTATION AUTHORITY	12465.14	OPERATING ASSISTANCE	OPERATING	2014	Section 5307
DENTON COUNTY TRANSPORTATION AUTHORITY	12354.14	ACQUISITION OF SURVEILLANCE/SECURITY EQUIPMENT	CAPITAL	2014	Section 5307

* Funding Categories are referenced by Section Number in listing, but are defined as:

5307 - Urbanized Area Formula Program

5309 - Fixed Guideway Capital Investment Grant Program

5310 - Enhanced Mobility of Seniors & Indviduals with Disabilities Program

5316 - Job Access and Reverse Commute Program

5317 - New Freedom Program

AGENCY	TIP CODE	PROJECT DESCRIPTION	WORK TYPE	GRANT FISCAL YEAR	FUNDING CATEGORY*
DENTON COUNTY TRANSPORTATION AUTHORITY	12726.14	PURCHASE REPLACEMENT VEHICLES	CAPITAL	2014	Section 5339
DENTON COUNTY TRANSPORTATION AUTHORITY	12354.15	ACQUISITION OF SURVEILLANCE/SECURITY EQUIPMENT	CAPITAL	2015	Section 5307
DENTON COUNTY TRANSPORTATION AUTHORITY	12558.15	PURCHASE REPLACEMENT VEHICLES	CAPITAL	2015	Section 5307
DENTON COUNTY TRANSPORTATION AUTHORITY	12356.15	ADA PARATRANSIT SERVICE	CAPITAL	2015	Section 5307
DENTON COUNTY TRANSPORTATION AUTHORITY	12798.15	PREVENTIVE MAINTENANCE	CAPITAL	2015	Section 5307
DENTON COUNTY TRANSPORTATION AUTHORITY	12465.15	OPERATING ASSISTANCE	OPERATING	2015	Section 5307
DENTON COUNTY TRANSPORTATION AUTHORITY	12104.15	ASSOCIATED TRANSIT IMPROVEMENTS	CAPITAL	2015	Section 5307
DENTON COUNTY TRANSPORTATION AUTHORITY	12726.15	PURCHASE REPLACEMENT VEHICLES	CAPITAL	2015	Section 5339
DENTON COUNTY TRANSPORTATION AUTHORITY	12535.16	SYSTEM PREVENTIVE MAINTENANCE (RAIL)	CAPITAL	2016	Section 5307
DENTON COUNTY TRANSPORTATION AUTHORITY	12104.16	ASSOCIATED TRANSIT IMPROVEMENTS	CAPITAL	2016	Section 5307
DENTON COUNTY TRANSPORTATION AUTHORITY	12558.16	PURCHASE REPLACEMENT VEHICLES	CAPITAL	2016	Section 5307
DENTON COUNTY TRANSPORTATION AUTHORITY	12534.16	SYSTEM PREVENTIVE MAINTENANCE	CAPITAL	2016	Section 5307
DENTON COUNTY TRANSPORTATION AUTHORITY	12534.16	BUS PREVENTIVE MAINTENANCE	CAPITAL	2016	Section 5307
DENTON COUNTY TRANSPORTATION AUTHORITY	12354.16	ACQUISITION OF SURVEILLANCE/SECURITY EQUIPMENT	CAPITAL	2016	Section 5307
DENTON COUNTY TRANSPORTATION AUTHORITY	12356.16	ADA PARATRANSIT SERVICE	CAPITAL	2016	Section 5307
DENTON COUNTY TRANSPORTATION AUTHORITY	12465.16	OPERATING ASSISTANCE	OPERATING	2016	Section 5307
DENTON COUNTY TRANSPORTATION AUTHORITY	12535.16	RAIL PREVENTIVE MAINTENANCE	CAPITAL	2016	Section 5307
DENTON COUNTY TRANSPORTATION AUTHORITY	12726.16	PURCHASE REPLACEMENT VEHICLES	CAPITAL	2016	Section 5339
GRAND CONNECTION	12650.14	OPERATING ASSISTANCE	OPERATING	2014	Section 5310
NORTH CENTRAL TEXAS COUNCIL OF GOVERNMENTS	12205.14	PROJECT ADMINISTRATION (EASTERN SUBREGION)	CAPITAL	2014	Section 5307
NORTH CENTRAL TEXAS COUNCIL OF GOVERNMENTS	12646.14	SUPPORT TRANSIT FOR SENIORS AND INDIVIDUALS WITH DISABILITIES	CAPITAL	2014	Section 5310
NORTH CENTRAL TEXAS COUNCIL OF GOVERNMENTS	12677.14	PROGRAM ADMINISTRATION	CAPITAL	2014	Section 5310

* Funding Categories are referenced by Section Number in listing, but are defined as:

5307 - Urbanized Area Formula Program

5309 - Fixed Guideway Capital Investment Grant Program

5310 - Enhanced Mobility of Seniors & Indviduals with Disabilities Program

5316 - Job Access and Reverse Commute Program

5317 - New Freedom Program

AGENCY	TIP CODE	PROJECT DESCRIPTION	WORK TYPE	GRANT FISCAL YEAR	FUNDING CATEGORY*
NORTH CENTRAL TEXAS COUNCIL OF GOVERNMENTS	12708.14	PURCHASE REPLACEMENT VEHICLES	CAPITAL	2014	Section 5339
NORTH CENTRAL TEXAS COUNCIL OF GOVERNMENTS	12707.14	PROGRAM ADMINISTRATION (EASTERN SUBREGION)	CAPITAL	2014	Section 5339
NORTH CENTRAL TEXAS COUNCIL OF GOVERNMENTS	11980	VA - PURCHASE OF TRANSIT VEHICLES (BUSES) TO EXPAND SERVICE	BUS TRANSIT	2015	Cat 5, 3TDC (MPO)
NORTH CENTRAL TEXAS COUNCIL OF GOVERNMENTS	12677.15	PROGRAM ADMINISTRATION	CAPITAL	2015	Section 5310
NORTH CENTRAL TEXAS COUNCIL OF GOVERNMENTS	12677.16	PROGRAM ADMINISTRATION	CAPITAL	2016	Section 5310
SPECIAL PROGRAMS FOR AGING NEEDS	12625.14	BUS PREVENTIVE MAINTENANCE	CAPITAL	2014	Section 5307
SPECIAL PROGRAMS FOR AGING NEEDS	12375.14	PROJECT ADMINISTRATION	CAPITAL	2014	Section 5307
SPECIAL PROGRAMS FOR AGING NEEDS	12712.14	ACQUISITION OF HARDWARE	CAPITAL	2014	Section 5307
SPECIAL PROGRAMS FOR AGING NEEDS	12713.14	ACQUISITION OF SOFTWARE	CAPITAL	2014	Section 5307
SPECIAL PROGRAMS FOR AGING NEEDS	12714.14	ACQUISITION OF SIGNAGE	CAPITAL	2014	Section 5307
SPECIAL PROGRAMS FOR AGING NEEDS	12711.14	MOBILITY MANAGEMENT	CAPITAL	2014	Section 5307
SPECIAL PROGRAMS FOR AGING NEEDS	12655.14	OPERATING ASSISTANCE	OPERATING	2014	Section 5310
SPECIAL PROGRAMS FOR AGING NEEDS	12711.15	MOBILITY MANAGEMENT	CAPITAL	2015	Section 5307
SPECIAL PROGRAMS FOR AGING NEEDS	12712.15	ACQUISITION OF HARDWARE	CAPITAL	2015	Section 5307
SPECIAL PROGRAMS FOR AGING NEEDS	12713.15	ACQUISITION OF SOFTWARE	CAPITAL	2015	Section 5307
SPECIAL PROGRAMS FOR AGING NEEDS	12375.15	PROJECT ADMINISTRATION	CAPITAL	2015	Section 5307
SPECIAL PROGRAMS FOR AGING NEEDS	12372.15	BUS PREVENTIVE MAINTENANCE	CAPITAL	2015	Section 5307
SPECIAL PROGRAMS FOR AGING NEEDS	12755.15	ACQUISITION OF SURVEILLANCE/SECURITY EQUIPMENT	CAPITAL	2015	Section 5307
SPECIAL PROGRAMS FOR AGING NEEDS	12655.15	OPERATING ASSISTANCE	OPERATING	2015	Section 5310
SPECIAL PROGRAMS FOR AGING NEEDS	12712.16	ACQUISITION OF HARDWARE	CAPITAL	2016	Section 5307
SPECIAL PROGRAMS FOR AGING NEEDS	12735.16	PROJECT ADMINISTRATION	CAPITAL	2016	Section 5307
SPECIAL PROGRAMS FOR AGING NEEDS	12711.16	MOBILITY MANAGEMENT	CAPITAL	2016	Section 5307

* Funding Categories are referenced by Section Number in listing, but are defined as:

5307 - Urbanized Area Formula Program

5309 - Fixed Guideway Capital Investment Grant Program

5310 - Enhanced Mobility of Seniors & Indviduals with Disabilities Program

5316 - Job Access and Reverse Commute Program

5317 - New Freedom Program

AGENCY	TIP CODE	PROJECT DESCRIPTION	WORK TYPE	GRANT FISCAL YEAR	FUNDING CATEGOR
SPECIAL PROGRAMS FOR AGING NEEDS	12713.16	ACQUISITION OF SOFTWARE	CAPITAL	2016	Section 530
SPECIAL PROGRAMS FOR AGING NEEDS	12625.16	PREVENTIVE MAINTENANCE	CAPITAL	2016	Section 530
SPECIAL PROGRAMS FOR AGING NEEDS	12655.16	OPERATING ASSISTANCE	OPERATING	2016	Section 531
STAR TRANSIT	12241.14	PROJECT ADMINISTRATION	CAPITAL	2014	Section 530
STAR TRANSIT	12716.14	ACQUISITION OF SIGNAGE	CAPITAL	2014	Section 530
STAR TRANSIT	12627.14	BUS PREVENTIVE MAINTENANCE	CAPITAL	2014	Section 53
STAR TRANSIT	12360.14	REHABILITATION/RENOVATION OF FACILITY	CAPITAL	2014	Section 53
STAR TRANSIT	12717.14	MOBILITY MANAGEMENT	CAPITAL	2014	Section 53
STAR TRANSIT	12151.14	OPERATING ASSISTANCE	OPERATING	2014	Section 530
STAR TRANSIT	12741.14	OPERATING ASSISTANCE (JARC PROJECT)	OPERATING	2014	Section 53
STAR TRANSIT	12484.14	ACQUISITION OF SOFTWARE	CAPITAL	2014	Section 53
STAR TRANSIT	12704.14	PURCHASE OF SERVICE	CAPITAL	2014	Section 53
STAR TRANSIT	12764.15	ACQUISITION OF SURVEILLANCE/SECURITY EQUIPMENT	CAPITAL	2015	Section 53
STAR TRANSIT	12717.15	MOBILITY MANAGEMENT	CAPITAL	2015	Section 53
STAR TRANSIT	12741.15	OPERATING ASSISTANCE - JARC	OPERATING	2015	Section 53
STAR TRANSIT	12716.15	ACQUISITION OF SIGNAGE	CAPITAL	2015	Section 53
STAR TRANSIT	12483.15	ACQUISITION OF HARDWARE	CAPITAL	2015	Section 53
STAR TRANSIT	12484.15	ACQUISITION OF SOFTWARE	CAPITAL	2015	Section 53
STAR TRANSIT	12151.15	OPERATING ASSISTANCE	OPERATING	2015	Section 530
STAR TRANSIT	12627.15	BUS PREVENTIVE MAINTENANCE	CAPITAL	2015	Section 530
STAR TRANSIT	12241.15	PROJECT ADMINISTRATION	CAPITAL	2015	Section 53
STAR TRANSIT	12704.15	PURCHASE OF SERVICE	CAPITAL	2015	Section 53

* Funding Categories are referenced by Section Number in listing, but are defined as:

5307 - Urbanized Area Formula Program

5309 - Fixed Guideway Capital Investment Grant Program

5310 - Enhanced Mobility of Seniors & Indviduals with Disabilities Program

5316 - Job Access and Reverse Commute Program

5317 - New Freedom Program

AGENCY	TIP CODE	PROJECT DESCRIPTION	WORK TYPE	GRANT FISCAL YEAR	FUNDING CATEGORY*
STAR TRANSIT	12241.16	PROJECT ADMINISTRATION	CAPITAL	2016	Section 5307
STAR TRANSIT	12741.16	OPERATING ASSISTANCE-JARC	OPERATING	2016	Section 5307
STAR TRANSIT	12717.16	MOBILITY MANAGEMENT	CAPITAL	2016	Section 5307
STAR TRANSIT	12627.16	PREVENTIVE MAINTENANCE	CAPITAL	2016	Section 5307
STAR TRANSIT	12716.16	ACQUISITION OF SIGNAGE	CAPITAL	2016	Section 5307
TAPS PUBLIC TRANSIT	12761.15	ACQUISITION OF MISCELLANEOUS EQUIPMENT	CAPITAL	2015	Section 5307
TAPS PUBLIC TRANSIT	12552.15	ADA PARATRANSIT SERVICE	CAPITAL	2015	Section 5307
TAPS PUBLIC TRANSIT	12109.15	OPERATING ASSISTANCE	OPERATING	2015	Section 5307
TAPS PUBLIC TRANSIT	12762.15	GENERAL PLANNING	PLANNING	2015	Section 5307
TAPS PUBLIC TRANSIT	12608.15	BUS PREVENTIVE MAINTENANCE	CAPITAL	2015	Section 5307
TAPS PUBLIC TRANSIT	12763.15	REHAB/RENOVATION OF ADMIN/MAINT FACILITY	CAPITAL	2015	Section 5307
TEXOMA AREA PARATRANSIT SYSTEM	12662.14	PURCHASE EXPANSION VEHICLES	CAPITAL	2014	Section 5307
TEXOMA AREA PARATRANSIT SYSTEM	12109.14	OPERATING ASSISTANCE	OPERATING	2014	Section 5307
TEXOMA AREA PARATRANSIT SYSTEM	12721.14	ACQUISITION OF PASSENGER SHELTERS	CAPITAL	2014	Section 5307
TEXOMA AREA PARATRANSIT SYSTEM	12347.14	PLANNING	CAPITAL	2014	Section 5307
TEXOMA AREA PARATRANSIT SYSTEM	12346.14	PROJECT ADMINISTRATION	CAPITAL	2014	Section 5307
TEXOMA AREA PARATRANSIT SYSTEM	12675.14	BUS PREVENTIVE MAINTENANCE	CAPITAL	2014	Section 5307
TEXOMA AREA PARATRANSIT SYSTEM	12551.14	PLANNING	CAPITAL	2014	Section 5307
TEXOMA AREA PARATRANSIT SYSTEM	12663.14	BUS PREVENTIVE MAINTENANCE	CAPITAL	2014	Section 5307

* Funding Categories are referenced by Section Number in listing, but are defined as:

5307 - Urbanized Area Formula Program

5309 - Fixed Guideway Capital Investment Grant Program

5310 - Enhanced Mobility of Seniors & Indviduals with Disabilities Program

5316 - Job Access and Reverse Commute Program

5317 - New Freedom Program