
Appendix D


Environmental Clearance and Out-Year Projects

Appendix D contains a list of projects that are not planned for construction within the fouryear time frame of the TIP, but are referenced in the current Transportation Improvement Program in order to allow engineering, feasibility, environmental clearance or otherpreconstruction/project development efforts to continue.

Please note that most of these projects are preliminary and do not represent any commitment of construction funding, but are strictly intended to pursue environmental clearance and early project development activities. Consistency with the Mobility Plan will be reexamined as alternatives are explored in these studies and environmental clearance efforts.



Environmental Clearance Projects Fort Worth District



D.4

MONDAY, AUGU 6:21:05 PM	ST 1, 2022		FY 2021-202	24 TRANSPORTA FORT WORTH	RT WORTH MPO ATION IMPROVEMENT PRO DISTRICT PROJECTS	OGRAM	PAGE: 1
DISTRICT	COUNTY	CSJ	HWY	PHASE	PENDIX D CITY	PROJECT SPONSOR	
FORT WORTH LIMITS FROM: LIMITS TO: TIP DESCRIPTION:	INTERSECTION CONSTRUCT II FOR NEW 4 LA	NE BYPASS CON	552 D ST PROVEMENTS NECTIONS		WEATHERFORD		1 14026 P2-002, SD2-004, TSMO2-001
REMARKS:	ADD PROJECT	TO APPENDIX D	OF THE 2021-20	024 TIP/STIP		141, T	TED TO TIP 14026.1/CSJ 0902-38- IP 14026.2/CSJ 0902-38-139, TIP .3/CSJ 0313-02-065
FORT WORTH LIMITS FROM: LIMITS TO: TIP DESCRIPTION:		0008-03-131 T FROM 6 TO 6 GI S TO 4/6 LANE CO	ENERAL PURP		VARIOUS 0 RECONSTRUCT AND WII	TXDOT-FORT WORTH REV DATE: 08/202' MPO PROJECT ID: DEN MTP REFERENCE: N	21093.1
REMARKS:		TO APPENDIX D					TED TO TIP 21093.2/CSJ 0314-07-079
FORT WORTH LIMITS FROM: LIMITS TO: TIP DESCRIPTION:	TIERNEY RD	0008-05-029 VE/SH 180; IH 35W T ROADWAY 6 TC	V	C H PEDESTRIAN I	FORT WORTH	TXDOT-FORT WORTH REV DATE: 07/2018 MPO PROJECT ID:	3 13056
REMARKS:	LOCAL CONTR	BUTION PAID BY	FORT WORTH				SA1-2.520.375, BP2-002
FORT WORTH LIMITS FROM: LIMITS TO: TIP	IH 820	0008-06-052 VENUE/SH 180; TI T ROADWAY 6 TC	ERNEY ROAD	C H PEDESTRIAN I	FORT WORTH	Project History: 10 YE TXDOT-FORT WORTH REV DATE: 07/2018 MPO PROJECT ID:	
DESCRIPTION: REMARKS:	LOCAL CONTR	IBUTION PAID BY	FORT WORTH			MTP REFERENCE: R	SA1-2.520.375, BP2-002
FORT WORTH LIMITS FROM: LIMITS TO:	PARKER MAVERICK ST FM 5	0008-09-037	FM 1187	С	ALEDO	TXDOT-FORT WORTH REV DATE: 11/202 MPO PROJECT ID:	
TIP DESCRIPTION:		T AND WIDEN FR TS INCLUDING A F		TO 5 LANE URB	AN; INTERSECTION		SA1-2.545.275, TSMO2-001, TSMO2- 05
REMARKS:	ADD PROJECT	TO APPENDIX D	OF THE 2021-20	024 TIP/STIP		Project History:	
FORT WORTH LIMITS FROM: LIMITS TO:	TARRANT NORTH INTER RANDOL MILL	0008-13-124 CHANGE AT SH 12 ROAD		C,E,R	VARIOUS	TXDOT-FORT WORTH REV DATE: 07/2020 MPO PROJECT ID:) 55009
TIP DESCRIPTION: REMARKS:	CONCURRENT BLVD TO RANE	183 INTERCHANG MANAGED TOLL OOL MILL RD: REC IBUTION PAID BY	LANES AND 2/6 ONST 4 TO 10	6 LANE CONT FF MAIN LANES (UI	9 TO 11 MAIN LANES WIT RONTAGE RDS; FROM TRI TIMATE)	'H 2 NITY MTP REFERENCE: F	T1-151.10.1, FT1-151.20.1
						Project History:	
FORT WORTH LIMITS FROM: LIMITS TO: TIP DESCRIPTION: REMARKS:	MARINE CREE	0008-14-132 L/CAHOBA DRIVE K PARKWAY MPS, REALIGN FF		C DS, AND ADD BF	VARIOUS RIDGES	TXDOT-FORT WORTH REV DATE: 07/2020 MPO PROJECT ID: MTP REFERENCE: M	13005.1
						Project History: RELA REGIO	TED TO TIP 13005/CSJ 0171-05-068; DNAL 10-YEAR PLAN PROJECT
FORT WORTH LIMITS FROM: LIMITS TO:	TARRANT AT CHISHOLM			C,E	FORT WORTH	TXDOT-FORT WORTH REV DATE: 07/2020 MPO PROJECT ID:	0 13019
TIP DESCRIPTION: REMARKS:	ADD NR/SR DIF	RECT CONNECT R	AMPS			MTP REFERENCE: IN	V1-30.31.1
					D.5	Project History: PART	OF REGIONAL 10-YEAR PLAN

MONDAY, AUGU 6:21:05 PM	ST 1, 2022		FY 2021-202	24 TRANSPORTAT FORT WORTH D	T WORTH MPO FION IMPROVEMENT PR ISTRICT PROJECTS ENDIX D	OGRAM PAGE: 2
DISTRICT	COUNTY	CSJ	HWY	PHASE	CITY	PROJECT SPONSOR
FORT WORTH LIMITS FROM: LIMITS TO: TIP DESCRIPTION: REMARKS:	ADDITION OF F	380	E SEPARATION	AGE ROADS	DECATUR FM 1810 AND US 81D WI	TXDOT-FORT WORTH REV DATE: 11/2020 MPO PROJECT ID: 13004.2 TH MTP REFERENCE: NRSA1-1.10.3, NRSA1-1.10.4, TSMO: 001
						Project History: REGIONAL 10-YEAR PLAN PROJECT; RELATED TO TIP 13004.1/CSJ 2418-01-0 AND TIP 13004.3/CSJ 0013-09-012
Fort Worth Limits From: Limits to: Tip Description:	NORTH OF CR		INTERSECTION		DECATUR IS 81/287 & FM 1810/BU 3	TXDOT-FORT WORTH REV DATE: 11/2020 MPO PROJECT ID: 13004.3 81-D MTP REFERENCE: NRSA1-FTW-74, TSMO2-001
REMARKS:	ADD PROJECT	TO APPENDIX D	OF THE 2021-20	024 TIP/STIP		Project History: REGIONAL 10-YEAR PLAN PROJECT; RELATED TO TIP 13004.1/CSJ 2418-01-0 AND 13004.2/CSJ 0013-07-083
FORT WORTH LIMITS FROM: LIMITS TO:	JOHNSON AT FM 917	0014-03-088	IH 35W	С	VARIOUS	TXDOT-FORT WORTH REV DATE: 02/2022 MPO PROJECT ID: 13046
TIP DESCRIPTION: REMARKS:		T INTERCHANGE		O APPENDIX D		MTP REFERENCE: FT3-007, IN1-5.160.1
						Project History: REGIONAL 10 YEAR PLAN PROJECT; GROUPED PROJECT 5000-00-958
FORT WORTH IMITS FROM: IMITS TO: TIP DESCRIPTION: REMARKS:	AVONDALE HA OPERATIONAL FRONTAGE RC	RTH TARRANT PA	S INCLUDING RA VALKS	C AMP MODIFICATIO	FORT WORTH DNS, 0 TO 2 LANE	TXDOT-FORT WORTH REV DATE: 11/2021 MPO PROJECT ID: 13063 MTP REFERENCE: BP2-002, NRSA1-1.40.2
						Project History:
FORT WORTH LIMITS FROM: LIMITS TO: TIP DESCRIPTION:	DISCONTINUO	US TO 4/8 LANE C	ITH INTERMITTE	RONTAGE ROAD	FORT WORTH ANES AND 4/8 LANE S; AND ADD 2 MANAGED INAGED LANES (SECTIO	
REMARKS:	LOCAL CONTR	IBUTION PAID BY	CDA PARTNER	2		
						Project History:
FORT WORTH LIMITS FROM: LIMITS TO:	TARRANT IH 820 (SEGME IH 30	0014-16-268 NT 3A-ULTIMATE		C,E,R	FORT WORTH	TXDOT-FORT WORTH REV DATE: 07/2020 MPO PROJECT ID: 54109
ΓIP	WDN 4/6 DSCN		R LNS FROM SH 121 TO IH 30	H 183 TO SH 121;	I 183; WDN 6 TO 8 GP LI RCNST 8 TO 8 GP LANE	
		BUTION PAID FC	OR BY CDA PAR	INER		Project History:
REMARKS: FORT WORTH LIMITS FROM:	LOCAL CONTR HOOD EAST OF BRAZ	0080-03-049 OS RIVER BRIDG	US 377	C	GRANBURY	Project History: TXDOT-FORT WORTH REV DATE: 08/2021 MPO PROJECT ID: 54018
DESCRIPTION: REMARKS: FORT WORTH LIMITS FROM: LIMITS TO: TIP DESCRIPTION:	HOOD EAST OF BRAZ WEST OF FM 5 US 377: WIDEN DISCONTINUO	0080-03-049 20S RIVER BRIDG 11 1 4 LN TO 6 LN (W US ACCESS ROA	US 377 GE VITH A 4 LN TRAI DS AND RAMPS	C NSITIONAL SECT 3; SH 144: WIDEN	GRANBURY ION AT END) WITH 0 TO 4 LN UNDIVIDED TO 4/5 LN UNDIVIDED TO 4 LN	TXDOT-FORT WORTH REV DATE: 08/2021 MPO PROJECT ID: 54018 4 LN LN MTP REFERENCE: IN1-46.170.5, RSA1-1.540.520, RSA1-

DISTRICT			FY 2021-20	24 TRANSPORTAT FORT WORTH D	T WORTH MPO FION IMPROVEMENT PRO ISTRICT PROJECTS	GRAM	PAGE: 3
	COUNTY	CSJ	HWY	PHASE	ENDIX D CITY	PROJECT SPONSOR	
LIMITS FROM: LIMITS TO: TIP DESCRIPTION: REMARKS:	AND 4/8 DISCO	T FROM 4 TO 6 L	ANES WITH 0 T	IS FRONTAGE ROA	FORT WORTH T MANAGED TOLL LANES AD LANES (SEGMENT 3C)	MTP REFERENCE: FT	
					Ì	Project History: CAT 10 IMD; RE	CONGRESSIONAL EARMARK- LATED TO CSJ 0081-13-060
FORT WORTH LIMITS FROM: LIMITS TO: TIP DESCRIPTION:	AND 6/8 CONTII (ULTIMATE)	'AY T FROM 4 TO 6 L NUOUS TO 6/8 C	LANES WITH 0 T	RONTAGE ROAD L	FORT WORTH T MANAGED TOLL LANES ANES (SEGMENT 3C)	TXDOT-FORT WORTH REV DATE: 07/2020 MPO PROJECT ID: MTP REFERENCE: FT	54104.2 1-5.20.2
REMARKS:	LOCAL CONTRI	IBUTION PAID B'	Y CDA PARTNE	KS		Project History: RELATE	ED TO TIP 54104.1/CSJ 0081-12-041
FORT WORTH LIMITS FROM: LIMITS TO: TIP DESCRIPTION: REMARKS:	SIGNAL		MPROVEMENTS		FORT WORTH		13064 3-003, TSMO2-001, TSMO2-002
REMARNO.	ADD PROJECT	TO APPENDIX L	OF THE 2021-2	2024 119/5119		Project History: REGION	IAL 10 YEAR PLAN PROJECT
FORT WORTH LIMITS FROM: LIMITS TO: TIP DESCRIPTION: REMARKS:	TARRANT AZLE AVENUE IH 820 CONSTRUCT 0	0171-05-068 TO 6 MAIN LANE		C CHANGE AT IH 820	LAKE WORTH	TXDOT-FORT WORTH REV DATE: 07/2020 MPO PROJECT ID: MTP REFERENCE: FT	13005 1-14.20.7, IN1-14.153.1
						Project History: PART C	F REGIONAL 10 YEAR PLAN
FORT WORTH LIMITS FROM: LIMITS TO: TIP DESCRIPTION: REMARKS:		0171-05-094 F TRINITY RIVER T AND WIDEN 4/	R	C DIVIDED URBAN	VARIOUS	RS	13037 A1-2.280.725, RSA1-2.280.740, A1-2.280.750
FORT WORTH	PARKER	0313-02-065		С	WEATHERFORD	WEATHERFORD	
LIMITS FROM: LIMITS TO: TIP DESCRIPTION:	NORTH OF INTE		FM 51/BRIDGE S MPROVEMENTS	STREET	EW 4 LANE BYPASS	REV DATE: 08/2021 MPO PROJECT ID: MTP REFERENCE: TS	14026.3 MO2-001
REMARKS:				2024 TIP/STIP	i	Project History: RELATE 121,TIP	ED TO TIP 14026/CSJ 0008-03- 14026.1/CSJ 0902-38-141, AND TIP /CSJ 0902-38-139
	PARKER FM 2552 BANKHEAD HIG CONSTRUCT 0 BRIDGES	0314-07-061 GHWAY	IH 20	C	WEATHERFORD GE ROADS AND U-TURN	Project History: RELATE 121,TIP	14026.1/CSJ 0902-38-141, AND TIP /CSJ 0902-38-139 13054
REMARKS: FORT WORTH LIMITS FROM: LIMITS TO: TIP DESCRIPTION:	FM 2552 BANKHEAD HIG CONSTRUCT 0 BRIDGES PARKER US 180 SS 312 RECONSTRUCT DISCONTINUOU	0314-07-061 GHWAY TO 4/6 WESTBC 0314-07-079	IH 20 DUND AND EAS ^T IH 20 ROM 4 TO 6 GEI INUOUS FRONT	C TBOUND FRONTAG E NERAL PURPOSE TAGE ROADS	GE ROADS AND U-TURN	Project History: RELATE 121,TIP 14026.2 TXDOT-FORT WORTH REV DATE: 11/2021 MPO PROJECT ID: MTP REFERENCE: FT Project History: TXDOT-FORT WORTH REV DATE: 08/2021 MPO PROJECT ID:	14026.1/CSJ 0902-38-141, AND TIP /CSJ 0902-38-139 13054

	JST 1, 2022		FY 2021-20	24 TRANSPORT	RT WORTH MPO TION IMPROVEMENT PRO DISTRICT PROJECTS PENDIX D	OGRAM PAGE: 4
DISTRICT	COUNTY	CSJ	HWY	PHASE	CITY	PROJECT SPONSOR
FORT WORTH LIMITS FROM: LIMITS TO: TIP DESCRIPTION: REMARKS:	114 EXPRESS	REMAINING COM	PONENTS OF I ONS, INTERCH	HANGE AT INTERI	GRAPEVINE R PROJECT INCLUDING SI NATIONAL PARKWAY/DFW	
LEWIARRO.						Project History:
FORT WORTH LIMITS FROM: LIMITS TO: TIP DESCRIPTION: REMARKS:		0363-01-110 IL (HURST SECTIO CT FROM 4 LANE ⁻	N)	E,R IDED	HURST	TXDOT-FORT WORTH REV DATE: 07/2020 MPO PROJECT ID: 54065 MTP REFERENCE: RSA1-1.495.250, RSA1-1.495.275
						Project History:
FORT WORTH LIMITS FROM: LIMITS TO: TIP DESCRIPTION:		CT FROM 6 GP LA	NES TO 6 GP L		RICHLAND HILLS ONT FRONTAGE ROADS T AGED TOLL LANES	TXDOT-FORT WORTH REV DATE: 07/2020 MPO PROJECT ID: 54133 TO MTP REFERENCE: FT1-11.100.1
REMARKS:						Project History:
FORT WORTH LIMITS FROM: LIMITS TO: TIP DESCRIPTION: REMARKS:		0364-05-039 6 CONCURRENT M CONTINUOUS TO 4	IANAGED LANI		FORT WORTH TRUCT AND WIDEN EXIST DADS (ULTIMATE)	TXDOT-FORT WORTH REV DATE: 07/2020 MPO PROJECT ID: 55034 FING MTP REFERENCE: FT1-22.10.1
NEWARRO.						Project History:
FORT WORTH LIMITS FROM: LIMITS TO: TIP DESCRIPTION:	NORTH OF IN	0365-01-052 TERSECTION OF I ITERSECTION OF I ON IMPROVEMENT	FM 51/FM 171 A	AND W COLUMBIA AND W COLUMBIA	STREET	WEATHERFORD REV DATE: 11/2021 MPO PROJECT ID: 14026.5 MTP REFERENCE: TSM02-001
REMARKS:	ADD PROJEC	T TO THE 2021-20	24 TIP/STIP			Project History: RELATED TO TIP 14026.1/CSJ 0902-38- 141, TIP 14026/CSJ 0008-03-121, TIP 14026.2/CSJ 0902-38-139, 14026.3/CSJ 0313-02-065
FORT WORTH LIMITS FROM: LIMITS TO: TIP DESCRIPTION: REMARKS:	REALIGN FM	0717-01-025 P ROAD LD MILLSAP ROAD 113 (2 TO 2 LANES T TO APPENDIX D) 5)	C 2024 TIP/STIP	MILLSAP	TXDOT-FORT WORTH REV DATE: 05/2022 MPO PROJECT ID: 14042 MTP REFERENCE: NRSA1-FTW-79, TSMO2-001
	VA APPROVA					
-		L				Project History:
PENDING FHW FORT WORTH LIMITS FROM: LIMITS TO: TIP DESCRIPTION:	JOHNSON BU 287 P US 67 REALIGN ANE	L 0747-05-035 D WIDEN ROADWA		C I 2 TO 4 LANES RI	MANSFIELD JRAL DIVIDED	Project History:TXDOT-FORT WORTH REV DATE: 07/2020 MPO PROJECT ID: 54053MTP REFERENCE: RSA1-1.465.400, RSA1-1.465.425
PENDING FHW FORT WORTH LIMITS FROM: LIMITS TO: TIP	BU 287 P US 67	0747-05-035				TXDOT-FORT WORTH REV DATE: 07/2020 MPO PROJECT ID: 54053
PENDING FHW FORT WORTH LIMITS FROM: LIMITS TO: TIP DESCRIPTION:	BU 287 P US 67 REALIGN AND JOHNSON MAIN ST FRO NORTH OF CI	0747-05-035 D WIDEN ROADWA 0747-05-043 M 8TH STREET R 108B	AY AND WIDEN FM 157	I 2 TO 4 LANES RI		TXDOT-FORT WORTH REV DATE: 07/2020 MPO PROJECT ID: 54053 MTP REFERENCE: RSA1-1.465.400, RSA1-1.465.425 Project History: REGIONAL 10-YEAR PLAN PROJECT TXDOT-FORT WORTH REV DATE: 11/2021 MPO PROJECT ID: 13040

DALLAS-FORT WORTH MPO FY 2021-2024 TRANSPORTATION IMPROVEMENT PROGRAM FORT WORTH DISTRICT PROJECTS

APPENDIX D DISTRICT COUNTY CSJ HWY PHASE CITY PROJECT SPONSOR VARIOUS FORT WORTH VARIOUS 0902-00-173 VA С NCTCOG LIMITS FROM: REGIONAL PLACEHOLDER: BIKE/PEDESTRIAN SAFETY POOL 11/2021 REV DATE LIMITS TO: MPO PROJECT ID: 11651 BIKE/PEDESTRIAN SAFETY POOL- INCLUDING TOD, PEDESTRIAN CONNECTIONS, SCHOOL TID DESCRIPTION: SITTING, ETC. MTP REFERENCE: BP2-001, BP2-002, SD2-002, SD2-003 REMARKS: NO CHANGE Project History: FORT WORTH VARIOUS 0902-00-252 VA С VARIOUS NCTCOG LIMITS FROM: REGIONAL SAFETY PROGRAM FUNDING POOL REV DATE: 07/2020 LIMITS TO: MPO PROJECT ID 14038 REGIONAL POOL OF FUNDS TO IMPLEMENT IMPROVEMENTS WITHIN THE REGION THAT TIP DESCRIPTION: ADDRESS AND MITIGATE SAFETY ISSUES (E.G., WRONG-WAY DRIVING, DANGEROUS MTP REFERENCE: TSSF2-005, TSSF3-001, TSSF3-003, INTERSECTIONS, ETC.) AND WORK TOWARD ACHIEVING THE RTC'S RECENTLY APPROVED TSSF3-004, TSSF3-005 SAFETY TARGETS/GOALS REMARKS: Project History: FORT WORTH VARIOUS 0902-00-253 VA С VARIOUS NCTCOG LIMITS FROM: REGIONAL SAFETY PROGRAM FUNDING POOL REV DATE: 07/2020 LIMITS TO: MPO PROJECT ID: 14038 REGIONAL POOL OF FUNDS TO IMPLEMENT IMPROVEMENTS WITHIN THE REGION THAT TIP DESCRIPTION: ADDRESS AND MITIGATE SAFETY ISSUES (E.G., WRONG-WAY DRIVING, DANGEROUS MTP REFERENCE: TSSF2-005, TSSF3-001, TSSF3-003, INTERSECTIONS, ETC.) AND WORK TOWARD ACHIEVING THE RTC'S RECENTLY APPROVED TSSF3-004, TSSF3-005 SAFETY TARGETS/GOALS REMARKS: Project History: FORT WORTH VARIOUS 0902-00-254 VA С VARIOUS NCTCOG LIMITS FROM: REGIONAL SAFETY PROGRAM FUNDING POOL REV DATE: 07/2020 MPO PROJECT ID: LIMITS TO-14038 TIP REGIONAL POOL OF FUNDS TO IMPLEMENT IMPROVEMENTS WITHIN THE REGION THAT DESCRIPTION: ADDRESS AND MITIGATE SAFETY ISSUES (E.G., WRONG-WAY DRIVING, DANGEROUS MTP REFERENCE: TSSF2-005, TSSF3-001, TSSF3-003, INTERSECTIONS, ETC.) AND WORK TOWARD ACHIEVING THE RTC'S RECENTLY APPROVED TSSF3-004, TSSF3-005 SAFETY TARGETS/GOALS REMARKS: Project History: FORT WORTH WEATHERFORD PARKER 0902-38-139 VA С WEATHERFORD LIMITS FROM REV DATE NEW BYPASS ROUTE FROM FM 2552/US 180 NORTHWEST TO FM 51/MAIN ST 11/2021 MPO PROJECT ID: LIMITS TO: EM 51/MAIN ST SOUTHWEST TO US 180/WACO ST 14026.2 RECONSTRUCT 2/4 LANE ROADWAY TO 4 LANE BYPASS INCLUDING NEW BICYCLE LANES TIP DESCRIPTION: AND SIDEWALKS MTP REFERENCE: BP2-002, NRSA1-FTW-86 REMARKS ADD PROJECT TO APPENDIX D OF THE 2021-2024 TIP/STIP Project History: RELATED TO TIP 14026/CSJ 0008-08-021, TIP 14026.1/CSJ 0902-38-141, TIP 14026.3/CSJ 0313-02-065, AND TIP 14026.5/CSJ 0364-01-052 FORT WORTH PARKER 0902-38-141 VA С WEATHERFORD WEATHERFORD LIMITS FROM: ON WACO ST/WEST COLUMBIA ST FROM US 180 REV DATE: 11/2021 LIMITS TO-EM 51/EM 171 MPO PROJECT ID. 14026 1 RECONSTRUCT AND WIDEN 2 LANE ROADWAY TO 4 LANE ROADWAY INCLUDING BICYCLE TIP DESCRIPTION: FACILITIES, SIDEWALKS, LIGHTING AND LANDSCAPING MTP REFERENCE: BP2-002, NRSA1-FTW-83, TSMO2-001 REMARKS: ADD PROJECT TO APPENDIX D OF THE 2021-2024 TIP/STIP RELATED TO TIP 14026/CSJ 0008-08-021, PENDING FHWA APPROVAL Project History: TIP 14026.2/CSJ 0902-38-139, TIP 14026.3/CSJ 0313-02-065, AND 14026.5/CSJ 0365-01-052 FORT WORTH JOHNSON 0902-50-104 BURI ESON BURI ESON С CS LIMITS FROM: ON ALSBURY FROM HULEN ST REV DATE: 11/2020 LIMITS TO: CR 1020 (APPROXIMATELY 0.2 MILES) MPO PROJECT ID: 53079 CONSTRUCTION OF A 4 LANE EXTENSION OF ALSBURY BOULEVARD TIP DESCRIPTION: MTP REFERENCE: NRSA1-FTW-20 REMARKS: NO CHANGE CONGRESSIONAL EARMARK (2008 Project History:

OMNIBUS APPROP ACT)


Derived in Verticity Derived in Verticity Derived in Verticity Derived in Verticity Derived in Verticity NOTTH OF CRESS ALVARADO ALVARADO ALVARADO Derived in Verticity NOTTH OF CRESS ALVARADO ALVARADO ALVARADO Description Markovezkenski Entropion ALVARADO ALVARADO ALVARADO Description Markove	MONDAY, AUGU 6:21:05 PM	IST 1, 2022		FY 2021-20	24 TRANSPORTA FORT WORTH I	RT WORTH MPO TION IMPROVEMENT PRC DISTRICT PROJECTS	PAGE: 6
LIMITS FERM. LIMITS TO: TO: TO: TO: TO: TO: TO: TO:	DISTRICT	COUNTY	CSJ	HWY			PROJECT SPONSOR
FORT WORTH UNITS FOR DESCRIPTION ENTRANCE OR 2007 DUE TO APPENDIX DO TRAFED INTO NORTHERN ALR/ORT ENTRANCE BUS 307/10071H MAIN STREET AT NORTH ALR/ORT ENTRANCE BUS 307/10071H TARKANT 0022-9014E CS C GRAPEVINE MINTS FORM ANABAN BROKE ENTRANCE DUE AND STREET FOR MUNIPURATION OF THE 2021-2024 TIP/STIP PENDING FHWA APPROVAL Project History: Project Histor	FORT WORTH LIMITS FROM: LIMITS TO: TIP DESCRIPTION: REMARKS:	ON CUMMINGS NORTH OF CR RECONSTRUC IMPROVEMENT	5 DRIVE FROM US 508 T 2 TO 3 LANE RO TS INCLUDING TU	S 67 DADWAY WITH JRN LANES AN	H NEW SIDEWALK	S AND INTERSECTION	REV DATE: 11/2021 MPO PROJECT ID: 21062
LIMITS FROM FORT WORTH TARRANT DESCRIPTION ADD PROJECT TO APPENDIX DO THE AZEL 2024 TIPISTIP PEDINOS EHVA APPROVAL UNITS TO: ADD PROJECT TO APPENDIX DO THE ZZEL 2024 TIPISTIP PEDINOS EHVA APPROVAL UNITS FROM ADD PROJECT TO APPENDIX DO THE ZZEL 2024 TIPISTIP PEDINOS EHVA APPROVAL UNITS FROM ADD PROJECT TO APPENDIX DO THE ZZEL 2024 TIPISTIP PEDINOS EHVA APPROVAL UNITS FROM ADD PROJECT TO APPENDIX DO THE ZZEL 2024 TIPISTIP PEDINOS EHVA APPROVAL UNITS FROM ADD PROJECT TO APPENDIX DO THE ZZEL 2024 TIPISTIP PEDINOS EHVA AND WORKEY SUN ALL CS C GRAPEVINE EXPLOYED DESCRIPTION ADD PROJECT TO APPENDIX DO THE ZZEL 2024 TIPISTIP PEDINOS EHVA AND WORKEY SUN ALL CS C GRAPEVINE EXPLOYED DESCRIPTION ADD PROJECT TO APPENDIX DO THE ZZEL 2024 TIPISTIP PEDINOS EHVA AND WORKEY SUN ADD PROJECT TO APPENDIX DO THE ZZEL 2024 TIPISTIP PEDINOS EHVA AND WORKEY SUN ADD PROJECT TO APPENDIX DO THE ZZEL 2024 TIPISTIP PORE HISTOY C CAMP BOWIE BL/D UNITS FROM MORENT STARLES ON WORKEY SUN ADD PROJECT TO APPENDIX DO THE ZZEL 2024 TIPISTIP PORE HISTOY EXPLOYED EXPLOYED ADD PROJECT TO APPENDIX DO THE ZZEL 2024 TIPISTIP PORE HISTOY MICH APPENDIX MICH TARRANT ORAM DURA 26 ALL SS C FORT WORTH TARRANT DESCRIPTION MICH CHARLES ON ALL MARKY ELVA CS C APPENDIX MICH APPENDIX MICH TARRANT DESCRIPTION MICH TARRANT DESCRIPTION MICH TARRANT DESCRIPTION ADD PROJECT TO APPENDIX DO THE ZZEL AND SA PEDESTRIANSIDEWALK MICH SECONT TO APPENDIX DO TA LANE DIVERDED CONTEXT SENSITIVE ROADWALK MICH TARRANT DESCRIPTION MICH TARRANT DESCRIPTION MICH TARRANT DESCRIPTION MICH TARRANT DESCRIPTION MICH TARRANT DESCRIPTION MICH TARRANT DESCRIPTION MICH TARRANT DESCRIPTION DESCRIPTION MICH TARRANT DESCRIPTION MICH TARRANT DESCRIPTION MICH TARRANT DESCRIPTION MICH TARRANT DESCRIPTION DESCRIPTION MICH TARRANT DESCRIPTION MICH TARRANT DESCRIPTION MICH TARRANT DESCRIPTION DESCRIPTION MICH TARRANT DESCRIPTION DESCRIPTION MICH TARRANT DESCRIPTION DESCRIPTION DESCRIPTION DESCRIPTION DESC							Project History:
PENDING FHWA APPROVAL PORCHISTORY PORCHIST	FORT WORTH LIMITS FROM: LIMITS TO: TIP DESCRIPTION: REMARKS:	BUS 287/NORT ADD RIGHT TU ENTRANCE (M/	H MAIN STREET RN LANE FOR SC AIN ENTRANCE F	AT NORTH AIF OUTHBOUND 1 OR JET FUEL	RPORT ENTRANCE TRAFFIC INTO NOI TRUCKS)	Ξ	REV DATE: 05/2022 MPO PROJECT ID: 14037
FORT WORTH UMITS TO: IMITS TO: IDE DECORPTION: C MARPEVINE (REV DATE: 202022 GRAPEVINE (REV DATE: 202022 GRAPEVINE (REV DATE: 202022 WIDEN FROM: NO FARWAY DRIVE FROM \$12.63 C MARPHANE MOP ORQUECT ID: 140.8 140.8 WIDEN FROM: ADD PROJECT TO APPENDIX D OF THE 2021-2024 TIPISTIP MTP REFERENCE: BP2-002, NRSA1-FTW-93, TSM02-001 FORT WORTH TARRANT: ADD PROJECT TO APPENDIX D OF THE 2021-2024 TIPISTIP FORT WORTH REV DATE: FORT WORTH REV DATE: <td>-</td> <td></td> <td></td> <td>0</td> <td></td> <td></td> <td>Project History:</td>	-			0			Project History:
FORT WORTH UMITS FROM. TARRANT 0902-90-148 CS C FORT WORTH HORNE STREET FROM VICKERY BLVD FORT WORTH REV DATE: 0902-90-148 CS MOP ORDUCET ID: 10054 ILINITS FROM: CAMP BOWE BLVD MPO REDUCET ID: 10054 MPO REDUCET ID: 10054 TIP WIDEN FROM 2 TO 3 LANES WITH BICYCLE LANES, PEDESTRIANSIDEWALK IMPROVEMENTS AND TRAFFIC SIGNAL IMPROVEMENTS MTP REFERENCE: BP2-002, NRSA1-FTW-76, SD2-001, SD2-004, TSM02-002 REMARKS: CMAQ FUNDS ARE FOR BICYCLE LANES, PEDESTRIANSIDEWALK AND TRAFFIC SIGNAL IMPROVEMENTS ONLY Project History: FORT WORTH ILINITS FROM: TARRANT 0902-90-151 CS C FORT WORTH REV DATE: 022022 FORT WORTH ILINITS FROM: TARRANT 0902-90-151 CS C FORT WORTH REV DATE: 022022 FORT WORTH ILINITS FROM: TARRANT 0902-90-152 CS C FORT WORTH REV DATE: 022020, NRSA1-FTW-77, SD2-001 REMARKS: CLARIFY SCOPE; REMOVE FEDERAL FUNDING C FORT WORTH TRNITY BLVD FROM SALADO TRAIL PROJECT ID: 14049 REMARKS: CLARIFY SCOPE AND REMOVE FEDERAL FUNDING C FORT WORTH TRNITY BLVD FROM SALADO TRAIL PROJECT ID: 14049 MITTS FROM: TARRANT 0902-90-152 C C FORT WORTH REV DATE: 12049	FORT WORTH LIMITS FROM: LIMITS TO: TIP DESCRIPTION: REMARKS:	ON FAIRWAY D MARINA DRIVE WIDEN FROM 2	PRIVE FROM SH 2 2 TO 3 LANES WI	26 TH NEW MININ	IUM 10 FT SHARE		REV DATE: 02/2022 MPO PROJECT ID: 14048
LIMITS FROM: HORNE STREET FROM VICKERY BLVD MCKERY BLV							Project History:
Project History: FORT WORTH LIMITS TROM: TARRANT 9902-90-151 CS C FORT WORTH REV DATE: 020202 LIMITS TO: SALADO TRAL MPO PROJECT ID: 14057 TIP RECONSTRUCT 4 LANE UNDIVIDED TO 4 LANE DIVIDED CONTEXT SENSITIVE ROADWAY. MTP REFERENCE: BP2-002, NRSA1-FTW-77, SD2-001 CLARIFY SCOPE; REMOVE FEDERAL FUNDING FORT WORTH TARRANT 0902-90-152 CS C FORT WORTH REMARKS: CLARIFY SCOPE; REMOVE FEDERAL FUNDING FORT WORTH FORT WORTH TARRANT 0902-90-152 CS C FORT WORTH REMARKS: CLARIFY SCOPE; REMOVE FEDERAL FUNDING FORT WORTH REV DATE: 02/202 IMITS TO: PRECINCT LINE ROAD TARRANT 0902-90-164 CS C TIP RECONSTRUCT 4 LANE UNDIVIDED TO 4 LANE DIVIDED, INCLUDING MINIMUM 10 FT WIDE MTP REFERENCE: BP2-002, NRSA1-FTW-78 REMARKS: CLARIFY SCOPE AND REMOVE FEDERAL FUNDING MTP REFERENCE: BP2-002, NRSA1-FTW-78 MITTS TO: SH2 AB MTP REFERENCE: BP2-002, NRSA1-FTW-78 MTP REFERENCE: DESCRI	FORT WORTH LIMITS FROM: LIMITS TO: TIP DESCRIPTION: REMARKS:	HORNE STREE CAMP BOWIE E WIDEN FROM 2 IMPROVEMENT	T FROM VICKER BLVD 2 TO 3 LANES WI TS, AND TRAFFIC ARE FOR BICYCL	Y BLVD TH BICYCLE L SIGNAL IMPR	ANES, PEDESTRIA OVEMENTS	AN/SIDEWALK	REV DATE: 08/2021 MPO PROJECT ID: 14054 MTP REFERENCE: BP2-002, NRSA1-FTW-76, SD2-001, SD2-004, TSMO2-002
LIMITS FROM: TRINTY BLVD FROM IH 820 LIMITS FROM: TRINTY BLVD FROM IH 820 LIMITS TO: SALADO TRAIL LIMITS TO: SALADO TRAIL RECONSTRUCT 4 LANE UNDIVIDED TO 4 LANE DIVIDED CONTEXT SENSITIVE ROADWAY, INCLUDING MINIMUM 10 FT WIDE SIDEWALKS AND MINIMUM 12 FT WIDE SHARED-USE PATH MTP REFERENCE: BP2-002, NRSA1-FTW-77, SD2-001 Project History: FORT WORTH TARRANT 0902-90-152 CS C FORT WORTH LIMITS FROM: TRINTY BLVD FROM SALADO TRAIL LIMITS FROM: TRINTY BLVD FROM SALADO TRAIL LIMITS TO: PRECINCT LINE ROAD RECONSTRUCT 4 LANE UNDIVIDED TO 4 LANE DIVIDED, INCLUDING MINIMUM 10 FT WIDE PRECINCT LINE ROAD TRINTY BLVD FROM SALADO TRAIL LIMITS TO: SIDEWALKS AND MINIMUM 12 FT WIDE SHARED-USE PATH RECONSTRUCT 4 LANE UNDIVIDED TO 4 LANE DIVIDED, INCLUDING MINIMUM 10 FT WIDE DESCRIPTION: SIDEWALKS AND MINIMUM 12 FT WIDE SHARED-USE PATH RECONSTRUCT 4 LANE UNDIVIDED TO 4 LANE DIVIDED, INCLUDING MINIMUM 10 FT WIDE DESCRIPTION: SIDEWALKS AND MINIMUM 12 FT WIDE SHARED-USE PATH RECONSTRUCT 4 LANE UNDIVIDED TO 4 LANE DIVIDED, INCLUDING MINIMUM 10 FT WIDE DESCRIPTION: SIDEWALKS AND MINIMUM 12 FT WIDE SHARED-USE PATH RECONSTRUCT 4 LANE UNDIVIDED TO 4 LANE DIVIDED, INCLUDING MINIMUM 10 FT WIDE DESCRIPTION: SIDEWALKS AND MINIMUM 12 FT WIDE SHARED-USE PATH RECONSTRUCT 4 LANE UNDIVIDED TO 4 LANE DIVIDED, INCLUDING MINIMUM 10 FT WIDE DESCRIPTION: SIDEWALKS AND MINIMUM 12 FT WIDE SHARED-USE PATH RECONSTRUCT 4 LANE UNDIVIDENT FORD 2 TO 3 LANES WITH INTERSECTION, SIDEWALK AND RECONSTRUCT AND WIDEN FROM 2 TO 3 LANES WITH INTERSECTION, SIDEWALK AND RECONSTRUCT AND WIDEN FROM 2 TO 3 LANES WITH INTERSECTION, SIDEWALK AND MTP REFERENCE: BP2-002, NRSA1-FTW-97, TSM02-001, TSM02-002 REMARKS: DELAY CONSTRUCTION PHASE TO FY2025 PROJECT ID: 14082 TIP RECONSTRUCT AND WIDEN FROM 2 TO 3 LANES WITH INTERSECTION, SIDEWALK AND MTP REFERENCE: BP2-002, NRSA1-FTW-97, TSM02-001, TSM02-002 REMARKS: DELAY CONSTRUCTION PHASE TO FY2025 PROJECT ID: 14055 TIP DESCRIPTION: SIGALE BRIDGE SIDEWALKS, WAYFINDING SIGNAGE, AND TRAFFIC SIGNALS MTP REFERENCE: BP2-002, TSM02-001, TSM02-			S ONET				Project History:
FORT WORTH TARRANT 0902-90-152 CS C FORT WORTH LIMITS FROM: TRINITY BLVD FROM SALADO TRAIL REV DATE: 02/2022 LIMITS TO: PRECINCT LINE ROAD MPO PROJECT ID: 14049 TP RECONSTRUCT 4 LANE UNDIVIDED TO 4 LANE DIVIDED, INCLUDING MINIMUM 10 FT WIDE MPO PROJECT ID: 14049 DESCRIPTION: SIDEWALKS AND MINIMUM 12 FT WIDE SHARED-USE PATH MTP REFERENCE: BP2-002, NRSA1-FTW-78 REMARKS: CLARIFY SCOPE AND REMOVE FEDERAL FUNDING Project History: MPO PROJECT ID: 14049 FORT WORTH TARRANT 0902-90-164 CS C HALTOM CITY HALTOM CITY REMARKS: CLARIFY SCOPE AND REMOVE FEDERAL FUNDING REV DATE: 02/2022 MPO PROJECT ID: 14082 TIP RECONSTRUCT AND WIDEN FROM 23 377 ILMITS TO: SH 26 MPO PROJECT ID: 14082 TIP RECONSTRUCT AND WIDEN FROM 2 TO 3 LANES WITH INTERSECTION, SIDEWALK AND MTP REFERENCE: BP2-002, NRSA1-FTW-97, TSMO2-001, TSMO2-002 TRMARKS: DELAY CONSTRUCTION PHASE TO FY2025 IMPO PROJECT ID: 14082 FORT WORTH TARRANT 0902-90-169 CS C FORT WORTH REV DATE: TSMO2-002 FORT WORTH TARRANT 0902-90-169 CS C	FORT WORTH LIMITS FROM: LIMITS TO: TIP DESCRIPTION: REMARKS:	TRINITY BLVD SALADO TRAIL RECONSTRUC INCLUDING MIN	FROM IH 820 T 4 LANE UNDIVI NIMUM 10 FT WID	DED TO 4 LAN E SIDEWALKS	E DIVIDED CONTE S AND MINIMUM 12	EXT SENSITIVE ROADWAY	REV DATE: 02/2022 MPO PROJECT ID: 14057
LIMITS FROM: TRINITY BLVD FROM SALADO TRAIL LIMITS TO: PRECINCT LINE ROAD TP RECONSTRUCT 4 LANE UNDIVIDED TO 4 LANE DIVIDED, INCLUDING MINIMUM 10 FT WIDE DESCRIPTION: SIDEWALKS AND MINIMUM 12 FT WIDE SHARED-USE PATH REMARKS: CLARIFY SCOPE AND REMOVE FEDERAL FUNDING FORT WORTH LIMITS FROM: BROADWAY AVE FROM US 377 LIMITS TO: SH 26 TIP RECONSTRUCT A LANE WIDEN FROM 2 TO 3 LANES WITH INTERSECTION, SIDEWALK AND DESCRIPTION: SIGNAL IMPROVEMENTS TO SIGNAL IMPROVEMENTS REMARKS: DELAY CONSTRUCTION PHASE TO FY2025 FORT WORTH LIMITS FROM: UNIVERSITY DRIVE FROM TRAIL DRIVE LIMITS TO: ROSEDAL BRIDGE FORT WORTH TARRANT 0902-90-169 CS C FORT WORTH LIMITS FROM: UNIVERSITY DRIVE FROM TRAIL DRIVE LIMITS TO: ROSEDALE BRIDGE FORT WORTH LIMITS FROM: UNIVERSITY DRIVE FROM TRAIL DRIVE LIMITS TO: ROSEDALE BRIDGE FORT WORTH LIMITS TO: ROSEDALE BRIDGE TIP PEDESTRIAN IMPROVEMENTS INCLUDING NEW AND WIDENED SIDEWALKS, DESCRIPTION: CROSSWALKS, WAYFINDING SIGNAGE, AND TRAFFIC SIGNALS MED PROJECT ID: 14055 TIP PEDESTRIAN IMPROVEMENTS INCLUDING NEW AND WIDENED SIDEWALKS, DESCRIPTION: CROSSWALKS, WAYFINDING SIGNAGE, AND TRAFFIC SIGNALS MED PROJECT HISTORY: PROJECT HISTORY: PROJEC							Project History:
FORT WORTH TARRANT 0902-90-164 CS C HALTOM CITY HALTOM CITY LIMITS FROM: BROADWAY AVE FROM US 377 REV DATE: 02/2022 LIMITS TO: SH 26 MPO PROJECT ID: 14082 TIP RECONSTRUCT AND WIDEN FROM 2 TO 3 LANES WITH INTERSECTION, SIDEWALK AND MTP REFERENCE: BP2-002, NRSA1-FTW-97, TSM02-001, TSM02-002 REMARKS: DELAY CONSTRUCTION PHASE TO FY2025 Project History: FORT WORTH TARRANT 0902-90-169 CS C FORT WORTH FORT WORTH LIMITS FROM: UNIVERSITY DRIVE FROM TRAIL DRIVE C FORT WORTH FORT WORTH FORT WORTH FORT WORTH LIMITS TO: ROSEDALE BRIDGE MPO PROJECT ID: 14055 MPO PROJECT ID: 14055 TIP PEDESTRIAN IMPROVEMENTS INCLUDING NEW AND WIDENED SIDEWALKS, MPO PROJECT ID: 14055 DESCRIPTION: CROSSWALKS, WAYFINDING SIGNAGE, AND TRAFFIC SIGNALS MTP REFERENCE: BP2-002, TSM02-001, TSM02-002 REMARKS: Project History: Project History: Project History:	FORT WORTH LIMITS FROM: LIMITS TO: TIP DESCRIPTION: REMARKS:	TRINITY BLVD PRECINCT LINI RECONSTRUC SIDEWALKS AN	FROM SALADO T E ROAD T 4 LANE UNDIVI ND MINIMUM 12 F	RAIL DED TO 4 LAN T WIDE SHAR	E DIVIDED, INCLU ED-USE PATH		REV DATE: 02/2022 MPO PROJECT ID: 14049 E
LIMITS FROM: BROADWAY AVE FROM US 377 LIMITS TO: SH 26 TIP RECONSTRUCT AND WIDEN FROM 2 TO 3 LANES WITH INTERSECTION, SIDEWALK AND DESCRIPTION: SIGNAL IMPROVEMENTS REMARKS: DELAY CONSTRUCTION PHASE TO FY2025 FORT WORTH TARRANT 0902-90-169 CS C FORT WORTH LIMITS FROM: UNIVERSITY DRIVE FROM TRAIL DRIVE TIP PEDESTRIAN IMPROVEMENTS INCLUDING NEW AND WIDENED SIDEWALKS, DESCRIPTION: CROSSWALKS, WAYFINDING SIGNAGE, AND TRAFFIC SIGNALS REMARKS: DELAY CONSTRUCTION IN TRAFFIC SIGNALS REMARKS: DELAY CONSTRUCTION PHASE TO FY2025 FORT WORTH TARRANT 0902-90-169 CS C FORT WORTH LIMITS FROM: UNIVERSITY DRIVE FROM TRAIL DRIVE TIP POEDESTRIAN IMPROVEMENTS INCLUDING NEW AND WIDENED SIDEWALKS, DESCRIPTION: CROSSWALKS, WAYFINDING SIGNAGE, AND TRAFFIC SIGNALS REMARKS: CROSSWALKS, WAYFINDING SIGNAGE, AND TRAFFIC SIGNALS CROSSWALKS CROSSWALKS CROSSWALKS, WAYFINDING SIGNAGE, AND TRAFFIC SIGNALS CROSSWALKS CROSSWA							Project History:
FORT WORTH TARRANT 0902-90-169 CS C FORT WORTH FORT WORTH LIMITS FROM: UNIVERSITY DRIVE FROM TRAIL DRIVE FORT WORTH REV DATE: 11/2021 LIMITS TO: ROSEDALE BRIDGE MPO PROJECT ID: 14055 TIP PEDESTRIAN IMPROVEMENTS INCLUDING NEW AND WIDENED SIDEWALKS, DESCRIPTION: MTP REFERENCE: BP2-002, TSMO2-001, TSMO2-002 REMARKS: Project History: Project History:	FORT WORTH LIMITS FROM: LIMITS TO: TIP DESCRIPTION:	BROADWAY AV SH 26 RECONSTRUC	/E FROM US 377 T AND WIDEN FR				REV DATE: 02/2022 MPO PROJECT ID: 14082 MTP REFERENCE: BP2-002, NRSA1-FTW-97, TSMO2-00
FORT WORTH TARRANT 0902-90-169 CS C FORT WORTH FORT WORTH LIMITS FROM: UNIVERSITY DRIVE FROM TRAIL DRIVE REV DATE: 11/2021 LIMITS TO: ROSEDALE BRIDGE MPO PROJECT ID: 14055 TIP PEDESTRIAN IMPROVEMENTS INCLUDING NEW AND WIDENED SIDEWALKS, MTP REFERENCE: BP2-002, TSMO2-001, TSMO2-002 REMARKS: FORT WORTH REVERT Project History:	REMARKS:	DELAY CONST	RUCTION PHASE	TO FY2025			Droject History
	FORT WORTH LIMITS FROM: LIMITS TO: TIP DESCRIPTION: REMARKS:	UNIVERSITY DI ROSEDALE BR PEDESTRIAN II	RIVE FROM TRAI IDGE MPROVEMENTS	L DRIVE) SIDEWALKS,	FORT WORTH REV DATE: 11/2021 MPO PROJECT ID: 14055 MTP REFERENCE: BP2-002, TSMO2-001, TSMO2-002
D.10							Project History:

MONDAY, AUGUS 6:21:05 PM	ST 1, 2022		FY 2021-202	24 TRANSPORTA FORT WORTH	RT WORTH MPO ATION IMPROVEMENT PRO DISTRICT PROJECTS	GRAM	PAGE: 7
DISTRICT	COUNTY	CSJ	HWY	PHASE	PENDIX D CITY	PROJECT SPONSOR	
FORT WORTH LIMITS FROM: LIMITS TO: TIP DESCRIPTION:	IH 820		EBEC DRIVE	C WALKS, INTERS	FORT WORTH		1088
REMARKS:		TO APPENDIX D	OF THE 2021-2	024 TIP/STIP		MTP REFERENCE: BP2-00 TSMO2	02, NRSA1-FTW-81, TSMO2-001, 2-002
						Project History:	
FORT WORTH LIMITS FROM: LIMITS TO: TIP DESCRIPTION: REMARKS:	SOUTH EDGEV RECONSTRUC SIDEWALKS AN	VOOD TERRACE T 2 TO 2 LANES A	RAMEY AVENU S A CONTEXT	SENSITIVE ROA	FORT WORTH HUGHES AVENUE DWAY, INCLUDING	FORT WORTH REV DATE: 08/2021 MPO PROJECT ID: 21 MTP REFERENCE: BP2-00	1091 02, NRSA1-FTW-90
						Project History: RELATED	TO TIP 21033/CSJ 0902-90-223
FORT WORTH LIMITS FROM: LIMITS TO: TIP DESCRIPTION: REMARKS:	WINDOWMERE RECONSTRUC SIDEWALKS AN	STREET T 2 TO 2 LANES A	MILLER AVENU	SENSITIVE ROA	FORT WORTH ROSEDALE STREET DWAY, INCLUDING	FORT WORTH REV DATE: 08/2021 MPO PROJECT ID: 21 MTP REFERENCE: BP2-00	1090 02, NRSA1-FTW-91
						Project History: RELATED	TO TIP 21033/CSJ 0902-90-223
FORT WORTH LIMITS FROM: LIMITS TO: TIP DESCRIPTION:	PLANNING STU ACCESSIBILITY ECONOMIC AN	TO FORMER BU	UNDED BY IH AN ANALYSIS FLER PLACE H TUNITIES, INC	OF ALTERNATI	FORT WORTH US 287 VES TO IMPROVE ROADW, CT THAT WILL ASSESS IC STUDY OF THE E	AY MTP REFERENCE: EJ3-00	4091.1 11, F3-002, F3-012, FT3-007, FT3- D3-001, TR2-005
REMARKS:	ADD PROJECT	TO APPENDIX D	OF THE 2021-2	024 TIP/STIP		Project History: RELATED 1	TO TIP 14091.2/CSJ 0902-90-230
FORT WORTH LIMITS FROM: LIMITS TO:	TARRANT BUTLER HOUS	0902-90-230 ING PROJECT BO		C 35W, IH 30, AND	FORT WORTH US 287	FORT WORTH REV DATE: 08/2021 MPO PROJECT ID: 14	4091.2
TIP DESCRIPTION:	IMPROVE ROAI	DWAY ACCESSIB	LITY TO FORM	IER BUTLER PL4	ACE HISTORIC DISTRICT	F3-012	01, TR2-005, EJ3-001, F3-002, 2, FT1-28.30.2, FT1-5.60.1, FT1- 1, FT3-007, FT3-011, IN1-1.28.1, 28.1
REMARKS:	ADD PROJECT	TO APPENDIX D	OF THE 2021-2	024 TIP/STIP			
						Project History: RELATED 1	TO TIP 14091.1/CSJ 0902-90-229
FORT WORTH LIMITS FROM: LIMITS TO: TIP DESCRIPTION:	DEPLOYMENT TESTING OF FI	OF FLEET OF AU	INIVERSITY OI	EHICLES; ON-DE TION DEVICES A	ARLINGTON INGTON CAMPUS MAND, SHARED SERVICE; IND TELEOPERATIONS TO HICLES		1684.8)1, TT2-002, TT2-003, TT2-004,)5
REMARKS:	ADD PROJECT	TO APPENDIX D	OF THE 2021-2	024 TIP/STIP			
PENDING FHW	A APPROVAL					Project History:	
FORT WORTH LIMITS FROM: LIMITS TO: TIP DESCRIPTION: REMARKS:	ROADS TO 4/6 INTERCHANGE	T 4 TO 6 MAIN LAI LANE CONTINUO	NES; RECONS JS FRONTAGE	E ROADS; RECO	FORT WORTH DISCONTINUOUS FRONTAG NSTRUCT SS 580		3003 3.10.3, TSMO2-001
			JI IIE 2021-2	024 HF/011M		Project History: REGIONAL	10 YEAR PLAN PRO JECT

MONDAY, AUGL 6:21:05 PM	JST 1, 2022		FY 2021-20	24 TRANSPORTA FORT WORTH	RT WORTH MPO ATION IMPROVEMENT PR DISTRICT PROJECTS		PAGE: 8
DISTRICT	COUNTY	CSJ	HWY	PHASE	PENDIX D CITY	PROJECT SPONSOR	
FORT WORTH LIMITS FROM: LIMITS TO: TIP DESCRIPTION: REMARKS:	EXPRESS LAN 4/6 TO 4/6 DIS	CT AND WIDEN 6 IES TO 2/3 CONCU CONTINUOUS FR	TO 8 GENERAL JRRENT EXPR ONTAGE ROAL	ESS LANES, AND D LANES	ARLINGTON S, CONVERT 2 CONCURF RECONSTRUCT EXISTIN NDIX D OF THE 2021-2024	IG MTP REFERENCE: FT1-28.40.3	
						Project History: REGIONAL 10-YEAR PLAN PR RELATED TO TIP 55097/ CSJ	ROJECT; 1068-02-127
FORT WORTH LIMITS FROM: LIMITS TO: TIP DESCRIPTION: REMARKS:		1601-02-028 8. FIELDER ROAD 2 LANE TO 4 LAN		C D MEDIAN	WEATHERFORD	TXDOT-FORT WORTH REV DATE: 07/2020 MPO PROJECT ID: 54004 MTP REFERENCE: NRSA1-FTW-43	
						Project History:	
FORT WORTH LIMITS FROM: LIMITS TO: TIP DESCRIPTION: REMARKS:		ET	FROM AVE K/B		ARLINGTON	TXDOT-FORT WORTH REV DATE: 07/2020 MPO PROJECT ID: 51345 T MTP REFERENCE: AO1-9.20.3, FT1-9.30.1 Project History:	
FORT WORTH	TARRANT	2266-02-148	SH 360	С	ARLINGTON	TXDOT-FORT WORTH	
LIMITS FROM: LIMITS TO: TIP DESCRIPTION:	NORTH OF E F SOUTH OF E F RECONSTRUC	RANDOL MILL RD RANDOL MILL RD	NES AND RAIL		SS AND 4/8 LANE TO 4/8	REV DATE: 08/2021 MPO PROJECT ID: 13008 MTP REFERENCE: FT1-9.30.1, MO3-002	
REMARKS:						Project History:	
FORT WORTH LIMITS FROM: LIMITS TO: TIP DESCRIPTION: REMARKS:		2266-02-150 L IMPROVEMENTS I TO APPENDIX D	8	C 2024 TIP/STIP	ARLINGTON	TXDOT-FORT WORTH REV DATE: 11/2021 MPO PROJECT ID: 13058 MTP REFERENCE: AO1-9.20.1, AO1-9.20.2, A	
FORT WORTH	TARRANT	2266-02-157		C,E	ARLINGTON	NTTA	
LIMITS FROM: LIMITS TO: TIP DESCRIPTION: REMARKS:	TARRANT/ELL CNST 4 TO 8 1 DEBBIE LN TC WISDOM TO H TARRANT/ELL	TARRANT/ELLIS	LETT/CAMP W CO LINE; ADD 4 TOLL LN & 4	4/6 TO 4/6 CONT	BBIE LN; 4 TO 6 TOLL LN FRD FRM SUBLETT/CAMF FRM HERITAGE TO	MTP REFERENCE: FT1-9.40.2, FT1-9.40.3, FT 9.40.5	[1-9.40.4, FT1-
						Project History:	
FORT WORTH LIMITS FROM: LIMITS TO: TIP DESCRIPTION: REMARKS:	US 287 CONSTRUCT	2266-03-006 IS COUNTY LINE 4 TO 6 TOLL LANE RIBUTION PAID BY	ES AND 4 TO 4	C,E CONTINUOUS FR	ARLINGTON	MTP REFERENCE: FT1-9.40.5	
FORT WORTH	TARRANT	2374-05-092	VΔ	С	GRAND PRAIRIE	GRAND PRAIRIE	
LIMITS FROM: LIMITS TO: TIP DESCRIPTION: REMARKS:	ON GREAT SC WESTBOUND WIDEN ROAD		WAY FROM EA ROAD 6 LANES WITH	STBOUND IH 20	GRAND PRAIRIE FRONTAGE ROAD	GRAND PRAIRIE REV DATE: 08/2021 MPO PROJECT ID: 14081 MTP REFERENCE: BP2-002, NRSA1-FTW-80	
					D.12	Project History:	·
					D.12		

MONDAY, AUGU 6:21:05 PM	ST 1, 2022		FY 2021-2	DALLAS-FORT 2024 TRANSPORTATION FORT WORTH DIS APPEI	ON IMPROVEMENT TRICT PROJECTS		PAGE: 9
DISTRICT	COUNTY	CSJ	HWY	PHASE	CITY	PROJECT SPONSOR	
FORT WORTH LIMITS FROM: LIMITS TO: TIP DESCRIPTION: REMARKS:	TO COOPER S	SS BLVD NTY LINE CONTINUOUS EB STREET; ON EB IH JE TO COMMERCIA	20 EXIT TO E	C INTAGE ROADS ON II IARDIN ROAD (FRON MENTS DURING STO	AGE ROAD) IMPRO		T1-30.70.1
						Project History: REGIONAL 10-YEAR PLAN PRO RELATED TO TIP 13027.1/CSJ)JECT; 2374-05-084
FORT WORTH LIMITS FROM: LIMITS TO: TIP DESCRIPTION: REMARKS:	REALIGNMEN REALIGNED II	N OF US 81/287 A	F FM 1810 GRADE SEF US 81/287 &		DECATUR NING WALLS AT	TXDOT-FORT WORTH REV DATE: 02/2021 MPO PROJECT ID: 13004.1 MTP REFERENCE: NRSA1-FTW-65, TSMO2-00	01
						Project History: REGIONAL 10-YEAR PLAN PRO RELATED TO TIP 13004.2/CSJ AND 13004.3/CSJ 0013-09-012)JECT; 0013-07-083

Environmental Clearance Projects Dallas District



North Central Texas Council of Governme

			1 1 2021-2024	DALLAS DISTRIC		GRAM PAGE: 1
DISTRICT	COUNTY	CSJ	HWY	APPEN PHASE		PROJECT SPONSOR
iallas Imits from: Imits to: Ip Escription:	INDEPENDEN	0000-18-027 RD FROM COIT RI CE PKWY 2 LANES TO 4 LAN	0	С	FRISCO	FRISCO REV DATE: 07/2020 MPO PROJECT ID: 83112 MTP REFERENCE: NRSA1-DAL-167
EMARKS:	LOCAL CONTR	RIBUTION PAID BY	FRISCO		l	Project History:
DALLAS LIMITS FROM: LIMITS TO: TIP	MERRITT RD	0000-18-071 D FROM TOLER RI 2 LANES TO 4 LAN	0	С	ROWLETT	ROWLETT REV DATE: 07/2020 MPO PROJECT ID: 83030
DESCRIPTION: REMARKS:		RIBUTION PAID BY				MTP REFERENCE: NRSA1-DAL-165
					l	Project History:
Dallas Imits from: Imits to: Iip Description:	US 75	0000-18-082 OUNTY OUTER LOO HEMATIC FOR ROV	OP FROM DENTC	E DN COUNTY LINE	VARIOUS	COLLIN CO REV DATE: 07/2020 MPO PROJECT ID: 84149 MTP REFERENCE: FT1-110.10.1, FT1-110.20.1, FT3-008
REMARKS:	LOCAL CONTR	RIBUTION PAID BY	COLLIN COUNTY	/	1	Project History:
DALLAS LIMITS FROM: LIMITS TO: TIP DESCRIPTION: REMARKS:	SH 360/SUBLE CONSTRUCT	0000-18-107 CONNECTOR FRO ETT ROAD 0 TO 4 TOLLED CO RIBUTION PAID BY	M PGBT (SH 161)		VARIOUS	NTTA REV DATE: 07/2020 MPO PROJECT ID: 84157 MTP REFERENCE: FT1-39.10.1
						Project History:
DALLAS LIMITS FROM: LIMITS TO: TIP DESCRIPTION: REMARKS:	DISCONTINUC	0009-11-129 RIVE CT 8 TO 8 GENERA DUS TO 4/6 LANE C NJECT FROM APPE	L PURPOSE LAN	ONTAGE ROADS	VARIOUS RUCT 4/6 LANE	TXDOT-DALLAS REV DATE: 07/2020 MPO PROJECT ID: 13043 MTP REFERENCE: AO1-28.80.1, AO1-28.80.2
						Project History: REGIONAL 10 YEAR PLAN PROJECT
DALLAS LIMITS FROM: LIMITS TO: TIP DESCRIPTION:			0 GENERAL PUR		VARIOUS RECONSTRUCT 4/6 S	TXDOT-DALLAS REV DATE: 02/2022 MPO PROJECT ID: 13043.1 MTP REFERENCE: FT1-28.60.3
REMARKS:	REVISE LIMITS	S AND SCOPE			1	Project History: REGIONAL 10-YEAR PLAN PROJECT
	DALLAS	0009-11-254	IH 30	С	DALLAS	TXDOT-DALLAS
DALLAS	IH 35E			ND RECONSTRUC	T AND WIDEN 0/6 LANE	REV DATE: 02/2021 MPO PROJECT ID: 13030
DALLAS LIMITS FROM: LIMITS TO: TIP DESCRIPTION:	DISCONTINUC	CT & WIDEN 6 TO 1 DUS TO 2/8 LANE D		FRONTAGE ROAD	-	MTP REFERENCE: FT1-28.60.1, FT1-28.60.2
LIMITS FROM: LIMITS TO: FIP	RECONSTRUC			FRONTAGE ROAD		Project History: REGIONAL 10-YEAR PLAN PROJECT
LIMITS FROM: LIMITS TO: FIP DESCRIPTION:	COLLIN SH 121 CR 375		SH 5	E,R	MELISSA	· · · · · · · · · · · · · · · · · · ·

			FY 2021-	DALLAS DIST	TION IMPROVEMENT PR RICT PROJECTS ENDIX D	OGRAM PAGE: 2
DISTRICT	COUNTY	CSJ	HWY	PHASE	CITY	PROJECT SPONSOR
DALLAS LIMITS FROM: LIMITS TO: TIP DESCRIPTION:	COLLIN SPUR 399 SOUTH OF CR RECONSTRUC ROADWAY			C VIDED ROADWAY T	MCKINNEY O 4/6 LANE DIVIDED URE	MTP REFERENCE: RSA1-1.680.225, RSA1-1.680.250,
REMARKS:						RSA1-1.680.275, RSA1-1.680.300 Project History: REGIONAL 10-YEAR PLAN PROJECT;
						RELATED TO 13026.2/CSJ 0047-04-030
DALLAS LIMITS FROM: LIMITS TO: TIP DESCRIPTION:		0047-07-219 IN COUNTY LINE RAMPS STUDY (E NTY PORTION)	VARIOUS	TXDOT-DALLAS REV DATE: 07/2020 MPO PROJECT ID: 20217 MTP REFERENCE: AO1-23.50.1, FT3-014
REMARKS:	RTR 121-DA2					
						Project History: PLANNING CSJ 0047-07-908
DALLAS LIMITS FROM: LIMITS TO: TIP	COLLIN SOUTH OF FM SPUR 399				MCKINNEY 4 LANE DIVIDED URBAN	TXDOT-DALLAS REV DATE: 07/2020 MPO PROJECT ID: 13010
DESCRIPTION: REMARKS:		TIMATE 6 LANES		DED ROADWAT TO		MTP REFERENCE: RSA1-1.680.310
-						Project History: REGIONAL 10-YEAR PLAN PROJECT
DALLAS LIMITS FROM: LIMITS TO:		SON COUNTY LI	NE)			TXDOT-DALLAS REV DATE: 07/2020 MPO PROJECT ID: 20084
DESCRIPTION:		NE TO 4/6 LANE			Y AND RECONSTRUCT	MTP REFERENCE: FT1-23.10.1
						Project History:
DALLAS LIMITS FROM: LIMITS TO:	ELLIS US 77 SOUTH US 77 NORTH	0048-04-090		E	WAXAHACHIE	TXDOT-DALLAS REV DATE: 07/2020 MPO PROJECT ID: 55092
TIP DESCRIPTION:				RAMP MODIFICATI)FLAND/STERRET RD), 4 ONS	
REMARKS						MTP REFERENCE: FT1-7.100.5, IN1-1.7.1, IN1-7.508.1, IN 7.509.1, IN1-7.512.1
REMARKS:						
DALLAS LIMITS FROM: LIMITS TO:	ELLIS US 77 SOUTH US 77 NORTH BECONSTRUC	0048-04-096		R		7.509.1, IN1-7.512.1 Project History: PREVIOUS PLANNING CSJ 0048-04-912; ROW CSJ 0048-04-096 TXDOT-DALLAS REV DATE: 07/2020 MPO PROJECT ID: 55092
DALLAS LIMITS FROM: LIMITS TO: TIP	US 77 SOUTH US 77 NORTH RECONSTRUC	0048-04-096 CT 4 INTERCHAN	GES (BUS 287) FLAND/STERRET RD), 4	7.509.1, IN1-7.512.1 Project History: PREVIOUS PLANNING CSJ 0048-04-912; ROW CSJ 0048-04-096 TXDOT-DALLAS REV DATE: 07/2020 MPO PROJECT ID: 55092
REMARKS: DALLAS LIMITS FROM: LIMITS TO: TIP DESCRIPTION: REMARKS:	US 77 SOUTH US 77 NORTH RECONSTRUC	0048-04-096 CT 4 INTERCHAN	GES (BUS 287	7/US 287 BYPASS/LC) FLAND/STERRET RD), 4	7.509.1, IN1-7.512.1 Project History: PREVIOUS PLANNING CSJ 0048-04-912; ROW CSJ 0048-04-096 TXDOT-DALLAS REV DATE: 07/2020 MPO PROJECT ID: 55092 LN MTP REFERENCE: FT1-7.100.5, IN1-1.7.1, IN1-7.508.1, IN 7.509.1, IN1-7.512.1
DALLAS LIMITS FROM: LIMITS TO: TIP DESCRIPTION: REMARKS:	US 77 SOUTH US 77 NORTH RECONSTRUC DISCON TO 4/6	0048-04-096 CT 4 INTERCHAN 6 LN CONTINUOL	GES (BUS 287 JS FRTG RD &	7/US 287 BYPASS/LC RAMP MODIFICATI	DFLAND/STERRET RD), 4 ONS	7.509.1, IN1-7.512.1 Project History: PREVIOUS PLANNING CSJ 0048-04-912; ROW CSJ 0048-04-096 TXDOT-DALLAS REV DATE: 07/2020 MPO PROJECT ID: 55092 LN MTP REFERENCE: FT1-7.100.5, IN1-1.7.1, IN1-7.508.1, IN 7.509.1, IN1-7.512.1 Project History: RELATED TO CSJ 0048-04-090
DALLAS LIMITS FROM: LIMITS TO: TIP DESCRIPTION: REMARKS: DALLAS LIMITS FROM: LIMITS TO:	US 77 SOUTH US 77 NORTH RECONSTRUC DISCON TO 4/6 DENTON SOUTH OF FM CRAWFORD R	0048-04-096 CT 4 INTERCHAN 6 LN CONTINUOL 0081-03-047 1171 COAD	GES (BUS 287 JS FRTG RD 8 US 377	VUS 287 BYPASS/LC RAMP MODIFICATI	OFLAND/STERRET RD), 4 ONS ARGYLE	7.509.1, IN1-7.512.1 Project History: PREVIOUS PLANNING CSJ 0048-04-912; ROW CSJ 0048-04-096 TXDOT-DALLAS REV DATE: 07/2020 MPO PROJECT ID: 55092 LN MTP REFERENCE: FT1-7.100.5, IN1-1.7.1, IN1-7.508.1, IN 7.509.1, IN1-7.512.1 Project History: RELATED TO CSJ 0048-04-090 TXDOT-DALLAS REV DATE: 07/2020 MPO PROJECT ID: 20115
DALLAS LIMITS FROM: LIMITS TO: TIP DESCRIPTION: REMARKS: DALLAS LIMITS FROM: LIMITS TO: TIP DESCRIPTION:	US 77 SOUTH US 77 NORTH RECONSTRUC DISCON TO 4/6 DENTON SOUTH OF FM CRAWFORD R	0048-04-096 CT 4 INTERCHAN 6 LN CONTINUOL 0081-03-047 1171 COAD	GES (BUS 287 JS FRTG RD 8 US 377	VUS 287 BYPASS/LC RAMP MODIFICATI	DFLAND/STERRET RD), 4 ONS	7.509.1, IN1-7.512.1 Project History: PREVIOUS PLANNING CSJ 0048-04-912; ROW CSJ 0048-04-096 TXDOT-DALLAS REV DATE: 07/2020 MPO PROJECT ID: 55092 LN MTP REFERENCE: FT1-7.100.5, IN1-1.7.1, IN1-7.508.1, IN 7.509.1, IN1-7.512.1 Project History: RELATED TO CSJ 0048-04-090 TXDOT-DALLAS REV DATE: 07/2020 MPO PROJECT ID: 20115
DALLAS LIMITS FROM: LIMITS TO: TIP DESCRIPTION:	US 77 SOUTH US 77 NORTH RECONSTRUC DISCON TO 4/6 DENTON SOUTH OF FM CRAWFORD RECONSTRUC	0048-04-096 CT 4 INTERCHAN 6 LN CONTINUOL 0081-03-047 1171 COAD	GES (BUS 287 JS FRTG RD 8 US 377	VUS 287 BYPASS/LC RAMP MODIFICATI	OFLAND/STERRET RD), 4 ONS ARGYLE	7.509.1, IN1-7.512.1 Project History: PREVIOUS PLANNING CSJ 0048-04-912; ROW CSJ 0048-04-096 TXDOT-DALLAS REV DATE: 07/2020 MPO PROJECT ID: 55092 LN MTP REFERENCE: FT1-7.100.5, IN1-1.7.1, IN1-7.508.1, IN 7.509.1, IN1-7.512.1 Project History: RELATED TO CSJ 0048-04-090 TXDOT-DALLAS REV DATE: 07/2020 MPO PROJECT ID: 20115 AN
DALLAS LIMITS FROM: LIMITS TO: TIP DESCRIPTION: REMARKS: DALLAS LIMITS FROM: LIMITS TO: TIP DESCRIPTION: REMARKS: DALLAS LIMITS FROM: LIMITS FROM: LIMITS TO:	US 77 SOUTH US 77 NORTH RECONSTRUC DISCON TO 4/6 DENTON SOUTH OF FM CRAWFORD R RECONSTRUC RTR 121-DE1 DENTON CRAWFORD R NORTH OF HIC	0048-04-096 CT 4 INTERCHAN 6 LN CONTINUOL 0081-03-047 1171 COAD CT AND WIDEN R 0081-03-054 CKORY CREEK	GES (BUS 287 JS FRTG RD 8 US 377 OADWAY FRO	/US 287 BYPASS/LC RAMP MODIFICATI C DM 2 LANE RURAL T E	OFLAND/STERRET RD), 4 ONS ARGYLE TO 4 LANE DIVIDED URB/ VARIOUS	7.509.1, IN1-7.512.1 Project History: PREVIOUS PLANNING CSJ 0048-04-912; ROW CSJ 0048-04-096 TXDOT-DALLAS REV DATE: 07/2020 MPO PROJECT ID: 55092 HLN MTP REFERENCE: FT1-7.100.5, IN1-1.7.1, IN1-7.508.1, IN 7.509.1, IN1-7.512.1 Project History: RELATED TO CSJ 0048-04-090 TXDOT-DALLAS REV DATE: 07/2020 MPO PROJECT ID: 20115 AN MTP REFERENCE: RSA1-1.540.230
DALLAS LIMITS FROM: LIMITS TO: TIP DESCRIPTION: REMARKS: DALLAS LIMITS FROM: LIMITS TO: TIP DESCRIPTION: REMARKS: DALLAS LIMITS FROM:	US 77 SOUTH US 77 NORTH RECONSTRUC DISCON TO 4/6 DENTON SOUTH OF FM CRAWFORD RE RECONSTRUC RTR 121-DE1 DENTON CRAWFORD RE NORTH OF HIC RECONSTRUC	0048-04-096 CT 4 INTERCHAN 6 LN CONTINUOL 0081-03-047 1171 COAD CT AND WIDEN R 0081-03-054 CKORY CREEK	GES (BUS 287 JS FRTG RD 8 US 377 OADWAY FRO US 377 LANE RURAL	YUS 287 BYPASS/LC RAMP MODIFICATI C DM 2 LANE RURAL T E HIGHWAY TO 6 LAN	OFLAND/STERRET RD), 4 ONS ARGYLE TO 4 LANE DIVIDED URB/ VARIOUS	7.509.1, IN1-7.512.1 Project History: PREVIOUS PLANNING CSJ 0048-04-912; ROW CSJ 0048-04-096 TXDOT-DALLAS REV DATE: 07/2020 MPO PROJECT ID: 55092 HLN MTP REFERENCE: FT1-7.100.5, IN1-1.7.1, IN1-7.508.1, IN 7.509.1, IN1-7.512.1 Project History: RELATED TO CSJ 0048-04-090 TXDOT-DALLAS REV DATE: 07/2020 MPO PROJECT ID: 20115 AN MTP REFERENCE: RSA1-1.540.230 Project History: DENTON CO REV DATE: 07/2020

6:20:21 PM	IST 1, 2022		FY 2021-202	24 TRANSPORTAT DALLAS DIST	TWORTH MPO ION IMPROVEMENT PROC RICT PROJECTS	GRAM PAGE: 3
DISTRICT	COUNTY	CSJ	HWY	PHASE	ENDIX D CITY	PROJECT SPONSOR
DALLAS LIMITS FROM: LIMITS TO: TIP DESCRIPTION:		T AND WIDEN 2	LANE RURAL HI		VARIOUS E DIVIDED URBAN	DENTON CO REV DATE: 07/2020 MPO PROJECT ID: 55004 MTP REFERENCE: RSA1-1.540.220
REMARKS:	LOCAL CONTR	IBUTION PAID B	Y DENTON COU	NTY		Draioat History
DALLAS LIMITS FROM: LIMITS TO: TIP DESCRIPTION: REMARKS:	N CR 60/CR 107		A _)	E,R GHWAY TO 4 LAN	VARIOUS E DIVIDED URBAN	Project History: TXDOT-DALLAS REV DATE: 07/2020 MPO PROJECT ID: 54023 MTP REFERENCE: RSA1-1.605.200
						Project History:
DALLAS LIMITS FROM: LIMITS TO: TIP DESCRIPTION: REMARKS:	ELLIS S. CENTRAL ST DALLAS/ELLIS DRAINAGE IMP			E,R DADS	FERRIS	TXDOT-DALLAS REV DATE: 07/2018 MPO PROJECT ID: 55231 MTP REFERENCE: MO3-001
						Project History:
DALLAS LIMITS FROM: LIMITS TO: TIP	ELLIS AT FM 664 CONSTRUCT IN	0092-03-053 NTERCHANGE	IH 45	С	FERRIS	TXDOT-DALLAS REV DATE: 08/2021 MPO PROJECT ID: 13029
DESCRIPTION: REMARKS:	ADD PROJECT	TO APPENDIX D	O OF THE 2021-2	024 TIP/STIP	i	MTP REFERENCE: IN1-27.560.1 Project History: REGIONAL 10 YEAR PLAN PROJECT
DALLAS LIMITS FROM: LIMITS TO: TIP DESCRIPTION: REMARKS:		0092-04-075 N IMPROVEMENT NDIX D OF THE 2	TS AND RAMP M		ENNIS	TXDOT-DALLAS REV DATE: 05/2022 MPO PROJECT ID: 14089.1 MTP REFERENCE: NRSA1-27.40.3, TSMO2-001
PENDING FHW	VA APPROVAL					Project History: RELATED TO TIP 14089/CSJ 0092-04-077 AND TIP 14089.3/CSJ 0092-05-053
DALLAS LIMITS FROM: LIMITS TO: TIP DESCRIPTION: REMARKS:	BRIDGE AT FM		UCT 2/6 TO 2/6 F		ENNIS LANES, RECONSTRUCT	TXDOT-DALLAS REV DATE: 05/2022 MPO PROJECT ID: 14089.3 MTP REFERENCE: NRSA1-27.40.3
	VA APPROVAL				i	Project History: RELATED TO TIP 14089/CSJ 0092-04-077
PENDING FHW						AND TIP 14089.1/CSJ 0092-04-075
PENDING FHW DALLAS LIMITS FROM: LIMITS TO: TIP DESCRIPTION: REMARKS:	LANE DISCONT	TY LINE GENERAL PURP	OSE LANES, 2 T	OUS FRONTAGE F	VARIOUS ED-C, RECONSTRUCT 4/6 ROADS & EXISTING 4 LANI	TXDOT-DALLAS REV DATE: 07/2020 MPO PROJECT ID: 55035
DALLAS LIMITS FROM: LIMITS TO: TIP DESCRIPTION:	WEST OF SH 3 DALLAS COUN WIDEN 6 TO 8 0 LANE DISCONT	60 TY LINE GENERAL PURP FINUOUS TO 4/6	OSE LANES, 2 T	O 6 HOV/MANAGE OUS FRONTAGE F	D-C, RECONSTRUCT 4/6	TXDOT-DALLAS REV DATE: 07/2020 MPO PROJECT ID: 55035
DALLAS LIMITS FROM: LIMITS TO: TIP DESCRIPTION:	WEST OF SH 3 DALLAS COUN WIDEN 6 TO 8 (LANE DISCONT COLLECTOR D DALLAS WEST OF SH 1 0.66 MILES WE WIDEN 6 TO 8 (60 TY LINE GENERAL PURP FINUOUS TO 4/6 ISTRIBUTOR FR 0094-03-120 61 ST OF SL 12	OSE LANES, 2 T LANE CONTINU OM SH 360 TO II SH 183	O 6 HOV/MANAGE DUS FRONTAGE F NTL PKWY E,R E,R	D-C, RECONSTRUCT 4/6	TXDOT-DALLAS REV DATE: 07/2020 MPO PROJECT ID: 55035 E MTP REFERENCE: FT1-22.10.1, FT1-22.20.1 Project History: TXDOT-DALLAS REV DATE: 07/2020 MPO PROJECT ID: 55032

MONDAY, AUGU 6:20:21 PM	JST 1, 2022		FY 2021-2024	DALLAS DISTR	ON IMPROVEMENT PRO	GRAM	PAGE: 4
DISTRICT	COUNTY	CSJ	HWY	PHASE	NDIX D CITY	PROJECT SPONSOR	
DALLAS LIMITS FROM: LIMITS TO: TIP DESCRIPTION: REMARKS:		OF SL 12 NE TO 4/8 LANE C	SH 183 ONTINUOUS FRO L 12/SH 183/SH 11		IRVING	TXDOT-DALLAS REV DATE: 07/2020 MPO PROJECT ID: 54129 MTP REFERENCE: FT1-22.30.1, FT1-2 IN1-17.12.1, IN1-12	
						Project History: RELATED TO TIP 5412	9.2/CSJ 0094-03-124
DALLAS LIMITS FROM: LIMITS TO: TIP DESCRIPTION: REMARKS:	DALLAS 0.66 MILES WE 1 MILE EAST C WIDEN 2 TO 4	0F SL 12	SH 183 OV/MANAGED LAI	E,R NES	IRVING	TXDOT-DALLAS REV DATE: 07/2020 MPO PROJECT ID: 54129.2 MTP REFERENCE: FT1-22.30.1, FT1-2	
						Project History: RELATED TO TIP 5412	9/CSJ 0094-03-121
DALLAS LIMITS FROM: LIMITS TO: TIP DESCRIPTION: REMARKS:	DALLAS WEST OF SH ² 0.66 MILES WE WIDEN 2/4 TO	ST OF SL 12	SH 183 HOV/MANAGED L	E,R ANES	IRVING	TXDOT-DALLAS REV DATE: 07/2020 MPO PROJECT ID: 55032.2 MTP REFERENCE: FT1-22.30.1	2/201022122
						Project History: RELATED TO TIP 5503	2/CSJ 0094-03-120
DALLAS LIMITS FROM: LIMITS TO: TIP DESCRIPTION: REMARKS:	RECONSTRUC	ELM FORK TRIN	ITY RIVER BRIDGE	ONCURRENT MA	IRVING NAGED LANES, AND 4/6 MATE)	TXDOT-DALLAS REV DATE: 07/2020 MPO PROJECT ID: 53198 MTP REFERENCE: FT1-22.40.2	
						Project History:	
DALLAS LIMITS FROM: LIMITS TO: TIP DESCRIPTION: REMARKS:	WEST OF IH 3 RECONSTRUC	5E CT AND WIDEN 6/8	TY RIVER BRIDGE	S & RECONSTRU	IRVING ICT 4/6 DISCONTINUOUS	TXDOT-DALLAS REV DATE: 07/2020 MPO PROJECT ID: 54072 MTP REFERENCE: FT1-22.40.2, FT1-2 Project History: RELATED TO TIP 5407	
DALLAS	DALLAS	0094-07-046		E,R	IRVING	TXDOT-DALLAS	
LIMITS FROM: LIMITS TO: TIP DESCRIPTION:	WEST OF IH 3	5E	TY RIVER BRIDGE			REV DATE: 07/2020 MPO PROJECT ID: 54072.2 MTP REFERENCE: FT1-22.40.2, FT1-2	22.40.3
REMARKS:						Project History: RELATED TO TIP 5407	2/CSJ 0094-07-045
DALLAS LIMITS FROM: LIMITS TO: TIP DESCRIPTION: REMARKS:	DALLAS EAST OF BELT LAWSON RD RECONSTRUC FRONTAGE RO CLARIFY LIMIT	CT AND WIDEN 4 ⁻ DADS		C AND 2/4 TO 4/6 L	SUNNYVALE	TXDOT-DALLAS REV DATE: 11/2020 MPO PROJECT ID: 53110 MTP REFERENCE: FT1-32.10.3 Project History: REGIONAL 10 YEAR P	
DALLAS LIMITS FROM: LIMITS TO: TIP DESCRIPTION: REMARKS:		LINE RD T AND WIDEN 4 DADS AND RECO			MESQUITE /6 LANE CONTINUOUS	TXDOT-DALLAS REV DATE: 11/2020 MPO PROJECT ID: 53109 MTP REFERENCE: FT1-32.10.1, FT1-3	
						Project History: REGIONAL 10 YEAR P	LAN PROJECT

MONDAY, AUGU 6:20:21 PM	JST 1, 2022		FY 2021-20	24 TRANSPORTAT DALLAS DISTI	TWORTH MPO ION IMPROVEMENT PROC RICT PROJECTS	GRAM	PAGE: 5
DISTRICT	COUNTY	CSJ	HWY	PHASE	ENDIX D CITY	PROJECT SPONSOR	
DALLAS LIMITS FROM: LIMITS TO:	ELLIS ON BUS 287S/	0172-12-007 ENNIS AVE AT U		С	ENNIS	TXDOT-DALLAS REV DATE: 11/2021 MPO PROJECT ID:	14028
TIP DESCRIPTION:	CONSTRUCT		TION AT THE INT	ERSECTION OF B	US 287S/ENNIS AVE AND	MTP REFERENCE: FP	2-120, FP3-001, FP3-013, MO3-002, MO2-001
REMARKS:	ADD PROJEC	T TO APPENDIX [OF THE 2021-2	024 TIP/STIP	1		
					-	Project History:	
DALLAS LIMITS FROM: LIMITS TO:	DENTON US 77 (NORTH SOUTH OF BE	LZ ROAD		С	VARIOUS	TXDOT-DALLAS REV DATE: 11/2021 MPO PROJECT ID:	55197
TIP DESCRIPTION: REMARKS:	AND RECONS		EN 4 TO 4/6 LAN	E FRONTAGE RO	H RAMP MODIFICATIONS ADS	MTP REFERENCE: FT	1-3.10.1, FT1-3.20.1
					İ	Project History: REGION	IAL 10 YEAR PLAN PROJECT
DALLAS LIMITS FROM: LIMITS TO:	DENTON SOUTH OF BE COOKE COUN		IH 35	С	SANGER	TXDOT-DALLAS REV DATE: 02/2021 MPO PROJECT ID:	55197.2
TIP DESCRIPTION: REMARKS:	AND RECONS	TRUCT AND WID	EN 4 TO 4/6 LAN	E FRONTAGE RO	H RAMP MODIFICATIONS ADS NDIX D OF THE 2021-2024	MTP REFERENCE: FT	1-3.10.1
					ļ	Project History:	
DALLAS LIMITS FROM: LIMITS TO:	DENTON US 380 US 77 NORTH	0195-03-087 OF DENTON	IH 35	С	DENTON	TXDOT-DALLAS REV DATE: 07/2020 MPO PROJECT ID:	55198
TIP DESCRIPTION: REMARKS:	AND 4 LANE T	CT AND WIDEN 4 O 4/6 LANE FROM T TO APPENDIX D	NTAGE ROADS		H RAMP MODIFICATIONS	MTP REFERENCE: FT	1-3.20.1, FT1-3.20.2
					l	Project History: REGION	NAL 10-YEAR PLAN PROJECT
DALLAS LIMITS FROM: LIMITS TO:	DENTON IH 35W US 380	0195-03-090	IH 35	С	DENTON	TXDOT-DALLAS REV DATE: 07/2020 MPO PROJECT ID:	13033.3
TIP DESCRIPTION: REMARKS:		CT INTERCHANGI T TO APPENDIX [3 4 TO 4/8 LANE FR 024 TIP/STIP	ONTAGE ROADS	MTP REFERENCE: FT	1-3.20.3, IN1-3.5.1
					i	Project History: REGION	NAL 10-YEAR PLAN PROJECT
DALLAS LIMITS FROM: LIMITS TO:	DENTON TURBEVILLE F US 77			E,R	VARIOUS	TXDOT-DALLAS REV DATE: 07/2020 MPO PROJECT ID:	25033.1
TIP DESCRIPTION: REMARKS:		ITERIM REVERSI		IES TO 8 GP LANE URRENT MANAGE	S; RECONSTRUCT AND D LANES FROM	MTP REFERENCE: FT	1-7.10.3, FT1-7.10.4, FT1-7.10.5
-						Project History:	
DALLAS LIMITS FROM: LIMITS TO:	DENTON SOUTH OF MA SOUTH OF SL		IH 35E	С	DENTON	TXDOT-DALLAS REV DATE: 07/2020 MPO PROJECT ID:	25033.3
TIP DESCRIPTION: REMARKS:	RECONSTRUC	CT GRADE SEPA	RATION AND EX	ISTING 4 TO 4 LAN	E FRONTAGE ROADS	MTP REFERENCE: FT	1-7.10.4, TSMO2-001, MO3-002
					i	Project History: REGION	NAL 10-YEAR PLAN PROJECT
DALLAS LIMITS FROM: LIMITS TO:	DENTON DALLAS COUN FM 407	0196-02-124 NTY LINE	IH 35E	E,R	VARIOUS	TXDOT-DALLAS REV DATE: 07/2020 MPO PROJECT ID:	13033
TIP DESCRIPTION: REMARKS:	SH 121); RCNS	ST 8 TO 8 GP LNS	(SH 121 TO FM	407); RCNST 2/6 T	S CD LANES (DALLAS C/L O 2/8 CONT FRTG (FM 407 /SH 121 TO DALLAS C/L)		1-7.10.6, FT1-7.20.1
						Project History: REGION	AL 10-YEAR PLAN PROJECT
					D.21		

MONDAY, AUGU 6:20:21 PM	ST 1, 2022		FY 2021-202	24 TRANSPORTAT DALLAS DIST	T WORTH MPO ION IMPROVEMENT PRO RICT PROJECTS	GRAM	PAGE: 6
DISTRICT	COUNTY	CSJ	HWY	APPI PHASE	ENDIX D CITY	PROJECT SPONSOR	
DALLAS LIMITS FROM: LIMITS TO: TIP DESCRIPTION: REMARKS:	2 LANE REVER	T EXISTING 4 GE	ENERAL PURPO E CONCURREN	T MANAGEÒ LANE	VARIOUS ILY); WIDEN AND CONVEF S; WIDEN 4/6 LANE	TXDOT-DALLAS REV DATE: 07/2020 MPO PROJECT ID: 25033.2 RT MTP REFERENCE: FT1-7.10.5	
						Project History: REGIONAL 10-YE	AR PLAN PROJECT
DALLAS LIMITS FROM: LIMITS TO: TIP DESCRIPTION: REMARKS:	DENTON AT CORPORAT RECONSTRUC NO CHANGE			C ISTING 4 TO 4 LAN	DENTON	TXDOT-DALLAS REV DATE: 02/2021 MPO PROJECT ID: 13033.4 MTP REFERENCE: TSMO2-001,	
					i	Project History: REGIONAL 10-YE	AR PLAN PROJECT
DALLAS LIMITS FROM: LIMITS TO: TIP DESCRIPTION: REMARKS:	DENTON AT BS 121 RECONSTRUC NO CHANGE	0196-02-127 T GRADE SEPAR		C ISTING 4 TO 4 LAN	VARIOUS IE FRONTAGE ROADS	TXDOT-DALLAS REV DATE: 02/2021 MPO PROJECT ID: 13033.2 MTP REFERENCE: TSMO2-001,	
-					i	Project History: REGIONAL 10-YE	AR PLAN PROJECT
DALLAS LIMITS FROM: LIMITS TO: TIP DESCRIPTION: REMARKS:		T 10 TO 10 GENE	ERAL PURPOSE	E LANES AND REC IS FRONTAGE RO	DALLAS ONSTRUCT AND ADD 2/6 ADS	TXDOT-DALLAS REV DATE: 07/2020 MPO PROJECT ID: 55061 MTP REFERENCE: FT1-7.60.6, F Project History: LOWEST STEMM TO TIP 55061.2/C	IONS PHASE 2; RELATED
DALLAS LIMITS FROM: LIMITS TO: TIP DESCRIPTION: REMARKS:	DALLAS LOMBARDY LA SPUR 482 (STC CONSTRUCT 0	OREY RD)		E,R) RAMP MODIFICA	DALLAS	TXDOT-DALLAS REV DATE: 07/2020 MPO PROJECT ID: 52201 MTP REFERENCE: FT1-7.50.1, N	
DALLAS LIMITS FROM: LIMITS TO: TIP DESCRIPTION: REMARKS:	ROYAL LANE A PEDESTRIAN I	NEW 0 TO 2 LANE	E FRONTAGE RO ND FROM WALN ALONG WALNU	IUT HILL LANE TO IT HILL LANE	DALLAS ND FROM MANANA DR TO MANANA DR AND	DALLAS CO REV DATE: 07/2020 MPO PROJECT ID: 83259 D MTP REFERENCE: NRSA1-7.40.	1, BP2-002
						Project History:	
DALLAS LIMITS FROM: LIMITS TO: TIP DESCRIPTION:	DALLAS NORTH OF OA SH 183 RECONSTRUC 4/6 LANE FROM	T EXISTING 10 G		E,R DSE LANES AND F	DALLAS RECONSTRUCT EXISTING	TXDOT-DALLAS REV DATE: 07/2020 MPO PROJECT ID: 55062 MTP REFERENCE: FT1-7.60.1, F 7.60.4, FT1-7	
REMARKS:						Project History: LOWER STEMMO 55062.2/CSJ 0196	
DALLAS LIMITS FROM: LIMITS TO: TIP DESCRIPTION: REMARKS:	DALLAS IH 30 NORTH OF OA CONSTRUCT 2	0196-03-285 K LAWN AVE ? REVERSIBLE M		E,R	DALLAS	TXDOT-DALLAS REV DATE: 07/2020 MPO PROJECT ID: 55061.2 MTP REFERENCE: FT1-7.60.6, F	

MONDAY, AUGU 6:20:21 PM	ST 1, 2022		FY 2021-2	2024 TRANSPORTAT DALLAS DIST	T WORTH MPO FION IMPROVEMENT PRO RICT PROJECTS	GRAM	PAGE: 7
DISTRICT	COUNTY	CSJ	HWY	PHASE	ENDIX D CITY	PROJECT SPONSOR	
DALLAS LIMITS FROM: LIMITS TO: TIP DESCRIPTION: REMARKS:	DALLAS NORTH OF OAK SH 183 CONSTRUCT 0			E,R D LANES	DALLAS	TXDOT-DALLAS REV DATE: 07/2020 MPO PROJECT ID: 55062.2 MTP REFERENCE: FT1-7.60.6, FT1-7.70	0.1
						Project History: RELATED TO TIP 55062	/CSJ 0196-03-266
DALLAS LIMITS FROM: LIMITS TO: TIP DESCRIPTION:		AND WIDEN FI	REEWAY FRO		DALLAS TH AUXILIARY LANE AND OPTIMIZATION FROM LAK		6.10.2
REMARKS:						Project History:	
DALLAS	ELLIS	0261-01-041	US 67	С	CEDAR HILL	TXDOT-DALLAS	
LIMITS FROM: LIMITS TO:	AT LAKE RIDGE			, C	0	REV DATE: 11/2020 MPO PROJECT ID: 55014	
TIP DESCRIPTION: REMARKS:	CONSTRUCT G	RADE SEPARAT	ION (PHASE	1)		MTP REFERENCE: MO3-002, TSMO2-0	01
						Project History: 10 YEAR PLAN PROJEC	т
DALLAS LIMITS FROM: LIMITS TO: TIP DESCRIPTION:	DALLAS FM 1382 SOUTH OF IH 20 CONSTRUCT FF			E,R PRESS LANE	DALLAS	TXDOT-DALLAS REV DATE: 07/2020 MPO PROJECT ID: 55040 MTP REFERENCE: FT1-38.20.1	
REMARKS:						Project History:	
DALLAS LIMITS FROM: LIMITS TO: TIP DESCRIPTION: REMARKS:	DENTON EAST OF IH 35W BUS 114K CONSTRUCT 0 ROADS ADD PROJECT	TO 6 MAIN LANI	ES, RECONST		VARIOUS 4 TO 4/6 LANE FRONTAGE	TXDOT-DALLAS REV DATE: 11/2021 MPO PROJECT ID: 55235 MTP REFERENCE: FT1-12.30.1	
						Project History:	
DALLAS LIMITS FROM: LIMITS TO: TIP DESCRIPTION:	DENTON EAST OF FM 150 WEST OF IH 351 CONSTRUCT 0 4/8 FRONTAGE	W TO 6 MAINLANE		E INSTRUCT EXISTING	FORT WORTH G 4/6 FRONTAGE ROADS	TXDOT-DALLAS REV DATE: 07/2020 MPO PROJECT ID: 53195 TO MTP REFERENCE: FT1-12.20.3	
REMARKS:						Project History:	
DALLAS	DALLAS	0353-04-068	SP 348	E	IRVING	TXDOT-DALLAS	
LIMITS FROM: LIMITS TO:	SH 114 W OF LUNA RD			-		REV DATE: 07/2020 MPO PROJECT ID: 54054	
FIP DESCRIPTION: REMARKS:	WIDEN 4 LANE I	DIVIDED URBAN	N TO 6 LANE D	DIVIDED URBAN		MTP REFERENCE: RSA1-2.410.225, RS	SA1-2.410.250
						Project History:	
DALLAS LIMITS FROM: LIMITS TO:	DALLAS EAST OF INTER SS 348	0353-04-112 NATIONAL PAR		E	IRVING	TXDOT-DALLAS REV DATE: 02/2021 MPO PROJECT ID: 11951.2	
TIP DESCRIPTION: REMARKS:		LANES; SH 161	TO SP 348: W	/IDEN 2 TO 4 CONC	VB TO 4 CONCURRENT URRENT HOV/MANAGED	MTP REFERENCE: FT1-12.50.1, FT1-12	2.50.2
			2. 712 2021			Project History: RELATED TO TIP 11951,	/CSJ 0353-04-111

Monday, Augu 6:20:21 PM	51 1, 2022		FY 2021-2024	TRANSPORTA DALLAS DIS	RT WORTH MPO ITION IMPROVEMENT PRO TRICT PROJECTS PENDIX D	GRAM	PAGE: 8
DISTRICT	COUNTY	CSJ	HWY	PHASE	CITY	PROJECT SPONSOR	
DALLAS LIMITS FROM: LIMITS TO: TIP DESCRIPTION: REMARKS:		TO 2 CONCURR		, , , , , , , , , , , , , , , , , , ,	VARIOUS ANSITIONAL SEGMENT)	TXDOT-DALLAS REV DATE: 08/2021 MPO PROJECT ID: 55277.1 MTP REFERENCE: FT1-18.10.1	
					i	Project History: RELATED TO TIP 552	277.2/CSJ 0353-04-115
DALLAS LIMITS FROM: LIMITS TO:	DALLAS AT SKILLMAN	0353-05-120	SL 12	C,E,R	DALLAS	TXDOT-DALLAS REV DATE: 07/2020 MPO PROJECT ID: 55112	
TIP DESCRIPTION: REMARKS:	RECONSTRUC	T GRADE SEPAR	ATION	MTP REFERENCE: TSMO2-001			
						Project History: 10-YEAR PLAN PROJ	ECT
DALLAS LIMITS FROM: LIMITS TO:	DALLAS SL 12 SH 183	0353-06-064		E,R	IRVING	TXDOT-DALLAS REV DATE: 07/2020 MPO PROJECT ID: 52569	
FIP DESCRIPTION: REMARKS:		GENERAL PURPO ADS (ULTIMATE)		RECONSTRUC	T 4/6 TO 6/8 CONTINUOUS	MTP REFERENCE: FT1-12.50.5	
						Project History: RELATED TO TIP 525	69.2/CSJ 0353-06-06
DALLAS LIMITS FROM: LIMITS TO: TIP DESCRIPTION:	DALLAS EAST OF ROCH SH 183 WIDEN 2 TO 4 (SH 114 IANAGED LANES	E,R	IRVING	TXDOT-DALLAS REV DATE: 07/2020 MPO PROJECT ID: 52569.2 MTP REFERENCE: FT1-12.50.4, FT1	-12.50.5
REMARKS:					i	Project History: RELATED TO TIP 525	69/CSJ 0353-06-064
DALLAS LIMITS FROM: LIMITS TO: FIP DESCRIPTION: REMARKS:		MANAGED TO 4 (SH 114 CONCURRENT HO OF THE 2021-202		IRVING	TXDOT-DALLAS REV DATE: 02/2021 MPO PROJECT ID: 11950.2 MTP REFERENCE: FT1-12.50.3	
						Project History: RELATED TO TIP 119	50/CSJ 0353-06-063
DALLAS LIMITS FROM: LIMITS TO:	DENTON BUS 114K WEST OF US 3	0353-09-003	SH 114	С	ROANOKE	TXDOT-DALLAS REV DATE: 11/2021 MPO PROJECT ID: 55260	
TIP DESCRIPTION: REMARKS:	ROADS		S; RECONSTRUC		4 TO 4/6 LANE FRONTAGE	MTP REFERENCE: FT1-12.30.1	
					i	Project History: REGIONAL 10 YEAR	PLAN PROJECT
DALLAS LIMITS FROM: LIMITS TO: TIP DESCRIPTION:	COLLIN AT SH 5 CONSTRUCT IN	0364-04-049 NTERCHANGE	SS 399	С	MCKINNEY	TXDOT-DALLAS REV DATE: 07/2020 MPO PROJECT ID: 55156 MTP REFERENCE: IN1-11.540.1	
REMARKS:						Project History: REGIONAL 10-YEAR	PLAN PROJECT
DALLAS LIMITS FROM: LIMITS TO: TIP DESCRIPTION:	DALLAS US 67 LAURELAND D CONSTRUCT 0		IH 35E LE EXPRESS LAN	E,R	DALLAS	TXDOT-DALLAS REV DATE: 07/2020 MPO PROJECT ID: 55094 MTP REFERENCE: FT1-7.90.1	
REMARKS:						Project History: REGIONAL 10-YEAR	PLAN PROJECT

MONDAY, AUGU 6:20:21 PM	011,2022		FY 2021-2024	4 TRANSPORTAT DALLAS DIST	T WORTH MPO FION IMPROVEMENT PF RICT PROJECTS ENDIX D	PAGE: 9 ROGRAM
DISTRICT	COUNTY	CSJ	HWY	PHASE	CITY	PROJECT SPONSOR
DALLAS LIMITS FROM: LIMITS TO: TIP	DALLAS AT BEAR CREE				GLENN HEIGHTS	TXDOT-DALLAS REV DATE: 08/2021 MPO PROJECT ID: 14032.2
DESCRIPTION: REMARKS:	TO 4 LANE FRO	TO APPENDIX D	WITH THE ADDI	ALKS MTP REFERENCE: BP2-002, NRSA1-7.100.3 , TSMO2-00		
						Project History:
DALLAS LIMITS FROM: LIMITS TO: TIP DESCRIPTION:		0451-01-053 548 HN KING (S. GOLI RURAL HIGHWA	AD ST)	E,R /IDED (6 LANE UI	ROCKWALL _TIMATE)	TXDOT-DALLAS REV DATE: 07/2020 MPO PROJECT ID: 55071 MTP REFERENCE: RSA1-1.715.475, RSA1-1.715.500, RSA1-1.715.525
REMARKS:						
						Project History:
DALLAS LIMITS FROM: LIMITS TO:	KAUFMAN SOUTH OF FM : US 80	0451-02-028 548	SH 205	E,R	TERRELL	TXDOT-DALLAS REV DATE: 11/2020 MPO PROJECT ID: 55072
TIP DESCRIPTION:	WIDEN 2 LANE CONTINUOUS I	RURAL HIGHWA LEFT TURN LANE -			SED MEDIAN AND	MTP REFERENCE: RSA1-1.715.525, RSA1-1.715.550, RSA1-1.715.610
REMARKS.	REVISE SCOPE	-				Project History:
DALLAS	ROCKWALL	0451-04-021	SH 205	С	ROCKWALL	TXDOT-DALLAS
LIMITS FROM: LIMITS TO:	NORTH OF JOH	HN KING (N. GOL IN KING (COLLIN	COUNTY LINE)			REV DATE: 07/2020 MPO PROJECT ID: 55074
TIP DESCRIPTION: REMARKS:	WIDEN 2 LANE	RURAL HIGHWA	Y TO 4 LANE DIV	/IDED (6 LANE UI	_TIMATE)	MTP REFERENCE: RSA1-1.715.200
						Project History: REGIONAL 10-YEAR PLAN PROJECT
DALLAS LIMITS FROM:	ROCKWALL	0451-05-001 HN KING (S GOLI/		С	ROCKWALL	TXDOT-DALLAS REV DATE: 07/2020
LIMITS TO:	JCT SH 205/JOł	HN KING (N GOLIJ	AD ST)			MPO PROJECT ID: 13038
TIP DESCRIPTION: REMARKS:	WIDEN 4 TO 6 I	LANE DIVIDED UF	BAN ROADWA	(MTP REFERENCE: RSA1-1.720.300, RSA1-1.720.350
						Project History: REGIONAL 10-YEAR PLAN PROJECT
DALLAS LIMITS FROM: LIMITS TO:	KAUFMAN AT LAS LOMAS	0495-01-064 PARKWAY (CR 3		C,E	TERRELL	TERRELL REV DATE: 07/2020 MPO PROJECT ID: 53138.2
TIP DESCRIPTION:	LAS LOMAS PA	RKWAY			PLUS CONNECTIONS 1	
REMARKS:	LOCAL CONTR	IBUTION PAID FO	R BY CITY OF T	ERRELL AND KA	UFMAN CO	Project History:
DALLAS	KAUFMAN	0495-01-065	SP 557	C,E	TERRELL	TERRELL
JALLAS LIMITS FROM: LIMITS TO:		0495-01-065 PARKWAY (CR 3		U,E	IERRELL	REV DATE: 07/2020 MPO PROJECT ID: 83262
TIP DESCRIPTION: REMARKS:	TO LAS LOMAS				RIDGE PLUS CONNECT	IONS MTP REFERENCE: IN1-34.575.1
		-				Project History:
DALLAS LIMITS FROM:	KAUFMAN FM 148	0495-01-066	SP 557	С	TERRELL	TERRELL REV DATE: 07/2020
LIMITS TO: TIP	IH 20	N TWO LANE FRO	ONTAGE ROAD E	EASTBOUND ON	LY	MPO PROJECT ID: 83224
DESCRIPTION: REMARKS:	LOCAL CONTR	IBUTION PAID BY	TERRELL; ROW	/ WILL BE DONA	TED	MTP REFERENCE: NRSA1-34.10.1
						Project History:

MONDAY, AUGU 6:20:21 PM	JST 1, 2022		FY 2021-20	24 TRANSPORTAT DALLAS DIST	T WORTH MPO FION IMPROVEMENT PRO RICT PROJECTS	GRAM	PAGE: 10
DISTRICT	COUNTY	CSJ	HWY	PHASE	ENDIX D CITY	PROJECT SPONSOR	
DALLAS LIMITS FROM: LIMITS TO: TIP DESCRIPTION:		N COUNTY LINE)	E,R DIVIDED TO FOUR	MELISSA LANE DIVIDED RURAL	TXDOT-DALLAS REV DATE: 07/2020 MPO PROJECT ID:	55167
REMARKS:	ROADWAT					MTP REFERENCE: RS	
							TION AREA ASSOCIATED WITH 76/CSJ 0549-03-021
DALLAS LIMITS FROM: LIMITS TO:		N COUNTY LINE)	E	MELISSA	TXDOT-DALLAS REV DATE: 07/2020 MPO PROJECT ID:	20076
TIP DESCRIPTION: REMARKS:					IVIDED; CONSTRUCT 0 TO CHANGE (ENGINEERING	MTP REFERENCE: IN1	-11.505.1, RSA1-1.745.200, RSA1- 45.250, RSA1-1.745.260
						Project History:	
DALLAS LIMITS FROM: LIMITS TO:	DALLAS SP 408 SOUTH OF SH	0581-02-077 183	SL 12	E,R	VARIOUS	TXDOT-DALLAS REV DATE: 07/2020 MPO PROJECT ID:	11930
TIP DESCRIPTION:	CONSTRUCT) TO 2 REVERSIE	BLE MANAGED L	ANES, RECONST	ROM SH 356 TO SH 183; RUCT AND WIDEN 4 S FROM SP 408 TO SH 183		I-17.20.1, FT1-17.20.2, FT1-17.30.1
REMARKS:	()					Project History: PART C EXPRES	F THE SH 183/MIDTOWN SS CORRIDOR
DALLAS	DALLAS	0581-02-146	SL 12	E,R	DALLAS	TXDOT-DALLAS	
LIMITS FROM: LIMITS TO:	AT IH 30					REV DATE: 07/2020 MPO PROJECT ID:	13018
TIP DESCRIPTION: REMARKS:	CONSTRUCT		CTORS (PHASE 1	1)		MTP REFERENCE: IN1	
						Project History: REGION	IAL 10-YEAR PLAN PROJECT
DALLAS LIMITS FROM: LIMITS TO:	DALLAS SOUTH OF SH IH 35E	0581-02-153 183	SL 12	E,R	IRVING	TXDOT-DALLAS REV DATE: 07/2020 MPO PROJECT ID:	54128
TIP DESCRIPTION: REMARKS:		GENERAL PURF ONTINUOUS FR			4/6 LANE DISCONTINUO	JS MTP REFERENCE: FT ⁷	I-17.10.1
						Project History: RELATE	ED TO TIP 54128.2/CSJ 0581-02-055
DALLAS LIMITS FROM: LIMITS TO:	DALLAS SOUTH OF SH IH 35E	0581-02-155 183	SL 12	E,R	IRVING	TXDOT-DALLAS REV DATE: 07/2020 MPO PROJECT ID:	54128.2
TIP DESCRIPTION: REMARKS:	CONSTRUCT 2	2 TO 4 CONCURF	RENT HOV/MANA	AGED LANES		MTP REFERENCE: FT	I-17.10.1
-						Project History: RELATE	ED TO TIP 54128/CSJ 0581-02-153
DALLAS LIMITS FROM: LIMITS TO:	KAUFMAN SOUTH OF FM US 175	0751-05-001 3039	FM 148	E,R	CRANDALL	TXDOT-DALLAS REV DATE: 07/2020 MPO PROJECT ID:	83284
TIP DESCRIPTION: REMARKS:		TING 2 LANE RU	RAL UNDIVIDED	ROADWAY TO 2	LANE RURAL UNDIVIDED	MTP REFERENCE: NR	
						Project History: 2013 KA	UFMAN COUNTY BOND PROGRAM
DALLAS LIMITS FROM: LIMITS TO:	FM 875		HIKE & BIKE TR	C RAIL FROM GETZE	WAXAHACHIE NDANER PARK	WAXAHACHIE REV DATE: 11/2021 MPO PROJECT ID:	21058
TIP DESCRIPTION: REMARKS:		TO APPENDIX I		024 TIP/STIP		MTP REFERENCE: BP	2-002
					11.26	Project History:	
					D.26		

MONDAY, AUGU 6:20:21 PM	JST 1, 2022		FY 2021-2024	4 TRANSPORTA DALLAS DIS	TWORTH MPO TION IMPROVEMENT PRO TRICT PROJECTS PENDIX D	GRAM	PAGE: 11
DISTRICT	COUNTY	CSJ	HWY	PHASE	CITY	PROJECT SPONSO	DR
DALLAS LIMITS FROM: LIMITS TO: TIP	US 287 CONSTRUCT N	0918-22-167 AIL SEGMENT 1 IEW SHARED-US	FROM MIDLOTH		MIDLOTHIAN LOTHIAN TO WAXAHACHIE	MPO PROJECT IE	/2021 D: 21056.1
DESCRIPTION: REMARKS:	TRAIL ADD PROJECT	TO APPENDIX D	OF THE 2021-20	24 TIP/STIP		MTP REFERENCE	E: BP2-002
							ELATED TO TIP CODE 21056.2/CSJ 0918- 2-168
DALLAS LIMITS FROM:	DENTON DENTON TO DA HEBRON STAT			C .) SOUTHERN E	LEWISVILLE XPANSION FROM DCTA	LEWISVILLE REV DATE: 08/	/2021
LIMITS TO: TIP	CARROLLTON		Н			MPO PROJECT IE	D: 21055
DESCRIPTION: REMARKS:		TO APPENDIX D		24 TIP/STIP		MTP REFERENCE	E: BP2-002
						Project History:	
DALLAS LIMITS FROM:	DALLAS ON WINTERGR	0918-47-208 EEN RD FROM JI		C FFT	VARIOUS	DALLAS CO REV DATE: 11/	/2021
LIMITS TO: TIP	WEST OF CAR	PENTER ROAD			ANE DIVIDED URBAN	MPO PROJECT IE	
DESCRIPTION: REMARKS:		TO APPENDIX D				MTP REFERENCE	E: NRSA1-DAL-191
					i	Project History:	
DALLAS LIMITS FROM:				C LEASANT RUN F	LANCASTER RD AND PLEASANT RUN RI	DALLAS CO D REV DATE: 11/	/2021
LIMITS TO: TIP	FROM JEFFERS	UTCHINS RD			ANE DIVIDED URBAN	MPO PROJECT IE	D: 14003
DESCRIPTION: REMARKS:		TO APPENDIX D			ANE DIVIDED ORBAN	MTP REFERENCE	E: NRSA1-DAL-192
						Project History:	
DALLAS LIMITS FROM: LIMITS TO:	DALLAS ON EAST BEAR IH 35E	0918-47-246 R CREEK ROAD F		C ROAD	GLENN HEIGHTS	TXDOT-DALLAS REV DATE: 08/ MPO PROJECT IE	/2021 D: 14032
TIP DESCRIPTION:	RECONSTRUC DIVIDED WITH IMPROVEMENT	BICYCLE/PEDES S	TRIAN ACCOMM	ODATIONS AND	D TO 4 LANES URBAN INTERSECTION		E: BP2-002, NRSA1-DAL-307
REMARKS:	ADD PROJECT	TO APPENDIX D	OF THE 2021-20	24 TIP/STIP		Project History:	
DALLAS	DALLAS	0918-47-313	CS	С	BALCH SPRINGS	BALCH SPRINGS	
LIMITS FROM: LIMITS TO:	ON HICKORY T LAKE JUNE RO	REE ROAD FROM	I ELAM ROAD			REV DATE: 08/ MPO PROJECT IE	/2021 D: 25078
TIP DESCRIPTION: REMARKS:	SIDEWALKS AN	T FROM 2 TO 3 L/ ND SHARED-USE TO APPENDIX D	PATH		OVEMENTS, INCLUDING	MTP REFERENCE	E: BP2-002, NRSA1-DAL-324, SD2-001
					i	Project History:	
DALLAS LIMITS FROM: LIMITS TO:	DALLAS ON MERRITT R CHIESA ROAD	0918-47-384 OAD FROM PRES		C BUSH TURNPI	ROWLETT KE	ROWLETT REV DATE: 11/ MPO PROJECT IE	
TIP DESCRIPTION: REMARKS:	CONSTRUCT 0 AND LANDSCA	TO 4 LANE DIVID PING; CONSTRU TO APPENDIX D	CT BRIDGE OVE	R MUDDY CREE	KS, BIKE LANES, LIGHTING K		E: BP2-002, RSA1-2.342.300
					i	Project History:	
DALLAS LIMITS FROM: LIMITS TO:	DALLAS JUPITER ROAD	0918-47-387 AT CAMPBELL F		С	RICHARDSON	RICHARDSON REV DATE: 11/ MPO PROJECT IE	
TIP DESCRIPTION: REMARKS:	TURN LANES C	N IMPROVEMENT ON EB CAMPBELL TO APPENDIX D	. ROAD & SB JUF	PITER ROAD	OF NEW DEDICATED RIGH		
					i	Project History:	
					D.27		


DISTRUCT COUNTY CSJ INVY PAULE COUNTY PROJECT SPONSOR DALLAS DALLAS DISTANCE CARLAND MPD PROJECT CO. 2076 MPD REALECT CO. 2076 <	MONDAY, AUGU 6:20:21 PM	JST 1, 2022		FY 2021-20	024 TRANSPORTA DALLAS DIST	RT WORTH MPO TION IMPROVEMENT PRO FRICT PROJECTS	GRAM	PAGE: 12
UMIS FROM TO TO TO SECONTRUCT AND WIDEN FROM ALLARE NADD Rev DATE: TO SECONTRUCT AND WIDEN FROM ALLANES TO & LANES WITH SIDEWALKS Rev DATE: TO SECONTRUCT AND WIDEN FROM ALLANS TO & LANES WITH SIDEWALKS MDD PROJECT TO APPENDIX DO F'HE 201-2004 TPISTIP Project History: OPRIA Project History: DALLAS OPLACT TO APPENDIX DO F'HE 201-2004 TPISTIP OPRIA Project History: OPRIA Project History: DALLAS OPLACT TO APPENDIX DO F'HE 201-2004 TPISTIP OPRIA Project History: OPRIA Project History: DALLAS OPLACT TO APPENDIX DO F'HE 201-2004 TPISTIP OPRIA Project History: OPRIA Project History: DALLAS OPLAS OPLAS OPLAS DALLAS DALLAS OPLAS OPLAS DALLAS DALLAS OPLAS OPLAS DALLAS DALLAS OPLAS OPLAS DALLAS DALLAS OPLAS DALLAS DALLAS DALLAS OPLAS OPLAS DALLAS DALLAS OPLAS DALLAS DALLAS DALLAS OPLAS PROJECT TO APPENDIX DO THE 201-2024 TPISTIP DALLAS OPLAS NOT PROLECT TO APPENDIX DO THE 201-2024 TPISTIP <th>DISTRICT</th> <th>COUNTY</th> <th>CSJ</th> <th>HWY</th> <th></th> <th></th> <th>PROJECT SPONSOR</th> <th></th>	DISTRICT	COUNTY	CSJ	HWY			PROJECT SPONSOR	
DALLAS DALLAS ONLAS <	LIMITS FROM: LIMITS TO: TIP DESCRIPTION:	ON SHILOH ROA FOREST LANE RECONSTRUCT	AD FROM MILLE	R ROAD	TO 6 LANES WITH		REV DATE: 11/2021 MPO PROJECT ID: 21076	-1.645.250
MITS FROM PERSIPTION PERSIPTION PERSIPTION AD PROJECT TO APPENDIX D OF THE 2021/2024 TIP/STP ALLAS AD PROJECT TO APPENDIX D OF THE 2021/2024 TIP/STP ALLAS AD PROJECT TO APPENDIX D OF THE 2021/2024 TIP/STP ALLAS ENARGES AD PROJECT TO APPENDIX D OF THE 2021/2024 TIP/STP ENARGES AD PROJECT TO AJLANE TO ALLAS RECONSTRUCT 2-LANE TO 3-LANE W/ CONTINUOUS LEFT TURN LANE ENARGES EN							Project History:	
DALLAS DALLAS 0918-47-421 CS C DALLAS	IMITS FROM: IMITS TO: TP DESCRIPTION:	ON SHILOH ROA FOREST LANE RECONSTRUCT	AD FROM MILLE	R ROAD	TO 6 LANES WITH		REV DATE: 11/2021 MPO PROJECT ID: 21076	-1.645.250
IMITE FROME IP PERCIPTION: EADSHUTCHINS AVE FROM EADS AVE AND EAST COLORADO BLVD MUTCHINS AND ETH ST RECONSTRUCT 2 LANE ROADWAY INCLUDING SIDEWALKS, CROSSWALKS, SIGNALS IF WARRANTED SIGNALS IF WARRANTED DESCRIPTION: REV DATE: IP 0202, NRSA1-DAL-337, TSM02 001, TSM02-002 VERANGE, INTERSECTION IMPROVEMENTS, STREETLIGHTS AND POTENTIAL TRAFFIC SIGNALS IF WARRANTED MPD PROJECT ID: 11800 MITE FROME INTERSECTION IMPROVEMENTS, STREETLIGHTS AND POTENTIAL TRAFFIC SIGNALS IF WARRANTED MPD PROJECT ID: 2002, NRSA1-DAL-337, TSM02 001, TSM02-002 MITE STOCH IP PECONSTRUCT 2 LANE TO 3 LANE W/ CONTINUOUS LEFT TURN LANE MPD PROJECT ID: 53061 MITE STOCH IP PECONSTRUCT 2-LANE TO 3-LANE W/ CONTINUOUS LEFT TURN LANE MPD PROJECT ID: 53061 MITE STOCH IP PECONSTRUCT A-LANE TO 3-LANE W/ CONTINUOUS LEFT TURN LANE MPD PROJECT ID: 53051 MITE STOCH IP PECONSTRUCT AND WIDEN 2/4 LANE RURAL ROADWAY TO 8 LANE DIVIDED URBAN TXDOT-DALLAS REV DATE: 07/2020 MPD PROJECT ID: 13035.1 MITE STOCH IP PECONSTRUCT AND WIDEN 2/4 LANE RURAL ROADWAY TO 8 LANE DIVIDED URBAN TXDOT-DALLAS REV DATE: 07/2020 MPD PROJECT ID: 13028 MITS TOCH IP PECONSTRUCT AND WIDEN 2/4 LANE RURAL ROADWAY TO 8 LANE DIVIDED URBAN RECONSTRUCT AND WIDEN 2/4 LANE RURAL ROADWAY TO 8 LANE DIVIDED URBAN RECONSTRUCT AND WIDEN 2/4 LANE RURAL TO 4 LANE DIVIDED URBAN ROADWAY RECONSTRUCT AND WIDEN 2/4 LANE RURAL TO 4 LANE DIVIDED URBAN ROADWAY IP PECONSTRUCT AND WIDEN 2/4 LANE RURAL TO 4 LANE DIVIDED URBAN ROADWAY IP PECONSTRUCT AND WIDEN 2/4 LANE RURAL TO 4 LANE DIVIDED URBAN ROADWAY IP PECONSTRUCT AND WIDEN 2/4 LANE RURAL TO 4 LANE DIVIDED URBAN ROADWAY IP PECONST							Project History:	
DESCRIPTION: DRAINAGE, INTERSECTION IMPROVEMENTS, STREETLIGHTS AND POTENTIAL TRAFFIC SIGNALS IF WARRANTED MTP REFERENCE: EP20202, NRSA1-DAL-337, TSMO: 001, TSMO2-002 MIRES ADD PROJECT TO APPENDIX D OF THE 2021-2024 TIP/STIP Project History: VALLAS ROCKWALL 1016-01-023 FM 551 E.R FATE TXDOT-DALLAS MIRES FROM: HI 30 RECONSTRUCT 2-LANE TO 3-LANE W/ CONTINUOUS LEFT TURN LANE MCP REDCIRCT 10: 53061 MIRES FROM: HI 30 St 66 1061-01-061 FM 664 C VARIOUS VALLAS HI 35E 1061-01-061 FM 664 C VARIOUS TXDOT-DALLAS MIRTS FROM: HI 35E 1061-01-061 FM 664 C VARIOUS TXDOT-DALLAS MIRTS FROM: HI 35E 1061-01-061 FM 664 C VARIOUS TXDOT-DALLAS MIRTS FROM: HI 35E 1061-01-062 FM 664 C MIDLOTHIAN MP 0 PROJECT 10: 10305.1 MIRTS FROM: HI 35T 1061-01-062 FM 664 C MIDLOTHIAN REV DATE: 07.0207.10.325 VESTOR FERRIS ROAD INST TO: WESTOR FERRIS ROAD MP 0 RED	IMITS FROM: IMITS TO:	EADS/HUTCHIN HUTCHINS AND	S AVE FROM EA 8TH ST	ADS AVE AND I	EAST COLORADO	BLVD	REV DATE: 02/2022	
AILAS ROCKWALL 1016-01-023 FM 551 E.R FATE TXODT-DAILAS MEY DATE: 07/2020 MO PROJECT ID: 53051 MO PROJECT ID: 10020 MO PROJECT ID: 10030 MO PROJECT ID: 1003	DESCRIPTION:	DRAINAGE, INTE SIGNALS IF WA	ERSECTION IMF RRANTED	PROVEMENTS,	STREETLIGHTS A			
IMITS FROM: IMITS							Project History:	
Project History: DALLAS ELLIS 1051-01-051 FM 664 C VARIOUS TX00T-DALLAS IMITS FROM: H 35E REV DATE: 07/2020 MPO PROJECT ID: 13035.1 IP RECONSTRUCT AND WIDEN 2/4 LANE RURAL ROADWAY TO 6 LANE DIVIDED URBAN MTP REFERENCE: RSA1-2.710.320 VEST OF FERRIS ROAD REV DATE: 07/2020 MPO PROJECT ID: 13035.1 VEST OF FERRIS ROAD RECONSTRUCT AND WIDEN 2/4 LANE RURAL ROADWAY TO 6 LANE DIVIDED URBAN TXDOT-DALLAS RELATE TO TIP 13035.2/CSU 1051-03 VEST OF FERRIS 1051-01-052 FM 664 C MIDLOTHIAN TXDOT-DALLAS MITTS FROM: FM 1387 RECONSTRUCT AND WIDEN 2 LANE RURAL TO 4 LANE DIVIDED URBAN ROADWAY MPO PROJECT ID: 13028 VESCRIPTION: (ULTIMATE 6 LANE) NO CHAINGE TXDOT-DALLAS MPO PROJECT ID: 13028 MITS FROM: WEST OF FERRIS ROAD REV DATE: 07/2020 MPO PROJECT ID: 13028 IMITS FROM: WEST OF FERRIS ROAD TXDOT-DALLAS REV DATE: 07/2020 IMITS FROM: WEST OF FERRIS ROAD T	LIMITS FROM: LIMITS TO: TIP DESCRIPTION:	IH 30 SH 66			,		REV DATE: 07/2020 MPO PROJECT ID: 53051	
IMITS FROM: IMITS TO: WEST OF FERIS ROAD RECONSTRUCT AND WIDEN 2/4 LANE RURAL ROADWAY TO 6 LANE DIVIDED URBAN RECONSTRUCT AND WIDEN 2/4 LANE RURAL ROADWAY TO 6 LANE DIVIDED URBAN MTP REFERENCE: RSA1-2.710.300, RSA1-2.710.325 Project History: REGIONAL 10-YEAR PLAN PROJECT RELATED TO TIP 13035.2/CSJ 1051-02 DALLAS ELLIS 1051-01-052 FM 664 C MIDLOTHIAN REV DATE: 0/2021 MPO PROJECT ID: 13028 MTP REFERENCE: RSA1-1.763.200, RSA1-2.710.325 Project History: REGIONAL 10-YEAR PLAN PROJECT RELATED TO TIP 13035.2/CSJ 1051-02 MPO PROJECT ID: 13028 MTP REFERENCE: RSA1-1.563.200, RSA1-2.710.225 MTP REFERENCE: RSA1-1.0-YEAR PLAN PROJECT DALLAS ELLIS 1051-03-001 FM 664 C FERRIS REV DATE: 07/2020 MPO PROJECT ID: 13035.2 MTP REFERENCE: RSA1-1.0-YEAR PLAN PROJECT DALLAS ELLIS 1051-03-001 FM 664 C FERRIS REV DATE: 07/2020 MPO PROJECT ID: 13035.2 MTP REFERENCE: RSA1-2.710.325 Project History: REGIONAL 10-YEAR PLAN PROJECT RELATED TO TIP 13035.1/CSJ 1051-01 MTP REFERENCE: RSA1-2.710.325 Project History: REGIONAL 10-YEAR PLAN PROJECT RELATED TO TIP 13035.1/CSJ 1051-01 MTP REFERENCE: RSA1-2.710.325 Project History: REGIONAL 10-YEAR PLAN PROJECT RECONSTRUCT AND WIDEN FROM 6 TO 8 GENERAL PURPOSE LANES WITH 2 REVERSIBLE MTP REFERENCE: F11-28.40.4, FT3-007 MODIFICATIONS TO SH 161 CONNECTIONS EXPRENS LANE AND CONSTRUCT OT O 4 LANE CONTINUOUS FRONTAGE ROADS; MTP REFERENCE: F11-28.40.4, FT3-007							Project History:	
DALLAS ELLIS 1051-01-052 FM 664 C MIDLOTHIAN TXDOT-DALLAS IMITS FROM: FM 1387 REV DATE: 02/2021 IMITS TO: WESTMORELAND ROAD MPO PROJECT ID: 13028 IP RECONSTRUCT AND WIDEN 2 LANE RURAL TO 4 LANE DIVIDED URBAN ROADWAY MTP REFERENCE: RSA1-1.563.200, RSA1-2.710.225 REMARKS: NO CHANGE Project History: REGIONAL 10-YEAR PLAN PROJECT DALLAS ELLIS 1051-03-001 FM 664 C FERRIS IMITS FROM: WEST OF FERRIS ROAD REV DATE: 07/2020 IMITS TO: IH 45 TXDOT-DALLAS REV DATE: 07/2020 IMITS TO: REALIGN EXISTING 2 LANE RURAL UNDIVIDED ROADWAY TO A 6 LANE URBAN DIVIDED MPO PROJECT ID: 13035.2 TP REALIGN EXISTING 2 LANE RURAL UNDIVIDED ROADWAY TO A 6 LANE URBAN DIVIDED MTP REFERENCE: RSA1-2.710.325 VERMARKS: DALLAS 1068-04-170 H 30 C GRAND PRAIRIE TXDOT-FORT WORTH NITS TROM: DALLAS 1068-04-170 H 30 C GRAND PRAIRIE TXDOT-FORT WORTH IMITS TROM: DALLAS 1068-04-170	IMITS FROM: IMITS TO: TP DESCRIPTION:	IH 35E WEST OF FERR	IS ROAD				REV DATE: 07/2020 MPO PROJECT ID: 13035.1 MTP REFERENCE: RSA1-2.710.30 Project History: REGIONAL 10-YEAI	R PLAN PROJECT;
IMITS TO: WESTMORELAND ROAD IP RECONSTRUCT AND WIDEN 2 LANE RURAL TO 4 LANE DIVIDED URBAN ROADWAY MECONSTRUCT AND WIDEN 2 LANE RURAL TO 4 LANE DIVIDED URBAN ROADWAY NO CHANGE Project History: REGIONAL 10-YEAR PLAN PROJECT Project History: REGIONAL 10-YEAR PLAN PROJECT MUTS FROM: WEST OF FERRIS ROAD MEV DATE: 07/2020 MFO PROJECT ID: 13035.2 Project History: REGIONAL 10-YEAR PLAN PROJECT ID: 13035.2 Project History: REGIONAL 10-YEAR PLAN PROJECT; REALIGN EXISTING 2 LANE RURAL UNDIVIDED ROADWAY TO A 6 LANE URBAN DIVIDED ROADWAY VEMARKS: Project History: REGIONAL 10-YEAR PLAN PROJECT; RELATED TO TIP 13035.1/CSJ 1051-01 MITS FROM: DALLAS 1068-04-170 IH 30 C GRAND PRAIRIE IMITS FROM: DALLAS 1068-04-170 IH 30 C GRAND PRAIRIE MITS FROM: DALLAS 1068-04-170 IH 30 C GRAND PRAIRIE MITS FROM: DALLAS 1068-04-170 IH 30 C GRAND PRAIRIE IMITS FROM: DALLAS 1068-04-170 IH 30 C GRAND FROM FROM FROM FROM FROM FROM FROM FROM	ALLAS	ELLIS	1051-01-052	FM 664	С	MIDLOTHIAN	-	
DALLAS ELLIS 1051-03-001 FM 664 C FERRIS TXDOT-DALLAS IMITS FROM: WEST OF FERRIS ROAD REV DATE: 07/2020 IMITS TO: IH 45 REV DATE: 07/2020 MPO PROJECT ID: 13035.2 MPO PROJECT ID: 13035.2 MPO PROJECT ID: 13035.2 MTP REFERENCE: RSA1-2.710.325 REGIONAL 10-YEAR PLAN PROJECT; RELATED TO TIP 13035.1/CSJ 1051-01 DALLAS DALLAS 1068-04-170 IH 30 C GRAND PRAIRIE DALLAS DALLAS 1068-04-170 IH 30 C GRAND PRAIRIE MTS FROM: DALLAS COUNTY LINE RECONSTRUCT AND WIDEN FROM 6 TO 8 GENERAL PURPOSE LANES WITH 2 REVERSIBLE MEDITION: EXPRESS LANE AND CONSTRUCT 0 TO 4 LANE CONTINUOUS FRONTAGE ROADS; MODIFICATIONS TO SH 161 CONNECTIONS REMARKS:	IMITS TO: TP DESCRIPTION:	WESTMORELAN RECONSTRUCT (ULTIMATE 6 LA	AND WIDEN 2	LANE RURAL T	O 4 LANE DIVIDED) URBAN ROADWAY	MPO PROJECT ID: 13028	0, RSA1-2.710.225
IMITS FROM: WEST OF FERRIS ROAD REV DATE: 07/2020 IMITS TO: IH 45 MPO PROJECT ID: 13035.2 IP REALIGN EXISTING 2 LANE RURAL UNDIVIDED ROADWAY TO A 6 LANE URBAN DIVIDED MTP REFERENCE: RSA1-2.710.325 REMARKS: REV DATE: 07/2020 MTP REFERENCE: RSA1-2.710.325 Project History: REGIONAL 10-YEAR PLAN PROJECT; RELATED TO TIP 13035.1/CSJ 1051-01 DALLAS D068-04-170 IH 30 C GRAND PRAIRIE TXDOT-FORT WORTH REV DATE: 07/2020 MITS FROM: DALLAS COUNTY LINE MPO PROJECT ID: 13000 IMITS TO: SH 161 MPO PROJECT ID: 13000 IP RECONSTRUCT AND WIDEN FROM 6 TO 8 GENERAL PURPOSE LANES WITH 2 REVERSIBLE DESCRIPTION: MTP REFERENCE: FT1-28.40.4, FT3-007 MODIFICATIONS TO SH 161 CONNECTIONS REMARKS: MTP REFERENCE: FT1-28.40.4, FT3-007							Project History: REGIONAL 10-YEA	R PLAN PROJECT
DALLAS DALLAS 1068-04-170 IH 30 C GRAND PRAIRIE TXDOT-FORT WORTH IMITS FROM: DALLAS COUNTY LINE REV DATE: 07/2020 IMITS TO: SH 161 MPO PROJECT ID: 13000 IP RECONSTRUCT AND WIDEN FROM 6 TO 8 GENERAL PURPOSE LANES WITH 2 REVERSIBLE MTP REFERENCE: FT1-28.40.4, FT3-007 DESCRIPTION: EXPRESS LANE AND CONSTRUCT 0 TO 4 LANE CONTINUOUS FRONTAGE ROADS; MTP REFERENCE: FT1-28.40.4, FT3-007	LIMITS FROM: LIMITS TO: TIP DESCRIPTION:	WEST OF FERR IH 45 REALIGN EXIST	IS ROAD			-	REV DATE: 07/2020 MPO PROJECT ID: 13035.2	5
LIMITS FROM: DALLAS COUNTY LINE REV DATE: 07/2020 LIMITS TO: SH 161 MPO PROJECT ID: 13000 IMITS TO: RECONSTRUCT AND WIDEN FROM 6 TO 8 GENERAL PURPOSE LANES WITH 2 REVERSIBLE MPO PROJECT ID: 13000 CIP RECONSTRUCT AND WIDEN FROM 6 TO 8 GENERAL PURPOSE LANES WITH 2 REVERSIBLE MTP REFERENCE: FT1-28.40.4, FT3-007 DESCRIPTION: EXPRESS LANE AND CONSTRUCT 0 TO 4 LANE CONTINUOUS FRONTAGE ROADS; MTP REFERENCE: FT1-28.40.4, FT3-007 MODIFICATIONS TO SH 161 CONNECTIONS REMARKS: MTP REFERENCE: FT1-28.40.4, FT3-007							Project History: REGIONAL 10-YEA RELATED TO TIP 1	R PLAN PROJECT; 3035.1/CSJ 1051-01-05
REMARKS:	IMITS FROM: IMITS TO: IP	DALLAS COUNT SH 161 RECONSTRUCT EXPRESS LANE	Y LINE AND WIDEN FF	ROM 6 TO 8 GE JCT 0 TO 4 LAN	NERAL PURPOSE	LANES WITH 2 REVERSIE	REV DATE: 07/2020 MPO PROJECT ID: 13000 BLE	
RELATED TO TIP 13001/CSJ 1068-02-1	REMARKS:	MODIFICATIONS	5 TO SH 161 CO	NNECTIONS				

			FY 2021-2	DALLAS DIST	TION IMPROVEMENT PRO(RICT PROJECTS ENDIX D	GRAM	
DISTRICT	COUNTY	CSJ	HWY	PHASE	CITY	PROJECT SPONSOR	
DALLAS LIMITS FROM: LIMITS TO: TIP DESCRIPTION: REMARKS:		1311-01-055 156 NEW 0 TO 6 LANE RIBUTION PAID BY	DIVIDED ART		VARIOUS	DENTON CO REV DATE: 07/2020 MPO PROJECT ID: 55218 MTP REFERENCE: NRSA1-DAL-195	
					i	Project History: R PHASE IN FY 2023 I PHASE IN APPENDIX	
DALLAS LIMITS FROM: LIMITS TO: TIP		T AND WIDEN FF		C NDIVIDED RURAL	MIDLOTHIAN TO 4 LANE URBAN DIVIDED		
DESCRIPTION: REMARKS:	(ULTIMATE 6 L4	ANE)				MTP REFERENCE: NRSA1-DAL-193	
					i -	Project History: REGIONAL 10-YEAR F	PLAN PROJECT
DALLAS LIMITS FROM: LIMITS TO: FIP	DENTON US 380 WEST (IH 35W SOUTH CONSTRUCT 0	OF DENTON		C S (ULTIMATE 4 LAN	DENTON	TXDOT-DALLAS REV DATE: 11/2020 MPO PROJECT ID: 53075	
DESCRIPTION: REMARKS:	NO CHANGE					MTP REFERENCE: RSA1-1.430.150	
						Project History: RELATED TO TIP 201	75/CSJ 2250-02-013
DALLAS LIMITS FROM: LIMITS TO: FIP DESCRIPTION: REMARKS:		AD ON OF ULTIMATE	IH 35E/IH 635		DALLAS CLUDING 4 CONCURRENT INTINUOUS FRONTAGE	TXDOT-DALLAS REV DATE: 07/2020 MPO PROJECT ID: 55163 MTP REFERENCE: IN1-7.130.1, AO1-	130.20.2
TEMARKO.						Project History:	
DALLAS LIMITS FROM: LIMITS TO: TIP DESCRIPTION:	DALLAS EAST OF US 75 MILLER ROAD WIDEN EXISTIN	2374-01-193 5	IH 635	E	DALLAS	TXDOT-DALLAS	
		NG 2 TO 4 CONCI	JRRENT MAN	AGED LANES (ULT	MATE)	REV DATE: 07/2020 MPO PROJECT ID: 55165.3 MTP REFERENCE: FT1-131.10.1	
		NG 2 TO 4 CONCI	JRRENT MAN	AGED LANES (ULT		MPO PROJECT ID: 55165.3	
REMARKS: DALLAS IMITS FROM: IMITS TO: FIP DESCRIPTION:		2374-01-194 KCS RR (WEST (IH 635 DF SH 78)	AGED LANES (ULT E AGED LANES (ULT	DALLAS	MPO PROJECT ID: 55165.3 MTP REFERENCE: FT1-131.10.1	
REMARKS: DALLAS JMITS FROM: JMITS TO: TIP DESCRIPTION:	MILLER ROAD WEST OF THE	2374-01-194 KCS RR (WEST (IH 635 DF SH 78)	E	DALLAS MATE)	MPO PROJECT ID: 55165.3 MTP REFERENCE: FT1-131.10.1 Project History: LBJ EAST CORRIDOR TXDOT-DALLAS REV DATE: 07/2020 MPO PROJECT ID: 55060.3	
REMARKS: DALLAS LIMITS FROM: LIMITS TO: TIP DESCRIPTION: REMARKS: DALLAS LIMITS FROM: LIMITS TO: TIP	MILLER ROAD WEST OF THE WIDEN EXISTIN DALLAS WEST OF THE IH 30	2374-01-194 KCS RR (WEST (NG 2 TO 4 CONCI 2374-02-158 KCS RR (WEST (IH 635 DF SH 78) JRRENT MAN/ IH 635 DF SH 78)	E	DALLAS MATE) GARLAND	MPO PROJECT ID: 55165.3 MTP REFERENCE: FT1-131.10.1 Project History: LBJ EAST CORRIDOR TXDOT-DALLAS REV DATE: 07/2020 MPO PROJECT ID: 55060.3 MTP REFERENCE: FT1-131.10.2	
REMARKS: DALLAS LIMITS FROM: LIMITS TO: TIP DESCRIPTION: REMARKS: DALLAS LIMITS FROM: LIMITS TO: TIP DESCRIPTION: REMARKS:	MILLER ROAD WEST OF THE WIDEN EXISTIN DALLAS WEST OF THE IH 30	2374-01-194 KCS RR (WEST (NG 2 TO 4 CONCI 2374-02-158 KCS RR (WEST (IH 635 DF SH 78) JRRENT MAN/ IH 635 DF SH 78)	E AGED LANES (ULT	DALLAS MATE) GARLAND MATE)	MPO PROJECT ID: 55165.3 MTP REFERENCE: FT1-131.10.1 Project History: LBJ EAST CORRIDOR TXDOT-DALLAS REV DATE: 07/2020 MPO PROJECT ID: 55060.3 MTP REFERENCE: FT1-131.10.2 Project History: LBJ EAST CORRIDOR TXDOT-DALLAS REV DATE: 07/2020 MPO PROJECT ID: 55075.4	-131.10.3
REMARKS: DALLAS LIMITS FROM: LIMITS TO: TIP DESCRIPTION: REMARKS: DALLAS LIMITS FROM: LIMITS TO: TIP DESCRIPTION:	MILLER ROAD WEST OF THE WIDEN EXISTIN DALLAS WEST OF THE IH 30 WIDEN EXISTIN DALLAS ROYAL LANE WEST OF BELT CONSTRUCT 0	2374-01-194 KCS RR (WEST (NG 2 TO 4 CONC) 2374-02-158 KCS RR (WEST (NG 2 TO 4 CONC) 2374-07-063 T LINE RD	IH 635 DF SH 78) JRRENT MAN/ IH 635 DF SH 78) JRRENT MAN/ IH 635	E AGED LANES (ULT E AGED LANES (ULT E DAD AND RAMP MC	DALLAS MATE) GARLAND MATE) COPPELL	MPO PROJECT ID: 55165.3 MTP REFERENCE: FT1-131.10.1 Project History: LBJ EAST CORRIDOR TXDOT-DALLAS REV DATE: 07/2020 MPO PROJECT ID: 55060.3 MTP REFERENCE: FT1-131.10.2 Project History: LBJ EAST CORRIDOR TXDOT-DALLAS REV DATE: 07/2020 MPO PROJECT ID: 55075.4 MTP REFERENCE: FT1-131.10.2, FT1	-131.10.3

MONDAY, AUGU 6:20:21 PM	IST 1, 2022		FY 2021-2	024 TRANSPORT	RT WORTH MPO ATION IMPROVEMENT PRO STRICT PROJECTS	OGRAM	PAGE: 14
DISTRICT	COUNTY	CSJ	HWY	AP PHASE	PENDIX D CITY	PROJECT SPONSOR	
DALLAS LIMITS FROM: LIMITS TO:	DALLAS AT BELT LINE	2374-07-074 ROAD	IH 635	С	VARIOUS	TXDOT-DALLAS REV DATE: 08/2021 MPO PROJECT ID: 14047	
TIP DESCRIPTION:		TEXAS U-TURN, I LIGHTING AND S			AL IMPROVEMENTS, ITS,	MTP REFERENCE: BP2-002, TS TSMO2-006,	
REMARKS:	ADD PROJEC	T TO APPENDIX C	OF THE 2021-20	24 TIP/STIP		Project History:	
		0074 07 075	111 005				
DALLAS LIMITS FROM: LIMITS TO:	DALLAS WEST OF LUN BNSF RAILRO	AD		E,R	DALLAS	TXDOT-DALLAS REV DATE: 07/2020 MPO PROJECT ID: 55164	
TIP DESCRIPTION: REMARKS:		NES, 10 TO 10 GE			IG 0 TO 4 CONCURRENT 4 TO 4/6 CONTINUOUS	MTP REFERENCE: AO1-130.20.2	2
						Project History:	
DALLAS LIMITS FROM:	KAUFMAN WINDMILL FAF	2588-01-017	FM 548	С	FORNEY	TXDOT-DALLAS REV DATE: 07/2020	
LIMITS TO:	S OF SH 205 (I	ROCKWALL C/L)				MPO PROJECT ID: 55111	
TIP DESCRIPTION: REMARKS:	WIDEN AND R	ECONSTRUCT 2	LANE RURAL	ro 4 lane urban	N DIVIDED (6 LANE ULTIMA	MTP REFERENCE: NRSA1-DAL-	-169
						Project History: REGIONAL 10-YE RELATED TO TH	AR PLAN PROJECT; 55111.2/CSJ 2588-01-022
DALLAS LIMITS FROM: LIMITS TO:	Kaufman North of US Windmill Faf		FM 548	С	FORNEY	TXDOT-DALLAS REV DATE: 07/2020 MPO PROJECT ID: 55111.2	
TIP DESCRIPTION: REMARKS:			LANE RURAL	ro 6 lane divide	D URBAN	MTP REFERENCE: NRSA1-DAL-	
KLWARKS.						Project History: REGIONAL 10-YE RELATED TO TIF	AR PLAN PROJECT; 55111/CSJ 2588-01-017
DALLAS	ROCKWALL	2588-02-008		С	VARIOUS	TXDOT-DALLAS	
LIMITS FROM: LIMITS TO:	S OF SH 205 (I SH 205	KAUFMAN COUN	TY LINE)			REV DATE: 05/2021 MPO PROJECT ID: 13017	
TIP DESCRIPTION:	WIDEN AND R (ULTIMATE 6)	ECONSTRUCT 2	LANE RURAL	TO 4 LANE DIVIDE	D URBAN ROADWAY	MTP REFERENCE: NRSA1-DAL-	-190
REMARKS:	, ,	TRUCTION PHASI	E TO FY2025		WIT REFERENCE. MRGRI-DRE	-130	
						Project History:	
DALLAS	DENTON	2681-01-027	FM 2499	С	FLOWER MOUND	TXDOT-DALLAS	
LIMITS FROM: LIMITS TO: TIP	AT FM 407 (JU				TBOUND, AND SOUTHBOL	REV DATE: 11/2021 MPO PROJECT ID: 21067	
DESCRIPTION:	APPROACHES SIGNALIZATIC	S; CONSTRUCT A	DDITIONAL TH	ROUGH LANE NC	RTHBOUND; RECONFIGU		TSMO2-002
			0			Project History:	
DALLAS	COLLIN	2845-01-014	FM 455	E,R	ANNA	TXDOT-DALLAS	
LIMITS FROM: LIMITS TO:	WILDWOOD T SH 121			// · · - · · · · · · ·		REV DATE: 07/2020 MPO PROJECT ID: 52559	
TIP DESCRIPTION: REMARKS:	WIDEN FACILI	TY TO 4 LANE UF	RBAN DIVIDED	(ULTIMATE 6 LAN	E DIVIDED)	MTP REFERENCE: NRSA1-DAL	-51
						Project History:	
DALLAS	COLLIN	2845-01-020	FM 455	E,R	ANNA	TXDOT-DALLAS	
LIMITS FROM: LIMITS TO:	SH 5 EAST OF WILL	DWOOD TRAIL				REV DATE: 07/2020 MPO PROJECT ID: 55238	
TIP DESCRIPTION: REMARKS:			TO 4 LANE UR	BAN DIVIDED (UL	TIMATE 6 LANES)	MTP REFERENCE: NRSA1-DAL	-306
						Project History:	
					D.30		

MONDAY, AUGU 6:20:21 PM	IST 1, 2022		FY 2021-202	4 TRANSPORTAT DALLAS DISTI	FWORTH MPO ION IMPROVEMENT I RICT PROJECTS ENDIX D	PAGE: 15 PROGRAM
DISTRICT	COUNTY	CSJ	HWY	PHASE	CITY	PROJECT SPONSOR
DALLAS LIMITS FROM: LIMITS TO: TIP DESCRIPTION: REMARKS:	DALLAS IH 30 US 80 CONSTRUCT	2964-06-011 \$		E,R 4 LANE DISCONT	VARIOUS	NTTA REV DATE: 07/2020 MPO PROJECT ID: 54015 ROADS MTP REFERENCE: FT1-39.10.1
						Project History: PGBT EAST BRANCH
DALLAS LIMITS FROM: LIMITS TO: TIP	DALLAS US 80 IH 20	2964-06-012 S			VARIOUS	NTTA REV DATE: 07/2020 MPO PROJECT ID: 54070
DESCRIPTION: REMARKS:	CONSTRUCT			A LANE DISCONT		MTP REFERENCE: FT1-39.10.1
						Project History: EIS ONGOING; PBGT EAST BRANCH
DALLAS LIMITS FROM: LIMITS TO: TIP DESCRIPTION: REMARKS:	IH 45	2964-10-005 S IEAST CORRIDOR) FI 7 2 TO 6 LANE FRON	ROM IH 35E	E,R ULTIMATE)	VARIOUS	TXDOT-DALLAS REV DATE: 07/2020 MPO PROJECT ID: 54119 MTP REFERENCE: FT1-6.30.1, RSA1-2.700.225
						Project History: REGIONAL 10-YEAR PLAN PROJECT; RELATED TO TIP 54119.1/CSJ 2964-10- 008, 54119.2/2964-10-009, 54119.3/2964-12 001, 54119.4/2964-12-002, 54119.5/0442-02 162, 54119.6/0442-03-044, & 55249/0092-02 130
DALLAS LIMITS FROM: LIMITS TO:	DALLAS US 67 IH 35E	2964-10-006	SL 9	E,R	VARIOUS	TXDOT-DALLAS REV DATE: 07/2020 MPO PROJECT ID: 55105
TIP DESCRIPTION: REMARKS:	CONSTRUCT	T 0 TO 2 (ULTIMATE 6) LANE FRONT	AGE ROADS		MTP REFERENCE: FT1-6.20.1
						Project History: PRIOR CSJ 2964-10-901
DALLAS LIMITS FROM: LIMITS TO: FIP DESCRIPTION: REMARKS:	DALLAS IH 45 IH 20 CONSTRUCT	2964-10-012 5		E,R AGE ROADS	VARIOUS	TXDOT-DALLAS REV DATE: 07/2020 MPO PROJECT ID: 55106 MTP REFERENCE: FT1-6.40.1, FT1-6.50.1
						Project History:

Environmental Clearance Projects Paris District



MONDAY, AUGU 6:21:29 PM				24 TRANSPORTAT PARIS DISTR	FWORTH MPO ION IMPROVEMENT P ICT PROJECTS ENDIX D	ROGRAM	PAGE:	1
DISTRICT	COUNTY	CSJ	HWY	PHASE	CITY	PROJECT SPONSOR		
PARIS LIMITS FROM: LIMITS TO: TIP DESCRIPTION: REMARKS:		0768-01-057 O LIVE OAK ST ANI PEDESTRIAN SAFE	O SH 11 FROM		TXDOT-PARIS REV DATE: 07/2020 MPO PROJECT ID: 13053 MTP REFERENCE: BP2-002, MO3-001			
						Project History: REGIONAL 10-YEAR PLAN	PROJECT	
PARIS LIMITS FROM: LIMITS TO: TIP DESCRIPTION: REMARKS:	HUNT FM 35 SH 66 WIDEN 2 LAN	2658-01-013 E TO 4 LANE DIVIDI	FM 2642 ED URBAN WI	C TH SIDEWALKS	ROYSE CITY	TXDOT-PARIS REV DATE: 07/2020 MPO PROJECT ID: 13039 MTP REFERENCE: NRSA1-PAR-6		
						Project History: REGIONAL 10-YEAR PLAN	PROJECT	
PARIS LIMITS FROM: LIMITS TO: TIP DESCRIPTION: REMARKS:		2659-01-010 2 LANE TO 4 LANE IORTH PROJECT		C H SHOULDERS (HM	GREENVILLE	TXDOT-PARIS REV DATE: 07/2020 MPO PROJECT ID: 13052 RR MTP REFERENCE: NRSA1-PAR-7		
						Project History: REGIONAL 10-YEAR PLAN	PROJECT	