

USGS in Texas – "Boots on the ground" Science right in your backyard!

Daniel K. Pearson, GIS Specialist USGS-Texas Water Science Center NCTCOG GIS Meeting 05.08.13



Introduction to USGS

- Dept. of Interior Founded in 1879
- Six Science Mission Areas
 - **Water Resources**
 - **Ecosystems**
 - **Energy, Minerals and Environmental Health**
 - **Core Science Systems**
 - **Climate and Land-Use Change**
 - **Natural Hazards**
- Nationwide about 9,000 employees
- Conducts interdisciplinary scientific monitoring, assessment, and research

- Federal
 - Agency
- Scientific **Mission**



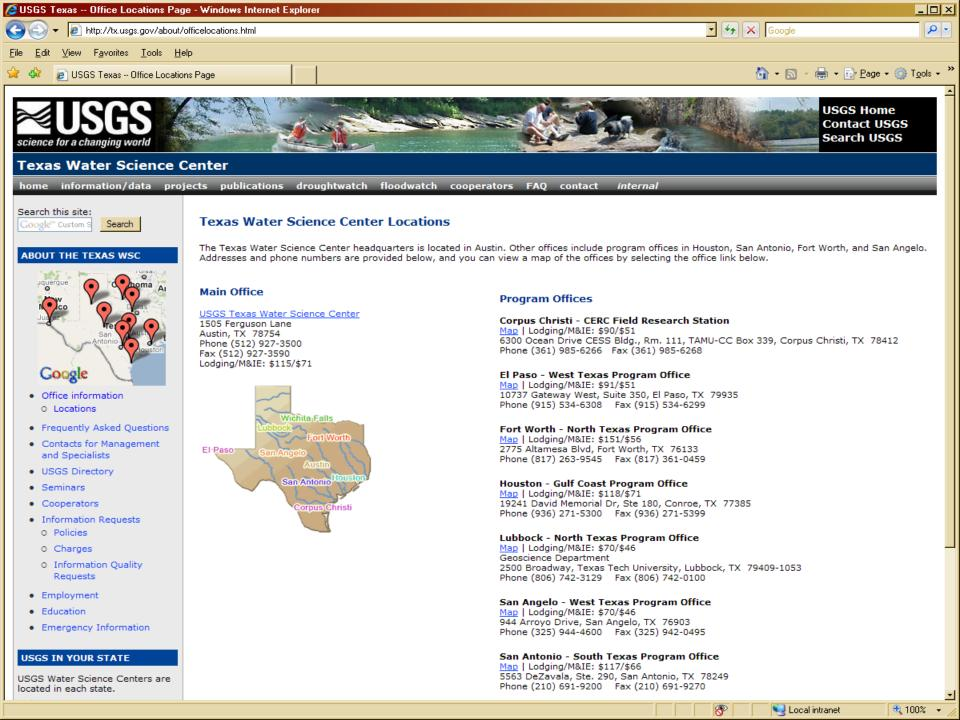
Texas Geospatial Liaison

- Claire Devaughan
 - cdevaugh@usgs.gov
 - **512-927-3583**



- Leverage funding across organizations to provide significant cost savings, reduce redundancy in geospatial data acquisition and stewardship, and ensure availability of common base data to a broad range of users and applications.
- http://liaisons.usgs.gov/geospatial/Texas/





Water Resources Mission -

...to provide hydrologic information and understanding needed by others to achieve the best use and management of the Nation's water resources. USGS accomplishes this mission in cooperation with State, Local, and Other Federal Agencies

"In cooperation with....."

Work with over 100 municipalities, river authorities, groundwater districts, local, state, and Federal agencies



Hydrologic Investigations

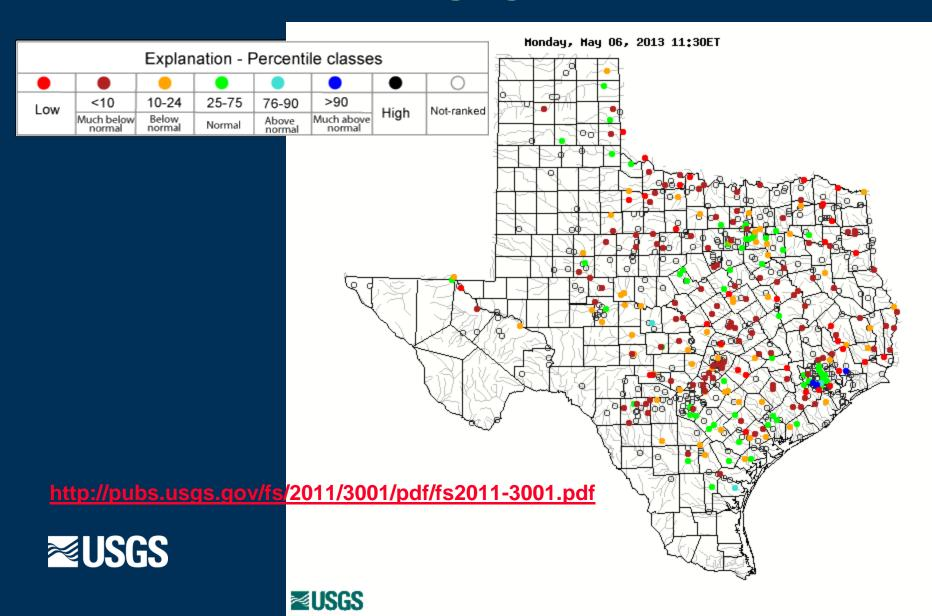
- Water Availability GW Modeling
- Gain/Loss Investigations
- Aquifer Storage and Recovery
- Flood Frequency Analyses
- Land Use Effects/Watershed Modeling
- Contaminant Distribution and Transport
- Drinking Water Quality
- Sediment Coring/Age Dating
- Data Collection Streamgage, Reservoir







Real-time Streamgage Data



TXWSC Personnel

- About 140 total staff in Texas
 - Majority support Data Program
- Hydrologic Studies and Research Sections
 - 1 section per program office
 - Approx. 35 FTEs and several students (primarily Hydrologists, Physical Scientists, Civil Engineers, Geophysicists,

Biologists)

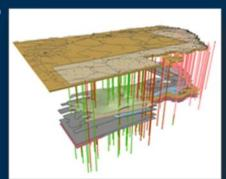






Data and Spatial Studies Section

- Majority in Austin, 1 in San Antonio
- Currently 7 FTEs and 2 student (6 Geographers, 2 IT Specialists, 1 Hydrologist)



- Section dedicated to geospatial data manipulation and visualization over the web
- Unique within USGS Water Resources
- 50% collaborative 50% GIS-centric project



What Does DSS Do?

- Data management (ETL processes, data integration)
- Database-centric projects (design, management)
- GIS/spatial analysis/data production
- Modeling/visualization
- Web mapping
- Programming/custom tools
- Field mapping
- Data recovery
- Project overviews at http://tx.usgs.gov/GIS/



Infrastructure

- Each office has network-attached storage device
 - 16 TB Storage Area Network (SAN) total
 - ~8TB Local disk storage
- Web and enterprise GIS and RDMBS: ArcGIS Server 10.1; ArcSDE 9.3; MS SQL Server
- Windows platform servers (Dell, IBM)
- Dedicated production and development datbase/web servers
- Subversion client: Tortoise SVN

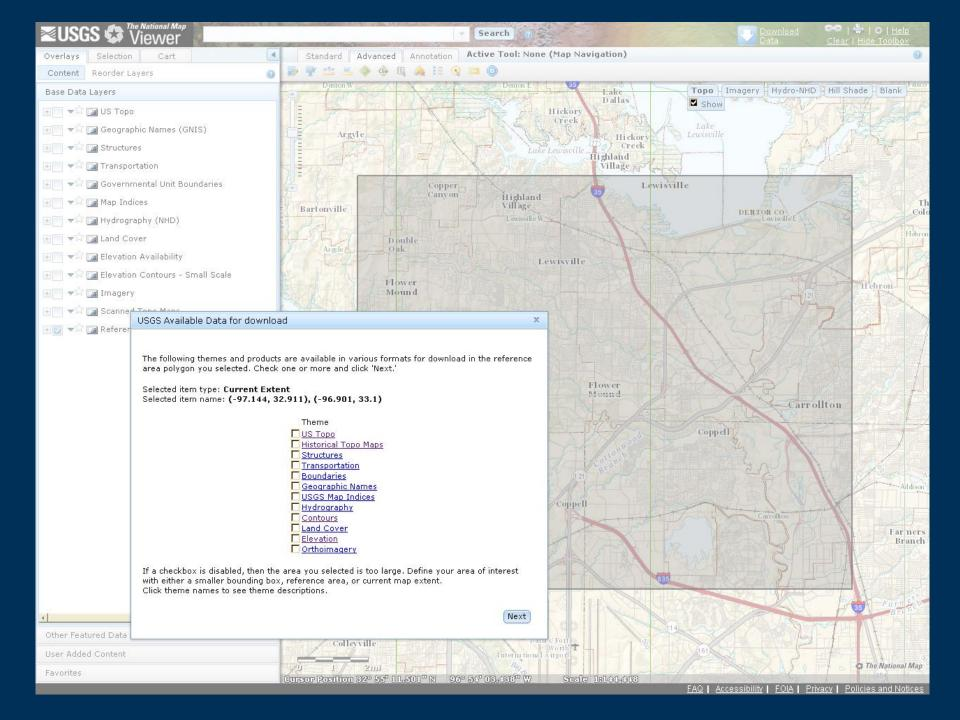


Where do I get Geographic Data?

- National Atlas -- http://nationalatlas.gov/
 - National source of small-scale data (1M, 2M, 10M)
- National Map -- http://nationalmap.gov/
 - Lots of information here!
 - Orthoimagery, Elevation, Geographic Names, Hydrography, Boundaries, Transportation, Structures, Land cover... more
 - Viewer
 - http://viewer.nationalmap.gov/viewer/
 - Download directly from the viewer!







Where do I get Geographic Data?

- US Topo
 - New, digital topographic maps at 1:24,000 scale
 - Began in 2009, updated version available for Texas (2013)
 - "US Topo is the primary source of publicly available geographic data"
 - http://store.usgs.gov
 - Map Locator and Downloader
 - Search function is simple, click on the balloon and download your quad one by one or batch
 - Historic topos available
 - GeoPDF





The USGS Store

Log on | 🗯 No Items in Basket | Help

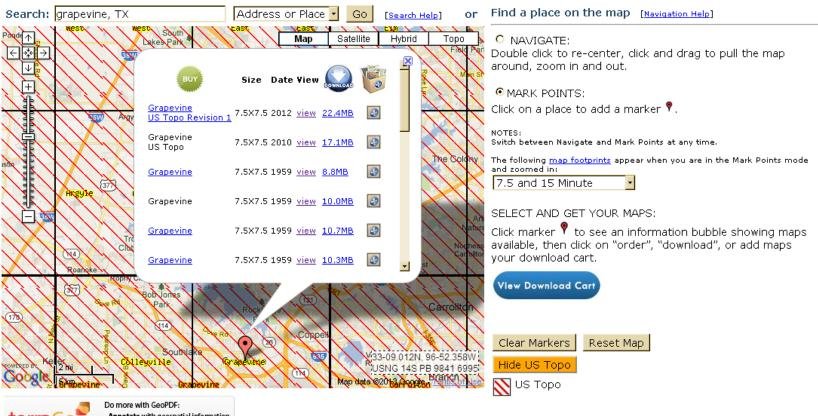
<< Back To Store

About: USGS Maps :: GeoPDF Maps :: Map Dates :: USGS Historical Topographic Maps (Status Map) :: US Topo Maps (Quickstart)

Map Locator & Downloader

DOI Disclaimer on Google Maps API

Don't see the Map Locator & Downloader? Help | Having trouble? Call: 1-888-ASK-USGS (1-888-275-8747, Select Option 2) or Write: usgsstore@usgs.gov for help.





- Annotate with geospatial information
- Measure distances and area, in your own coordinate system Integrate with GPS tracking

All with the Free TerraGo Toolbar!

Where do I get Geographic Data?

- National Hydrography Dataset
 - http://nhd.usgs.gov/
 - 100K and 24K hydro data for the Nation
- National Elevation Dataset
 - http://ned.usgs.gov/
 - 30m, 10m, 3m elevation data products
- National Landcover Dataset
 - http://www.mrlc.gov/
 - 30m resolution landcover data and change products from 1992, 2001 and 2006



Where do I get Water Data?

- National Water Information System
- NWIS Web
 - http://waterdata.usgs.gov/
 - Current conditions Sites with real-time or recent surface-water, groundwater or water quality data
 - NWIS Mapper is useful for exploring available data, both active and historical sites



Help

Q

0

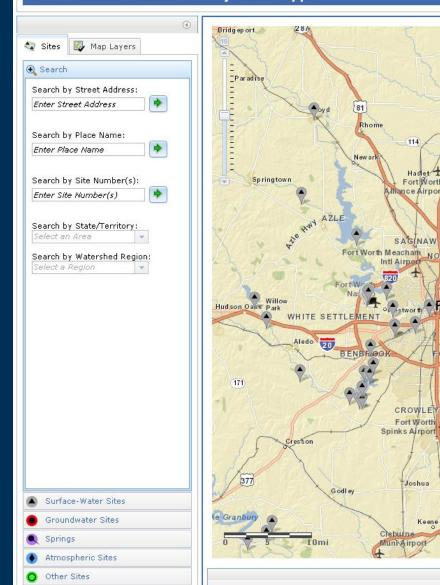
2

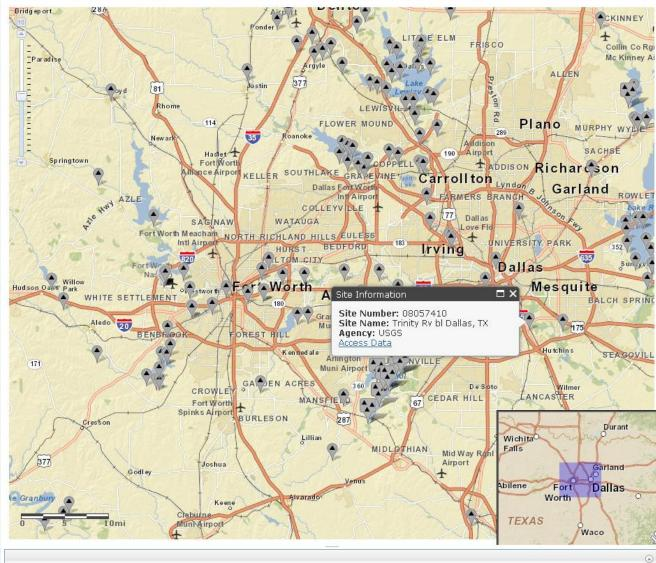
Page

Info



National Water Information System: Mapper







USGS 08057410 Trinity Rv bl Dallas, TX PROVISIONAL DATA SUBJECT TO REVISION



Funding for this site is provided by the cooperators I programs below:





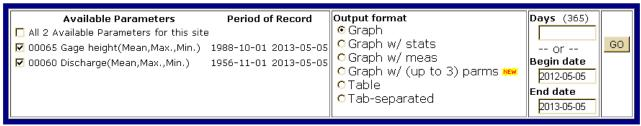






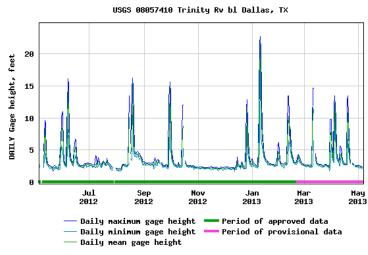
Retransmission, forecasts and summary by the National Weather Service

This station managed by the Fort Worth Field Unit.



Summary of all available data for this site Instantaneous-data availability statement

Gage height, feet



Add up to 2 more sites and replot for "Gage height, feet"

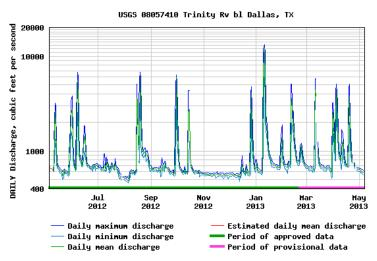
■ Add site numbers

GO

Create presentation-quality graph.

P00065 DD07

Discharge, cubic feet per second



Add up to 2 more sites and replot for "Discharge, cubic feet per second"

Add site numbers

GO

Create presentation-quality graph.

P00060 DD15



2. Retrieve

What is the NWIS Snapshot?

The NWIS Web Services Snapshot Add-In gives ArcGIS users the ability to query NWIS web services and download a "snapshot" of NWIS data from the web services to a geodatabase.

The geodatabase, provided with the Snapshot Add-In installation files, has built-in relationships between sites and measurements taken at each site so users can run powerful queries, import tables and build new relationships with the NWIS data, and edit the data while maintaining the built-in relationships.

data to a relational goodatabase.

| Interpretation | Int

After requesting data from NWIS web services and

populating the geodatabase, standard ArcGIS functions may then be used to visualize, analyze, and export data to other analysis software also. Aside from the software download links, this website contains tutorials that demonstrate how to install and use the NWIS Web Services Snapshot Add-In for ArcGIS.



http://txpub.usgs.gov/snapshot/

ACCESSIBILITY

FOIA

PRIVACY

POLICIES AND NOTICES

U.S. Department of the Interior | U.S. Geological Survey

URL: http://txpub.usgs.gov/snapshot Have a question? Use the contact form.

Page Last Modified: Saturday, 13-August-2011 11:06 AM CST






Where do I get Water Data?

- Texas Water Science Center homepage
 - http://tx.usgs.gov/
 - Texas focused data on drought, highlighted projects, data collection activities, publications of interest
 - Where do I find out about research projects completed in Texas?
 - http://tx.usgs.gov/publications/
- Publications Warehouse
 - http://pubs.usgs.gov




- Geodatabase and characteristics of springs within and surrounding the Trinity aquifer outcrops in northern Bexar County, Texas, 2010-11
 - http://pubs.er.usgs.gov/public ation/ds750





- Data collection and compilation for a geodatabase of groundwater, surface-water, water-quality, geophysical, and geologic data, Pecos County Region, Texas, 1930-2011
 - http://pubs.er.usgs.gov/public ation/ds678





- Geodatabase compendium of water-resources data-Rio Grande Basin from the Rio Arriba-Sandoval County line, New Mexico, to Presidio, Texas, 1889-2009
 - http://pubs.er.usgs.gov/public ation/ofr20101331





- Geologic and Hydrogeologic Information for a Geodatabase for the Brazos River Alluvium Aquifer, Bosque County to Fort Bend County, Texas
 - http://pubs.er.usgs.gov/publication/ofr20071031
- Water-Level Altitudes 2012 and Water-Level Changes in the Chicot, Evangeline, and Jasper Aquifers and Compaction 1973–2011 in the Chicot and Evangeline Aquifers, Houston–Galveston Region, Texas
 - http://pubs.usgs.gov/sim/3230/



Where do I find even MORE GIS Data?


- http://tx.usgs.gov/GIS/
- GIS Homepage
- Information about our capabilities and searchable Project Directory
- From 2002-current





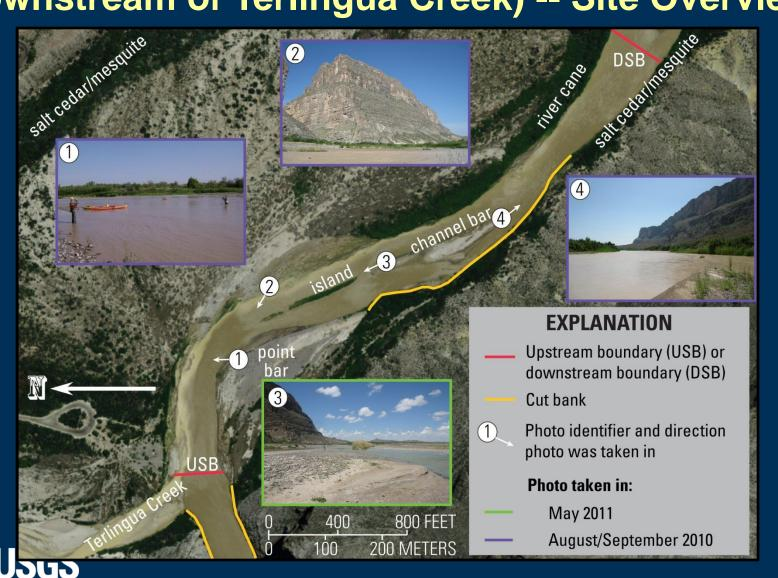
Additional Unique Capabilities

River Mapping – Mesohabitat Assessments






Big Bend National Park (Rio Grande Downstream of Terlingua Creek) -- Site Overview



Big Bend National Park (Rio Grande Downstream of Terlingua Creek) – Target Flows





Additional Unique Capabilities

- Mobile Application Development
- Fish Passage Mobile
 - USGS and MDEP teamed up in cooperation with USFWS Texas Fish and Wildlife Conservation Office (San Marcos, TX)
 - Mike Montagne and Pete Diaz (USFWS), Fon Duke and Doug Zellif (MDEP)
 - Build HTML5 mobile data collection platform to identify, map and capture photos of small impoundments and low water crossings that present a barrier for fish passage

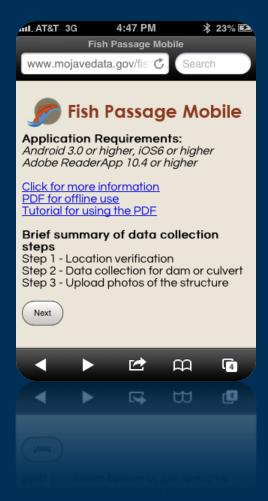


Demo

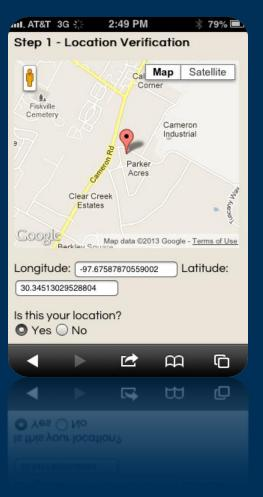
Splash Screen

2:48 PM 41. AT&T 3G * 80% Fish Passage Mobile Developed in Partnership by: science for a changing world α o

Requirements



Location Map

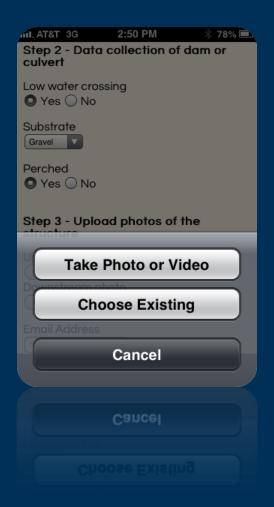


Demo

Data Collect



Capture Photo



Submit Data



Backend Database

- Administration Portal built on MySQL
 - Allows for Data QC checks
 - Approve/Disapprove data submitted to the application
 - Map that allows you to view all approved data and distribution
- Download weekly dumps of the database in Excel and CSV format



Additional Unique Capabilities

Unmanned Aerial Vehicle – Imagery **Acquisition USGS**

Questions?

- Daniel K. Pearson (GIS Specialist)
- Data and Spatial Studies Section Chief
- USGS Texas Water Science Center
- dpearson@usgs.gov

Texas GIS Web Site:

http://tx.usgs.gov/GIS/