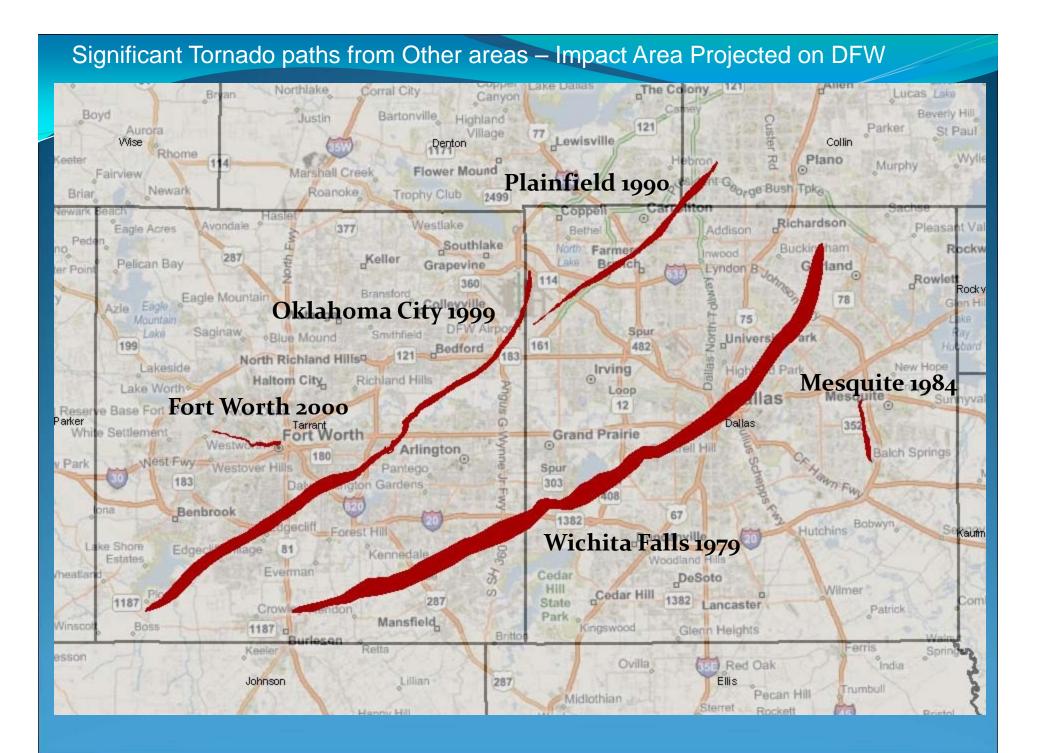
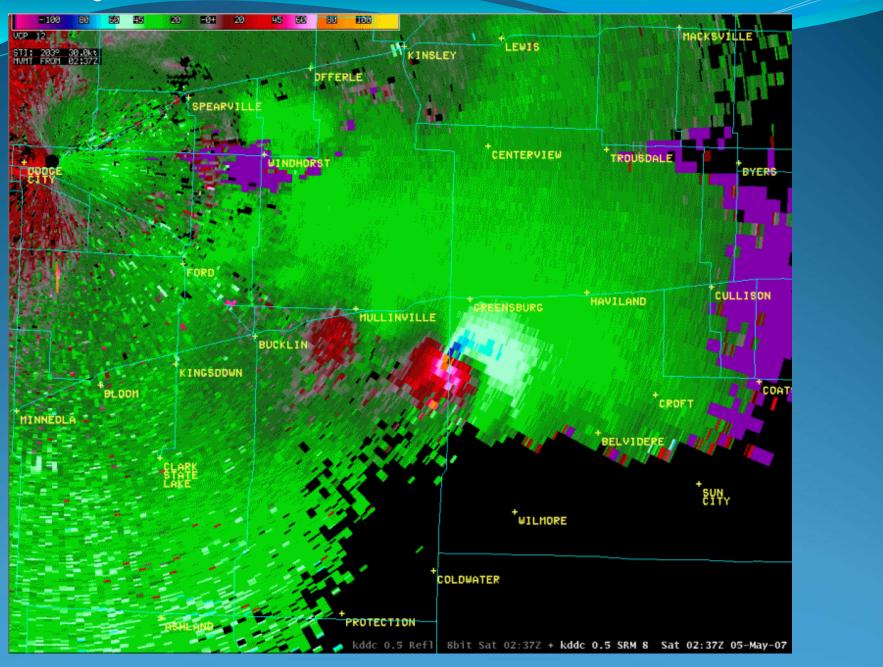
TESSA

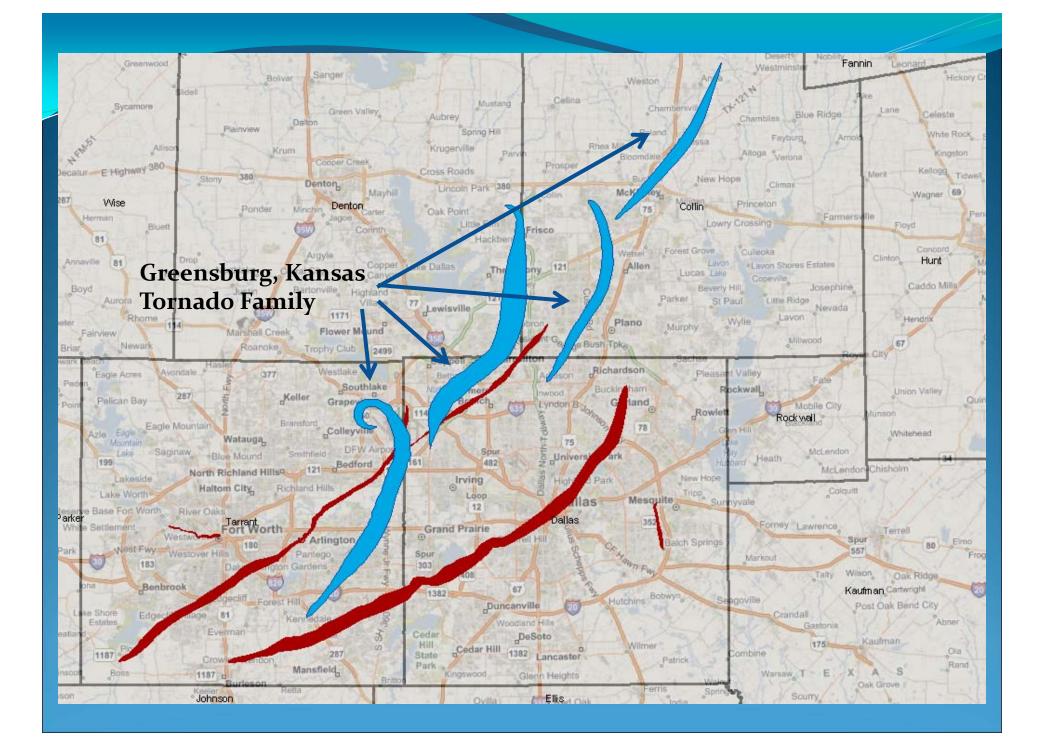
The 100 square mile tornado path:

Greensburg comes to Dallas



Greensburg Radar





Fort Worth 2000

Mesquite 1984

Plainfield, IL 1990

Oklahoma City 1999

Wichita Falls 1979

All of the Above

Entire May 3 1999 Event

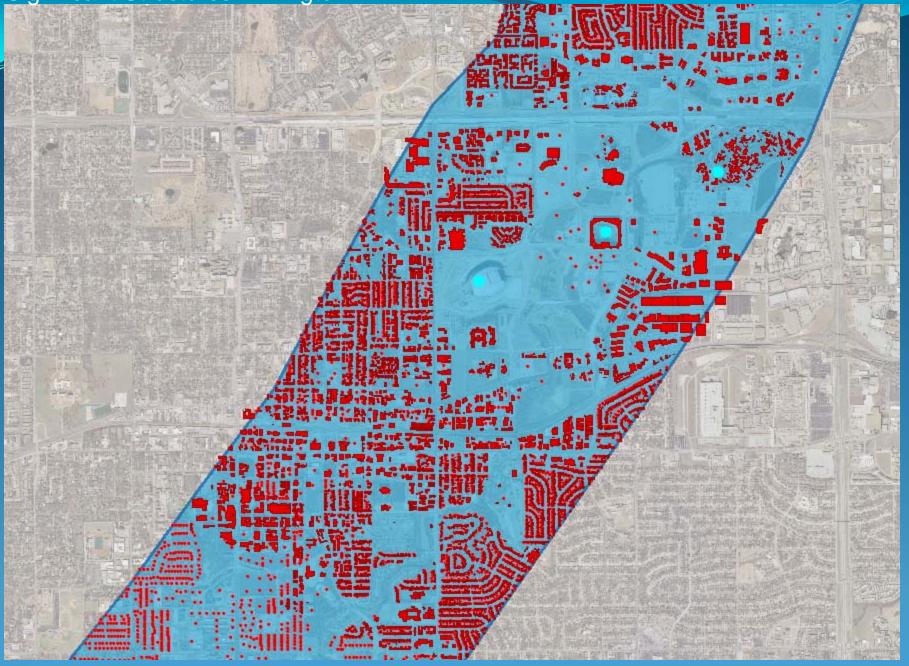
Greensburg

0.5 Sq. Miles 1 Sq. Miles 5.0 Sq. Miles 19 Sq. Acres 26 Sq. Miles 51.5 Sq. Miles 80-90 Sq. Miles

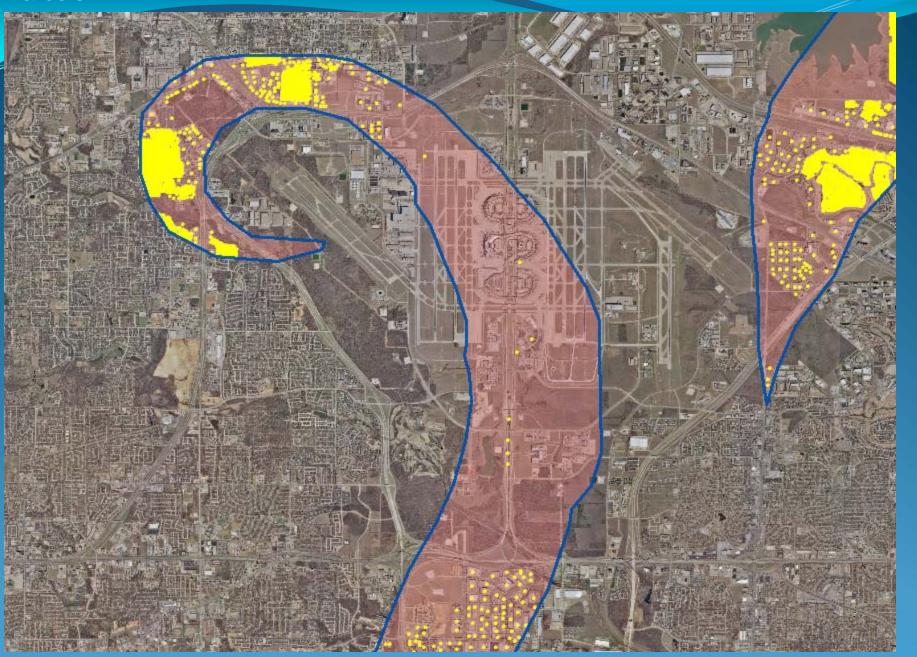
99.8 Sq. Miles

Parcels – Residential (red) and Commercial (blue) Grapevine Keller Fa S Main St 26 114 Lyndor Stemmons Bransford Colleyville 121 DFW Airport Watauga, Smithfield 52 161 tđ 183 Bedford Hurst Euless North Richland Hills, W Airport Fwy 183 Irving Itom City, **Richland Hills** Airport Fwy Loop E Loop 820 Tarrant Dallas 12 T D Tom Landry Hwy Tom Landry Hwy Grand Prairie Worth E Lancaster Ave ^oop 820 S R Spur C 0 Belt Line I ngus G Wynne 408 Pan Mountain Fing Jr Spur Creek Spur Dalw 303 Lake Lake Parinot Prin 303 Arlington S 287 1382 Ronald Real Memorial Hwy SBelt Creek Forest Hill 82 S Kennedale 9 Duncanville_

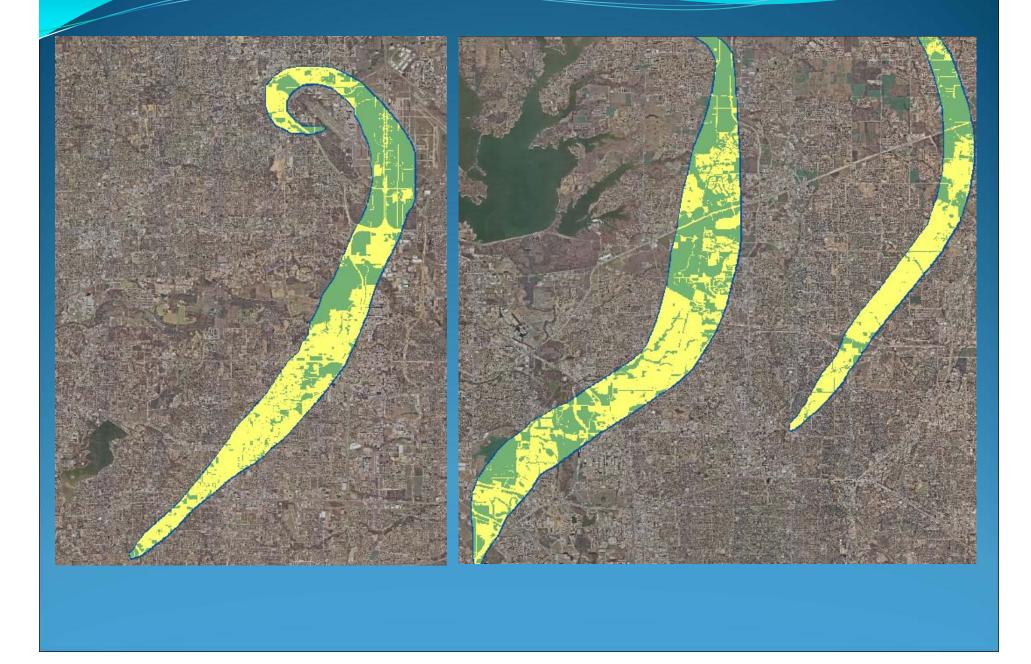
Significant Structures - Arlington



Parcels



Developed Area (Yellow) vs. Open Area



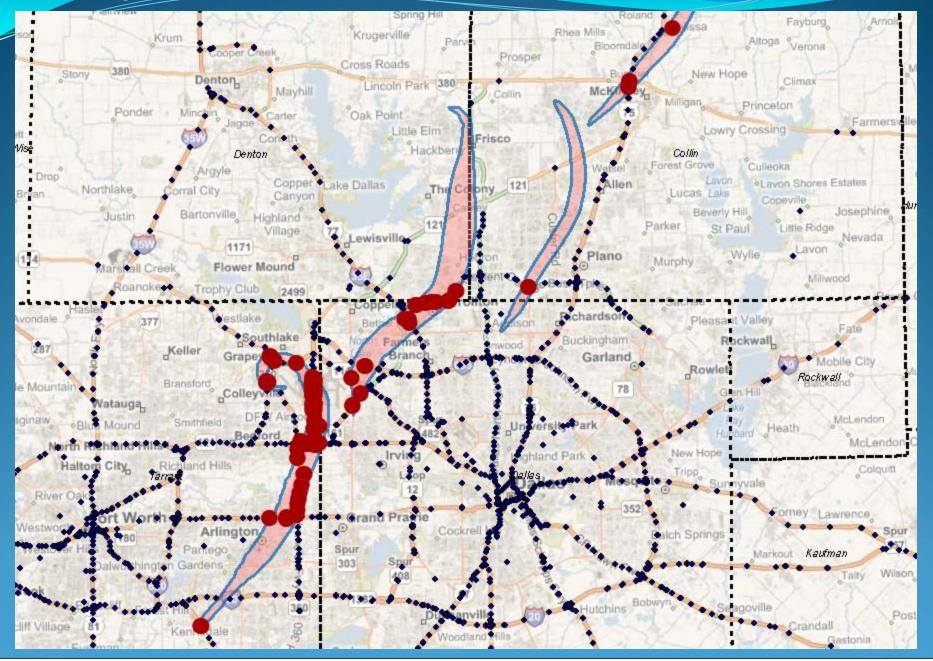
Development/Population in the Path

Туре	Units	Population	Value
Single Family Homes	58,000	166,000	\$10,100,000,000
Apartment Units	50,500	99,000	\$1,900,000,000
Mobile Homes	160	380	\$2,500,000
Townhomes	470	1,180	\$65,000,000
Commercial Structures	2,280		\$3,600,000,000
Industrial Structures	90		\$195,000,000
TOTAL	111,000	266,560	\$15,885,000,000

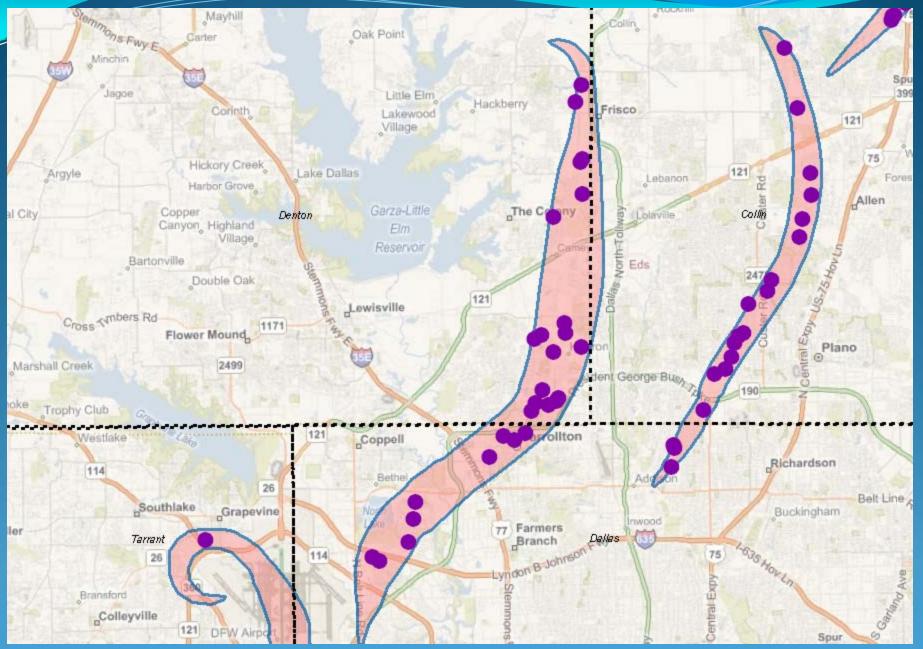
Traffic in the Path

TORNADO	Normal Volume	Traffic Jam
Tornado 1	3,618	100,682
Tornado 2	3,018	100,263
Tornado 3	1,225	37,748
Tornado 4	204	13,776
TOTAL	8,065	252,469

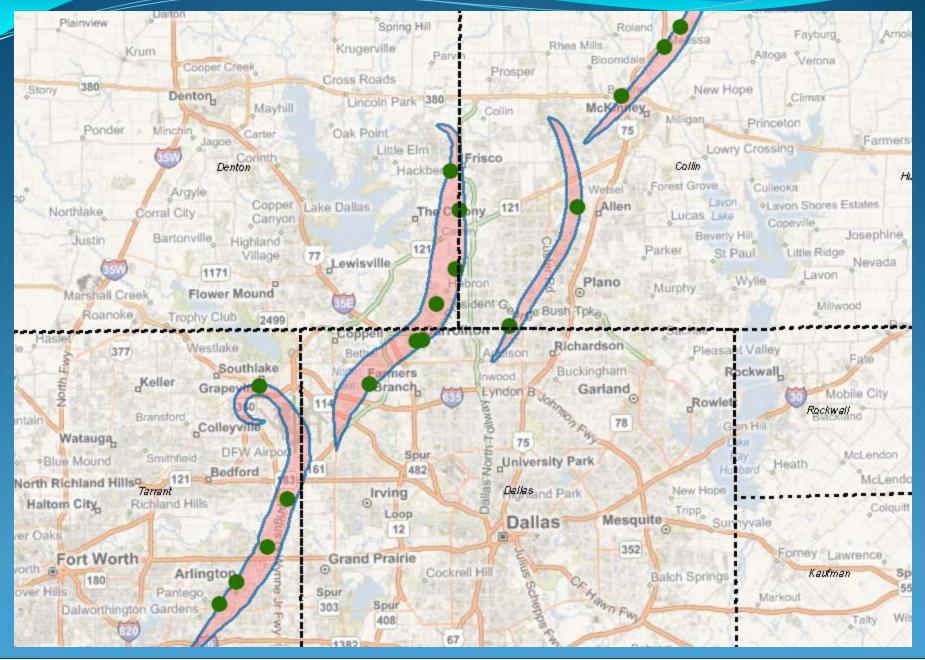
Overpasses - 239



Schools - 70



Police and Fire Stations - 17



Employees in Path

Total Employees: 149,000

Class

Transportation Financial Food Service Universities Sports Facilities Amusement Parks Government Hotels **Employees**

20,000 11,200 8,700 5,400 3,500 3,200 3,100 2,000