## Using GIS for Hazardous Materials Planning in Dallas County



Presented by

Dallas County Office of Homeland Security & Emergency Management

Bernardo Salazar, Hazardous Materials Planner

#### **Outline**

- Background
  - Hazmat Planning Goals
  - Working with Facilities
  - Working with Jurisdictions
- Tools
  - Overview
  - Data Sources
  - CAMEO
  - MARPLOT
- Projects



#### **Background:** Hazmat Planning Goals

- Develop partnerships with local jurisdictions and facilities
- Address planning and resource gaps
- Create HAZMAT planning tools/documents
- Enhance understanding of HAZMAT threats
- Identify and share best practices



#### **Background:** Working with Facilities

- Site Visits
  - At the invitation of facilities
  - Connect with supervisors and managers
  - Coordinate with local fire department
- LEPC Participation
  - Invite managers and supervisor to speak and participate at meetings
  - Develop partnership with Dallas County OHSEM



#### **Background:** Working with Jurisdictions

- Meet and Greet
  - Addison, Balch Springs, Carrollton, Cedar Hill, Garland
  - Discuss HAZMAT related issues
  - Identify projects to work on (sometimes)
- Projects
  - Hazard Vulnerability Analysis Addison
  - HAZMAT Table Top Exercise Balch Springs
  - TIER II Facility Map Cedar Hill



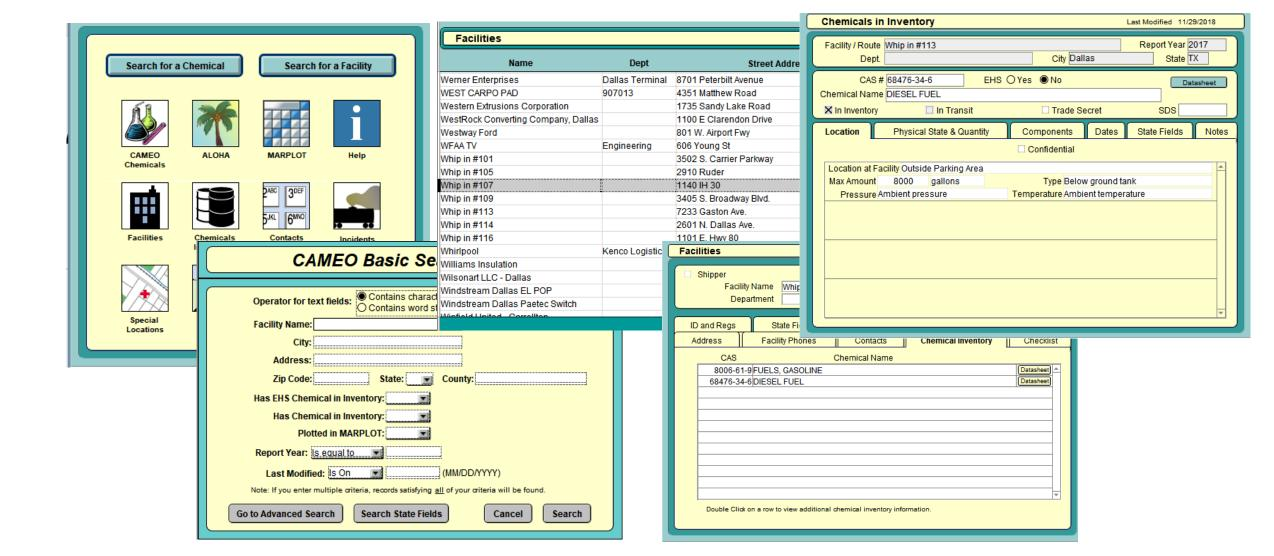
#### **Tools:** Overview

- Computer-Aided Management of Emergency Operation (CAMEO)
  - CAMEOfm Reporting Facilities Database
  - ALOHA Air Hazard Modeling
  - MARPLOT Mapping
  - CAMEO Chemical Chemical Reference
- GIS
  - R | Python Data Cleaning, Exploratory and Descriptive Analysis,
    Mapping
  - QGIS | ArcMap Geoprocesses, Map Layout and Publishing
- Report Design
  - Adobe InDesign
  - Adobe Illustrator

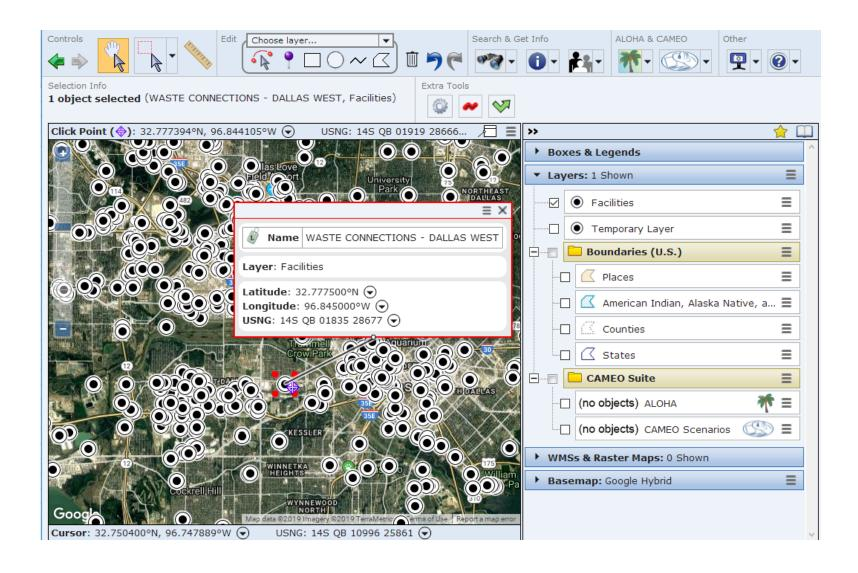
#### **Tools:** Data Sources

- TIER II Reports Facilities with Reportable Quantities
- TCEQ
- OSHA
- EPA
- FEMA
- TEXAS EGRT
- CDC
- NCTCOG
- OpenStreetMap
- Local Open Data Portals

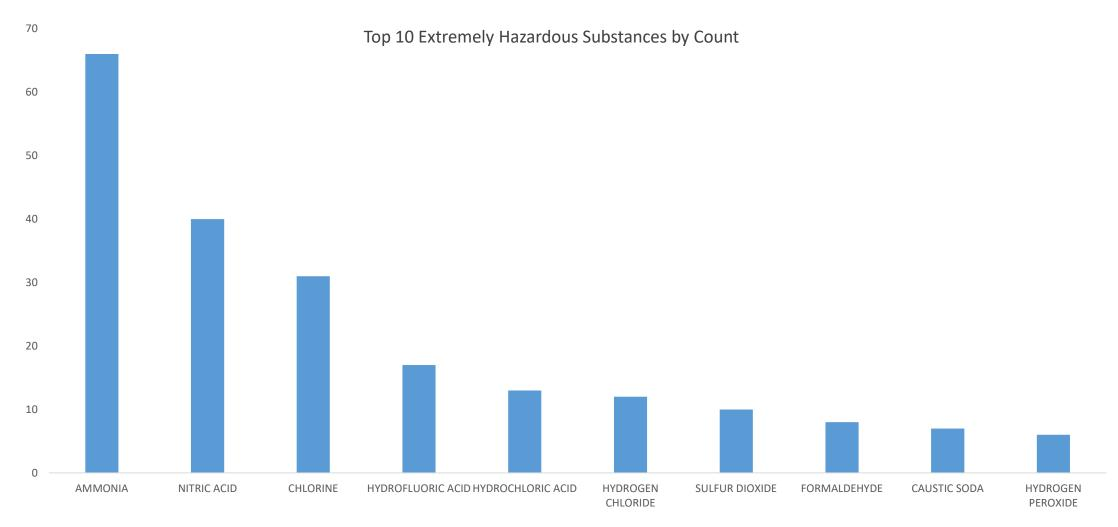
#### **Tools:** CAMEOfm



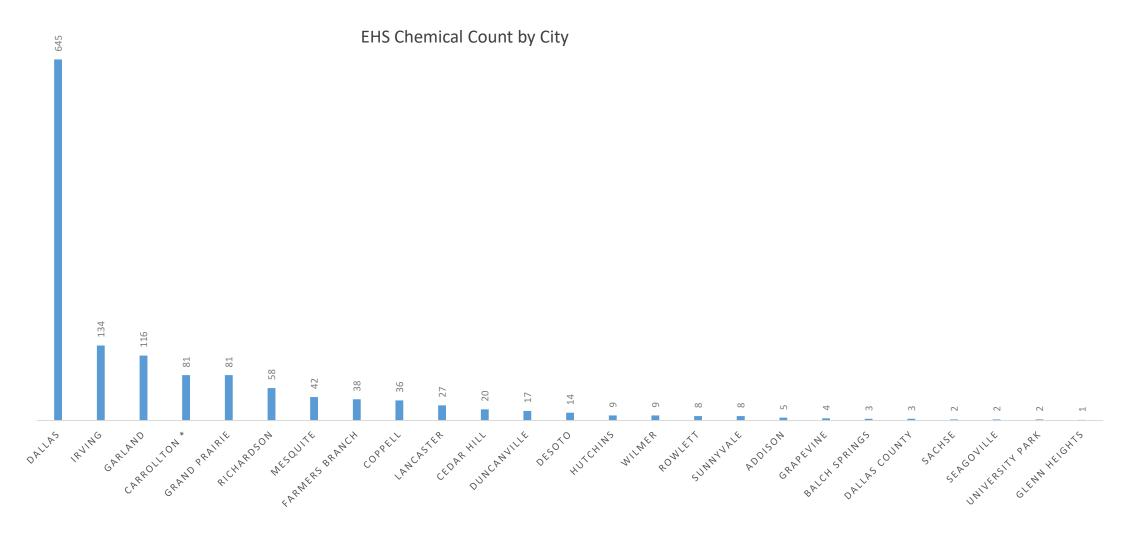
#### **Tools:** MARPLOT



## **Projects:** TIER II Exploratory Data Analysis

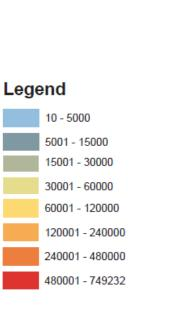


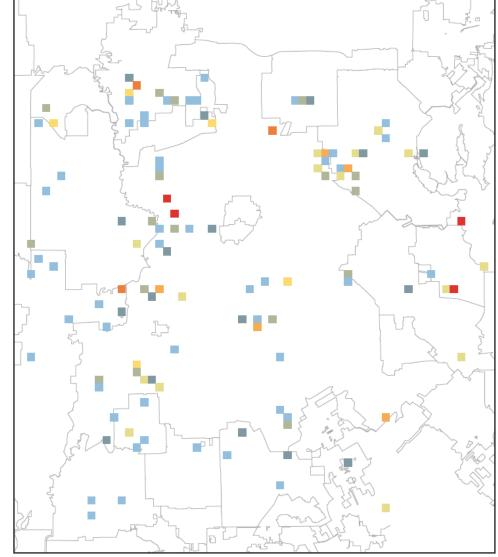
#### **Projects:** TIER II Exploratory Data Analysis



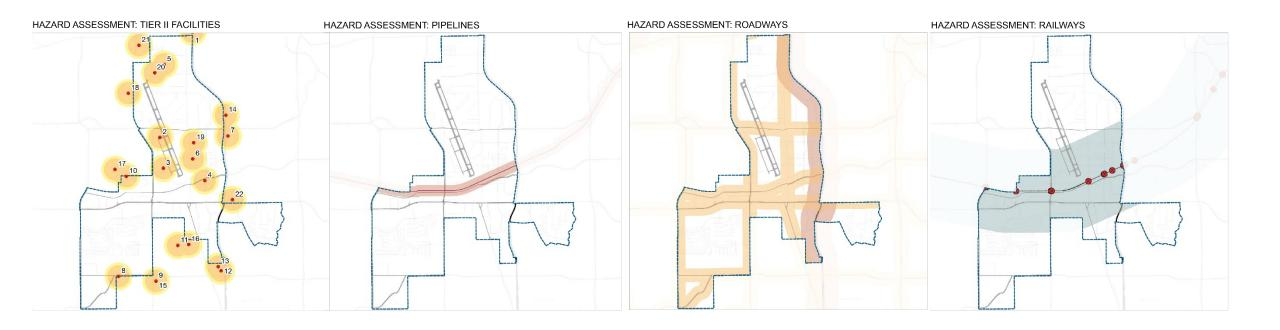
#### **Projects:** TIER II Exploratory Data Analysis

Distribution of Top EHS Chemicals for Dallas County (in Pounds)





## Projects: Hazardous Chemical Vulnerability Analysis



## **Projects:** Preliminary Tank Farm Analysis

Map 3. ExxonMobil Fuel Terminal Half-Mile Buffer



Map 5. Magellan Pipelines Fuel Terminal Half-Mile Buffer



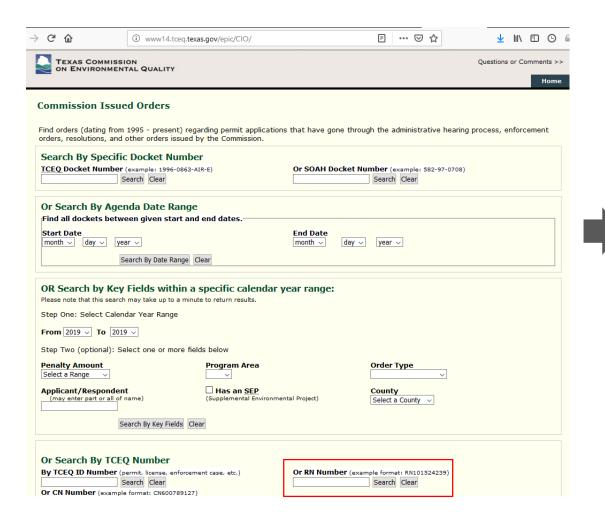
Map 7. Motiva Enterprises Fuel Terminal Half-Mile Buffer



#### **Projects:** Cumulative Vulnerability Index

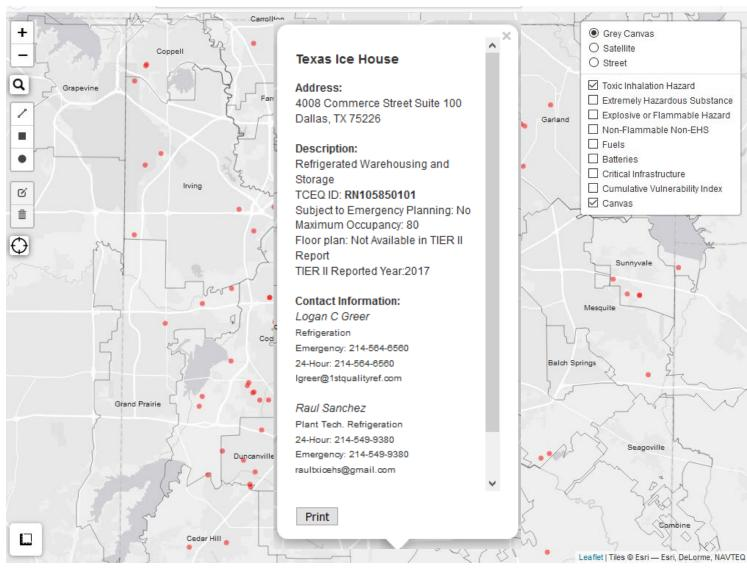
# Social Vulnerability Index **Cumulative Vulnerability** Chemical Hazards

#### **Projects:** TCEQ Fines Web Map





#### Projects: TIER II Web Map



- Identified facilities storing large quantities of Ammonia and Chlorine – Selected top 10
- Purpose: Determine impact of potential chemical leak; coordinate with first responders; develop training exercises
- Organized by sections:
  - General Facility Information
  - Hazardous Chemical Information
  - Analysis of Initial Isolation Distances
  - Worst Case Scenarios
  - Emergency Notification



Figure 1-1: Lone Star Cold Storage - Satellite Imagery



Figure 3-1: Lone Star Cold Storage - Initial Isolation Area (1000 Feet)



Figure 3-2: Lone Star Cold Storage - Land Use

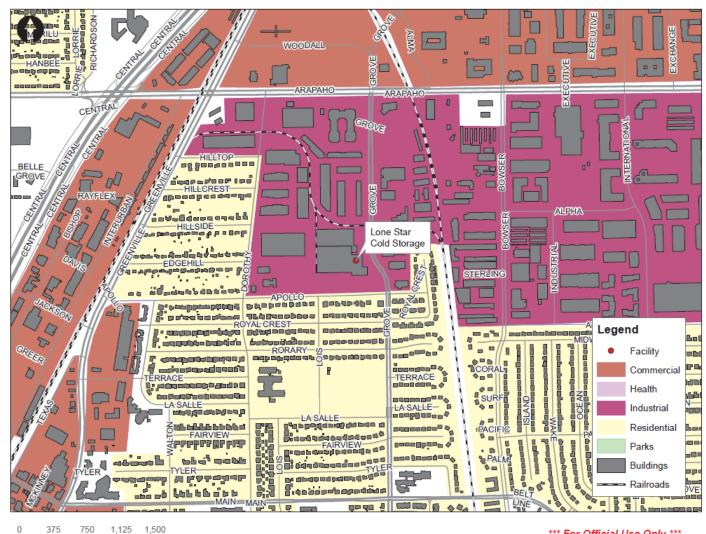
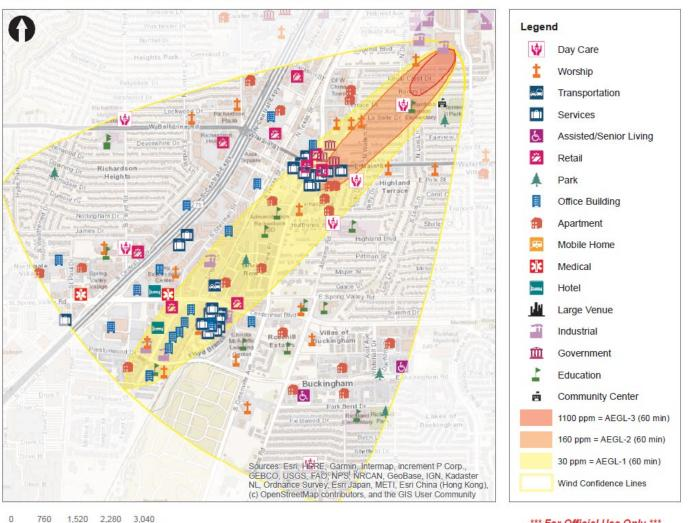


Figure 4-1: Lone Star Cold Storage - Anhydrous Ammonia Plume Dispersion Model



\*\*\* For Official Use Only \*\*\*

## **Questions/Comments?**



Contact information:

Bernardo Salazar

bernardo.salazar@dallascounty.org